

© 2005 Warren Communications News

MARKET TV	NIELSEN DMA HOUSEHOLDS	RANK	MARKET AREA COMMERCIAL STATIONS
Des Molnes-Ames, IA	412,230	73	KCCI-DT (31); KCCI (8); KDSM-DT (16); KDSM-TV (17); KFPX (39); KPWB-TV (23); WHO-DT (19); WHO-TV (13); WOI-DT (59); WOI-TV (5)
Dmaha, NE	396,460	76	KETV-DT (20); KETV (7); KMTV-DT (45); KMTV (3); KPTM-DT (43); KPTM (42); KXVO-DT (38); KXVO (15); WOWT-DT (22); WOWT-TV (6)
Cedar Rapids-Waterloo-lowa City-Dubuque, IA	331,610	88	KCRG-DT (52); KCRG-TV (9); KFXA-DT (27); KFXA (28); KFXB-DT (43); KFXB (40); KGAN-DT (51); KGAN (2); KPXR-DT (47); KPXR (48); KWKB-DT (25); KWKB (20); KWWF (22); KWWL-DT (55); KWWL (7)
Davenport, IA-Rock Island-Moline, IL	309,900	94	KGWB-TV (26); KLJB-DT (49); KLJB-TV (18); KWQC-DT (56); KWQC-TV (6); WHBF-DT (58); WHBF-TV (4); WQAD-DT (38); WQAD-TV (8)
Sioux Falls (Mitchell), SD	242,930	116	KABY-DT (28); KABY-TV (9); KAUN (36); KDLO-DT (2); KDLO-TV (3); KDLT-DT (47); KDLT-TV (46); KDLV-DT (26); KDLV-TV (5); KELO-DT (32); KELO-TV (11); KPLO-DT (14); KPLO-TV (6); KPRY-DT (19); KPRY-TV (4); KSFY-DT (29); KSFY-TV (13); KTTM-DT (22); KTTM (12); KTTW-DT (7); KTTW (17)
Sioux City, IA	157,340	143	KCAU-DT (30); KCAU-TV (9); KMEG-DT (39); KMEG (14); KPTH-DT (49); KPTH (44); KTIV (4)
Rochester, MN-Mason City, IA-Austin, MN	142,570	153	KAAL-DT (33); KAAL (6); KIMT-DT (42); KIMT (3); KTTC-DT (36); KTTC (10); KXLT-DT (46); KXLT-TV (47)
Quincy, IL-Hannibal, MO-Keokuk, IA	105,070	167	KHQÀ-DT (29); KHQÀ-TV (7); WGEM-DT (54); WGEM-TV (10); WTJR-DT (32); WTJR (16)
Otturnwa, IA-Kirksville, MO	51,190	200	KTVO-DT (33); KTVO (3); KYOU-TV (15)

lowa <i><u>Digital</u></i>	Station	lotals	as	01	Decem	ber 1,	2004
					VHE	HIME	TOTAL

	VHF	UHF	TUTAL
Commercial Television	0	18	18
Educational Television	0	3	3
	0	21	21

Iowa Analog Station Totals as of December 1, 2004

	VHF	UHF	TOTAL
Commercial Television	11	13	24
Educational Television	2	7	9
	13	20	33

KPWB-TV Ch. 23

Network Service: WBN.

Licensee: Pappas Telecasting of Iowa LLC, 500 S. Chlnowth Rd., Visalla, CA 93277-1617.

Studio: 2701 S.E. Convenience Blvd., Suite 1, Ankeny, IA 50021.

Mailing Address: 2701 S.E. Convenience Blvd., Suite 1, Ankeny, IA 50021.

Phone: 515-964-2323. Fax: 515-965-6900.

E-mail: yourstation@kpwb.com Web Site: http://www.kpwb.com

Technical Facilities: Channel No. 23 (524-530 MHz). Authorized power: 4966-kw max. visual. Antenna: 2011-ft above av. terrain, 2000-ft. above ground, 2996-ft.

above sea level.

Latitude 41° 49' 46.7" Longitude 93° 36' 56.5"

Transmitter: 0.62-mi, N of Alleman,

Note: Latitude and longitude coordinates shown are based on the North American Datum of 1927 (NAD 27) as currently required by the Mass Media Bureau of the FCC.

Multichannel TV Sound: Stereo and separate audio program.

Ownership: Pappas Telecasting Companies (Group Owner).

Began Operation: November 1, 1999. Represented (sales): TeleRep Inc.

Represented (legal): Paul, Hastings, Janofsky & Walker LLP.

Represented (engineering): Smith & Fisher.

Personnel:

Lynn White, Interim General Manager.

Jeff Wamser, Promotion Director.

Brad Willemsen, Production Manager.

Amanda Kirchoff, Traffic Coordinator.

Jim Cordero, Program & Operations Manager.

Dave Presier, Local Sales Manager.

Dan Sommers, Chief Engineer.

Dusty Hans, Accounting.

City of License: Ames. Station DMA: Des Moines-Ames, IA. Rank: 73.

GrandTotal	Cable	Non-cable	Total
	TV Households	TV Households	TV Households
Estimated Station Totals * Average Weekly Circulation (2004) Average Daily Circulation (2004)	234,600 76,601	201,900 64,150	436,500 140,751 53,820

Station OMA Total	Cable	Non-cable	Total
	TV Households	TV Households	TV Households
Estimated Station Totals * Average Weekly Circulation (2004) Average Daily Circulation (2004)	224,000 75,416	173,620 61,118	397,620 136,534 52,542

Other OMA Total	Cable	Non-cable	Total
	TV Households	TV Households	TV Households
Estimated Station Totals * Average Weekly Circulation (2004) Average Daily Circulation (2004)	10,600 1,185	28,280 3,032	38,880 4,217 1,278

^{*}Estimated station totals are sums of the Nielsen TV and Cable TV household estimates for each county in which the station registers viewing of more than 5% as per the Nielsen Survey Methods.

lowa - Ames-Des Moines

WOI-DT Ch. 59

Network Service: ABC.

Grantee: Capital Communications Co. Inc., 3903 Westown Pkwy., West Des Moines, IA 50266.

Studio: 3903 Westown Pkwy., West Des Moines, IA 50266.

Malling Address: 3903 Westown Pkwy., West Des Moines, IA 50266.

Phone: 515-457-9645. Fax: 515-457-1034.

E-mail: rcole@woitv.com

Web Site: http://www.woi-tv.com

Technical Facilities: Channel No. 59 (740-746 MHz). Authorized power: 1000-kw max. vlsual. Antenna: 2011-ft above av. terrain, 1977-ft. above ground, 996-ft. above sea level.

Latitude 41° 49' Longitude 93° 36'

Note: Latitude and longitude coordinates shown are based on the North American Datum of 1927 (NAD 27) as currently required by the Mass Media Bureau of the FCC.

56'

Ownership: Capital Communications Co. Inc. (Group Owner).

Began Operation: October 1, 2002. Station operating under Special Temporary Authority.

Represented (sales): Continental Television Sales.

Personnel:

Ray Cole, President & General Manager.

Randy Shelton, Operations & Program Director.

Erin Nanke, General & National Sales Manager.

Barbara Collins, Local Sales Manager.

Scott Frederick, News Director.

Dennis Poffenberger, Chief Engineer.

Jess Murillo, Business Manager.

Doug Sawyer, Promotion Director.

Misty Conrad, Traffic Manager.

City of License: Ames. Station DMA: Des Moines-Ames, IA. Rank: 73.

WOI-TV Ch. 5

Network Service: ABC.

Licensee: Capital Communications Co. Inc., 99 Pondfield Rd., Bronxville, NY 10708.

Studio: 3903 Westown Pkwy., West Des Moines, IA 50266.

Malling Address: 3903 Westown Pkwy., West Des Moines, IA 50266.

Phone: 515-457-9645. Fax: 515-457-1034.

E-mail: rcole@woitv.com

Web Site: http://www.woitv.com

Technical Facilities: Channel No. 5 (76-82 MHz). Authorized power: 100-kw vlsual, 20-kw aural. Antenna: 1850-ft above av. terrain, 1995-ft. above ground, 2980-ft. above sea level.

Latitude 41° 48' 33' Longitude 93° 36' 53'

Transmitter: 1-mi. S of Alleman.

Digital Facilities: Channel No. 59 (740-746 MHz). Power: 1000-kw max. visual. Antenna: 2011-ft above av. terraln, 1977-ft. above ground, 996-ft. above sea level.

Latitude 41° 49' 47 Longitude 93° 36' 56

Note: Latitude and longitude coordinates shown are based on the North American Datum of 1927 (NAD 27) as currently required by the Mass Medla Bureau of the FCC.

Satellite Earth Stations: Microdyne, 3.7-meter Ku-band; Andrew, 4.5-meter; Scientific-Atlanta, 7-meter; Andrew, 7.3-meter; Harris, 9-meter C-band; Scientific-Atlanta, M/A-Com, Harris, Avantek receivers.

News Services: AP, ABC NewsOne.

Ownership: Capital Communications Co. Inc. (Group Owner).

Began Operation: February 21, 1950.

Represented (sales): Continental Television Sales.

Represented (legal): Latham & Watkins.

Represented (engineering): du Treil, Lundin & Rackley Inc.

Personnel:

Ray Cole, President & General Manager.

Randy Shelton, Operations & Program Manager.

Erin Nanke, General & National Sales Manager.

Barbara Collins, Local Sales Manager.

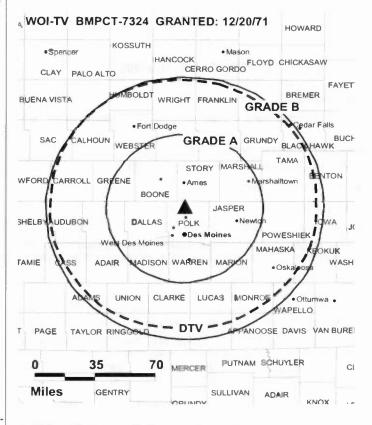
Scott Frederick, News Director,

Dennis Poffenberger, Chief Engineer.

Jess Murillo, Business Manager.

Doug Sawyer, Promotion Manager.

Misty Conrad, Traffic Manager.



© 2005 Warren Communications News

Cable

Non-cable

TV Households TV Households TV Households

Total

Highest 30 Sec. Rate: \$2100.

GrandTotal

City of License: Ames. Station DMA: Des Moines-Ames, IA. Rank: 73.

Estimated Station Totals * Average Weekly Circulation (2004) Average Daily Circulation (2004)	293,460 153,457	202,230 103,325	495,690 256,782 107,187
Station DMA Total	Cable TV Households	Non-cable TV Households	Total TV Households
Estimated Station Totals * Average Weekly Circulation (2004) Average Daily Circulation (2004)	224,810 140,747	173,620 99,775	398,430 240,522 101,818
Other DMA Total	Cable TV Households	Non-cable TV Households	Total TV Households
Estimated Station Totals * Average Weekly Circulation (2004) Average Daily Circulation (2004)	68,650 12,710	28,610 3,550	97,260 16,260 5,369

^{*}Estimated station totals are sums of the Nielsen TV and Cable TV household estimates for each county in which the station registers viewing of more than 5% as per the Nielsen Survey Methods.

KGWB-TV Ch. 26 (Satellite of KLJB, Davenport)

Network Service: WBN.

Licensee: Burlington Television Acquisition Corp., 937 E. 53rd St., Davenport, IA 52807

52807

Studio: 3002 Winegard Dr., Burlington, IA 52601

Mailing Address: 3002 Winegard St., Burlington, IA 52601.

Phone: 319-752-9826. Fax: 319-752-4915

E-mail: qandc@kljb.com

Web Site: http://www.kljb.com

Technical Facilities: Channel No. 26 (542-548 MHz). Authorized power: 200-kw max. vlsual. Antenna: 315-ft above av. terrain, 230-ft. above ground, 925-ft. above sea

level.

Latitude 40° 49' 25" Longitude 91° 08' 22"

Transmitter: Winegard Dr. & Roosevelt St., Burlington.

Digital Facilities: Channel No. 41 (632-638 MHz). Power: 500-kw max. visual. Antenna: 1273-ft above av. terrain, 1270-ft. above ground.

Latitude 41° 08' 0

Longitude 90° 48' 30

FCC Digital File Number: BPCDT-19991028AFB. Granted: March 14, 2002.

Note: Latitude and longitude coordinates shown are based on the North American Datum of 1927 (NAD 27) as currently required by the Mass Media Bureau of the FCC.

Dwnership: Grant Broadcasting Stations (Group Owner).

Began Operation: January 5, 1988.

Represented (sales): Blair Television.

Represented (legal): Wilkinson, Barker, Knauer & Quinn LLP

Personnel:

Don Bargmann Sr., Chief Engineer.

Milton Grant, President & General Manager.

Tim Emmerson, Promotion Manager.

Brad Ruggles, Production Manager

Jane Scheckel, Traffic Manager.

Kathleen S. De Boeuf, Station Manager

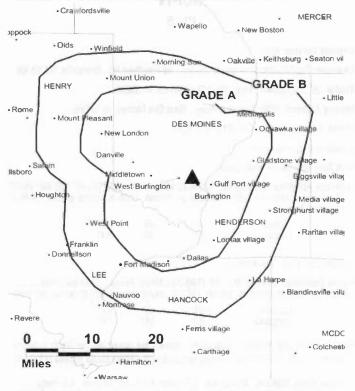
Randy Stone, General Sales Manager.

Debbie Tram, Assistant Business Manager.

John Bain, Program Manager.

Rates: On request

KGWB-TV BMPCT-870416KE GRANTED: 6/9/87



© 2005 Warren Communications News

City of License: Burlington. Station DMA: Davenport, IA-Rock Island-Moline, IL

Rank: 94.

GrandTotal	Cable	Non-cable	Total
	TV Households	TV Households	TV Households
Estimated Station Totals * Average Weekly Circulation (2004) Average Dally Circulation (2004)	201,060 45,007	21,600 2,306	222,660 47,313 9,127

Station DMA Total	Cable	Non-cable	Total
	TV Households	TV Households	TV Households
Estimated Station Totals * Average Weekly Circulation (2004) Average Daily Circulation (2004)	188,070 43,018	10,800 1,156	198,870 44,174 8,222

Other DMA Total	Cable	Non-cable	Total
	TV Households	TV Households	TV Households
Estimated Station Totals * Average Weekly Circulation (2004) Average Daily Circulation (2004)	12,990 1,989	10,800 1,150	23,790 3,139 905

^{*}Estimated station totals are sums of the Nielsen TV and Cable TV household estimates for each county in which the station registers viewing of more than 5% as per the Nielsen Survey Methods.

KFXA

Ch. 28

(Operates satellite KFXB, Dubuque)

Network Service: IND

Licensee: Second Generation of Iowa Ltd., 1228 Euclid Ave., 860 Halle Bldg., Cleveland, OH 44115.

Studio: 600 Old Marion Rd. N.E., Cedar Rapids, IA 52402.

Mailing Address: 600 Old Marion Rd. N.E., Box 3131, Cedar Rapids, IA 52402,

Phone: 319-393-2800. Fax: 319-395-7028.

Technical Facilities: Channel No. 28 (554-560 MHz). Authorized power: 5000-kw max. visual. Antenna: 1483-ft above av. terrain, 1486-ft. above ground, 2388-ft.

above sea level.

Longitude

Transmitter: 6441 21st Avenue Dr., Big Hom Twp.

Digital Facilities: Channel No. 27 (548-554 MHz), Power: 1000-kw max. visual. Antenna: 1473-ft above av. terrain, 1486-ft, above ground.

Latitude 92° Longitude

FCC Digital File Number: BPCDT-19991028ACW. Granted: November 06, 2000.

Note: Latitude and longitude coordinates shown are based on the North American Datum of 1927 (NAD 27) as currently required by the Mass Media Bureau of the FCC.

Ownership: Second Generation of Iowa Ltd. (Group Owner).

Began Operation: February 1, 1988. Represented (sales): Blair Television.

Represented (engineering): Warmus & Associates.

Personnel:

Joseph Denk, General Manager.

Greg Stuart, Production Manager.

Tamle Cook, Traffic Manager.

Jim Stoos, Local Sales Manager.

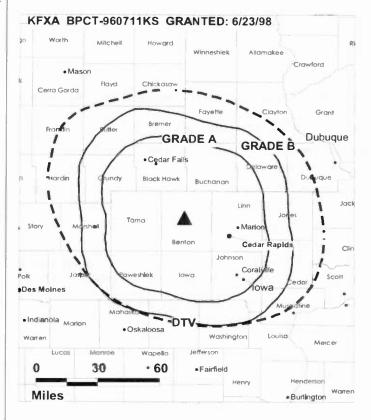
Edward Baugh, National Sales Manager.

Gary Haverland, Chief Engineer.

Connie Bartels, Business Manager.

Larry Blum, Program Director.

Rates: On request.



© 2005 Warren Communications News

City of License: Cedar Rapids.

Station DMA: Cedar Rapids-Waterloo-lowa City-Dubuque, IA. Rank: 88.

GrandTotal	Cable	Non-cable	Total
	TV Households	TV Households	TV Households
Estimated Station Totals * Average Weekly Circulation (2004) Average Daily Circulation (2004)	183,120 76,637	113,650 32,877	296,770 109,514 34,250
Station DMA Total	Cable	Non-cable	Total
	TV Households	TV Households	TV Households

Other DMA Total	Cable	Non-cable	Total
	TV Households	TV Households	TV Households
Estimated Station Totals * Average Weekly Circulation (2004) Average Daily Circulation (2004)	1,230 260	8,100 1,422	9,330 1,682 309

^{*}Estimated station totals are sums of the Nielsen TV and Cable TV household estimates for each county in which the station registers viewing of more than 5% as per the Nielsen Survey Methods.

KFXA-DT Ch. 27

Network Service: IND.

Grantee: Second Generation of Iowa Ltd., 860 Hale Bldg., 1228 Euclid Ave., Cleveland,

OH 44115.

Studio: 600 Old Marion Rd. N.E., Cedar Rapids, IA 52402.

Mailing Address: 600 Old Marion Rd. N.E., Cedar Rapids, IA 52406.

Phone: 319-393-2800. Fax: 319-395-7028.

Technical Facilities: Channel No. 27 (548-554 MHz). Authorized power: 1000-kw

max. visual. Antenna: 1473-ft above av. terrain, 1486-ft. above ground.

Latitude Longitude 42° 92°

05'

25" 13"

Note: Latitude and longitude coordinates shown are based on the North American Datum of 1927 (NAD 27) as currently required by the Mass Media Bureau of the FCC.

Ownership: Second Generation of Iowa Ltd. (Group Owner).

Began Operation: June 12, 2002. Standard Definition. Operating under Special Temporary Authority at 0.613-kw max. visual.

Represented (sales): Blair Television.

Personnel:

Joseph Denk, General Manager.

Greg Stuart, Production Manager.

Tamie Cook, Traffic Manager.

Jim Stoos, Local Sales Manager.

Edward Baugh, National Sales Manager.

Gary Haverland, Chief Engineer.

Connie Bartels, Business Manager.

Larry Blum, Program Director.

City of License: Cedar Rapids.

Station DMA: Cedar Rapids-Waterloo-lowa City-Dubuque, IA. Rank: 88.

KPXR

Ch. 48

Network Service: PAX.

Licensee: Paxson Communications License Co. LLC, 601 Clearwater Park Rd., West Palm Beach, FL 33401.

Studio: 1957 Blairs Ferry Rd. NE, Cedar Rapids, IA 52402.

Mailing Address: 1957 Blairs Ferry Rd. NE, Cedar Rapids, IA 52402.

Phone: 319-378-1260. Fax: 319-378-0076.

E-mail: vickisteele@pax.net

Web Site: http://www.paxcedarrapids.tv

Technical Facilities: Channel No. 48 (674-680 MHz). Authorized power: 2920-kw max. visual. Antenna: 1060-ft above av. terrain, 956-ft. above ground, 1956-ft. above sea level.

Latitude 42° 17' 17" Longitude 91° 54' 52"

Transmitter: Hwy. 150, 4.5-mi. N of Urbana.

Digital Facilities: Channel No. 47 (668-674 MHz). Power: 500-kw max. visual. Antenna: 1014-ft above av. terrain, 910-ft. above ground.

Latitude 42° 17' 17" Longitude 91° 52' 54"

FCC Digital File Number: BPCDT-19990923AAN. Granted: May 02, 2001.

Note: Latitude and longitude coordinates shown are based on the North American Datum of 1927 (NAD 27) as currently required by the Mass Media Bureau of the FCC.

Multichannel TV Sound: Planned.

Ownership: Paxson Communications Corp. (Group Owner).

Began Operation: November 1, 1992. Sale to Fant Broadcasting Co. LLC by Jefferson Broadcasting. Co. approved by FCC October 12, 1994. Resumed operation May 3, 1997. Sale to present owner by Fant Broadcasting Co. LLC approved by FCC July 15, 1997.

Personnel:

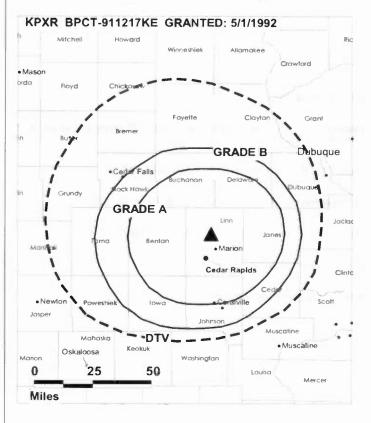
Vikki Steele, Sales, Business & Traffic Manager.

Joe Roberts, Chief Engineer.

Rates: On request.

City of License: Cedar Rapids.

Station DMA: Cedar Rapids-Waterloo-lowa City-Dubuque, IA. Rank: 88.



© 2005 Warren Communications News

Circulation © 2004 Nielsen. Coverage based on Nielsen study

GrandTotal	Cable	Non-cable	Total
	TV Households	TV Households	TV Households
Estimated Station Totals * Average Weekly Circulation (2004) Average Daily Circulation (2004)	199,950 24,396	66,300 8,800	266,250 33,196 8,808

Station OMA Total	Cable	Non-cable	Total
	TV Households	TV Households	TV Hous ehold s
Estimated Station Totals * Average Weekly Circulation (2004) Average Daily Circulation (2004)	195,690 24,072	66,300 8,800	261,990 32,872 8,778

Other OMA Total	Cable	Non-cable	Total
	TV Households	TV Households	TV Households
Estimated Station Totals * Average Weekly Circulation (2004) Average Daily Circulation (2004)	4,260 324	0	4,260 324 30

^{*}Estimated station totals are sums of the Nielsen TV and Cable TV household estimates for each county in which the station registers viewing of more than 5% as per the Nielsen Survey Methods.

KPXR-DT

Ch. 47

Network Service: PAX.

Licensee: Paxson Communications License Co. LLC., 601 Clearwater Park Rd., West Palm Beach, FL 33401.

Studio: 1957 Blairs Ferry Rd. NE, Cedar Rapids, IA 52402.

Mailing Address: 1957 Blairs Ferry Rd. NE, Cedar Rapids, IA 52402.

Phone: 319-378-1260; 561-659-4122. Fax: 319-378-0076.

E-mail: vikkisteele@pax.net

Web Site: http://www.paxtv.com

Technical Facilities: Channel No. 47 (668-674 MHz). Authorized power: 500-kw max. visual. Antenna: 1014-ft above av. terrain, 910-ft. above ground.

> Latitude Longitude

Note: Latitude and longitude coordinates shown are based on the North American Datum of 1927 (NAD 27) as currently required by the Mass Media Bureau of the FCC.

Ownership: Paxson Communications Corp. (Group Owner).

Began Operation: May 1, 2002. High Definition.

Represented (sales): Millennium Sales & Marketing.

Personnel:

Vikki Steele, Sales, Business & Traffic Manager.

Joe Roberts, Chief Engineer.

City of License: Cedar Rapids.

Station DMA: Cedar Rapids-Waterloo-lowa City-Dubuque, IA. Rank: 88.

KGAN

Ch. 2

Network Service: CBS.

Licensee: KGAN Licensee LLC, 10706 Beaver Dam Rd., Cockeysville, MD 21030.

Studio: 600 Old Marion Rd. NE, Cedar Rapids, IA 52402.

Mailing Address: Box 3131, Cedar Rapids, IA 52406.

Phone: 319-395-9060; 800-642-6140. Fax: 319-395-0987.

E-mail: kgan@kgan.com

Web Site: http://www.kgan.com

Technical Facilities: Channel No. 2 (54-60 MHz). Authorized power: 100-kw visual, 20-kw aural. Antenna: 1394-ft above av. terrain, 1309-ft. above ground, 2359-ft. above sea level.

Latitude 42° 17' 43.16" Longitude 91° 53' 10.63"

Transmitter: 4.75-mi. N of Urbana.

Digital Facilities: Channel No. 51 (692-698 MHz). Power: 500-kw max. visual Antenna: 1919-ft above av. terrain, 1808-ft. above ground, 2825-ft. above sea level

Latitude 42° 18' 59' Longltude 91° 51' 30'

FCC Digital File Number: BPCDT-19991029ABA. Granted: January 21, 2003.

Note: Latitude and longitude coordinates shown are based on the North American Datum of 1927 (NAD 27) as currently required by the Mass Media Bureau of the FCC.

Satellite Earth Stations: Transmitter Harris; Scientific-Atlanta, 4.6-meter; Scientific-Atlanta, 7-meter; Scientific-Atlanta receivers.

News Services: CBS Newspath, AP.

Ownership: Sinclair Broadcast Group Inc. (Group Owner).

Began Operation: September 30, 1953. Sale to Smith Acquisition Corp. cancelled (Television Digest, Vol. 40:12). Sale to present owner from Guy Gannett Communications approved by FCC April 5, 1999 (Vol. 38:36, 37). Sale to Guy Gannett Communications by Orion Broadcasting approved by FCC August 14, 1981 (Vol. 21:11). Sale to Orion by American Broadcasting Stations Inc., William B. Quarton & others approved by FCC June 12, 1968 (Vol. 8:25).

Represented (sales): Millennium Sales & Marketing.

Represented (legal): Dow, Lohnes & Albertson PLLC.

Represented (engineering): Lohnes & Culver.

Personnel:

Ruth Barnett, Promotion & Production Director.

Sharon Faldato, Traffic Manager.

Nathan Deklotz, New Media Director.

Mike Sullivan, Station Manager.


Mark Classon, General Sales Manager.

Jim Stoos, Local Sales Manager.

Rod Peterson, News Director,

Kevin Schrader, Director of Technical Operations.

Randall Schildmeyer, Chief Engineer.



© 2005 Warren Communications News

Mike Sullivan, Business Manager.

Melissa Hubbard, Program Director.

Highest 30 Sec. Rate: \$1200.

City of License: Cedar Rapids.

Station DMA: Cedar Rapids-Waterloo-lowa City-Dubuque, IA. Rank: 88.

GrandTotal	Cable	Non-cable	Total
	TV Households	TV Households	TV Households
Estimated Station Totals * Average Weekly Circulation (2004) Average Dally Circulation (2004)	266,150 156,463	135,650 58,550	401,800 215,013 102,851

Station DMA Total	Cable	Non-cable	Total
	TV Households	TV Households	TV Households
Estimated Station Totals * Average Weekly Circulation (2004) Average Daily Circulation (2004)	214,530 146,258	109,040 56,212	323,570 202,470 99,186

Other DMA Total	Cable	Non-cable	Total
	TV Households	TV Households	TV Households
Estimated Station Totals * Average Weekly Circulation (2004) Average Daily Circulation (2004)	51,620 10,205	26,610 2,338	78,230 12,543 3,665

^{*}Estimated station totals are sums of the Nielsen TV and Cable TV household estimates for each county in which the station registers viewing of more than 5% as per the Nielsen Survey Methods.

KGAN-DT Ch. 51

Network Service: CBS.

Grantee: KGAN Licensee LLC, 10706 Beaver Dam Rd., Cockeysville, MD 21030.

Studio: 600 Old Marion Rd. NE, Cedar Rapids, IA 52402.

Mailing Address: Box 3131, Cedar Rapids, IA 52406.

Phone: 319-395-9060. Fax: 319-395-0987.

E-mail: kgan@kgan.com
Web Site: http://www.kgan.com

Technical Facilities: Channel No. 51 (692-698 MHz). Authorized power: 500-kw max. visual. Antenna: 1919-ft above av. terrain, 1808-ft. above ground, 2825-ft. above

sea level.

Latitude 42° 18' 59" Longitude 91° 51' 30"

Note: Latitude and longitude coordinates shown are based on the North American Datum of 1927 (NAD 27) as currently required by the Mass Media Bureau of the FCC.

Ownership: Sinclair Broadcast Group Inc. (Group Owner).

Began Operation: Station operating under Special Temporary Authority; no on-air date

Represented (engineering):

Represented (legal):

Represented (sales): Millennium Sales & Marketing.

Personnel:

Ruth Barnett, Promotion & Production Director.

Sharon Faldato, Traffic Manager.

Nathan Deklotz, New Media Director.

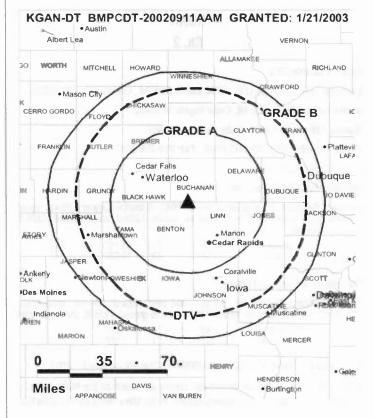
Mike Sullivan, Station Manager.

Mark Classon, General Sales Manager.

Jim Stoos, Local Sales Manager.

Rod Peterson, News Director.

Kevin Schrader, Director of Technical Operations.



© 2005 Warren Communications News

Randall Schildmeyer, Chief Engineer.

Mike Sullivan, Business Manager.

Melissa Hubbard, Program Director.

City of License: Cedar Rapids.

Station DMA: Cedar Rapids-Waterloo-lowa City-Dubuque, IA. Rank: 88.

Iowa — Cedar Rapids-Waterloo-Iowa City & Dubuque

KCRG-DT

Ch. 52

Network Service: ABC.

Licensee: Cedar Rapids Television Co., 2nd Ave. at 5th St. SE, Cedar Rapids, IA

52401.

Studio: 2nd Ave. at 5th ST. SE, Cedar Rapids, IA 52401.

Mailing Address: Box 816, Cedar Rapids, IA 52406-0816.

Phone: 319-365-9999; 319-398-8422. Fax: 319-398-8378.

E-mail: programming@kcrg.com Web Site: http://www.kcrg.com

Technical Facilities: Channel No. 52 (698-704 MHz). Authorized power: 350-kw max. visual, aural. Antenna: 1909-ft above av. terraln, 1801-ft. above ground, 2818-ft.

above sea level.

Latitude 42° 18' 59 Longitude 91° 51' 31

Note: Latitude and longitude coordinates shown are based on the North American Datum of 1927 (NAD 27) as currently required by the Mass Media Bureau of the FCC.

Ownership: The Gazette Co. (Group Owner).

Began Operation: Station operating; no on-air date

Represented (legal):

Represented (engineering):

Personnel:

John Phalen, Vice President & General Manager.

David Welsh, Promotion Director.

Tom Hurn, Local Sales Manager.

Steve Lake, National Sales Manager.

Rebecca Lutgen Gardner, News Director.

Kirk Schroeder, Chief Engineer.

Susan Sailors, Controller.

Dan Austin, Program Manager.

City of License: Cedar Rapids.

Station DMA: Cedar Rapids-Waterloo-lowa City-Dubuque, IA. Rank: 88.

lowa — Cedar Rapids-Waterloo-lowa City & Dubuque

KCRG-TV Ch. 9

Network Service: ABC.

Licensee: Cedar Rapids Television Co., Box 816, Cedar Rapids, IA 52406-0816.

Studio: 2nd Ave. at 5th St. SE, Cedar Rapids, IA 52401. **Malling Address:** Box 816, Cedar Rapids, IA 52406-0816. **Phone:** 319-395-9999; 319-398-8422. **Fax:** 319-398-8378

E-mail: programming@kcrg.com Web Site: http://www.kcrg.com

Technical Facilities: Channel No. 9 (186-192 MHz). Authorized power: 316-kw visual, 63.2-kw aural. Antenna: 2000-ft above av. terrain, 1926-ft. above ground, 2943-ft.

above sea level

Latitude 42° 18' 59' Longitude 91° 51' 31"

Transmitter: 4.5-mi, NW of Walker,

Digital Facilities: Channel No. 52 (698-704 MHz). Power: 350-kw max, visual, aural. Antenna: 1909-ft above av. terrain, 1801-ft. above ground, 2818-ft. above sea level.

Latitude 42° 18' 59 Longitude 91° 51' 31

FCC Digital File Number: BPCDT-19991027ABE. Granted: December 09, 1999

Note: Latitude and longitude coordinates shown are based on the North American Datum of 1927 (NAD 27) as currently required by the Mass Media Bureau of the FCC.

Satellite Earth Stations: Transmitter Harris; Andrew, 7.3-meter C-band; Andrew, 4.5-meter C-band; Prodelin, 3.7-meter C-band; Miralite, 3.8-meter KC-band; Standard Communications, M/A-Com, Avantek receivers.

AM Affiliate: KCRG, 5-kw, 1600 kHz.

News Service: AP.

Ownership: The Gazette Co. (Group Owner).

Began Operation: October 15, 1953

Represented (legal): Wiley, Rein & Fielding.
Represented (engineering): Lohnes & Culver.

Personnel:

John Phelan, Vice President & General Manager.

David Welsh, Promotion Director.

Tom Hurn, Local Sales Manager.

Steve Lake, National Sales Manager.

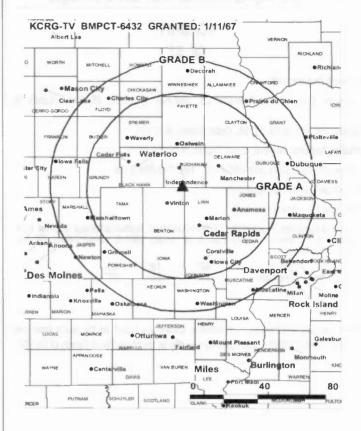
Rebecca Lutgen Gardner, News Director.

Kirk Schroeder, Chief Engineer.

Susan Sallors, Controller,

Dan Austin, Television Programming Director.

Highest 30 Sec. Rate: \$2500.



© 2005 Warren Communications News

City of License: Cedar Rapids

Station DMA: Cedar Rapids-Waterloo-lowa City-Dubuque, IA. Rank: 88.

GrandTotal	Cable TV Households	Non-cable TV Households	Total TV Households
Estimated Station Totals * Average Weekly Circulation (2004) Average Daily Circulation (2004)	284,420 185,134	184,700 85,200	469,120 270,334 145,268
Station DMA Total	Cable	Non-cable	Total

Station DMA Total	Cable	Non-cable	Total
	TV Households	TV Households	TV Households
Estimated Station Totals * Average Weekly Circulation (2004) Average Dally Circulation (2004)	214,530 164,981	109,040 74,272	323,570 239,253 132,586

Other DMA Total	Cable	Non-cable	Total
	TV Households	TV Households	TV Households
Estimated Station Totals * Average Weekly Circulation (2004) Average Dally Circulation (2004)	69,890 20,153	75,660 10,928	145,550 31,081 12,682

^{*}Estimated station totals are sums of the Nielsen TV and Cable TV household estimates for each county in which the station registers viewing of more than 5% as per the Nielsen Survey Methods.

KLJB-DT Ch. 49

Network Service: FOX.

Grantee: Quad Cities Television Acquisition Corp., 915 Middle River Dr., Suite 409,

Fort Lauderdale, FL 33304.

Fox 18 Productions: 937 E. 53rd. St., Ste. D, Davenport, IA 52807.

Mailing Address: 937 E. 53rd St., Suite D, Davenport, IA 52807.

Phone: 319-386-1818. Fax: 319-386-8543.

E-mail: qandc@kljb.com

Web Site: http://www.kljb.com

Technical Facilities: Channel No. 49 (680-686 MHz). Authorized power: 1000-kw max. visual. Antenna: 1128-ft above av. terrain, 1065-ft. above ground, 1818-ft.

above sea level.

Latitude 41° 18' 44' Longitude 90° 22' 45'

Note: Latitude and longitude coordinates shown are based on the North American Datum of 1927 (NAD 27) as currently required by the Mass Media Bureau of the FCC.

Ownership: Grant Broadcasting Stations (Group Owner).

Began Operation: Station operating under Special Temporary Authority; no on-air date

Represented (sales): Blair Television.

Personnel:

Milton Grant, President & General Manager.

Tim Emmerson, Promotion Manager.

Brad Ruggles, Production Manager.

Jane Scheckel, Traffic Manager.

Kathleen S. DeBoeuf, Station Manager.

Randy Stone, General Sales Manager.

Don Bargmann, Chief Engineer.

Debble Tram, Assistant Business Manager.

John Bain, Program Director.

City of License: Davenport. Station DMA: Davenport, IA-Rock Island-Moline, IL.

Rank: 94.

KLJB-TV Ch. 18

(Operates satellite KGWB-TV, Burlington)

Network Service: FOX

Licensee: Quad Cities Television Acquisition Corp., 937 E. 53rd St., Davenport, IA

52807

Studio: 937 E. 53rd St., Suite D, Davenport, IA 52807.

Malling Address: 937 E. 53rd St., Suite D, Davenport, IA 52807.

Phone: 319-386-1818. Fax: 319-386-8543

E-mail: qandc@kljb.com

Web Site: http://www.kljb.com

Technical Facilities: Channel No. 18 (494-500 MHz). Authorized power: 2950-kw max. visual, 295-kw aural. Antenna: 1014-ft above av. terrain, 945-ft. above ground, 1736-ft. above sea level.

46

Latitude 41° 19' Longitude 90° 22'

Transmitter: 1-mi. S of Orion, IL; W side of Hwy. 150

Digital Facilities: Channel No. 49 (680-686 MHz). Power: 1000-kw max. visual. Antenna: 1128-ft above av. terrain, 1065-ft. above ground, 1818-ft. above sea level.

> Latitude 41° 18' 44 Longitude 90° 22' 45

FCC Digital File Number: BPCDT-19991028AFI. Granted: September 22, 2003.

Note: Latitude and longitude coordinates shown are based on the North American Datum of 1927 (NAD 27) as currently required by the Mass Media Bureau of the FCC.

Satellite Earth Station: Transmitter RCA; United Satellite Systems, 5-meter; Scientific-Atlanta, ISS, DX Antenna receivers.

Ownership: Grant Broadcasting Stations (Group Owner).

Began Operation: July 28, 1985.

Represented (sales): Blair Television.

Personnel:

Milton Grant, President & General Manager.

Tim Emmerson, Promotion Manager.

Brad Ruggles, Production Manager.

Jane Scheckel, Traffic Manager.

Kathleen S. DeBoeuf, Station Manager.

Randy Stone, General Sales Manager.

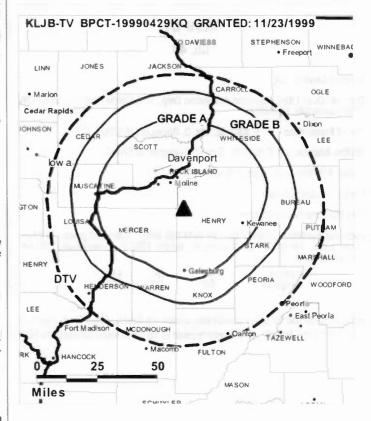
Don Bargmann, Chief Engineer.

Debbie Tram, Assistant Business Manager.

Debbie Tram, Assistant Business Manager.

John Bain, Program Manager.

Rates: On request.



© 2005 Warren Communications News

City of License: Davenport. Station DMA: Davenport, IA-Rock Island-Mollne, IL.

lank: 94.

GrandTotal	Cable TV Households	Non-cable TV Households	Total TV Households
Estimated Station Totals * Average Weekly Circulation (2004) Average Dally Circulation (2004)	210,170 104,801	133,370 48,346	343,540 153,147 60,690
CA-M DMA T-A-I	0-61	N	T-4-1

Station DMA Total	Cable	Non-cable	Total
	TV Households	TV Households	TV Households
Estimated Station Totals * Average Weekly Circulation (2004) Average Daily Circulation (2004)	193,660 98,075	110, 3 60 45,644	304,020 143,719 57,250

Other DMA Total	Cable	Non-cable	Total
	TV Households	TV Households	TV Households
Estimated Station Totals * Average Weekly Circulation (2004) Average Daily Circulation (2004)	16,510 6,726	23,010 2,702	39,520 9,428 3,440

^{*}Estimated station totals are sums of the Melsen TV and Cable TV household estimates for each county in which the station registers viewing of more than 5% as per the Nielsen Survey Methods.

KWQC-DT Ch. 56

Network Service: NBC.

Licensee: Young Broadcasting of Davenport Inc., 805 Brady St., Davenport, IA 52803.

Studio: 805 Brady St., Davenport, IA 52805.

Mailing Address: 805 Brady St., Davenport, IA 52805.

Phone: 563-383-7000. Fax: 563-383-7065.

Web Site: http://www.kwqc.com

Technical Facilities: Channel No. 56 (722-728 MHz). Authorized power: 1000-kw max. visual. Antenna: 1079-ft above av. terrain, 1064-ft. above ground, 1817-ft.

above sea level.

Latitude

41°

18'

44"

Longitude 90° 22' 46'

Note: Latitude and longitude coordinates shown are based on the North American Datum of 1927 (NAD 27) as currently required by the Mass Media Bureau of the FCC.

Ownership: Young Broadcasting Inc. (Group Owner).

Began Operation: January 15, 2003. Operating under Special Temporary Authority at 500-kw max. visual.

Personnel:

Jim Graham, Vice President & General Manager.

Trish Tague, Research & Marketing Director.

Cathle Whiteside, Station Manager.

John Hegeman, Operations Manager.

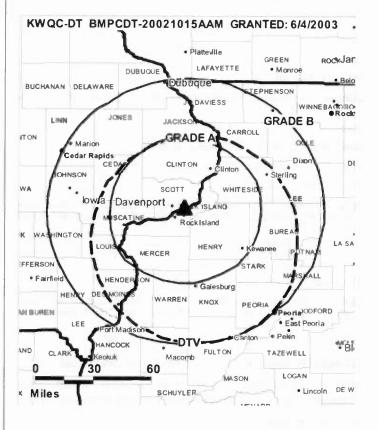
Allen Wiese, General Sales Manager.

Jeff Glass, Local Sales Manager.

Doug Retherford, News Director.

Doug Bierman, Chief Engineer.

Doug Bierman, Chief Engineer.



© 2005 Warren Communications News

Jeff Bilyeu, Program & Promotion Manager.

City of License: Davenport. Station DMA: Davenport, IA-Rock Island-Moline, IL.

Rank: 94.

KWQC-TV Ch. 6

Network Service: NBC.

Licensee: Young Broadcasting of Davenport Inc., 599 Lexington Ave., 47th Floor, New York, NY 10022.

Studio: 805 Brady St., Davenport, IA 52805.

Mailing Address: 805 Brady St., Davenport, IA 52805.

Phone: 563-383-7000. Fax: 563-383-7065.

Web Site: http://www.kwqc.com

Technical Facilities: Channel No. 6 (82-88 MHz). Authorized power: 100-kw visual, 10-kw aural. Antenna: 1342-ft above av. terrain, 1383-ft. above ground, 2049-ft.

above sea level.

Latitude 41° 32' 49° Longitude 90° 28' 35°

Transmitter: Middle Rd., 5-mi. E of Davenport.

Digital Facilities: Channel No. 56 (722-728 MHz). Power: 1000-kw max. visual. Antenna: 1079-ft above av. terrain, 1064-ft. above ground, 1817-ft. above sea level.

Latitude 41° 18' 44" Longitude 90° 22' 46"

FCC Digital File Number: BPCDT-19991027ABQ, Granted: June 04, 2003

Note: Latitude and longitude coordinates shown are based on the North American Datum of 1927 (NAD 27) as currently required by the Mass Media Bureau of the FCC.

Multichannel TV Sound: Stereo only.

Satellite Earth Station: Transmitter Larcan; SatCom, 7-meter; M/A-Com, Harris receivers

receivers.

News Services: UPI, AP

Ownership: Young Broadcasting Inc. (Group Owner).

Began Operation: October 31, 1949.
Represented (sales): Blair Television.

Represented (engineering): A. D. Ring PA.

Personnel:

Jim Graham, Vice President & General Manager.

Trish Tague, Research & Marketing Director.

Mary Ann Zack, Traffic Manager.

Cathle Whiteside, Station Manager.

John Hegeman, Operations Manager.

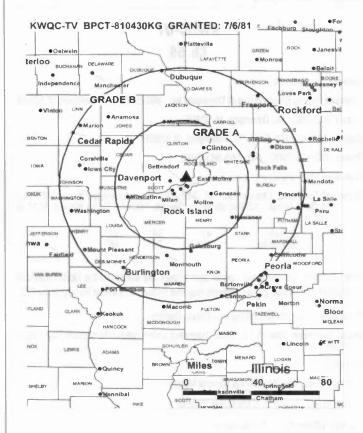
Jeff Bilyeu, Programming & Promotion Manager.

Allen Wiese, General Sales Manager.

Jeff Glass, Local Sales Manager

Doug Retherford, News Director.

Doug Bierman, Chlef Englneer.



© 2005 Warren Communications News

Rates: On request.

City of License: Davenport. Station DMA: Davenport, IA-Rock Island-Moline, IL

Rank: 94.

GrandTotal	Cable	Non-cable	Total
	TV Households	TV Households	TV Households
Estimated Station Totals * Average Weekly Circulation (2004) Average Daily Circulation (2004)	243,860 168,094	134,950 77,964	378,810 246,058 159,333
Station DMA Total	Cable	Non-cable	Total
	TV Households	TV Households	TV Households
Estimated Station Totals * Average Weekly Circulation (2004) Average Dally Circulation (2004)	193,660 155,706	110,360 74,087	304,020 229,793 152,054
Other DMA Total	Cable	Non-cable	Total
	TV Households	TV Households	TV Households
EstImated Station Totals * Average Weekly Circulation (2004) Average Daily Circulation (2004)	50,200 12,388	24,590 3,877	74,790 16,265 7,279

^{*}Estimated station totals are sums of the Nielsen TV and Cable TV household estimates for each county in which the station registers viewing of more than 5% as per the Nielsen Survey Methods.

KCCI

Ch. 8

Network Service: CBS.

Licensee: Hearst-Argyle Television Inc., 959 8th Ave., New York, NY 10019.

Studio: 888 9th St., Des Moines, IA 50309.

Mailing Address: 888 9th St., Des Molnes, IA 50309.

Phone: 515-247-8888. Fax: 515-471-8910. E-mail: desnews@theiowachannel.com

E man: doonews@moiowachamio.c

Web Site: http://www.kcci.com

Technical Facilities: Channel No. 8 (180-186 MHz). Authorized power: 316-kw visual, 31.6-kw aural. Antenna: 1938-ft above av. terrain, 2001-ft. above ground, 2969-ft. above sea level.

Latitude 41° 48' 35' Longitude 93° 37' 16"

Transmitter: 310 N.W. 134th Ave., Alleman.

Digital Facilities: Channel No. 31 (572-578 MHz). Power: 1000-kw max. visual. Antenna: 1857-ft above av. terrain, 1837-ft. above ground, 2807-ft. above sea level.

Latitude 41° 48¹ 35° Longitude 93° 37¹ 16°

FCC Digital File Number: BPCDT-970617KE. Granted: February 22, 2001

Note: Latitude and longitude coordinates shown are based on the North American Datum of 1927 (NAD 27) as currently required by the Mass Media Bureau of the FCC.

Multichannel TV Sound: Stereo only

Satellite Earth Stations: Transmitter Larcan; RCA, 3.6-meter Ku-band; Scientific-Atlanta, 4.6-meter C-band; Prodelin, 5-meter C-band; Microdyne, 5-meter KC-band; Scientific-Atlanta, 7-meter C-band; Varian, Scientific-Atlanta, Microdyne, M/A-Com, DX Communications receivers.

SNG Mobile Dish: BAF, 2.3-meter Ku-band.

News Services: CNN Newsource, CBS Newspath, AP.

Dwnership: Hearst-Argyle Television Inc. (Group Owner)

Began Operation: July 31, 1955. Merger of Cowles Broadcasting into H & C Communications approved by FCC October 24, 1984 (Television Digest, Vol. 24:26, 35). Sale to Pulitzer Broadcasting approved by FCC July 30, 1993 (Vol. 33:8, 14, 23, 32, 37). Sale to present owner by Pulitzer approved by FCC August 24, 1999 (Vol. 38:22, 48).

Represented (sales): Eagle Television Sales.

Represented (legal): Verner, Lilpfert, Bernhard, McPherson & Hand.

Represented (engineering): John F, X. Browne & Associates PC.

Personnel:

Paul Fredericksen, Vice President & General Manager.

Nanci Elder, Marketing & Sales Promotion Director.

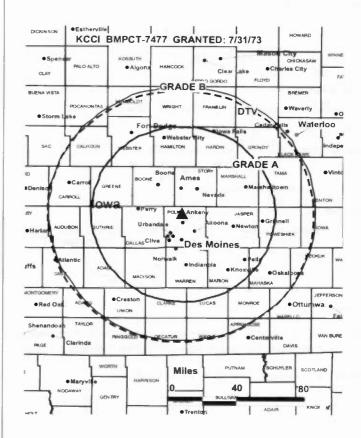
Mike Cunningham, Promotion Director.

Lynn Ramsey, Traffic Manager.

Bob Day, Operations & Production Manager.

Dave Porepp, General Sales Manager & Local Sales Manager.

Anne Marie Caudron, National Sales Manager.



© 2005 Warren Communications News

Dave Busiek, News Director.

Steve Houg, Chief Engineer.

Irma Davis, Business Manager.

Rates: On request.

ConndTotal

City of License: Des Moines. Station DMA: Des Moines-Ames, IA. Rank: 73.

Grand Total	Cable TV Households	Non-cable TV Households	Total TV Households
Estimated Station Totals * Average Weekly Circulation (2004) Average Daily Circulation (2004)	276,260 204,293	199,530 137,038	475,790 341,331 208,740
Station DMA Total	Cable TV Households	Non-cable TV Households	Total TV Households
Estimated Station Totals * Average Weekly Circulation (2004) Average Daily Circulation (2004)	224,810 185,053	173,620 129,950	398,430 315,003 195,570
Other DMA Total	Cable	Non-cable	Total

Other DMA Total	Cable TV Households	Non-cable TV Households	Total TV Households
Estimated Station Totals * Average Weekly Circulation (2004) Average Daily Circulation (2004)	51,450 19,240	25,910 7,088	77,360 26, 328 13,170

^{*}Estimated station totals are sums of the Nielsen TV and Cable TV household estimates for each county in which the station registers viewing of more than 5% as per the Nielsen Survey Methods.

KCCI-DT

Ch. 31

Network Service: CBS.

Grantee: Hearst-Argyle Television Inc., 959 8th Ave., New York, NY 10019.

Studio: 888 9th St., Des Moines, IA 50309

Mailing Address: 888 9th St., Des Moines, IA 50309

Phone: 515-247-8888. Fax: 515-471-8910.

E-mail: desnews@theiowachannel.com

Web Site: http://www.kcci.com

Technical Facilities: Channel No. 31 (572-578 MHz). Authorized power: 1000-kw max. visual. Antenna: 1857-ft above av. terrain, 1837-ft. above ground, 2807-ft.

above sea level.

Latitude 41° 48' 35" Longitude 93° 37' 16"

Transmitter: 310 N.W. 134th Ave., Alleman.

Note: Latitude and longitude coordinates shown are based on the North American Datum of 1927 (NAD 27) as currently required by the Mass Media Bureau of the FCC.

Ownership: Hearst-Argyle Television Inc. (Group Owner)

Began Operation: July 1, 2002. Operating under Special Temporary Authority at 377-kw max, visual.

Represented (sales): Eagle Television Sales.

Represented (legal): Verner, Liipfert, Bernhard, McPherson & Hand,.

Represented (engineering): John F. X. Browne & Associates PC.

Personnel:

Paul Frederickson, Vice President & General Manager

Nanci Elder, Marketing & Sales Promotion Director.

Mike Cunningham, Promotion Director.

Lynn Ramsey, Traffic Manager.

Robert Day, Operations & Program Manager.

Dave Porepp, General Sales Manager & Local Sales Manager.

Anne Marie Caudron, National Sales Manager.

Dave Busiek, News Director.

Steve Houg, Chief Engineer.

Irma Davis, Business Manager.

City of License: Des Moines. Station DMA: Des Moines-Ames, IA. Rank: 73.

KDSM-DT Ch. 16

Network Service: FOX.

Grantee: KDSM Licensee, 10706 Beaver Dam Rd., Cockeysville, MD 21030.

Studio: 4023 Fleur Dr., Des Moines, IA 50321.

Mailing Address: 4023 Fleur Dr., Des Moines, IA 50321.

Phone: 515-287-1717. Fax: 515-287-0064.

E-mail: comments@kdsm17.com
Web Site: http://www.kdsm17.com

Technical Facilities: Channel No. 16 (482-488 MHz). Authorized power: 1000-kw

max. visual. Antenna: 1932-ft above av. terrain, 1900-ft. above ground.

Latitude Longitude 41° 93° 49' 36' 47° 56°

Note: Latitude and longitude coordinates shown are based on the North American Datum of 1927 (NAD 27) as currently required by the Mass Media Bureau of the FCC.

Ownership: Sinclair Broadcast Group Inc. (Group Owner).

Began Operation: April 19, 2002. Standard Definition. Operating under Special Temporary Authority at 9-kw max. visual.

Represented (sales): Millennium Sales & Marketing.

Personnel:

Jared Van Egdom, Promotion Manager.

Mary Hyatt, Traffic Manager.

Ted Stephens, Vice President & General Manager.

Mike Wilson, General Sales Manager.

Doug Hammonds, Chief Engineer.

Brent Steemkern, Business Manager.

Julie Quick-Alcorn, Program Director.

City of License: Des Moines. Station DMA: Des Moines-Ames, IA. Rank: 73.

KDSM-TV Ch. 17

Network Service: FOX.

Licensee: KDSM Licensee LLC, 10706 Beaver Dam Rd., Cockeysville, MD 21030

Studio: 4023 Fleur Dr., Des Moines, IA 50321.

Mailing Address: 4023 Fleur Dr., Des Moines, IA 50321.

Phone: 515-287-1717. Fax: 515-287-0064.

E-mail: comments@kdsm17.com Web Site: http://www.kdsm.com

Technical Facilities: Channel No. 17 (488-494 MHz). Authorized power: 3110-kw max. visual, 311-kw aural. Antenna: 1516-ft above av. terrain, 1539-ft. above

ground, 2509-ft. above sea level.

Latitude

Longitude

01.2"

Holds CP for change to 3030-kw max. visual, 2008-ft above av. terrain, 1965-ft. above ground, 2961-ft. above sea level; lat. 41° 48' 47", long. 93° 36' 56", BMPCT-20010323ACI.

Transmitter: 0.4-mi. W of U.S. 69, 0.4-mi. S of N.E. 134th Ave.

Digital Facilities: Channel No. 16 (482-488 MHz). Power: 1000-kw max. visual. Antenna: 1932-ft above av. terrain, 1900-ft. above ground.

> Latitude Longitude

939

49 36

56

FCC Digital File Number: BPCDT-19991028ACE. Granted: May 07, 2001.

Note: Latitude and longitude coordinates shown are based on the North American Datum of 1927 (NAD 27) as currently required by the Mass Media Bureau of the FCC.

Satellite Earth Stations: Transmitter RCA; AFC, 4-meter Ku-band; Prodelin, 5meter C-band; M/A-Com, 5-meter C-band; M/A-Com receivers.

News Service: Fox NewsEdge.

Ownership: Sinclair Broadcast Group Inc. (Group Owner).

Began Operation: March 14, 1983. Sale to Better Communications by Duchossois Communications approved by FCC April 24, 1991 (Television Digest, Vol. 30:49). Sale to Duchossois by William J. Trout, Raymond J. Gazzo & Carl G. Goldsberry approved by FCC April 19, 1985 (Vol. 25:8). Sale to present owner from Better Communications Inc. approved by FCC March 28, 1997. (Vol. 36:16).

Represented (sales): Millennium Sales & Marketing.

Represented (legal): Dow, Lohnes & Albertson PLLC.

Personnel:

Ted Stephens, Vice President & General Manager.

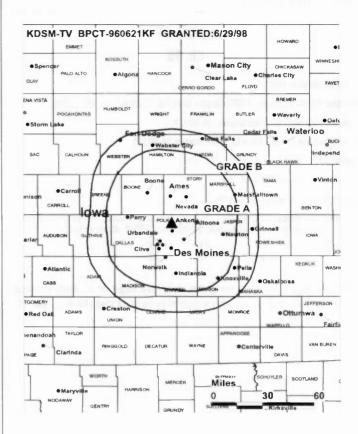
Jared Van Egdom, Promotion Manager,

Mary Hyatt, Traffic Manager.

Mike Wilson, General Sales Manager.

Doug Hammonds, Chief Engineer.

Brent Steemkem, Business Manager.



© 2005 Warren Communications News

Julie Quick-Alcorn, Program Coordinator.

Highest 30 Sec. Rate: \$1300.

City of License: Des Moines, Station DMA: Des Moines-Ames, IA, Rank: 73.

GrandTotal	Cable	Non-cable	Total
	TV Households	TV Households	TV Households
Estimated Station Totals * Average Weekly Circulation (2004) Average Daily Circulation (2004)	274,930 115,428	187,040 83,606	461,970 199,034 68,889

Station DMA Total	Cable	Non-cable	Total
	TV Households	TV Households	TV Households
Estimated Station Totals * Average Weekly Circulation (2004)	223,580	173,620	397,200
	106,607	81,263	187,870
Average Daily Circulation (2004)			66,016

Other DMA Total	Cable	Non-cable	Total
	TV Households	TV Households	TV Households
Estimated Station Totals * Average Weekly Circulation (2004) Average Daily Circulation (2004)	51,350 8,821	13,420 2,343	64,770 11,164 2,873

[&]quot;Estimated station totals are sums of the Nielsen TV and Cable TV household estimates for each county in which the station registers viewing of more than 5% as per the Nielsen Survey Methods,

WHO-DT Ch. 19

Network Service: NBC.

Grantee: New York Times Management Services, 2202 N. Westshore Blvd., Suite 370,

Tampa, FL 33607.

Studio: 1801 Grand Ave., Des Moines, IA 50309.

Mailing Address: 1801 Grand Ave., Des Moines, IA 50309.

Phone: 515-242-3500. Fax: 515-242-3796.

E-mail: jim.boyer@whotv.com

Web Site: http://www.whotv.com

Technical Facilities: Channel No. 19 (500-506 MHz). Authorized power: 550-kw max. visual. Antenna: 1998-ft above av. terrain, 1965-ft. above ground, 2959-ft. above

sea level.

Latitude 41° 49' 47" Longitude 93° 36' 56"

Note: Latitude and longitude coordinates shown are based on the North American Datum of 1927 (NAD 27) as currently required by the Mass Media Bureau of the FCC.

Ownership: The New York Times Co. (Group Owner).

Began Operation: February 9, 2002. High Definition.

Represented (sales): Millennium Sales & Marketing.

Personnel:

Jim Boyer, President & General Manager.

Dan Lyons, General Sales Manager.

Brian Anstoetter, Local Sales Manager,

Mark Ginther, News Director.

Brad Olk, Chief Engineer.

Rebecca Jess, Controller.

David Peterson, Program Coordinator.

Mandy Zook, Marketing & Research Director.

Tim Gardner, Promotion Director & Creative Services Director.

Zoe Goedicke, Traffic Manager.

City of License: Des Molnes. Station DMA: Des Moines-Ames, IA. Rank: 73.

WHO-TV Ch. 13

Network Service: NBC

Licensee: New York Times Management Services, 2202 N. Westshore Blvd., Suite 370, Tampa, FL 33607.

Studio: 1801 Grand Ave., Des Moines, IA 50309.

Mailing Address: 1801 Grand Ave., Des Moines, IA 50309.

Phone: 515-242-3500. Fax: 515-242-3796.

E-mail: jlm.boyer@whotv.com
Web Site: http://www.whotv.com

Technical Facilities: Channel No. 13 (210-216 MHz). Authorized power: 316-kw max. & 224-kw horizontal visual, 47.4-kw & 33.5-kw horizontal aural. Antenna: 1970-ft above av. terrain, 1955-ft. above ground, 2988-ft. above sea level.

Latitude 41° 48' 33" Longitude 93° 36' 53"

Transmitter: 199 N.W. 134th St., Alleman

Digital Facilities: Channel No. 19 (500-506 MHz). Power: 550-kw max. visual. Antenna: 1998-ft above av. terraln, 1965-ft. above ground, 2959-ft. above sea level.

Latitude 41° 49' 47' Longitude 93° 36' 56'

Note: Latitude and longitude coordinates shown are based on the North American Datum of 1927 (NAD 27) as currently required by the Mass Media Bureau of the FCC.

Multichannel TV Sound: Stereo only.

Satellite Earth Station: Transmitter Harris; SatCom, 7-meter; Scientific-Atlanta,

Microwave Assoc. receivers.

News Service: AP.

Ownership: The New York Times Co. (Group Owner).

Began Operation: April 15, 1954.

Represented (sales): Millennium Sales & Marketing.
Represented (engineering): Denny & Associates PC.

Personnel:

Jim Boyer, President & General Manager.

Dan Lyons, General Sales Manager.

Brian Anstoetter, Local Sales Manager.

Mark Ginther, News Director.

Brad Olk, Chief Engineer.

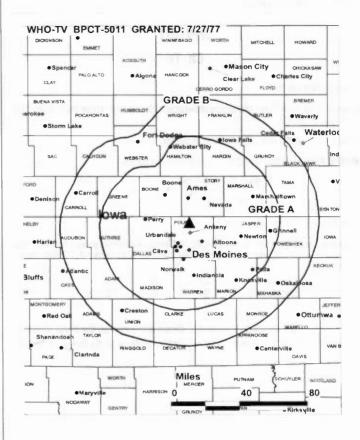
Rebecca Jess, Controller.

David Peterson, Program Coordinator.

Mandy Zook, Marketing & Research Director.

Tim Gardner, Promotion & Creative Services Director.

Zoe Goedicke, Traffic Manager.



© 2005 Warren Communications News

Rates: On request.

City of License: Des Moines. Station DMA: Des Moines-Ames, IA. Rank: 73.

GrandTotal	Cable	Non-cable	Total
	TV Households	TV Households	TV Households
Estimated Station Totals * Average Weekly Circulation (2004) Average Daily Circulation (2004)	266,170 193,588	205,540 137,173	471,710 330,761 187,879

Station DMA Total	Cable	Non-cable	Total
	TV Households	TV Households	TV Households
Estimated Station Totals * Average Weekly Circulation (2004) Average Daily Circulation (2004)	224,810 176,015	173,620 128,969	398,430 304,984 175,227

Other DMA Total	Cable	Non-cable	Total
	TV Households	TV Households	TV Households
Estimated Station Totals * Average Weekly Circulation (2004) Average Daily Circulation (2004)	41,360 17,573	31,920 8,204	73,280 25,777 12,652

^{*}Estimated station totals are sums of the Nielsen TV and Cable TV household estimates for each county in which the station registers viewing of more than 5% as per the Nielsen Survey Methods.

KFXB Ch. 40 (Satellite of KFXA, Cedar Rapids)

Network Service: IND.

Licensee: Dubuque TV Ltd. Partnership, 744 Main St., Dubuque, IA 52001.

Studio: 600 Old Marion Rd. NE, Cedar Rapids, IA 52402.

Mailing Address: 600 Old Marion Rd. N.E., Cedar Rapids, IA 52402.

Phone: 319-393-2800. Fax: 319-395-7028.

Technical Facilities: Channel No. 40 (626-632 MHz). Authorized power: 537-kw max. visual, 53.7-kw aural. Antenna: 841-ft above av. terrain, 837-ft. above ground, 1661-ft. above sea level.

Latitude 42° 31' 05" Longitude 90° 37' 16"

Holds CP for change to 5000-kw max. visual, 872-ft above av. terraln, 817-ft. above ground, 1676-ft. above sea level; lat. 42° 31 $^{\circ}$ 09 $^{\circ}$, long. 90° 37 $^{\circ}$ 11 $^{\circ}$, BPCT-960711KS.

Transmitter: 0.7-mi. N of Illinois state line, 0.75-mi. W of Hwy. 35, Grant County, WI.

Digital Facilities: Channel No. 43 (644-650 MHz). Power: 1000-kw max. visual. Antenna: 860-ft above av. terrain, 817-ft. above ground.

Latitude 42° 31' 09 Longitude 90° 37' 11

FCC Digital File Number: BPCDT-19991028ACY. Granted: May 08, 2001.

Note: Latitude and longitude coordinates shown are based on the North American Datum of 1927 (NAD 27) as currently required by the Mass Media Bureau of the FCC.

Satellite Earth Stations: Prodelin, 4.2-meter; Calstar, 4.6-meter; Scientific-Atlanta, Avantek receivers.

News Service: AP.

Ownership: Dubuque TV Ltd. Partnership (Group Owner).

Began Operation: June 1, 1970. Left air October 3, 1974. Sale to Lloyd Hearing Aid Corp. approved by FCC June 29, 1976. Resumed operation September 12, 1976. Sale to The Commercial Dispatch Publishing Co. approved by FCC September 13, 1979. Sale to Dubuque TV Ltd. Partnership approved by FCC February 8, 1985. Sale to Sage Broadcasting Corp. of Dubuque approved by FCC March 25, 1988, but sale was not consummated. Sale to Christian Television Corp. Inc. approved by FCC August 2, 2004, but not yet consummated.

Represented (sales):

Personnel:

Joseph Denk, General Manager.

Greg Stuart, Production Manager.

Tamle Cook, Traffic Manager.

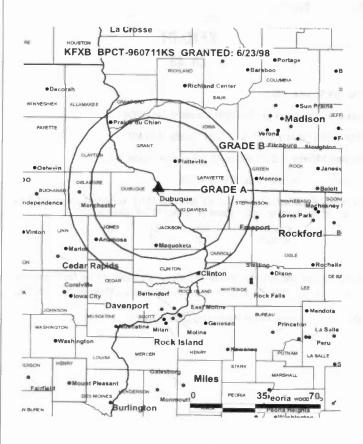
Jim Stoos, Local Sales Manager.

Edward Baugh, National Sales Manager.

Gary Haverland, Chief Engineer.

Connie Bartels, Business Manager.

Larry Blum, Program Director.



© 2005 Warren Communications News

Highest 30 Sec. Rate: \$220. City of License: Dubuque.

Station DMA: Cedar Rapids-Waterloo-lowa City-Dubuque, IA. Rank: 88.

GrandTotal	Cable	Non-cable	Totał
	TV Households	TV Households	TV Households
Estimated Station Totals * Average Weekly Circulation (2004) Average Daily Circulation (2004)	58,150 19,741	43,680 5,965	101,830 25,706 8,125
Station DMA Total	Cable	Non-cable	Total
	TV Households	TV Households	TV Households
Estimated Station Totals * Average Weekly Circulation (2004) Average Daily Circulation (2004)	33,230 13,527	17,090 2,648	50,320 16,175 5,085
Other DMA Total	Cable	Non-cable	Total
	TV Households	TV Households	TV Households
Estimated Station Totals * Average Weekly Circulation (2004) Average Daily Circulation (2004)	24,920 6,214	26,590 3,317	51,510 9,531 3,040

^{*}Estimated station totals are sums of the Nielsen TV and Cable TV household estimates for each county in which the station registers viewing of more than 5% as per the Nielsen Survey Methods.

KFXB-DT

Ch. 43

Network Service: IND.

Grantee: Dubuque TV LP, Box 1090, Cleveland, OH 52004 Studio: 600 Old Marion Rd. N.E., Cedar Rapids, IA 52402.

Mailing Address: 600 Old Marion Rd. N.E., Cedar Rapids, IA 52402.

Phone: 563-556-2800. Fax: 319-395-7028.

Technical Facilities: Channel No. 43 (644-650 MHz). Authorized power: 1000-kw

max. visual. Antenna: 860-ft above av. terrain, 817-ft. above ground.

Latitude Longitude

42° 90° 311

09"

Note: Latitude and longitude coordinates shown are based on the North American Datum of 1927 (NAD 27) as currently required by the Mass Media Bureau of the FCC.

Ownership: Dubuque TV Ltd. Partnership (Group Owner).

Began Operation: June 12, 2002. Standard Definition. Operating under Special Temporary Authority at 1.07-kw max. visual.

Represented (sales):

Personnel:

Joseph Denk, General Manager.

Greg Stuart, Production Manager.

Tamle Cook, Traffic Manager.

Jim Stoos, Local Sales Manager.

Edward Baugh, National Sales Manager.

Gary Haverland, Chief Engineer.

Connie Bartels, Business Manager.

Larry Blum, Program Director.

City of License: Dubuque.

Station DMA: Cedar Rapids-Waterloo-lowa City-Dubuque, IA. Rank: 88.

KWKB Ch. 20

Network Service: WBN.

Licensee: KM Television of Iowa LLC, 3654 W. Jarvis Ave., Skokie, IL 60076.

Studio: 1547 Baker Ave., West Branch, IA 52358

Mailing Address: 1547 Baker Ave., West Branch, IA 52358. Phone: 319-643-5952; 847-674-0864. Fax: 319-643-3124.

E-mail: markrobbins@kwkb.com Web Site: http://www.kwkb.com

Technical Facilities: Channel No. 20 (506-512 MHz). Authorized power: 5000-kw visual. Antenna: 1442-ft above av. terrain, 1492-ft. above ground, 2212-ft. above

sea level.

Latitude 29" Longitude 91° 10"

Digital Facilitles: Channel No. 25 (536-542 MHz). Power: 900-kw max. visual.

Antenna: 1374-ft above av. terrain, 1347-ft. above ground.

Latitude Longitude

FCC Digital File Number: BPCDT-19991020AAN. Granted: May 04, 2001

Note: Latitude and longitude coordinates shown are based on the North American Datum of 1927 (NAD 27) as currently required by the Mass Media Bureau of the FCC.

Multichannel TV Sound: Stereo only.

Ownership: KM Communications Inc. (Group Owner).

Began Operation: August 22, 1999.

Represented (engineering): Cohen, Dippell & Everlst PC.

Personnel:

Mark Robbins, General Manager.

Dennis Doyle, Local Sales Manager.

Jeff Hoffman, Chief Engineer.

Trish Juchter, Program Director.

Aaron Spears, Production Manager.

Jennifer Mundell, Business Manager.

Robin McAllister, National Accounts Manager.


April Wright, Promotions Manager.

Kyle Mulford, Traffic Manager.

Rates: On request.

City of License: Iowa City.

Station DMA: Cedar Rapids-Waterloo-Iowa City-Dubuque, IA. Rank: 88.



© 2005 Warren Communications News

GrandTotal	Cable	Non-cable	Total
	TV Households	TV Households	TV Households
Estimated Station Totals * Average Weekly Circulation (2004) Average Daily Circulation (2004)	218,350 46,479	154,160 23,019	372,510 69,498 18,257

Station OMA Total	Cable	Non-cable	Total
	TV Households	TV Households	TV Households
Estimated Station Totals * Average Weekly Circulation (2004) Average Dally Circulation (2004)	207,660 45,078	72,860 16,594	280,520 61,672 17,349

Other OMA Total	Cable	Non-cable	Total
	TV Households	TV Households	TV Households
Estimated Station Totals * Average Weekly Circulation (2004) Average Dally Circulation (2004)	10,690 1,401	81,300 6,425	91,990 7,826 908

^{*}Estimated station totals are sums of the Nielsen TV and Cable TV household estimates for each county in which the station registers viewing of more than 5% as per the Nielsen Survey Methods.

KWKB-DT Ch. 25

Network Service: WBN.

Grantee: KM Television of Iowa LLC, 3654 W. Jarvis Ave., Skokie, IL 60076.

Studio: 1547 Baker Ave., West Branch, IA 52358.

Mailing Address: 1547 Baker Ave., West Branch, IA 60076. Phone: 319-643-5952; 847-674-0864. Fax: 319-643-3124.

E-mail: wb20@kwkb.com

Web Site: http://www.kwkb.com

Technical Facilities: Channel No. 25 (536-542 MHz). Authorized power: 900-kw max visual. Antenna: 1374-ft above av. terrain, 1347-ft. above ground.

Latitude Longitude 41° 91°

29" 10"

Note: Latitude and longitude coordinates shown are based on the North American Datum of 1927 (NAD 27) as currently required by the Mass Media Bureau of the FCC.

Ownership: KM Communications Inc. (Group Owner).

Began Operation: March 27, 2002. Standard Definition. Operating under Special Temporary Authority at 2.7-kw max. visual.

Personnel:

Mark Culbertson, General Manager.

Jeff Hoffman, Chief Engineer.

Mike Knoll, General Sales Manager.

Brian Nugent, Program & Promotions Director.

City of License: Iowa City.

Station DMA: Cedar Rapids-Waterloo-lowa City-Dubuque, IA. Rank: 88.

KIMT Ch. 3

Network Service: CBS

Licensee: Media General Broadcasting of South Carolina Holdings, Inc., 333 E. Franklin St., Richmond, VA 23219.

Studio: 112 N. Pennsylvania, Mason City, IA 50401

Mailing Address: 112 N. Pennsylvania, Mason City, IA 50401.

Phone: 641-423-2540. Fax: 641-423-9309.

E-mail: mail@kimt.com

Web Site: http://www.kimt.com

Technical Facilities: Channel No. 3 (60-66 MHz). Authorized power: 97.7-kw visual, 20-kw aural. Antenna: 1550-ft above av. terrain, 1565-ft. above ground, 2801-ft. above sea level.

Latitude 43° 22' 20" Longitude 92° 49' 59"

Transmitter: 3.5-mi. E of St. Ansgar.

Digital Facilities: Channel No. 42 (638-644 MHz). Power: 1000-kw max. visual. Antenna: 1467-ft above av. terrain, 1493-ft. above ground.

Latitude 43° 22' 20° Longitude 92° 49' 59°

FCC Digital File Number: BMPCDT-20000501ACT. Granted: February 22, 2001.

Note: Latitude and longitude coordinates shown are based on the North American Datum of 1927 (NAD 27) as currently required by the Mass Media Bureau of the FCC.

Satellite Earth Stations: Transmitter Harris; Scientific-Atlanta, 3-meter; Scientific-Atlanta, 3.7-meter; Scientific-Atlanta, 4.5-meter; Scientific-Atlanta, 7.5-meter; Scientific-Atlanta, Harris, DX Antenna receivers.

News Service: AP.

Ownership: Media General Inc. (Group Owner).

Began Operation: May 15, 1954. Sale to Daily Telegraph Printing Co. by Lee Enterprises approved by FCC April 22, 1980 (Television Digest, Vol. 20:1). Sale to Spartan Communications by Daily Telegraph Printing Co. approved by FCC June 12, 1984 (Vol. 24:15). Sale to present owner by Spartan Communications Inc. approved by FCC March 22, 2000.

Represented (sales): Harrington, Righter & Parsons Inc.

Represented (legal): Dow, Lohnes & Albertson PLLC.

Personnel:

Steve Martinson, Vice President & General Manager.

Tony Dahle, Production Manager.

Mike Galllon, Traffic Manager.

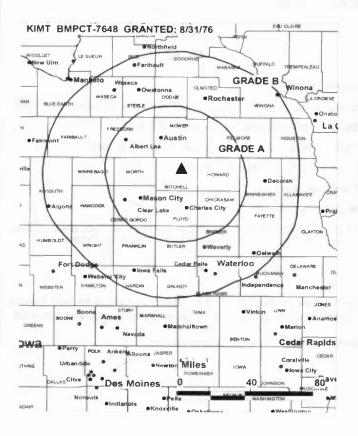
Michael Fitzgerald, General Sales Manager.

Wayne Kohlhaas, National Sales Manager.

Dave Wertheimer, News Director.

Steve Reiter, Chief Engineer.

Karen Bird, Business Manager.



© 2005 Warren Communications News

Jerome R. Risting, Program Director.

Highest 30 Sec. Rate: \$800.

City of License: Mason City.

Station DMA: Rochester, MN-Mason City, IA-Austin, MN. Rank: 153.

GrandTotal	Cable	Non-cable	Total
	TV Households	TV Households	TV Households
Estimated Station Totals * Average Weekly Circulation (2004) Average Daily Circulation (2004)	135,360 75,647	101,670 39,144	237,030 114,791 61,753

Station DMA Total	Cable	Non-cable	Total
	TV Households	TV Households	TV Households
Estimated Station Totals * Average Weekly Circulation (2004) Average Daily Circulation (2004)	92,300 66,570	49,000 29,783	141,300 96,353 53,323

Other DMA Total	Cable	Non-cable	Total
	TV Households	TV Households	TV Households
Estimated Station Totals * Average Weekly Circulation (2004) Average Daily Circulation (2004)	43,060 9,077	52,670 9,361	95,730 18,438 8,430

^{*}Estimated station totals are sums of the Nielsen TV and Cable TV household estimates for each county in which the station registers viewing of more than 5% as per the Nielsen Survey Methods.

KIMT-DT Ch. 42

Network Service: CBS.

Grantee: Media General Broadcasting Inc., 333 E. Franklin St., Richmond, VA 23219.

Studio: 112 N. Pennsylvania Ave., Mason City, IA 50401.

Mailing Address: 112 N. Pennsylvania Ave., Mason City, IA 50401.

Phone: 641-423-2540. Fax: 641-423-9309.

E-mail: mail@kimt.com

Web Site: http://www.kimt.com

Technical Facilities: Channel No. 42 (638-644 MHz). Authorized power: 1000-kw max. visual. Antenna: 1467-ft above av. terrain, 1493-ft. above ground.

Latitude

Latitude

43°

22'

20"

Note: Latitude and longitude coordinates shown are based on the North American Datum of 1927 (NAD 27) as currently required by the Mass Media Bureau of the FCC.

Ownership: Media General Inc. (Group Owner).

Began Operation: May 1, 2002.

Represented (sales): Continental Television Sales.

Represented (legal): Dow, Lohnes & Albertson PLLC.

Personnel:

Steve Martinson, Vice President & General Manager.

Tony Dahle, Production Manager.

Mike Gallion, Traffic Manager.

Mike Fitzgerald, General Sales Manager.

Wayne Kohlhaas, National Sales Manager.

Dave Wertheimer, News Director.

Steve Reiter, Chief Engineer,

Karen Bird, Business Manager.

Jerome R. Risting, Program Director.

City of License: Mason City.

Station DMA: Rochester, MN-Mason City, IA-Austin, MN. Rank: 153.

KFPX Ch. 39

Network Service: PAX.

Licensee: Paxson Communications Corp., 601 Clearwater Park Rd., West Palm Beach,

FL 33401

Studio: 4570 114th St., Urbandale, IA 50322.

Mailing Address: 1801 Grand Ave., Des Moines, IA 50309 Phone: 515-242-3500; 515-331-3939. Fax: 515-242-3784.

E-mail: dan.lyons@whotv.com

Web Site: http://www.pax.desmoines.tv

Technical Facilities: Channel No. 39 (320-626 MHz). Authorized power: 4440-kw max. visual. Antenna: 525-ft above av. terrain, 469-ft. above ground, 1450-ft. above sea level.

Latitude Longitude

Transmitter: S side of Rte. 23, approx. 2.64-m. W of Baxter.

Note: Latitude and longitude coordinates shown are based on the North American Datum of 1927 (NAD 27) as currently required by the Mass Media Bureau of the FCC.

Ownership: Paxson Communications Corp. (Group Owner).

Began Operation: August 31, 1998.

Represented (sales): Millennium Sales & Marketing

Personnel:

Jim Boyer, General Manager.

James McNab, Production Manager.

Victoria Galinsky, Traffic Manager.

Dan Lyons, General & Local Sales Manager

Dave Ohmstede, Chief Engineer.

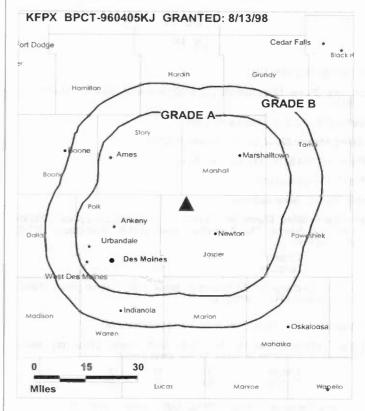
Marsha Theis, Business Manager.

Rates: On request.

City of License: Newton. Station DMA: Des Moines-Ames, IA. Rank: 73.

Television & Cable Factbook: ONLINE

For information, call 800-771-9202 www.factbookonline.com



© 2005 Warren Communications News

GrandTotal	Cable	Non-cable	Total
	TV Househo	olds TV Households	TV Households
Estimated Station Totals * Average Weekly Circulation (2004) Average Daily Circulation (2004)	222,82 30,50		325,280 38,700 9,047
Station DMA Total	Cable	Non-cable	Total
	TV Househo	olds TV Households	TV Households
Estimated Station Totals * Average Weekly Circulation (2004) Average Daily Circulation (2004)	211,07 28,95		312,120 37,029 8,692
Other DMA Total	Cable	Non-cable	Total
	TV Househo	olds TV Households	TV Households
Estimated Station Totals * Average Weekly Circulation (2004) Average Dally Circulation (2004)	11,75 1,55		13,160 1,671 355

^{*}Estimated station totals are sums of the Nielsen TV and Cable TV household estimates for each county in which the station registers viewing of more than 5% as per the Nielsen Survey Methods.

KYOU-TV Ch. 15

Network Service: UPN, FOX,

Licensee: Ottumwa Media Holdings LLC, 6100 Fairview Rd., Suite 600, Charlotte, NC

20210

Studio: 820 W. 2nd St., Otturnwa, IA 52501.

Mailing Address: 820 W. 2nd St., Ottumwa, IA 52501.

Phone: 641-684-5415. Fax: 641-682-5173.

E-mail: kyoutv@lisco.com

Web Site: http://www.waittmedia.com

Technical Facilities: Channel No. 15 (476-482 MHz). Authorized power: 2090-kw max. visual. Antenna: 1191-ft above av. terrain, 1161-ft. above ground, 1913-ft. above sea level.

Latitude 41° 11' 42' Longitude 91° 57' 15

Holds CP for change to 1184-ft above av. terrain, 1158-ft. above ground, 1909-ft above sea level; BPCT-19991027AAM.

Transmitter: 1.3-mi. NNE of State Hwys. 1 & 78 in Richland Twp.

Digital Facilities: Channel No. 14 (470-476 MHz). Power: 700-kw max. visual. Antenna: 1188-ft above av. terrain, 1158-ft, above ground.

Latitude 41° 11' 42 Longitude 91° 57' 15

FCC Digital File Number: BPCDT-19991027AAR. Granted: July 05, 2001.

Note: Latitude and longitude coordinates shown are based on the North American Datum of 1927 (NAD 27) as currently required by the Mass Media Bureau of the FCC.

Satellite Earth Stations: AFC, Ku-band; ADM, KC-band; KLM, 3.9-meter C-band; KLM, 4.8-meter C-band; M/A-Com, KLM, General Instrument receivers.

Ownership: Ottumwa Media Holdings LLC.

Began Operation: June 2, 1986. Left air 1986; resumed operation June 29, 1987. Sale to Waitt Broadcasting Inc. by Public Interest Broadcast Group Inc. approved by FCC January 26, 1999. Sale to present owner by Waitt Broadcasting Inc. approved by FCC October 31, 2003.

Represented (legal): Thomas B. Henson.

Represented (sales): Millennium Sales & Marketing.

Personnel:

Eric Wertheim, General Manager.

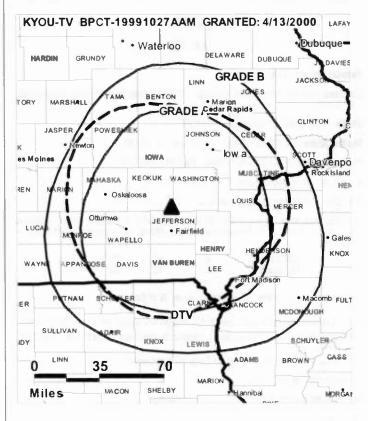
Jim Cagwin, Production Manager.

Dianne Little, General Sales Manager.

Phil Benjamin, Chief Engineer.

Dave Cecil, Program Director & Traffic Manager.

Rates: On request.



© 2005 Warren Communications News

City of License: Ottumwa. Station DMA: Ottumwa, IA-Kirksville, MO. Rank: 200.

GrandTotal	Cable	Non-cable	Total
	TV Households	TV Households	TV Households
Estimated Station Totals * Average Weekly Circulation (2004) Average Daily Circulation (2004)	73,450 27,091	86,970 18,657	160,420 45,748 15,104

Station DMA Total	Cable TV Households	Non-cable TV Households	Total TV Households
Estimated Station Totals *	27,770	20,430	48,200
Average Weekly Circulation (2004) Average Daily Circulation (2004)	13,072	5,777	18,849 7,294

Other DMA Total	Cable TV Households	Non-cable TV Households	Total TV Households
Estimated Station Totals *	45,680	66,540	112,220
Average Weekly Circulation (2004) Average Daily Circulation (2004)	14,019	12,880	26,899 7,810

^{*}Estimated station totals are sums of the Nielsen TV and Cable TV household estimates for each county in which the station registers viewing of more than 5% as per the Nielsen Survey Methods.

KTVO Ch. 3

Network Service: ABC

Licensee: KTVO License Subsidiary Inc., Hwy. 63 N, Kirksville, MO 63501

Studios: Hwy. 63 N, Kirksville, MO 63501; 111 S. Market St., Ottuma, IA 52501.

Mailing Address: Box 949, Kirksville, MO 63501.

Phone: 641-682-3333; 660-627-3333. Fax: 641-682-7724.

E-mail: camini-rad@ktvotv.com Web Site: http://www.ktvotv3.com

Technical Facilities: Channel No. 3 (60-66 MHz). Authorized power: 100-kw visual, 10-kw aural. Antenna: 1101-ft above av. terrain, 1050-ft. above ground, 1963-ft. above sea level.

Longitude

Transmitter: 4.5-mi. E of Lancaster on Hwy. 136.

Digital Facilities: Channel No. 33 (584-590 MHz). Power: 87-kw max. visual. Antenna: 1030-ft above av. terrain, 969-ft. above ground.

FCC Digital File Number: BPCDT-19991025AEL. Granted: September 27, 2002.

Note: Latitude and longitude coordinates shown are based on the North American Datum of 1927 (NAD 27) as currently required by the Mass Medla Bureau of the FCC.

News Service: AP.

Ownership: Raycom Media Inc. (Group Owner).

Began Operation: November 21, 1955. Sale to Post Corp. by James J. Conroy & Raymond E. Russell approved by FCC January 6, 1964 (Television Digest, Vol. 4:2). Sale to Gillett Group Inc. by Post Corp. approved by FCC June 19, 1984. Sale to Federal Broadcasting Co. by Gillett Group Inc. approved by FCC July 17, 1987 (Vol. 27:20). Sale to present owner by Federal Broadcasting Co. approved by FCC September 24, 1996

Represented (sales): Millennium Sales & Marketing.

Represented (sales): Harrington, Righter & Parsons Inc.

Represented (legal): Hogan & Hartson LLP.

Represented (engineering): Cohen, Dippell & Everist PC.

Personnel:

Crystal Amini-Rad, Vice President & General Manager.

Teresa Johnson, Promotion Director

Brock Taylor, Production Manager.

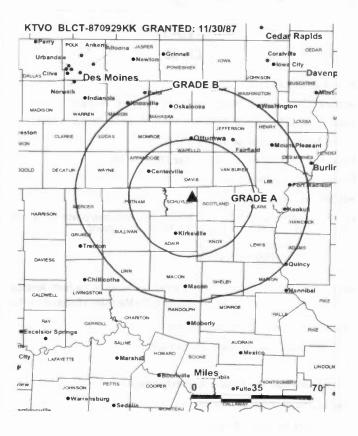
Melissa Billington, Traffic Manager.

Merle Snyder, General & Local Sales Manager.

Tim McGonigal, News Director.

John Wise, Chief Engineer.

Rhonda Bailey, Business Manager.



© 2005 Warren Communications News

Teresa Johnson, Program & Marketing Manager.

Highest 30 Sec. Rate: \$750.

City of License: Kirksville, MO. Station DMA: Otturnwa, IA-Kirksville, MO. Rank: 200.

GrandTotal	Cable	Non-cable	Total
	TV Households	TV Households	TV Households
Estimated Station Totals * Average Weekly Circulation (2004) Average Daily Circulation (2004)	70,460 40,319	53,330 18,683	123,790 59,002 29,538

Station DMA Total	Cable	Non-cable	Total
	TV Households	TV Households	TV Households
Estimated Station Totals * Average Weekly Circulation (2004) Average Daily Circulation (2004)	27,770 21,466	23,700 12,167	51,470 33,633 20,754

Other DMA Total	Cable	Non-cable	Total
	TV Households	TV Households	TV Households
Estimated Station Totals * Average Weekly Circulation (2004) Average Dally Circulation (2004)	42,690 18,853	29,630 6,516	72,320 25,369 8,784

^{*}Estimated station totals are sums of the Nielsen TV and Cable TV household estimates for each county in which the station registers viewing of more than 5% as per the Nielsen Survey Methods.

KTVO-DT Ch. 33

Network Service: ABC.

Licensee: KTVO License Subsidary Inc., Box 949, Kirksville, MO 63501

Studios: Hwy. 63 N., Kirksville, MO 63501; 111 S. Market St., Ottuma, IA 52501.

Mailing Address: Box 949, Kirksville, MO 63501.

Phone: 660-627-3333; 641-682-3333. Fax: 660-627-1885.

E-mail: camini-rad@ktvotv.com

Web Site: http://www.ktvotv3.com

Technical Facilities: Channel No. 33 (584-590 MHz). Authorized power: 87-kw max.

visual. Antenna: 1030-ft above av. terrain, 969-ft. above ground.

Latitude Longitude 40° 92° 311

47" 29"

Note: Latitude and longitude coordinates shown are based on the North American Datum of 1927 (NAD 27) as currently required by the Mass Media Bureau of the FCC.

Ownership: Raycom Medla Inc. (Group Owner).

Began Operation: Station operating; no on-air date.

Personnel:

Crystal AMini-Rad, Vice President & General Manager.

Teresa Johnson, Promotion Director,

Brock Taylor, Production Manager.

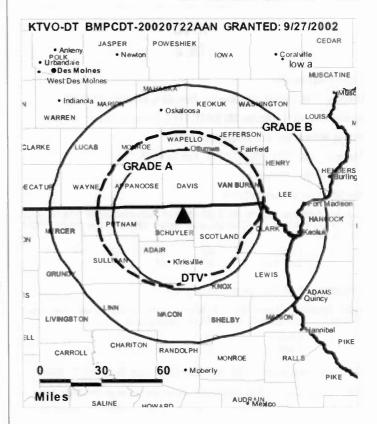
Melissa Billingham, Traffic Manager.

Merie Snyder, General & Local Sales Manager.

Tim McGonigal, News Director.

John Wise, Chief Engineer.

Rhonda Bailey, Business Manager.



© 2005 Warren Communications News

Teresa Johnson, Program & Marketing Director.

City of License: Ottumwa. Station DMA: Ottumwa, IA-Kirksville, MO. Rank: 200.

KCAU-DT Ch. 30

Network Service: ABC.

Grantee: Citadel Communications Co. Ltd., 99 Pondfield Rd., Bronxville, NY 10708.

Studio: 625 Douglas St., Sioux City, IA 51101.

Mailing Address: 625 Douglas St., Sloux City, IA 51101.

Phone: 712-277-2345. Fax: 712-277-3733.

E-mail: wmeyl@kcautv.com

Web Site: http://www.kcautv.com

Technical Facilities: Channel No. 30 (566-572 MHz). Authorized power: 1000-kw max. visual. Antenna: 1850-ft above av. terrain, 1800-ft. above ground, 1332-ft.

above sea level.

Latitude 42° 35' Longitude 96° 13'

Note: Latitude and longitude coordinates shown are based on the North American Datum of 1927 (NAD 27) as currently required by the Mass Media Bureau of the FCC.

Ownership: Citadel Communications Co. LLC (Group Owner).

Began Operation: Station operating under Special Temporary Authority; no on-air date.

Represented (sales): Continental Television Sales.

Personnel:

Will Meyl, President, General Manager & National Sales Manager.

Daniele Feenstra, Promotion Director.

Tim Ryan, Creative Services.

Marty Hansen, Traffic Manager.

Brent Nelson, Operations, Program & Production Manager.

Jan Lux, Local Sales Manager.

Leah Brouilette, Regional Sales Manager.

Tiffany Coleman, News Director.

Bob VanVleet, Chief Engineer.

Bob Van Vleet, Chief Engineer.

Jill Collins, Business Manager.

City of License: Sioux City. Station DMA: Sioux City, IA. Rank: 143.

KCAU-TV Ch. 9

Network Service: ABC

Licensee: Citadel Communications Co. Ltd., 625 Douglas St., Sioux City, IA 51101.

Studio: 625 Douglas St., Sioux City, IA 51101.

Mailing Address: 625 Douglas St., Sioux City, IA 51101

Phone: 712-277-2345. Fax: 712-277-3733.

E-mail: wmeyl@kcautv.com Web Site: http://www.kcautv.com

Technical Facilities: Channel No. 9 (186-192 MHz). Authorized power: 245-kw visual, 49-kw aural. Antenna: 2020-ft above av. terrain, 2000-ft. above ground, 3368-ft. above sea level.

Latitude Longitude

56"

Transmitter: 4-mi. E, 0.75-mi. N of James.

Digital Facilities: Channel No. 30 (566-572 MHz). Power: 1000-kw max. visual Äntenna: 1850-ft above av. terrain, 1800-ft. above ground, 1332-ft. above sea level.

FCC Digital File Number: BMPCDT-20000428ABE. Granted: February 12, 2001

Note: Latitude and longitude coordinates shown are based on the North American Datum of 1927 (NAD 27) as currently required by the Mass Media Bureau of the FCC.

Satellite Earth Stations: Transmitter RCA; Andrew, 4.5-meter; Andrew, 7.3meter: Avantek receivers

News Service: AP

Ownership: Citadel Communications Co. LLC (Group Owner).

Began Dperation: March 29, 1953. Sale to present owner by Wesray Corp. approved by FCC October 1, 1985 (Television Digest, Vol. 25:30). Sale to Wesray Corp. by Forward Communications Corp. approved by FCC August 16, 1984. Previous sale to Forward by People's Broadcasting Corp. approved by FCC October 27, 1965 (Vol. 5:30). Sale to People's by Cowles Broadcasting Co. approved by FCC November 27, 1957 (Vol. 13:41, 44, 49).

Represented (sales): Continental Television Sales.

Represented (legal): Latham & Watkins.

Personnel:

Will Meyl, Vice President, General Manager & National Sales Manager.

Daniele Feenstra, Promotion Director.

Tim Ryan, Creative Services.

Marty Hansen, Traffic Manager.

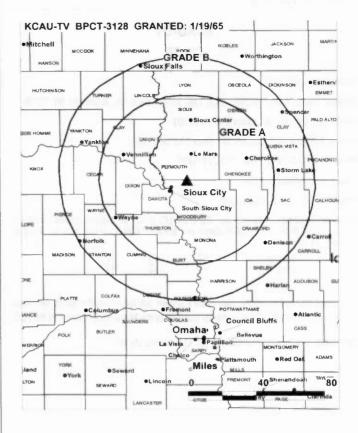
Brent Nelson, Operations, Program & Production Manager.

Jan Lux, Local Sales Manager.

Leah Brouilette, Regional Sales Manager.

Tiffany Coleman, News Director.

Bob VanVleet, Chief Engineer.



© 2005 Warren Communications News

Jill Collins, Business Manager.

Highest 30 Sec. Rate: \$1250.

City of License: Sioux City. Station DMA: Sloux City, IA. Rank: 143.

GrandTotal	Cable	Non-cable	Total
	TV Households	TV Households	TV Households
Estimated Station Totals * Average Weekly Circulation (2004) Average Daily Circulation (2004)	139,500 68,049	90,480 42,464	229,980 110,513 52,024
Station DMA Total	Cable	Non-cable	Total
	TV Households	TV Households	TV Households
Estimated Station Totals * Average Weekly Circulation (2004) Average Daily Circulation (2004)	93,870 58,658	64,100 36,318	157,970 94,976 46,462
Other DMA Total	Cable	Non-cable	Total
	TV Households	TV Households	TV Households
Estimated Station Totals * Average Weekly Circulation (2004) Average Daily Circulation (2004)	45,630 9,391	26,380 6,146	72,010 15,537 5,562

^{*}Estimated station totals are surns of the Nielsen TV and Cable TV household estimates for each county in which the station registers viewing of more than 5% as per the Nielsen Survey Methods.

KMEG Ch. 14

Network Service: CBS.

Licensee: Waitt Broadcasting Inc., 13906 Gold Circle, Sulte 201, Ornaha, NE 68144.

Studio: 100 Gold Circle, Dakota Dunes, SD 57049.

Mailing Address: 100 Gold Circle, Dakota Dunes, SD 57049.

Phone: 712-277-3554. Fax: 712-277-4732. E-mail: brianmcdonough@waittcorp.com

Web Site: http://www.kmeg.com

Technical Facilities: Channel No. 14 (470-476 MHz). Authorized power: 5000-kw max. & 380-kw horizontal visual, 200-kw & 75,9-kw horizontal aural. Antenna: 1955-ft above av. terrain, 1906-ft. above ground, 3238-ft. above sea level.

Latitude 42° 35' 12" Longitude 96° 13' 19"

Transmitter: 1-mi. NE of intersection of Rtes, K42 & C70, Section 25.

Digital Facilities: Channel No. 39 (320-626 MHz), Power: 1000-kw max, visual. Antenna: 2005-ft above av. terrain, 1955-ft. above ground, 3287-ft. above sea level.

Latitude 42° 35' 12" Longitude 96° 13' 19"

FCC Digital File Number: BPCDT-990415KE. Granted: January 16, 2001.

Note: Latitude and longitude coordinates shown are based on the North American Datum of 1927 (NAD 27) as currently required by the Mass Medla Bureau of the FCC.

Satellite Earth Stations: Prodelin, 4.5-meter; Comtech, 5-meter; Scientific-Atlanta, 7-meter; Scientific-Atlanta, Pinzone, Microwave Assoc. receivers.

Ownership: Waitt Broadcasting Inc.

Began Operation: September 5, 1967. Sale to present owner by Maine Radlo & TelevIslon Co. approved by FCC June 23, 1998. Sale to Maine Radio & TelevIslon Co. by Gillett Communications Group approved by FCC September 23, 1986. Sale to Gillett by Fetzer Communications approved by FCC October 29, 1985. Sale to Fetzer by Medallion Broadcasters (Robert B. Donovan, Edgar F. Pechacek, et al.) approved by FCC August 13, 1969 (TelevIslon Digest, Vol. 9:33).

Represented (sales): Millennium Sales & Marketing.

Represented (legal): Wilklnson, Barker, Knauer & Quinn LLP

Personnel:

Brian McDonough, General Manager

Darrin Fullerton, Promotion Director.

Myra Baker, Traffic Manager.

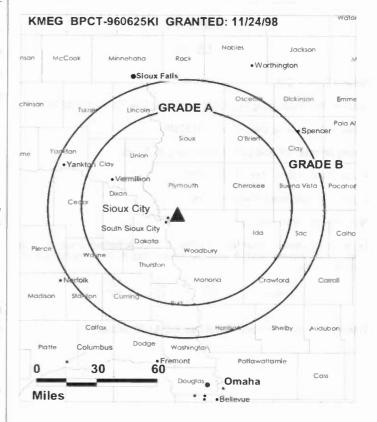
Fritz Miller, Station Manager & Community Service Director.

Jerry Haack, General & Local Sales Manager.

Ted O'Connell, News Director.

Dick Herr, Chief Engineer.

L. Greg Funk, Business Manager.



© 2005 Warren Communications News

Highest 30 Sec. Rate: \$300.

City of License: Sioux City. Station DMA: Sloux City, IA. Rank: 143.

GrandTotal	Cable TV Households	Non-cable TV Households	Total TV Households
Estimated Station Totals * Average Weekly Circulation (2004) Average Daily Circulation (2004)	114,990 60, 2 99	89,590 38,523	204,58 0 98,822 48,07 3
Station DMA Total	Cable	Non-cable	Total

Station DMA Total	Cable	Non-cable	Total
	TV Households	TV Households	TV Households
Estimated Station Totals * Average Weekly Circulation (2004) Average Daily Circulation (2004)	91,580 55,623	64,100 33,778	155,680 89,401 44,324

Other DMA Total	Cable	Non-cable	Total
	TV Households	TV Households	TV Households
Estimated Station Totals * Average Weekly Circulation (2004) Average Daily Circulation (2004)	23,410 4,676	25,490 4,745	48,900 9,421 3,749

^{*}Estimated station totals are sums of the Nielsen TV and Cable TV household estimates for each county in which the station registers viewing of more than 5% as per the Nielsen Survey Methods.

KMEG-DT

Ch. 39

Network Service: CBS.

Grantee: Waitt Broadcasting Inc., 13906 Gold Circle, Suite 201, Omaha, NE 68144.

Studio: 100 Gold Circle, Dakota Dunes, SD 57049.

Mailing Address: 100 Gold Circle, Dakota Dunes, SD 57049.

Phone: 712-277-3554. Fax: 712-277-4732.

E-mail: brianmcdonnough@waittcorp.com

Web Site: http://www.kmeg.com

Technical Facilities: Channel No. 39 (320-626 MHz). Authorized power: 1000-kw max. visual. Antenna: 2005-ft above av. terrain, 1955-ft. above ground, 3287-ft.

above sea level.

Latitude Longitude 96°

Transmitter: 1-ml. NE of intersection of Rtes. K42 & C70, Section 25.

Note: Latitude and longitude coordinates shown are based on the North American Datum of 1927 (NAD 27) as currently required by the Mass Media Bureau of the FCC.

Ownership: Waitt Broadcasting Inc.

Began Operation: Station operating under Special Temporary Authority; no on-air date

Represented (sales): Millennium Sales & Marketing.

Personnel:

Brian McDonough, General Manager.

Darrin Fullerton, Promotion Director.

Myra Baker, Traffic Manager.

Fritz Miller, Station Manager & Community Services Director.

Jerry Haack, General & Local Sales Manager.

Ted O'Connell, News Director.

Richard Herr, Chief Engineer.

L. Greg Funk, Business Manager.

City of License: Sioux City. Station DMA: Sioux City, IA. Rank: 143.

KPTH Ch. 44

Network Service: FOX.

Licensee: Pappas Telecasting of Sloux City LP (A Delaware LP), 500 S. Chinowth Rd. Visalia, CA 93277-1617.

Studio: 3220 Plaza Dr., Suites D, E, & F, South Sioux City, NE 68776.

Mailing Address: 3220 Plaza Dr., Suites D, E & F, South Sioux City, NE 68776.

Phone: 402-241-4400. Fax: 402-241-4444.

E-mail: yourstation@kpth.com Web Site: http://www.kpth.com

Technical Facilities: Channel No. 44 (650-656 MHz). Authorized power: 4989-kw max. & 1199-kw horizontal visual, 499-kw & 120-kw horizontal aural. Antenna: 2003-ft above av. terrain, 1980-ft. above ground, 3312-ft. above sea level.

Latitude 42° 35' 15.97" Longitude 96° 13' 23.09"

Transmitter: 1-ml. NE of Rtes. K42 & C70 intersection, Hungerford Twp.

Digital Facilities: Channel No. 49 (680-686 MHz). Power: 500-kw max. visual Antenna: 1926-ft above av. terrain, 1886-ft. above ground.

Latitude 42° 35' 12' Longitude 96° 13' 18'

FCC Digital File Number: BPCDT-19991101AGW. Granted: January 24, 2001.

Note: Latitude and longitude coordinates shown are based on the North American Datum of 1927 (NAD 27) as currently required by the Mass Media Bureau of the FCC.

Multichannel TV Sound: Stereo and separate audio program.

Ownership: Pappas Telecasting Companies (Group Owner).

Began Operation: May 9, 1999.

Represented (sales): Harrington, Righter & Parsons Inc.

Represented (legal): Paul, Hastings, Janofsky & Walker LLP.

Represented (engineering): Smith & Fisher.

Personnel:

Mary Ann Johnson, General Manager.

Tim Hess, Promotion Director.

Kim Becker, Production Manager.

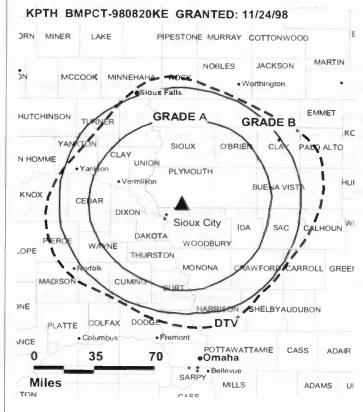
Dan Marsh, General & Local Sales Manager.

Gina Dierks, Chief Engineer.

Vickie Pohlen, Business Manager.

Darlene Goldsberry, Program Director.

Rates: On request



© 2005 Warren Communications News

City of License: Sioux City. Station DMA: Sioux City, IA. Rank: 143.

GrandTotal	Cable	Non-cable	Total
	TV Households	TV Households	TV Households
Estimated Statlon Totals * Average Weekly Circulation (2004) Average Daily Circulation (2004)	104,150 47,597	97,230 33,396	201,380 80,993 32,547

Station OMA Total	Cable	Non-cable	Total
	TV Households	TV Households	TV Households
Estimated Station Totals * Average Weekly Circulation (2004) Average Daily Circulation (2004)	93,870 46,053	61,120 26,262	154,990 72,315 30,405

Other OMA Total	Cable	Non-cable	Total
	TV Households	TV Households	TV Households
Estimated Station Totals * Average Weekly Circulation (2004) Average Daily Circulation (2004)	10,280 1,544	36,110 7,134	46,390 8,678 2,142

^{*}Estimated station totals are sums of the Nielsen TV and Cable TV household estimates for each county in which the station registers viewing of more than 5% as per the Nielsen Survey Methods.

KPTH-DT Ch. 49

Network Service: FOX.

Grantee: Pappas Telecasting of Sioux City LP (A Delaware LP), 500 S. Chinowth Rd.,

Visalia, CA 93277.

Studio: 3220 Plaza Dr., Suites D, E & F, South Sloux City, NE 68776.

Mailing Address: 3220 S. Park Plaza Dr., Suites D, E, & F, South Sioux City, NE 68776.

Phone: 402-241-4400. Fax: 402-241-4400.

E-mail: yourstation@kpth.com Web Site: http://www.kpth.com

Technical Facilities: Channel No. 49 (680-686 MHz). Authorized power: 500-kw max.

visual. Antenna: 1926-ft above av. terrain, 1886-ft. above ground.

Latitude

42°

351

12

Longitude 96° 13' 1

Note: Latitude and longitude coordinates shown are based on the North American Datum of 1927 (NAD 27) as currently required by the Mass Media Bureau of the FCC.

Ownership: Pappas Telecasting Companies (Group Owner).

Began Operation: Station operating under Special Temporary Authority; no on-air date

Represented (sales):

Represented (legal): Paul, Hastings, Janofsky & Walker LLP.

Personnel:

Mary Ann Johnson, General Manager.

Tim Hess, Promotion Director.

Kim Becker, Production Manager.

Dan Marsh, General & Local Sales Manager.

Gina Dierks, Chief Engineer.

Vickie Pohlen, Business Manager.

Darlene Goldsberry, Program Director.

City of License: Sioux City. Station DMA: Sioux City, IA. Rank: 143.

KTIV Ch. 4

Network Service: NBC

Licensee: KTIV Television Inc., 3135 Floyd Blvd., Sloux City, IA 51105.

Studio: 3135 Floyd Blvd., Sioux City, IA 51108.

Mailing Address: 3135 Floyd Blvd., Sioux City, IA 51108

Phone: 712-239-4100; 800-234-5848. Fax: 712-239-2621

E-mail: ktiv4@ktiv.com

Web Site: http://www.ktiv.com

Technical Facilities: Channel No. 4 (66-72 MHz). Authorized power: 100-kw visual 20-kw aural. Antenna: 1915-ft above av. terrain, 2000-ft. above ground, 3368-ft. above sea level.

Latitude

12 39 56.98

Longitude

Transmitter: 4-mi. E. 0.75-ml. N of James.

Digital Facilities: Channel No. 41 (632-638 MHz). Power: 1800-kw max. visual. Antenna: 1998-ft above av. terrain, 1952-ft, abové ground.

> Latitude Longitude

12 18

FCC Digital File Number: BPCDT-19991101AIH, Granted: January 04, 2001.

Note: Latitude and longitude coordinates shown are based on the North American Datum of 1927 (NAD 27) as currently required by the Mass Media Bureau of the FCC.

Multichannel TV Sound: Stereo only.

Satellite Earth Stations: Transmitter NEC; AFC, 3-meter Ku-band; ADM, 6.2-

meter C-band; M/A-Com, Harris, Avcom receivers.

News Services: NBC News Channel, CNN Newsource.

Ownership: Quincy Broadcasting Co. (Group Owner).

Began Operation: October 9, 1954. Sale to present owner by American Family Corp approved by FCC November 17, 1989 (Television Digest, Vol. 29:35). Merger of Black Hawk Broadcasting with American Family Corp. approved by FCC September 17, 1980. Sale by Perkins Bros. Co. approved by FCC March 28, 1974. Sale of 50%, giving Perkins Bros. 100% control, approved by FCC May 26, 1965 (Vol. 5:24)

Represented (sales): Blair Television

Represented (legal): Wilkinson, Barker, Knauer & Quinn LLP.

Personnel:

James L. DeSchepper, Vice President & General Manager.

Dave Washburn, Promotion Director.

Lynda Fergen, Traffic Manager.

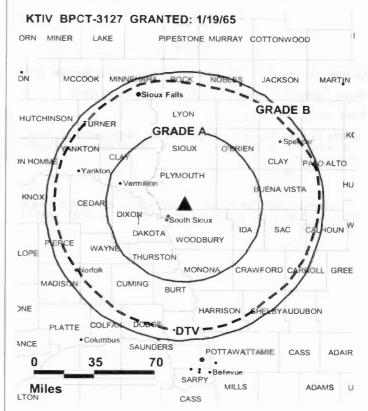
Dave Madsen, Station Manager & Program Director.

Adrian Wisner, General & Local Sales Manager.

Tim Oakley, National Sales Director.

Bridget Breen, News Director.

Richard Herr, Chief Engineer.



© 2005 Warren Communications News

Kathy Clayton, Business Manager.

Rates: On request.

City of License: Sioux City, Station DMA: Sioux City, IA, Rank: 143.

GrandTotal	Cable	Non-cable	Total
	TV Households	TV Households	TV Households
Estimated Station Totals * Average Weekly Circulation (2004) Average Daily Circulation (2004)	131,530 85,216	88,830 49,094	220,360 134,310 79,240

Station DMA Total	Cable	Non-cable	Total
	TV Households	TV Households	TV Households
Estimated Station Totals * Average Weekly Circulation (2004) Average Daily Circulation (2004)	93,870 71,984	64,100 42,829	157,970 114,813 70,173

Other DMA Total	Cable TV Households	Non-cable TV Households	Total TV Households
Estimated Station Totals * Average Weekly Circulation (2004) Average Dally Circulation (2004)	37,660 13,232	24,730 6,265	62,390 19,497 9,067

^{*}Estimated station totals are sums of the Nielsen TV and Cable TV household estimates for each county in which the station registers viewing of more than 5% as per the Nielsen Survey Methods.

KWWF

Ch. 22

Licensee: EBC Waterloo Inc., One Shackleford Dr., Suite 400, Little Rock, AR 72211.

Mailing Address: One Shackleford Dr., Suite 400, Little Rock, AR 72211.

Phone: 319-287-5841; 501-219-2400.

Technical Facilitles: Channel No. 22 (518-524 MHz). Authorized power: 5000-kw max. visual. Antenna: 988-ft above av. terrain, 1001-ft. above ground, 1900-ft. above sea level.

> Latitude Longitude

42° 92°

24' 05'

Requests modification of CP for change to 3000-kw max. visual, 650-ft above av. terrain, 600-ft, above ground, 1572-ft. above sea level; lat. 42° 24' 53", long. 92° 000' 34", BMPCT-20030505AAA.

Holds CP for change to 500-kw max. visual, 92-ft above av. terrain, 174-ft. above ground, 997-ft. above sea level; lat. 42° 29' 51", long. 92° 20' 007", BMPCT-20020917AAF.

Transmitter: 5-mi. from Rtes. 380 & 20 intersection.

Note: Latitude and longitude coordinates shown are based on the North American Datum of 1927 (NAD 27) as currently required by the Mass Media Bureau of the FCC.

Ownership: Equity Broadcasting Corp. (Group Owner).

Began Operation: December 1, 2002. Sale to present owner by William M. Smith approved by FCC June 25, 2004.

City of License: Waterloo.

Station DMA: Cedar Rapids-Waterloo-Iowa City-Dubuque, IA. Rank: 88.

KWWL Ch. 7

Network Service: NBC

Licensee: Raycom America License Subsidiary LLC, 201 Monroe St., 20th Floor, RSA Tower, Montgomery, AL 36104.

Studio: 500 E. 4th St., Waterloo, IA 50703.

Mailing Address: 500 E. 4th St., Waterloo, IA 50703

Phone: 319-291-1200. Fax: 319-291-1255.

E-mail: kwwl@kwwl.com

Web Site: http://www.kwwl.com

Technical Facilities: Channel No. 7 (174-180 MHz). Authorized power: 316-kw visual, 44-kw aural. Antenna: 1980-ft above av. terraín, 1930-ft. above ground, 2910-ft.

above sea level.

241 04" Longitude 501 43"

Transmitter: 2-mi. N of Rowley.

Digital Facilities: Channel No. 55 (716-722 MHz). Power: 194-kw max. visual.

Antenna: 1729-ft above av. terrain, 1689-ft. above ground.

Latitude Longitude

910

501

36

Note: Latitude and longitude coordinates shown are based on the North American Datum of 1927 (NAD 27) as currently required by the Mass Media Bureau of the FCC.

Multichannel TV Sound: Stereo only

Satellite Earth Stations: Scientific-Atlanta, 7-meter; ADM, 7-meter; Scientific-Atlanta receivers

News Services: CNN Newsource, AP, NBC News Channel.

Ownership: Raycom Media Inc. (Group Owner).

Began Operation: November 25, 1953. Merger of Black Hawk Broadcasting with American Family Corp. approved by FCC September 17, 1980 (Television Digest, Vol. 19:41). Sale to present owner by AFLAC Inc. approved by FCC March 21, 1997 (Vol. 36:34)

Represented (sales): Harrington, Righter & Parsons Inc.

Represented (legal): Covington & Burling

Represented (engineering): du Treil, Lundin & Rackley Inc.

Personnel:

Dale Woods, Vice President & General Manager.

Chris Davis, Production Manager.

Margene Smith, Traffic Manager.

Tim Weaver, General Sales Manager

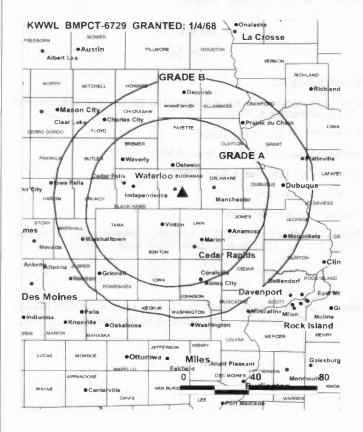
John Huff, Local Sales Manager.

Bob Smith, News Director.

Dick Owens, Vice President & Chief Engineer.

Bonnie Wurtzel, Business Manager

Kim Leer, Program Director.



© 2005 Warren Communications News

Rates: On request

City of License: Waterloo.

Station DMA: Cedar Rapids-Waterloo-lowa City-Dubuque, IA. Rank: 88.

GrandTotal	Cable	Non-cable	Total
	TV Households	TV Households	TV Households
Estimated Station Totals * Average Weekly Circulation (2004) Average Daily Circulation (2004)	279,440 192,395	165,080 88,786	444,520 281,181 163,938

Station DMA Total	Cable	Non-cable	Total
	TV Households	TV Households	TV Households
Estimated Station Totals * Average Weekly Circulation (2004) Average Daily Circulation (2004)	214,530 169,929	109,040 77,963	323,570 247,892 147,565

Other DMA Total	Cable	Non-cable	Total
	TV Households	TV Households	TV Households
Estimated Station Totals * Average Weekly Circulation (2004) Average Daily Circulation (2004)	64,910 22,466	56,040 10,823	120,950 33,289 16,373

^{*}Estimated station totals are sums of the Nielsen TV and Cable TV household estimates for each county in which the station registers viewing of more than 5% as per the Nielsen Survey Methods.

Iowa — Waterloo-Cedar Rapids

KWWL-DT Ch. 55

Network Service: NBC.

Licensee: Raycom America License Subsidiary LLC, 201 Monroe St., 20th Floor, RSA

Tower, Montgomery, AL 36104.

Studio: 500 E. 4th St., Waterloo, IA 50703.

Mailing Address: 500 E. 4th St., Waterloo, IA 50703.

Phone: 319-291-1200. Fax: 319-291-1255.

E-mail: kwwl@kwwl.com

Web Site: http://www.kwwl.com

Technical Facilities: Channel No. 55 (716-722 MHz). Authorized power: 194-kw max.

visual. Antenna: 1729-ft above av. terrain, 1689-ft. above ground.

Latitude Longitude 42° 91° 24' 50' 02" 36"

Note: Latitude and longitude coordinates shown are based on the North American Datum of 1927 (NAD 27) as currently required by the Mass Media Bureau of the FCC.

Ownership: Raycom Media Inc. (Group Owner).

Began Operation: May 1, 2002. Standard Definition.

Personnel:

Dale Woods, Vice President & General Manager.

Chris Davis, Production Manager.

Margene Smith, Traffic Manager.

Tim Weaver, General Sales Manager.

John Huff, Local Sales Manager.

Bob Smith, News Director.

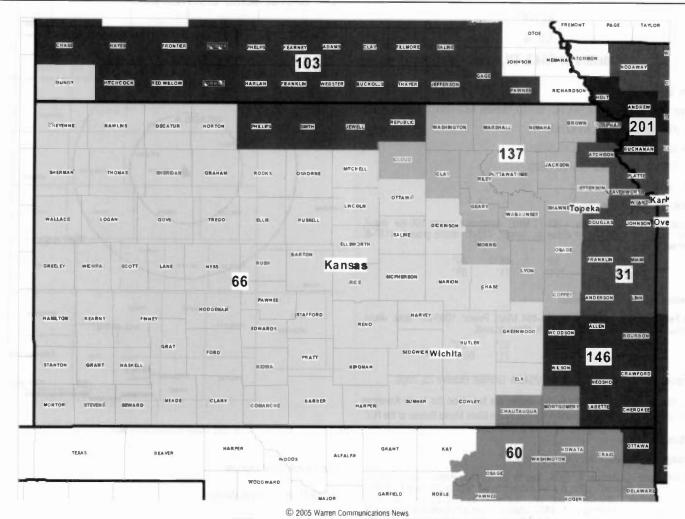
Dick Owens, Vice President & Chief Engineer.

Bonnie Wurtzel, Business Manager.

Kim Leer, Program Director.

City of License: Waterloo.

Station DMA: Cedar Rapids-Waterloo-lowa City-Dubuque, IA. Rank: 88.



IARKET	NIELSEN DMA	RANK	MARKET A
	TV HOUSEHOLOS		

48,740

201

	I V HOUSEHUEUS	
Kansas City, MO	894,580	31
Tulsa, 0K	510,960	60
Wichita-Hutchlnson, KS	445,690	66
Lincoln & Hastings-Keamey, NE	275,230	103
Topeka, KS	171,470	137
Joplin, MO-Pittsburg, KS		146

Kansas Digital Station Totals as of December 1, 2004

	VHF	UHF	TOTAL
Commercial Television	0	16	16
Educational Television	0	5	5
	0	21	21

MARKET AREA COMMERCIAL STATIONS

KCTV-DT (24); KCTV (5); KCWE-DT (31); KCWE (29); KMBC-DT (7); KMBC-TV (9); KMCI-DT (36); KMCI (38); KPXE-DT (51); KPXE (50); KSHB-DT (42); KSHB-TV (41); KSMO-DT (47); KSMO-TV (62); WDAF-DT (34); WDAF-TV (4)

KDOR-DT (15); KDOR-TV (17); KGEB-DT (49); KGEB (53); KJRH-DT (56); KJRH (2); KOKI-DT (22); KOKI-TV (23); KOTV-DT (55); KOTV (6); KTF0-DT (42); KTF0 (41); KTPX-DT (28); KTPX (44); KTUL-DT (58); KTUL (8); KWBT (19); KWHB-DT (48); KWHB (47)

KAAS-DT (17); KAAS-TV (18); KAKE-DT (21); KAKE-TV (10); KBDK (14); KBSD-TV (6); KBSH-TV (7); KBSL-TV (10); KLBY-DT (17); KLBY (4); KSAS-DT (26); KSAS-TV (24); KSCC-DT (36); KSCC (36); KSNC-DT (22); KSNC (2); KSNG-DT (16); KSNG (11); KSNK (8); KSNW-DT (45); KSNW (3); KUPK-DT (18); KUPK-TV (13); KWCH-DT (19); KWCH-TV (12); KWCV-DT (31); KWCV (33)

KGIN-DT (32); KGIN (11); KHAS-DT (21); KHAS-TV (5); KHGI-DT (36); KHGI-TV (13); KLKN-DT (31); KLKN (8); KOLN-DT (25); KOLN (10); KSNB-DT (34); KSNB-TV (4); KTVG-DT (19); KTVG (17)

KSNT-DT (28); KSNT (27); KTKA-DT (48); KTKA-TV (49); KTWU-DT (23); WIBW-DT (44); WIBW-TV (13)

KFJX (14); KOAM-DT (30); KOAM-TV (7); KODE-DT (43); KODE-TV (12); KSNF-DT (46); KSNF (16)

KQTV-DT (53); KQTV (2); KTAJ-DT (21); KTAJ-TV (16)

Kansas Analog Station Totals as of December 1, 2004

	VHF	UHF	TOTAL
Commercial Television	12	9	21
Educational Television	4	1	5
	16	10	26

M

KLBY Ch. 4

(Satellite of KAKE-TV, Wichita)

Network Service: ABC

Licensee: Gray Television Licensee Inc., Box 10, Wichita, KS 67201

Studio: 990 S. Range, Colby, KS 67701

Mailing Address: Box 10, Wichita, KS 64201.

Phone: 785-462-8644. Fax: 785-462-3522.

E-mail: tcole@kake.com

Web Site: http://www.kake.com

Technical Facilities: Channel No. 4 (66-72 MHz). Authorized power: 100-kw visual, 10-kw aural. Antenna: 741-ft above av. terrain, 722-ft. above ground, 4137-ft.

> Latitude Longitude

39 101°

151 21

ng* 09

09

Transmitter: 7.2-mi. SSE of Brewster.

Digital Facilities: Channel No. 17 (488-494 MHz). Power: 1000-kw max. visual. Antenna: 761-ft above av. terrain, 741-ft. above ground.

Latitude

399 101° 151

21 09 4" Longitude

FCC Digital File Number: BPCDT-19991025ADA. Granted: October 25, 2000.

Note: Latitude and longitude coordinates shown are based on the North American Datum of 1927 (NAD 27) as currently required by the Mass Media Bureau of the FCC.

News Service: AP.

Ownership: Gray Television Inc. (Group Owner).

Began Operation: September 4, 1984. Sale to Smoky Hills Public Television Corp. approved by FCC March 5, 1986, but not consummated. Sale to Chronicle Publishing Co. by Sheraton Colby Convention Inc. approved by FCC October 10, 1986. Station returned to air February 11, 1987. Station, along with Chronicle's KAKE-TV, MIDE TAR WORLD THE PROPERTY OF THE PROPERTY OF THE PROPERTY OF THE PUBLISHING THE PROPERTY OF THE PUBLISHING THE PROPERTY OF THE PUBLISHING KUPK-TV & WOWT were acquired by LIN Television; and then swapped for Benedek Broadcasting's WWLP. FCC approved deal March 23, 2000. Sale to present owner by Benedek Broadcasting Co. LLC approved by FCC August 29, 2002 (Television Digest, Vol. 42:14).

Represented (sales): Petry Television Inc.

Represented (legal): Wiley, Rein & Fielding.

Personnel:

Terry Cole, President & General Manager

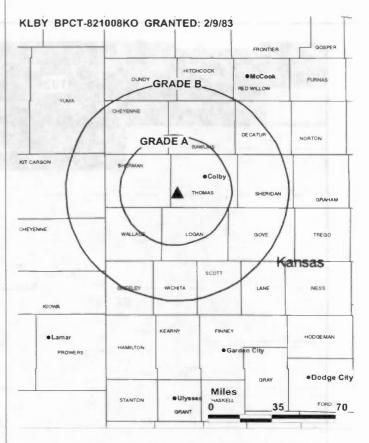
Bryan Frye, Marketing Director.

Vicki Heckman, Traffic Manager.

Patrick Myers, Operations Director & Production Manager

Dan Wall, General Sales Manager

Glen Horn, News Director.



© 2005 Warren Communications News

Dale Morrell, Chief Engineer.

Joseph Miller, Business Manager.

Highest 30 Sec. Rate: \$200.

City of License: Colby. Station DMA: Wichita-Hutchinson, KS. Rank: 66.

GrandTotal	Cable TV Households	Non-cable TV Households	Total TV Households
Estimated Station Totals * Average Weekly Circulation (2004) Average Daily Circulation (2004)	3,110 1,520	2,020 651	5,130 2,171 892
Station AMA Total	Cable	Non-cable	Total

Station OMA Total	Cable	Non-cable	Total
	TV Households	TV Households	TV Households
Estimated Station Totals * Average Weekly Circulation (2004) Average Dally Circulation (2004)	3,110 1,520	2,020 651	5,130 2,171 892

^{*}Estimated station totals are sums of the Nielsen TV and Cable TV household estimates for each county in which the station registers viewing of more than 5% as per the Nielsen Survey Methods.

Kansas — Colby

KLBY-DT Ch. 17

Network Service: ABC.

Grantee: Gray Television Licensee Inc., Box 10, Wichita, KS 67201.

Studio: 990 S. Range, Colby, KS 67701.

Mailing Address: Box 10, Wichita, KS 67201.

Phone: 785-462-8644. Fax: 785-462-3522.

E-mail: tcole@kake.com

Web Site: http://www.kake.com

Technical Facilities: Channel No. 17 (488-494 MHz). Authorized power: 1000-kw max. visual. Antenna: 761-ft above av. terrain, 741-ft. above ground.

09"

09.4"

Latitude 39° 15' Longitude 101° 21'

Note: Latitude and longitude coordinates shown are based on the North American Datum of 1927 (NAD 27) as currently required by the Mass Media Bureau of the FCC.

Ownership: Gray Television Inc. (Group Owner).

Began Operation: Station operating under Special Temporary Authority; no on-air date

Represented (legal): Wiley, Rein & Fielding.

Personnel:

Terry Cole, President & General Manager.

Bryan Frye, Marketing Director.

Vicki Heckman, Traffic Manager.

Patrick Myers, Operations & Production Manager.

Dan Wall, General Sales Manager.

Glen Horn, News Director.

Dale Morrell, Chief Engineer.

Joseph Miller, Business Manager.

City of License: Colby. Station DMA: Wichita-Hutchinson, KS. Rank: 66.

KBSD-TV

Ch. 6

(Satellite of KWCH-TV, Wichita-Hutchinson)

Network Service: CBS

Licensee: Media General Broadcasting of South Carolina Holdings, Inc., 333 E. Franklin St., Richmond, VA 23219.

Studio: 100 Airport Rd., Dodge City, KS 67801.

Mailing Address: Box 157, Dodge City, KS 67801

Phone: 316-838-1212. Fax: 620-225-1675.

E-mail: kmohn@kwch.com

Web Site: http://www.kwch.com

Technical Facilities: Channel No. 6 (82-88 MHz). Authorized power: 100-kw visual, 10-kw aural. Antenna: 717-ft above av. terrain, 683-ft. above ground, 3473-ft. above sea level.

Latitude 37° 38' 26' Longitude 100° 20' 33'

Transmitter: State Hwy. 23, 20-mi. SW of Dodge City.

Digital Facilities: Channel No. 5 (76-82 MHz). Power: 20-kw visual. Antenna: 650-ft above av. terrain, 635-ft. above ground.

Latitude 37° 38' 28' Longitude 100° 20' 39'

FCC Digital File Number: BPCDT-19991015ABG. Granted: October 10, 2000.

Note: Latitude and longitude coordinates shown are based on the North American Datum of 1927 (NAD 27) as currently required by the Mass Media Bureau of the FCC.

Multichannel TV Sound: Stereo only.

Satellite Earth Statlons: Transmitter Larcan; AFC, 3.7-meter Ku-band; Sclentific-Atlanta, 4.6-meter C-band; Scientific-Atlanta, M/A-Com receivers.

News Service: AP.

Ownership: Media General Inc. (Group Owner).

Began Operation: July 24, 1957. Acquisition of positive control by Leigh Wamer approved by FCC December 16, 1969. Transfer of control to Kansas Broadcasting System approved by FCC May 19, 1988. Sale to Smith Broadcasting Group Inc. approved by FCC October 12, 1988. Sale to Spartan Communications Inc. by Smith Broadcasting Group Inc. approved by FCC October 7, 1994. Sale to present owner by Spartan Communications Inc. approved by FCC March 22, 2000.

Represented (sales): Blair Television.

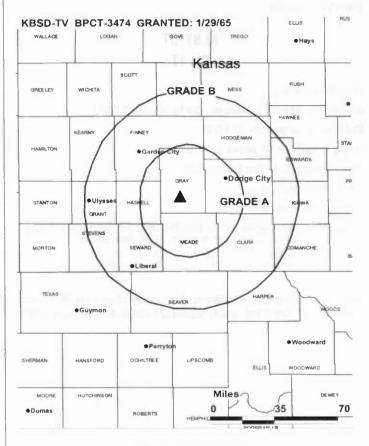
Represented (legal): Dow, Lohnes & Albertson PLLC.

Personnel:

Kathy Mohn, General Manager.

Kerri W. Baker, Local Sales Manager.

Joan Barrett, News Director,



© 2005 Warren Communications News

Don Vest, Chief Englneer.

Highest 30 Sec. Rate: \$200

City of License: Ensign, Station DMA: Wichita-Hutchinson, KS. Rank: 66.

GrandTotal	Cable	Non-cable	Total
	TV Households	TV Households	TV Households
Estimated Station Totals * Average Weekly Circulation (2004) Average Daily Circulation (2004)	24,240 14,638	10,750 4,187	34,990 18,825 10,129

Station DMA Total	Cable TV Households	Non-cable TV Households	Total TV Households
Estimated Station Totals * Average Weekly Circulation (2004) Average Daily Circulation (2004)	24,240 14,638	10,750 4,187	34,990 18,825 10,129

^{*}Estimated station totals are sums of the Melsen TV and Cable TV household estimates for each county in which the station registers viewing of more than 5% as per the Nielsen Survey Methods.

KSNG

Ch. 11

(Satellite of KSNW, Wichita)

Network Service: NBC

Licensee: Emmis Television License Corp. of Wichita, 3500 W. Olive Ave., Suite 1450, Burbank, CA 91505-4604

Studio: 833 N. Main St., Wichita, KS 67203.

Mailing Address: 833 N. Main St., Wichita, KS 67203

Phone: 316-265-3333. Fax: 316-292-1197.

E-mail: soswald@ksn.com Web Site: http://www.ksn.com

Technical Facilities: Channel No. 11 (198-204 MHz). Authorized power: 200-kw visual, 24.5-kw aural. Antenna: 800-ft above av. terrain, 834-ft. above ground,

3711-ft. above sea level.

46' 52' Latitude 40" 100° Longitude

Transmitter: U.S. Hwy. 83, 12.6-ml. S of Garden City

Digital Facilities: Channel No. 16 (482-488 MHz). Power: 631-kw max. visual. Antenna: 714-ft above av. terrain, 728-ft. above ground, 3658-ft. above sea level.

> 37° 46' Latitude 40" 100° 52 Longitude 08

FCC Digital File Number: BPCDT-990709LG. Granted: May 03, 2001

Note: Latitude and longitude coordinates shown are based on the North American Datum of 1927 (NAD 27) as currently required by the Mass Media Bureau of the FCC.

Satellite Earth Station: Transmitter RCA; RCA Americom, 3.6-meter Ku-band; M/ A-Com receivers.

News Services: KSN, Conus, CNN Newsource, AP

Ownership: Emmis Communications Corp. (Group Owner).

Began Operation: November 5, 1958. Sale to SJL of Kansas Corp. by Standard Corp. approved by FCC August 8, 1988 (Television Digest, Vol. 28:15, 20). Sale to Lee Enterprises Inc. by SJL Broadcast Management Corp. approved by FCC June 27, 1995. 1995. Transfer to present owner by Lee Enterprises Inc. approved by FCC September 27, 2000 (Vol. 40:20).

Represented (sales): Katz Television.

Represented (legal): Wiley, Rein & Fielding

Personnel:

Shawn Oswald, General Manager.


David Bell, Promotion Director.

David Thornton, Production Director,

Dan Hogan, Local Sales Manager.

Becky Swan, National Sales Manager.

Todd Spessard, News Director



© 2005 Warren Communications News

Dave Rickles, Chief Engineer.

Georgianna Mattke, Business Manager

Betty Erickson, Program Coordinator

Rates: On request.

City of License: Garden City. Station DMA: Wichita-Hutchinson, KS. Rank: 66.

GrandTotal	Cable	Non-cable	Total
	TV Households	TV Households	TV Households
Estimated Station Totals * Average Weekly Circulation (2004) Average Daily Circulation (2004)	24,240 16,200	9,990 4,160	34,230 20,360 13,014

Station DMA Total	Cable	Non-cable	Total
	TV Households	TV Households	TV Households
Estimated Station Totals * Average Weekly Circulation (2004) Average Daily Circulation (2004)	24,240 16,200	9,990 4,160	34,2 3 0 20,360 13,014

^{*}Estimated station totals are sums of the Nielsen TV and Cable TV household estirnates for each county in which the station registers viewing of more than 5% as per the Nielsen Survey Methods

KSNG-DT Ch. 16

Network Service: NBC.

Grantee: Emmis Television License Corp. of Wichita, 3500 W. Olive Ave., Suite 1450,

Burbank, CA 91505-4604.

Studio: 833 N. Main St., Wichita, KS 67203.

Mailing Address: 833 N. Main St., Wichita, KS 67203.

Phone: 316-265-3333. Fax: 316-292-1197.

E-mail: soswald@ksn.com
Web Site: http://www.ksn.com

Technical Facilities: Channel No. 16 (482-488 MHz). Authorized power: 631-kw max. vlsual. Antenna: 714-ft above av. terrain, 728-ft. above ground, 3658-ft. above sea

level.

Latitude 37° 46' 40" Longitude 100° 52' 08"

Transmitter: U.S. Hwy. 83, 12.6-mi. S of Garden City

Note: Latitude and longitude coordinates shown are based on the North American Datum of 1927 (NAD 27) as currently required by the Mass Media Bureau of the FCC.

Ownership: Emmis Communications Corp. (Group Owner).

Began Operation: September 13, 2002. Standard Definition. Operating under Special Temporary Authority at 3.63-kw max. visual.

Represented (engineering): Cavell, Mertz & Davis Inc.

Personnel:

Shawn Oswald, General Manager.

David Bell, Promotion Director.

David Thornton, Production Director.

Dan Hogan, Local Sales Manager.

Becky Swan, National Sales Manager,

Todd Spessard, News Director.

Dave Rickles, Chief Engineer.

Georgianna Mattke, Business Manager.

Betty Erickson, Program Coordinator.

City of License: Garden City. Station DMA: Wichita-Hutchinson, KS. Rank: 66.

KUPK-DT Ch. 18

Network Service: ABC.

Grantee: Gray Television Licensee Inc., Box 10, Wichita, KS 67201.

Studio: 2900 E. Schulman Ave., Garden City, KS 67846-9064.

Mailing Address: 2900 E. Schulman Ave., Garden City, KS 67846.

Phone: 316-943-4221; 620-272-1560. Fax: 620-272-1572.

E-mail: kupk@gcnet.com

Web Site: http://www.kake.com

Technical Facilities: Channel No. 18 (494-500 MHz). Authorized power: 1000-kw

max. visual. Antenna: 821-ft above av. terrain, 801-ft. above ground.

Latitude Longitude 37° 100° 39'

00.9"

40' 06.4"

Note: Latitude and longitude coordinates shown are based on the North American Datum of 1927 (NAD 27) as currently required by the Mass Media Bureau of the FCC.

Ownership: Gray Television Inc. (Group Owner).

Began Operation: Station operating under Special Temporary Authority; no on-alr date

Represented (legal): Wiley, Rein & Fielding.

Personnel:

Bryce Baker, General Manager, Sales & Marketing Director.

Cody Atkinson, Production Manager.

Erin Dehn, News Director.

Brad Jones, Chief Engineer.

City of License: Garden City. Station DMA: Wichita-Hutchinson, KS. Rank: 66.

KUPK-TV Ch. 13 (Satellite of KAKE, Wichita)

Network Service: ABC

Licensee: Gray Television Licensee Inc., Box 10, Wichita, KS 67201.

Studio: 2900 E. Schulman Ave., Garden City, KS 67846.

Mailing Address: 2900 E. Schulman Ave., Garden City, KS 67846.

Phone: 620-275-1560. Fax: 620-275-1572.

E-mail: bbaker@kake.com

Web Site: http://www.kake.com

Technical Facilities: Channel No. 13 (210-216 MHz). Authorized power: 224-kw visual, 44.7-kw aural. Antenna: 870-ft above av. terrain, 847-ft. above ground, 3687-ft. above sea level.

> Latitude Longitude

37 1009 39 40 01" 06"

Transmitter: 8-mi, NW of Copeland.

Digital Facilities: Channel No. 18 (494-500 MHz), Power: 1000-kw max, visual, Antenna: 821-ft above av. terrain, 801-ft. above ground

Latitude

100°

06.4"

FCC Digital File Number: BPCDT-19991025ADQ. Granted: October 25, 2000

Note: Latitude and longitude coordinates shown are based on the North American Datum of 1927 (NAD 27) as currently required by the Mass Media Bureau of the FCC.

Satellite Earth Stations: Transmitter RCA; Luxor, 3.7-meter C-band; AFC, 3.7meter Ku-band: M/A-Com, Luxor receivers.

Ownership: Gray Television Inc. (Group Owner).

Began Operation: October 28, 1964. Sale to present owner by Benedek Broadcasting Co. LLC approved by FCC August 29, 2002 (Television Digest, Vol. 42:14). Station, along with Chronicle's KAKE-TV, KLBY & WOWT, were acquired by LIN Television; and then swapped for Benedek Broadcasting's WWLP. FCC approved deal March 23,

Represented (legal): Wiley, Rein & Fielding

Personnel:

Bryce Baker, General Manager, Marketing & Sales Manager.

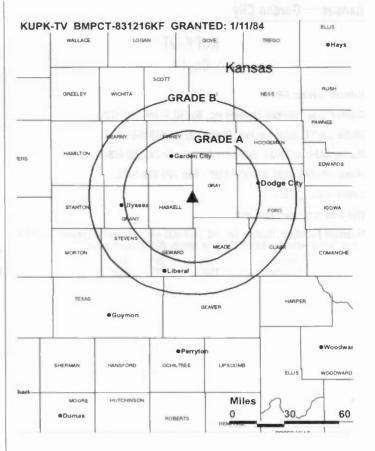
cody Atkinson, Production Manager.

Erin Dehn, News Director.

Brad Jones, Chief Engineer.

Highest 30 Sec. Rate: \$200.

City of License: Garden City. Station DMA: Wichita-Hutchinson, KS. Rank: 66.



© 2005 Warren Communications News

Cable TV Households	Non-cable TV Households	Total TV Households
25,590 14,465	16,860 4,165	42,450 18,630 8,176
	TV Households 25,590	TV Households TV Households 25,590 16,860

Station DMA Total	Cable	Non-cable	Total
	TV Households	TV Households	TV Households
Estimated Station Totals * Average Weekly Circulation (2004) Average Daily Circulation (2004)	24,240 14,389	12,450 3,795	36,690 18,184 8,068

Other DMA Total	Cable	Non-cable	Total
	TV Households	TV Households	TV Households
Estimated Station Totals * Average Weekly Circulation (2004) Average Daily Circulation (2004)	1,350 76	4,410 370	5,760 446 108

^{*}Estimated station totals are sums of the Nielsen TV and Cable TV household estimates for each county in which the station registers viewing of more than 5% as per the Nielsen Survey Methods.

KBSL-TV

Ch. 10

(Satellite of KWCH-TV, Wichita-Hutchinson)

Network Service: CBS.

Licensee: Media General Broadcasting of South Carolina Holdings, Inc., 333 E. Franklin

St., Richmond, VA 23219.

Studio: 3023 W. 31st St., Goodland, KS 67735. Mailing Address: Box 629, Goodland, KS 67735.

Phone: 785-899-2321. Fax: 785-899-3138.

E-mail: kbsl-tv@eaglecom.net Web Site: http://www.kwch.com

Technical Facilitles: Channel No. 10 (192-198 MHz). Authorized power: 316-kw visual, 56.2-kw aural. Antenna: 980-ft above av. terrain, 976-ft. above ground,

4526-ft. above sea level.

Latitude Longitude

Transmitter: 9-mi. N of Edson.

Digital Facilities: Channel No. 14 (470-476 MHz). Power: 1000-kw max. visual. Antenna: 936-ft above av. terrain, 932-ft. above ground.

Latitude 390 101° Longitude

FCC Digital File Number: BPCDT-19991015ABH, Granted: October 10, 2000.

Note: Latitude and longitude coordinates shown are based on the North American Datum of 1927 (NAD 27) as currently required by the Mass Media Bureau of the FCC.

Ownership: Media General Inc. (Group Owner).

Began Operation: April 26, 1959. Test programming September 11, 1958; full operation April 26, 1959. Leslie E. Whittemore Group acquired station from James E. Blair (Television Digest, Vol. 15:16, 27). Max Jones took over station from Whittemore & Assoc. following bankruptcy (Vol. 16:24). Transfer to Standard Electronics Corp. from Max Jones, trustee in bankruptcy, approved by FCC November 2, 1960 (Vol. 16:39, 45). Sale to KAYS Inc. by Standard Electronic Corp. approved by FCC August 1, 1962. Sale to Smith Broadcasting Group Inc. by Kays Inc. approved by FCC October 12, 1988. Sale to Spartan Communications Inc. by Smith Broadcasting Group Inc. approved by FCC October 7, 1994. Sale to present owner by Spartan Communications Inc. approved by FCC March 22, 2000.

Represented (sales): Blair Television.

Represented (legal): Dow, Lohnes & Albertson PLLC.

Personnel:

Kathy Mohn, General Manager.

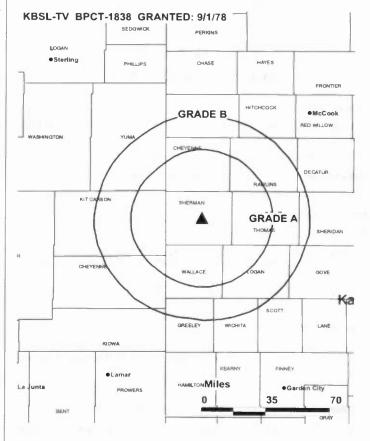
Rafl Archilla, Station Manager.

Clinton Griffiths. News Director.

Rusty Renner, Production Manager.

Laverne Goering, Programming Director

Don Vest, Chief Engineer.



© 2005 Warren Communications News

Highest 30 Sec. Rate: \$75

City of License: Goodland. Station DMA; Wichita-Hutchinson, KS. Rank: 66

Grand T otal	Cable	Non-cable	Total
	TV Households	TV Households	TV Households
Estimated Station Totals * Average Weekly Circulation (2004) Average Daily Circulation (2004)	3,110 2,229	7,920 1,653	11,030 3,882 2,278

Station OMA Total	Cable TV Households	Non-cable TV Households	Total TV Households
Estimated Station Totals * Average Weekly Circulation (2004) Average Daily Circulation (2004)	3,110 2,229	6,990 1,464	10,100 3,693 2,213

Other OMA Total	Cable TV Households	Non-cable TV Households	Total TV Households
Estimated Station Totals *	0	930	930
Average Weekly Circulation (2004) Average Daily Circulation (2004)	0	189	189 65

^{*}Estimated station totals are sums of the Nielsen TV and Cable TV household estimates for each county in which the station registers viewing of more than 5% as per the Nielsen Survey Methods,

KSNC Ch. 2 (Satellite of KSNW, Wichita)

Network Service: NBC

Licensee: Emmis Television License Corp. of Wichita, 3500 W. Olive Ave., Suite 1450, Burbank, CA 91505-4604.

Durbank, OA 31303-4004.

Studio: 482 N. Highway 281, Great Bend, KS 67530.

Mailing Address: 482 N Highway 281, Great Bend, KS 67530.

Phone: 620-793-7868. Fax: 620-793-3079.

E-mail: soswald@ksn.com
Web Site: http://www.ksn.com

Technical Facilities: Channel No. 2 (54-60 MHz). Authorized power: 100-kw visual, 17.8-kw aural. Antenna: 970-ft above av. terrain, 1006-ft. above ground, 2875-ft.

above sea level.

Latitude 38° 25' 54" Longitude 98° 46' 24"

Transmitter: U.S. Hwy. 281, 4-ml, N of city limits.

Digital Facilities: Channel No. 22 (518-524 MHz). Power: 1000-kw max. visual. Antenna: 856-ft above av. terrain, 853-ft. above ground, 2871-ft. above sea level.

Latitude 38° 25' 54" Longitude 98° 46' 18"

FCC Digital File Number: BPCDT-990610KF. Granted: May 03, 2001.

Note: Latitude and longitude coordinates shown are based on the North American Datum of 1927 (NAD 27) as currently required by the Mass Media Bureau of the FCC.

Satellite Earth Station: Transmitter RCA; RCA Americom, 3.6-meter Ku-band.

News Services: KSN, Conus, AP.

Ownership: Emmis Communications Corp. (Group Owner).

Began Operation: November 28, 1954. Transfer to present owner by Lee Enterprises Inc. approved by FCC September 27, 2000 (Television Digest, Vol. 40:20). Sale to Lee Enterprises Inc. by SJL Broadcast Management approved by FCC June 27, 1995. Sale to SJL of Kansas Corp. by Standard Corp. approved by FCC August 8, 1988 (Vol. 28:15, 20). Sale (with satellites KSNG, Garden City, KS; and KSNK, McCook, NE) by Central Kansas Television Co. Inc. approved by FCC June 13, 1962 (Vol. 2:25).

Represented (sales): Katz Television.

Represented (legal): Wiley, Rein & Fielding.

Represented (engineering): Hammett & Edison Inc

Personnel:

Shawn Oswald, General Manager.

David Bell, Promotion Director

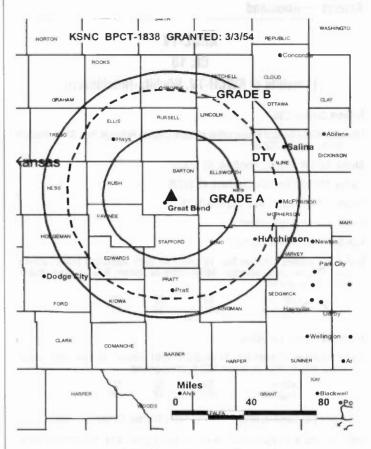
David Thornton, Production Director.

Dan Hogan, Local Sales Manager

Becky Swan, National Sales Manager.

Todd Spessard, News Director.

Dave Rickles, Chief Engineer.



© 2005 Warren Communications News

Georgianna Mattke, Business Manager.

Betty Erickson, Program Coordinator.

Rates: On request

GrandTotal

City of License: Great Bend. Station DMA: Wichita-Hutchinson, KS. Rank: 66.

Circulation © 2004 Nielsen. Coverage based on Nielsen study

	TV Households	TV Households	TV Households
Estimated Station Totals * Average Weekly Circulation (2004) Average Daily Circulation (2004)	34,740 21,634	15,440 5,859	50,180 27,493 15,867
Station DMA Total	Cable TV Households	Non-cable TV Households	Total TV Households
Estimated Station Totals * Average Weekly Circulation (2004) Average Daily Circulation (2004)	33,610 21,446	15,440 5,859	49,050 27,305 15,814
Other DMA Total	Cable TV Households	Non-cable TV Households	Total TV Households
Estimated Station Totals * Average Weekly Circulation (2004) Average Daily Circulation (2004)	1,130 188	0	1,130 188 53

Cable

Non-cable

Total

^{*}Estimated station totals are sums of the Nielsen TV and Cable TV household estimates for each county in which the station registers viewing of more than 5% as per the Nielsen Survey Methods.

KSNC-DT Ch. 22

Network Service: NBC.

Licensee: Emmis Television License Corp. of Wichlta, 3500 W. Olive Ave., Suite 1450,

Burbank, CA 91505-4604

Studio: 482 N. Hwy. 281, Great Bend, KS 67530.

Mailing Address: 482 N. Hwy. 281, Great Bend, KS 67530.

Phone: 620-793-7868. Fax: 620-793-3079.

E-mail: soswald@ksn.com
Web Site: http://www.ksn.com

Technical Facilities: Channel No. 22 (518-524 MHz). Authorized power: 1000-kw max. visual. Antenna: 856-ft above av. terrain, 853-ft. above ground, 2871-ft. above

sea level.

Latitude 38° 25' 54' Longitude 98° 46' 18°

Transmitter: U.S. Hwy. 281, 4-mi. N of Great Bend.

Note: Latitude and longitude coordinates shown are based on the North American Datum of 1927 (NAD 27) as currently required by the Mass Media Bureau of the FCC. Ownership: Emmis Communications Corp. (Group Owner).

Began Operation: September 13, 2002. Standard Definition. Operating under Special Temporary Authority at 3.39-kw max. visual.

Represented (legal): Cavell, Mertz & Davis Inc.

Personnel:

Shawn Oswald, General Manager.

David Bell, Promotion Director.

David Thornton, Production Director.

Dan Hogan, Local Sales Manager.

Becky Swan, National Sales Manager.

Todd Spessard, News Director.

Dave Rickles, Chief Engineer.

Georgianna Mattke, Business Manager.

Betty Erickson, Program Coordinator.

City of License: Great Bend. Station DMA: Wichita-Hutchinson, KS. Rank: 66.

KBSH-TV

Ch. 7

(Satellite of KWCH-TV, Wichita-Hutchinson)

Network Service: CBS.

Licensee: Media General Broadcasting of South Carolina Holdings, Inc., 333 E. Franklin St., Richmond, VA 23219.

Studio: 2300 Hall St., Hays, KS 67601

Mailing Address: 2300 Hall St., Hays, KS 67601

Phone: 785-625-5277. Fax: 785-625-1161.

E-mail: kmohn@kwch.com Web Site: http://www.kwch.com

Technical Facilities: Channel No. 7 (174-180 MHz). Authorized power: 316-kw visual, 32.4-kw aural. Antenna: 710-ft above av. terrain, 821-ft. above ground, 2840-ft.

above sea level.

Latitude Longitude

Transmitter: 2300 Hall St.

Digital Facilities: Channel No. 20 (506-512 MHz). Power: 1000-kw max. visual. Antenna: 709-ft above av. terrain, 763-ft. above ground.

Longitude

FCC Digital File Number: BPCDT-19991015ABF. Granted: March 07, 2001

Note: Latitude and longitude coordinates shown are based on the North American Datum of 1927 (NAD 27) as currently required by the Mass Media Bureau of the FCC.

Satellite Earth Stations: Transmitter RCA; AFC, 3.6-meter Ku-band; ADM, 4.8-meter C-band; Standard Communications, M/A-Com receivers.

News Service: UPI

Ownership: Media General Inc. (Group Owner).

Began Operation: September 2, 1958. Represented (sales): Blair Television.

Represented (legal): Dow, Lohnes & Albertson PLLC

Personnel:

Kathy Mohn, General Manager.

Rafael Archilla, Station & Regional Sales Manager.

Dennis Massier, Engineering Director.

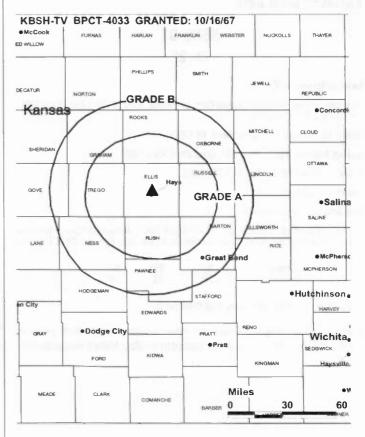
Clinton Griffiths. News Director.

Laverne Goering, Program Director.

John Salem, General Sales Manager

Don Vest, Chief Engineer.

Highest 30 Sec. Rate: \$110.



© 2005 Warren Communications News

City of License: Hays. Station DMA: Wichita-Hutchinson, KS. Rank: 66.

GrandTotal	Cable TV Households	Non-cable TV Households	Total TV Households
Estimated Station Totals * Average Weekly Circulation (2004) Average Daily Circulation (2004)	28,240 13,469	12,720 4,455	40,960 17,924 10,893
Station OMA Total	Cable TV Households	Non-cable TV Households	Total TV Households
Estimated Station Totals * Average Weekly Circulation (2004) Average Daily Circulation (2004)	23,470 11,483	11,670 4,283	35,140 15,766 9,855

Other DMA Total	Cable	Non-cable	Total
	TV Households	TV Households	TV Households
Estimated Station Totals * Average Weekly Circulation (2004) Average Daily Circulation (2004)	4,770 1,986	1,050 172	5,820 2,158 1,038

^{*}Estimated station totals are sums of the Nielsen TV and Cable TV household estimates for each county in which the station registers viewing of more than 5% as per the Nielsen Survey Methods.

KBDK

Ch. 14

(Satellite of KSAS-TV, Wichita)

Network Service: FOX.

Licensee: Clear Channel Radio Licenses Inc., 200 Concord Plaza, Suite 600, San

Antonio, TX 78216.

Studio: 316 N. West St., Witchita, KS 67203.

Mailing Address: 316 N. West St., Wichita, KS 67203

Phone: 316-942-2424. Fax: 316-942-8927.

E-mail: foxfeedback@foxkansas.com

Web Site: http://www.foxkansas.com

Technical Facilities: Channel No. 14 (470-476 MHz). Authorized power: 29.38-kw max, visual. Antenna: 525-ft above av. terrain, 518-ft. above ground, 2447-ft. above sea level.

Latitude 52" Longitude

Transmitter: 4-mi. W of Susank

Note: Latitude and longitude coordinates shown are based on the North American Datum of 1927 (NAD 27) as currently required by the Mass Media Bureau of the FCC.

Ownership: Clear Channel Communications Inc. (Group Owner)

Represented (legal): Wiley, Rein & Fielding

Personnel:

Kent Cornish, General Manager.

Dave Caruso, Chief Engineer.

Rates: On request.

City of License: Hoisington. Station DMA: Wichita-Hutchinson, KS. Rank: 66.

GrandTotal	Cable	Non-cable	Total
	TV Households	TV Households	TV Households
Estimated Station Totals * Average Weekly Circulation (2004) Average Daily Circulation (2004)	25,770 9,538	8,120 1,658	33,890 11,196 3,687

Station OMA Total	Cable	Non-cable	Total
	TV Households	TV Households	TV Households
Estimated Station Totals * Average Weekly Circulation (2004) Average Daily Circulation (2004)	24,470 9,416	8,120 1,658	32,590 11,074 3,678

Other OMA Total	Cable TV Households	Non-cable TV Households	Total TV Households
Estimated Station Totals * Average Weekly Circulation (2004)	1,300 122	0	1,300 122
Average Daily Circulation (2004)			9

^{*}Estimated station totals are sums of the Nielsen TV and Cable TV household estimates for each county in which the station registers viewing of more than 5% as per the Nielsen Survey Methods.

Kansas — Hutchinson

KSCC

Ch. 36

Network Service: UPN.

Licensee: Mercury Broadcasting Co. Inc., 115 E. Travis, Suite 533, San Antonio, TX

78205.

Studio: 316 N. West St., Wichita, KS 67203.

Mailing Address: 316 N. West St., Wichita, KS 67203.

Phone: 316-941-1036. Fax: 316-942-5188.

E-mail: upnfeedback@upnkansas.com Web Site: http://www.upnkansas.com

Technical Facilities: Channel No. 36 (602-608 MHz). Authorized power: 3500-kw max. & 3500-kw horizontal visual, 350-kw & 350-kw horizontal aural. Antenna: 1079-ft above av. terrain, 1079-ft. above ground, 2470-ft. above sea level.

Latitude Longitude 37°

56' 30'

23 42

Transmitter: 4-mi. S & 0.4-mi. E of Halstead.

Digital Facilities: Channel No. 36 (602-608 MHz). Power: 1000-kw max. visual Antenna: 1017-ft above av. terrain, 1017-ft. above ground.

Latitude Longitude

37°

56

66' 2'

FCC Digital File Number: BPCDT-19991029AEO. Granted: February 23, 2001.

Note: Latitude and longitude coordinates shown are based on the North American Datum of 1927 (NAD 27) as currently required by the Mass Media Bureau of the FCC.

LMA: Local marketing agreement with KSAS-TV (F), Wichita-Hutchinson,

Ownership: Mercury Broadcasting Co. Inc. (Group Owner).

Began Operation: January 4, 2001. Sale to Viacom International Inc. by Three Feathers Communications Inc. approved by FCC October 1, 1999. Sale to present owner by Viacom International Inc. approved by FCC May 31, 2001.

Represented (sales): Millennium Sales & Marketing.

Represented (legal): Arter & Hadden LLP.

Represented (engineering): Bell Consulting Inc.

Personnel:

Kent Cornish, General Manager.

Michael Truman, Promotion Director.

Ken Whitney, Production Manager.

Shelly Owens, Traffic Manager.

Jeff McCausland, Director of Sales & Marketing.

David Hill, Local Sales Manager.

Todd Murphy, National Sales Manager.

David Caruso, Chief Engineer.

Linda Madzey, Program Director.

Rates: On request.

City of License: Hutchinson, Station DMA: Wichita-Hutchinson, KS. Rank: 66,

GrandTotal	Cable TV Households	Non-cable TV Households	Total TV Households
Estimated Station Totals * Average Weekly Circulation (2004) Average Daily Circulation (2004)	253,690 64,814	96,200 27,771	349,890 92,585 29,593
Challes OHA Takel	Cable	Non-cable	Total
Station OMA Total		TV Households	Total TV Households

^{*}Estimated station totals are sums of the Nielsen TV and Cable TV household estimates for each county in which the station registers viewing of more than 5% as per the Nielsen Survey Methods.

Kansas — Hutchinson

KSCC-DT

Ch. 36

Network Service: IND.

Licensee: Mercury Broadcasting Co. Inc., 115 E. Travis, Suite 533, San Antonio, TX

78205.

Studio: 316 N. West St., Witchita, KS 67203.

Mailing Address: 316 N. West St., Witchita, KS 67203.

Phone: 316-941-1036. Fax: 316-942-5188.

E-mail: upnfeedback@upnkansas.com

Web Site: http://www.upnkansas.com

Technical Facilities: Channel No. 36 (602-608 MHz). Authorized power: 1000-kw max. visual. Antenna: 1017-ft above av. terrain, 1017-ft. above ground.

Latitude Longitude 37° 97° 56' 30' ď

23"

Note: Latitude and longitude coordinates shown are based on the North American Datum of 1927 (NAD 27) as currently required by the Mass Media Bureau of the FCC. Ownership: Mercury Broadcasting Co. Inc. (Group Owner).

Began Operation: Station operating; no on-air date

Represented (sales): Millennium Sales & Marketing.

Personnel:

Kent Cornish, General Manager.

Michael Truman, Promotion Director.

Ken Whitney, Production Manager.

Shelly Owens, Traffic Manager.

Jeff McCausland, Director of Sales & Marketing.

David Hill, Local Sales Manager.

Todd Murphy, National Sales Manager.

David Caruso, Chief Engineer.

Linda Madzey, Program Director.

City of License: Hutchinson. Station DMA: Wichlta-Hutchinson, KS. Rank: 66.

KMCI Ch. 38

Network Service: IND.

Licensee: E. W. Scripps Co., 312 Walnut St., 28th Floor, Cincinnati, OH 45202.

Studio: 4720 Oak St., Kansas City, MO 64112.

Mailing Address: 4720 Oak St., Kansas City, MO 64112.

Phone: 816-753-4141. Fax: 816-932-4122.

E-mail: comments@kmcl.com

Web Site: http://www.kmci.com

Technical Facilities: Channel No. 38 (614-620 MHz). Authorized power: 4743.8-kw max. visual. Antenna: 1083-ft above av. terrain, 1004-ft. above ground, 2018-ft. above sea level.

Latitude

Latitude Longitude 38° 95° 53' 46'

Holds CP for change to 5000-kw max. visual, 1069-ft above av. terrain, 1129-ft. above ground, 2013-ft. above sea level; lat. 38° 58' 42", long. 94° 32' 001.80", BMPCT-20020621AAQ.

Transmitter: 5.77-mi. SE of Lawrence

Digital Facilities: Channel No. 36 (602-608 MHz), Power: 500-kw max. vlsual Antenna: 954-ft above av. terraln, 1014-ft. above ground, 1899-ft. above sea level.

Latitude Longitude

38° 94°

42" 001"

FCC Digital File Number: BMPCDT-20020621AAF. Granted: September 17, 2002.

Note: Latitude and longitude coordinates shown are based on the North American Datum of 1927 (NAD 27) as currently required by the Mass Media Bureau of the FCC.

Satellite Earth Station: Transmitter NEC; Comtech, 5-meter C-band.

Ownership: E. W. Scripps Co. (Group Owner).

Began Operation: February 1, 1988. Sale to present owner by Miller Broadcasting Inc. approved by FCC February 3, 2000.

Represented (sales): Harrington, Righter & Parsons Inc.

Represented (legal): Baker & Hostetler LLP.

Personnel:

Jim Swinehart, Vice President & General Manager.

Don Nardo, Promotion Director.

Jim Neal, Production Manager.

Acicia Curry, Traffic Manager.

Craig Allison, Station Manager.

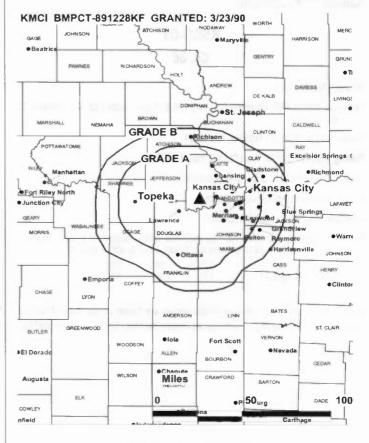
Alan Fuchsman, General Sales Manager.

Dan Mason, Local Sales Manager.

Mike Wang, National Sales Manager.

Debble Bush, News Director.

Barry Pinney, Chief Engineer.



© 2005 Warren Communications News

Brian Graver, Business Manager.

Dana Boyd, Program Director.

Rates: On request.

City of License: Lawrence. Station DMA: Kansas City, MO. Rank: 31.

GrandTotal	Cable	Non-cable	Total
	TV Households	TV Households	TV Households
Estimated Station Totals * Average Weekly Circulation (2004) Average Daily Circulation (2004)	528,240 118,976	317,900 62,801	846,140 181,777 52,638

Station DMA Total	Cable	Non-cable	Total
	TV Households	TV Households	TV Households
Estimated Station Totals * Average Weekly Circulation (2004) Average Daily Circulation (2004)	528,240 118,976	280,200 58,461	808,440 177,437 51,911

Other DMA Total	Cable TV Households	Non-cable TV Households	Total TV Households
Estimated Station Totals *	0	37,700	37,700
Average Weekly Circulation (2004) Average Daily Circulation (2004)	0	4,340	4,340 727

^{*}Estimated station totals are sums of the Nielsen TV and Cable TV household estimates for each county in which the station registers viewing of more than 5% as per the Nielsen Survey Methods.

Kansas — Lawrence

KMCI-DT Ch. 36

Network Service: IND.

Licensee: E.W. Scripps Co., 312 Walnut St., 28th Floor, Cincinnatl, OH 45202.

Studio: 4720 Oak St., Kansas City, MO 64112.

Mailing Address: 4720 Oak St., Kansas City, MO 64112.

Phone: 816-753-4141. Fax: 816-932-4122.

E-mail: comments@kmci.com
Web Site: http://www.kmci.com

Technical Facilities: Channel No. 36 (602-608 MHz). Authorized power: 500-kw max. visual. Antenna: 954-ft above av. terrain, 1014-ft. above ground, 1899-ft. above sea

level.

Latitude 38° 58' 42" Longitude 94° 32' 001"

Note: Latitude and longitude coordinates shown are based on the North American Datum of 1927 (NAD 27) as currently required by the Mass Media Bureau of the FCC.

Ownership: E. W. Scripps Co. (Group Owner).

Began Operation: Station operating; no on-air date.

Personnel:

Jim Swinehart, Vice President & General Manager.

Dana Boyd, Program Director.

Jim Neal, Production Manager.

Alicia Curry, Traffic Manager.

Craig Allison, Station Manager.

Alan Fuchsman, General Sales Manager.

Dan Mason, Local Sales Manager.

Mike Wang, National Sales Manager.

Debbie Bush, News Director.

Barry Pinney, Chief Engineer.

Biran Graver, Business Manager.

Dana Boyd, Program Director.

City of License: Lawrence. Station DMA: Kansas City, MO. Rank: 31.

KFJX Ch. 14

Network Service: FOX.

Licensee: Surtsey Media LLC, 73 Kercheval Ave., Suite 100, Grosse Pointe Farms, MI 48236.

40200.

Studio: 2950 N.E. Hwy. 69, Pittsburg, KS 66762.

Mailing Address: 73 Kercheval Ave., Suite 100, Grosse Pointe Farms, MI 48236.

Phone: 417-782-1414; 620-230-0565. Fax: 417-206-4081.

Web Site: http://www.fox14tv.com

Technical Facilities: Channel No. 14 (470-476 MHz). Authorized power: 5000-kw max. visual. Antenna: 535-ft above av. terrain, 535-ft. above ground, 1424-ft. above sea level.

Latitude

Latitude Longitude 37° 94° 13'

Transmitter: 0.4-mi. SSW of State Rte. AA & S.W. 90th Lane Intersection.

Note: Latitude and longitude coordinates shown are based on the North American Datum of 1927 (NAD 27) as currently required by the Mass Media Bureau of the FCC.

Ownership: Dana Christian Raymant (Group Owner).

Began Operation: October 18, 2003. Transfer to present owner by Davis Television LLC & DTV Inc. approved by FCC January 15, 2003.

Represented (legal): Fletcher, Heald & Hildreth PLC.

Represented (engineering): Bernard R. Segal PE.

Personnel:

John Davis, President.

Kenneth R. Killroy, Vice President, Secy., Chief Financial Officer.

Gerald S. Grey, Vice President.

Darren Dishman, General Manager.

Darren Prather, General Sales Manager

Kevin Hamilton, Local Sales Manager.

Larry White

City of License: Pittsburg. Station DMA: Joplin, MO-Pittsburg, KS. Rank: 146.

GrandTotal	Cable	Non-cable	Total
	TV Households	TV Households	TV Households
Estimated Station Totals * Average Weekly Circulation (2004) Average Daily Circulation (2004)	61,570 7,741	68,710 9,666	130,280 17,407 6,425

Station OMA Total	Cable	Non-cable	Total
	TV Households	TV Households	TV Households
Estimated Station Totals * Average Weekly Circulation (2004) Average Daily Circulation (2004)	61,570 7,741	68,710 9,666	130,280 17,407 6,425

^{*}Estimated station totals are sums of the Nielsen TV and Cable TV household estimates for each county in which the station registers viewing of more than 5% as per the Nielsen Survey Methods.

KOAM-DT Ch. 30

Network Service: CBS.

Grantee: Saga Quad States Communications LLC, 2950 N.E. Hwy. 69, Pittsburg, KS

66762.

Studio: 2950 N.E. Hwy. 69, Pittsburg, KS 66762. Mailing Address: Box 659, Pittsburg, KS 66762. Phone: 417-624-0233. Fax: 417-624-3115.

E-mail: dthomas@koamtv.com Web Site: http://www.koamtv.com

Technical Facilities: Channel No. 30 (566-572 MHz). Authorized power: 4.2-kw

visual. Antenna: 1115-ft above av. terrain, 1115-ft. above ground.

Latitude 37° Longitude 94°

Note: Latitude and longitude coordinates shown are based on the North American Datum of 1927 (NAD 27) as currently required by the Mass Media Bureau of the FCC.

Dwnership: Saga Communications Inc. (Group Owner).

Began Dperation: November 12, 2002. Operating under Special Temporary Authority

at 0.14-kw max. visual.

Represented (sales): Continental Television Sales.

Personnel:

Danny Thomas, President & General Manager.

Kate McNulty, Promotion Director.

Steve Holmsworth, Production Manager.


Dale Switzer, Creative Services Director.

Jill Nelson, Traffic Manager.

Darren Prather, General Sales Manager.

Kevin Hamilton, Local Sales Manager.

Jonathan Haut, Regional Sales Director.



© 2005 Warren Communications News

Kristi Spencer, News Director.

Larry W. White, Chief Engineer.

Debbie Auman, Business Manager.

Judie Lloyd, Program Coordinator.

City of License: Pittsburg. Station DMA: Joplin, MO-Pittsburg, KS. Rank: 146.

KOAM-TV Ch. 7

Network Service: CBS.

Licensee: Saga Quad States Communications LLC, 73 Kercheval Ave., Grosse Point Farms. MI 48236.

Studios: 745 Rangeline, Joplin, MO 64801; 2950 N.E. Hwy. 69, Pittsburg, KS 66762.

Malling Address: Box 659, Pittsburg, KS 66762.

Phone: 417-624-0233. Fax: 417-624-3115.

E-mail: dthomas@koamtv.com

Web Site: http://www.koamtv.com

Technical Facilities: Channel No. 7 (174-180 MHz). Authorized power: 316-kw visual, 63.1-kw aural. Antenna: 1092-ft above av. terrain, 1159-ft. above ground, 2049-ft. above sea level.

Latitude 37° 13' 15' Longitude 94° 42' 25'

Transmitter: Intersection of U.S. 69 & Lawton Rd., 11-mi. S of Pittsburg.

Digital Facilities: Channel No. 30 (566-572 MHz). Power: 4.2-kw visual. Antenna: 1115-ft above av. terrain, 1115-ft. above ground.

Latitude 37° 13' 15" Longitude 94° 42' 25"

FCC Digital File Number: BMPCDT-20011206AAF. Granted: January 25, 2002.

Note: Latitude and longitude coordinates shown are based on the North American Datum of 1927 (NAD 27) as currently required by the Mass Media Bureau of the FCC.

Multichannel TV Sound: Stereo only.

Satellite Earth Stations: Transmitter RCA; Scientific-Atlanta, 4-meter C-band; RCA Americom, 4.6-meter Ku-band; Scientific-Atlanta, 7-meter C-band; Scientific-Atlanta, M/A-Com receivers.

News Services: UPI, AP

Ownership: Saga Communications Inc. (Group Owner).

Began Operation: December 13, 1953. Sale to Draper Communications by Mid-Continent Telecastings Inc. approved by FCC September 27, 1984 (Television Digest, Vol. 24:34). Sale to KOAM-TV by Draper Communications approved by FCC May 28, 1993. Sale to Scarecrow Inc. by KOAM-TV approved by FCC May 28, 1993. Sale to present owner by Scarecrow Inc. approved by FCC August 19, 1994 (Vol. 34:42).

Represented (sales): Continental Television Sales

Represented (legal): Smithwick & Belendiuk PC.

Personnel:

Danny Thomas, President & General Manager.

Kate McNulty, Promotion Director.

Steve Holinsworth, Production Manager

Dale Switzer, Creative Services Director

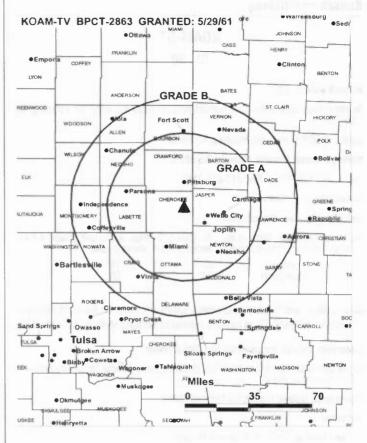
Jill Nelson, Traffic Manager.

Darren Prather, General Sales Manager.

Kevin Hamilton, Local Sales Manager.

Jonathan Haut, Regional Sales Director.

Kristi Spencer, News Director.



© 2005 Warren Communications News

Larry W. White, Chief Engineer,

Debbie Auman, Business Manager.

Judie Lloyd, Program Coordinator.

Highest 30 Sec. Rate: \$400.

City of License: Pittsburg. Station DMA: Joplin, MO-Pittsburg, KS. Rank: 146.

GrandTotal	Cable	Non-cable	Total
	TV Households	TV Households	TV Households
Estimated Station Totals * Average Weekly Circulation (2004) Average Daily Circulation (2004)	113,220 69,156	130,600 57,385	243,820 126,541 74,291

Station OMA Total	Cable	Non-cable	Total
	TV Households	TV Households	TV Households
Estimated Station Totals * Average Weekly Circulation (2004) Average Dally Circulation (2004)	76,630 58,336	74,960 50,294	151,590 108,630 66,145

Other OMA Total	Cable	Non-cable	Total
	TV Households	TV Households	TV Households
Estimated Station Totals * Average Weekly Circulation (2004) Average Daily Circulation (2004)	36,590 10,820	55,640 7,091	92,230 17,911 8,146

^{*}Estimated station totals are sums of the Nielsen TV and Cable TV household estimates for each county in which the station registers viewing of more than 5% as per the Nielsen Survey Methods.

KAAS-DT Ch. 17

Network Service: FOX.

Licensee: Clear Channel Broadcasting Licenses Inc., 200 Concord Plaza, Suite 600,

San Antonio, TX 78216.

Studio: 316 N. West St., Wichita, KS 67203.

Malling Address: 316 N. West St., Wichita, KS 67203.

Phone: 316-942-2424. Fax: 316-942-8927.

E-mall: foxfeedback@foxkansas.com Web Site: http://www.foxkansas.com

Technical Facilities: Channel No. 17 (488-494 MHz). Authorized power: 65-kw max. visual. Antenna: 1030-ft above av. terrain, 866-ft. above ground.

Note: Latitude and longitude coordinates shown are based on the North American Datum of 1927 (NAD 27) as currently required by the Mass Media Bureau of the FCC.

Ownership: Clear Channel Communications Inc. (Group Owner)

Began Operation: August 1, 2002. Standard and High Definition.

Personnel:

Kent Cornish

Michael Truman, Promotion Director.

Ken Whitney, Production Manager.

Shelley Owens, Traffic Manager.

Jeff McCausland, General Sales Manager.

David Hill, Local Sales Manager.

Tod Murphy, National Sales Manager.

David Caruso, Chief Englneer.

Teresa Parten, Business Manager.

Linda Madzey, Program Director.

City of License: Salina. Station DMA: Wichita-Hutchinson, KS. Rank: 66.

KAAS-TV Ch. 18 (Satellite of KSAS-TV, Wichita)

Network Service: FOX.

Licensee: Clear Channel Radio Licenses Inc., 200 Concord Plaza, Suite 600, San

Antonio, TX 78265-9512.

Studio: 316 N. West St., Wichita, KS 67203.

Mailing Address: 316 N. West St., Wichita, KS 67203

Phone: 316-942-2424. Fax: 316-942-8927.

E-mail: foxfeedback@foxkansas.com Web Site: http://www.foxkansas.com

Technical Facilities: Channel No. 18 (494-500 MHz). Authorized power: 612.3-kw max. visual. Antenna: 1040-ft above av. terrain, 866-ft. above ground, 2361-ft.

above sea level.

Latitude Longitude

Transmitter: Ottawa County, 282 degrees T from Manchester.

Digital Facilities: Channel No. 17 (488-494 MHz). Power: 65-kw max. visual. Antenna: 1030-ft above av. terrain, 866-ft. above ground.

Latitude Lonaitude

FCC Digital File Number: BPCDT-19991018ABF. Granted: October 11, 2000.

Note: Latitude and longitude coordinates shown are based on the North American Datum of 1927 (NAD 27) as currently required by the Mass Media Bureau of the FCC.

Ownership: Clear Channel Communications Inc. (Group Owner)

Began Operation: April 3, 1988.

Personnel:

Kent Cornish, General Manager.

Michael Truman, Promotion Director.

Ken Whitney, Production Manager.

Shelley Owens, Traffic Manager.

Jeff McCausland, General Sales Manager.

David Hill, Local Sales Manager.

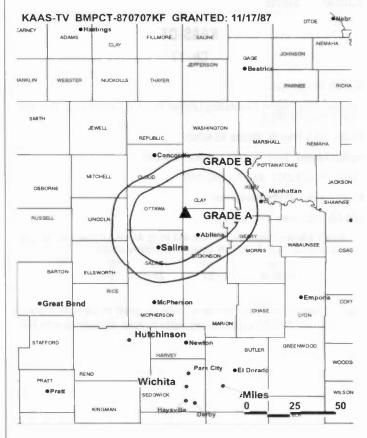
Todd Murphy, National Sales Manager.

David Caruso, Chief Engineer.

Teresa Parten, Business Manager.

Linda Madzey, Program Director.

Rates: On request.



© 2005 Warren Communications News

City of License: Salina. Station DMA: Wichita-Hutchinson, KS. Rank: 66.

GrandTotal	Cable TV Households	Non-cable TV Households	Total TV Households
Estimated Station Totals *	41,250	16,720	57,970
Average Weekly Circulation (2004) Average Daily Circulation (2004)	12,133	3,139	15,272 4,810

Station DMA Total	Cable	Non-cable	Total
	TV Households	TV Households	TV Households
Estimated Station Totals * Average Weekly Circulation (2004)	33,740	7,830	41,570
	11,185	2,563	13,748
Average Daily Circulation (2004)	11,103	2,303	4,524

Other DMA Total	Cable	Non-cable	Total
	TV Households	TV Households	TV Households
Estimated Station Totals * Average Weekly Circulation (2004) Average Daily Circulation (2004)	7,510 948	8,890 576	16,400 1,524 286

^{*}Estimated station totals are sums of the Nielsen TV and Cable TV household estimates for each county in which the station registers viewing of more than 5% as per the Nielsen Survey Methods.

KSNT Ch. 27

Network Service: NBC

Licensee: Emmis Television License Corp. of Topeka, 3500 W. Olive Ave., Suite 1450,

Burbank, CA 91505-4604.

Studio: 6835 N.W. U.S. Hwy, 24, Topeka, KS 66618.

Mailing Address: Box 2700, Topeka, KS 66601

Phone: 785-582-4000. Fax: 785-582-4783

E-mail: doverla@ksnt.com Web Site: http://www.ksnt.com

Technical Facilities: Channel No. 27 (548-554 MHz). Authorized power: 1094-kw max. & 912-kw horizontal visual, 165-kw & 138-kw horizontal aural. Antenna: 1047-ft above av. terrain, 1149-ft. above ground, 2049-ft. above sea level.

Longitude

95°

33.5"

Transmitter: 6835 N.W. U.S. Hwy. 24.

Digital Facilities: Channel No. 28 (554-560 MHz), Power: 1000-kw max, visual. Antenna: 1047-ft above av. terrain, 1119-ft. above ground.

> Latitude Longitude

95°

47

34" 04"

FCC Digital File Number: BPCDT-19991021AAM. Granted: October 31, 2000.

Note: Latitude and longitude coordinates shown are based on the North American Datum of 1927 (NAD 27) as currently required by the Mass Media Bureau of the FCC.

Satellite Earth Stations: Transmitter Thales; RCA Americom, 3-meter Ku-band; Harris, 4.6-meter Ku-band; Harris, 11-meter Ku-band; Scientific-Atlanta, M/ A-Com, Harris receivers.

News Services: NBC News Channel, KSN, Conus, AP.

Ownership: Emmis Communications Corp. (Group Owner).

Began Operation: December 28, 1967.

Represented (sales): Harrington, Righter & Parsons Inc.

Personnel:

Ken Selvaggi, Vice President & General Manager

Brenda Rodriquez-Kane, Production Manager.

Keith Walberg, Creative Services Director.

Gary Lindberg, Traffic Coordinator.

Tim Bentley, General Sales Manager.

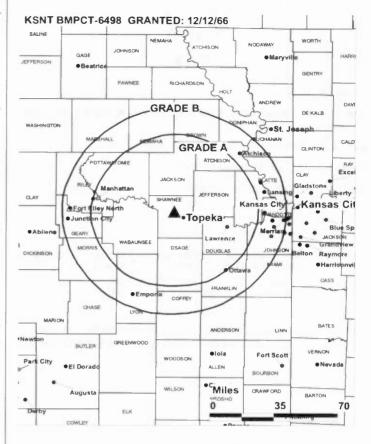
Phil Maddern, National Sales Manager.

Michelle Barlow, News Director,

Doug Overla, Chief Engineer.

Connie Goodson, Business Manager,

Laura Terrel, Programming Assistant.



© 2005 Warren Communications News

Highest 30 Sec. Rate: \$1200.

City of License: Topeka, Station DMA: Topeka, KS. Rank: 137.

GrandTotal	Cable TV Households	Non-cable TV Households	Total TV Households
Estimated Station Totals * Average Weekly Circulation (2004) Average Daily Circulation (2004)	153,530 98,569	71,740 32,799	225,270 131,368 69,711
			_

Station DMA Total	Cable	Non-cable	Total
	TV Households	TV Households	TV Households
Estimated Station Totals * Average Weekly Circulation (2004)	112,530	54,720	167,250
	77,381	30,154	107,535
Average Daily Circulation (2004)	,	,	59,046

Other DMA Total	Cable	Non-cable	Total
	TV Households	TV Households	TV Households
Estimated Station Totals * Average Weekly Circulation (2004) Average Daily Circulation (2004)	41,000 21,188	17,020 2,645	58,020 23,833 10,665

^{*}Estimated station totals are sums of the Nielsen TV and Cable TV household estimates for each county in which the station registers viewing of more than 5% as per the Nielsen Survey Methods

KSNT-DT

Ch. 28

Network Service: NBC

Grantee: Emmls Television License Corp. of Topeka, 3500 W. Olive Ave., Suite 1450,

Burbank, CA 91505-4604.

Studio: 66835 NW US Hwy 24, Topeka, KS 66618.

Mailing Address: Box 2700, Topeka, KS 66601.

Phone: 785-582-4000. Fax: 785-582-4783.

E-mail: doverla@ksnt.com

Web Site: http://www.ksnt.com

Technical Facilities: Channel No. 28 (554-560 MHz). Authorized power: 1000-kw

max. visual. Antenna: 1047-ft above av. terrain, 1119-ft. above ground.

Latitude Longitude 39° 95° 05

34" 04"

Note: Latitude and longitude coordinates shown are based on the North American Datum of 1927 (NAD 27) as currently required by the Mass Media Bureau of the FCC.

Ownership: Emmis Communications Corp. (Group Owner).

Began Operation: Station operating under Special Temporary Authority; no on-alr date

Represented (sales): Continental Television Sales.

Personnel:

Ken Selvaggi, Vice President & General Manager.

Brenda Rodriquez-Kane, Production Manager.

Keith Walberg, Creative Services Director.

Gary Lindberg, Traffic Coordinator.

Tim Bentley, General Sales Manager.

Phil Maddern, National Sales Manager.

Michelle Barlow, News Director.

Doug Overla, Chief Engineer.

Connie Goodson, Businsess Manager.

Laura Terrel, Programming Assistant.

City of License: Topeka, Station DMA: Topeka, KS. Rank: 137.

KTKA-DT

Ch. 48

Network Service: ABC.

Grantee: Northeast Kansas Broadcast Service Inc., Box 4949, Topeka, KS 66614.

Studio: 2121 S.W. Chelsea Dr., Topeka, KS 66604.

Mailing Address: Box 4949, Topeka, KS 66614.

Phone: 785-273-4949. Fax: 785-273-7811.

E-mail: mcaudle@ktka.tv

Web Site: http://www.ktka.tv

Technical Facilities: Channel No. 48 (674-680 MHz). Authorized power: 25-kw max.

visual. Antenna: 1468-ft above av. terrain, 1408-ft. above ground.

Latitude Longitude

95°

011

33.58" 55 01.01" Note: Latitude and longitude coordinates shown are based on the North American Datum of 1927 (NAD 27) as currently required by the Mass Media Bureau of the FCC.

Ownership: Brechner Management Co. (Group Owner).

Began Operation: Station operating under Special Temporary Authority; no on-air date

Represented (sales): Millennium Sales & Marketing.

Personnel:

Bob Fulmer, General Manager & General Sales Manager.

Steve Drain, Creative Services & Promotion Director.

Angie Cox, Traffic Manager.

Rudy Guzman, Operations & Production Manager.

Mike Caudle, Chief Engineer.

Ellen Wheeler, Business Manager.

Ann Hodges, Program Director.

City of License: Topeka. Station DMA: Topeka, KS. Rank: 137.

KTKA-TV Ch. 49

Network Service: ABC.

Licensee: Northeast Kansas Broadcast Service Inc., Box 4949, Topeka, KS 66604.

Studio: 2121 S.W. Chelsea Dr., Topeka, KS 66604. Mailing Address: Box 4949, Topeka, KS 66604.

Phone: 785-273-4949. Fax: 785-273-7811.

E-mail: mcaudle@ktka.tv Web Site: http://www.ktka.tv

Technical Facilities: Channel No. 49 (680-686 MHz), Authorized power: 2690-kw max. visual, aural. Antenna: 1486-ft above av. terrain, 1416-ft. above ground, 2526-ft. above sea level.

001 Latitude 39 Longitude 959 551 001"

Transmitter: 2300 West Union Rd

Digital Facilities: Channel No. 48 (674-680 MHz). Power: 25-kw max. visual Antenna: 1468-ft above av. terrain, 1408-ft. above ground.

Latitude

Longitude

33.58 01.01

34"

FCC Digital File Number: BPCDT-19991101AKF. Granted: June 09, 2000.

Note: Latitude and longitude coordinates shown are based on the North American Datum of 1927 (NAD 27) as currently required by the Mass Media Bureau of the FCC.

Multichannel TV Sound: Stereo only.

Satellite Earth Stations: M/A-Com, 3.7-meter C-band; Andrew, 4.5-meter Cband: Pinzone receivers.

News Service: AP

Ownership: Brechner Management Co. (Group Owner).

Began Operation: June 20, 1983. Transfer of control to Larry D. Hudson approved by FCC February 11, 1985. Sale to present owner by Hudson approved by FCC April 28, 1986 (Television Digest, Vol. 25:15).

Represented (sales): Millennium Sales & Marketing.

Represented (legal): Cohn & Marks.

Personnel:

Bob Fulmer, General Manager & General Sales Manager.

Steve Drain, Promotion Director & Creative Services Manager.


Angie Cox, Traffic Manager.

Rudy Guzman, Operations & Production Manager.

Mike Caudle, Chief Engineer.

Ellen Wheeler, Business Manager.

Ann Hodges, Program Director



© 2005 Warren Communications News

Highest 30 Sec. Rate: \$500.

City of License: Topeka, Station DMA: Topeka, KS. Rank: 137.

GrandTotal	Cable TV Households	Non-cable TV Households	Total TV Households
Estimated Station Totals * Average Weekly Circulation (2004) Average Daily Circulation (2004)	147,010 58,602	66,270 23,613	213,280 82,215 29,595
Station DMA Total	Cable	Non-cable	Total

Station DMA Total	Cable	Non-cable	Total
	TV Households	TV Households	TV Households
Estimated Station Totals * Average Weekly Circulation (2004) Average Daily Circulation (2004)	112,530 52,677	54,720 22,566	167,250 75,243 27,867

Other DMA Total	Cable TV Households	Non-cable TV Households	Total TV Households
EstImated Station Totals * Average Weekly Circulation (2004) Average Daily Circulation (2004)	34,480 5,925	11,550 1,047	46,030 6,972 1,728

^{*}Estimated station totals are sums of the Nielsen TV and Cable TV household estimates for each county in which the station registers viewing of more than 5% as per the Nielsen Survey Method

WIBW-DT

Ch. 44

Network Service: CBS.

Grantee: Gray Television Licensee Inc., 6331 S.W. Commerce Place, Topeka, KS

66615.

Studio: 631 S.W. Commerce Place, Topeka, KS 66615.

Mailing Address: 631 SW Commerce Place, Topeka, KS 66615.

Phone: 785-272-6397; 785-272-3456. Fax: 785-272-0117.

E-mail: promotions@wibw.com

Web Site: http://www.wibw.com

Technical Facilities: Channel No. 44 (650-656 MHz). Authorized power: 892.3-kw

max. visual. Antenna: 1381-ft above av. terrain, 1194-ft. above ground.

Latitude Longitude 39° 96° 00'

19" 58"

Note: Latitude and longitude coordinates shown are based on the North American Datum of 1927 (NAD 27) as currently required by the Mass Medla Bureau of the FCC.

Ownership: Gray Television Inc. (Group Owner).

Began Operation: Station operating under Special Temporary Authority; no on-air date

Represented (legal): Wiley, Rein & Fielding.

Represented (sales): Continental Television Sales.

Personnel:

Steve Cornwell, General Manager.

Mike Turner, Operations Manager.

Joy Havertield, General Sales Manager.

Jon Janes, News Director.

Elmer Gunderson, Chief Engineer.

Mark Doan, Technical Director.

Rick Engstrom, Business Manager.

Sharon Cole, Program Director.

Donita Mishler, Traffic Manager.

City of License: Topeka. Station DMA: Topeka, KS. Rank: 137.

WIBW-TV Ch. 13

Network Service: CBS

Licensee: Gray Television Licensee Inc., 631 S.W. Commerce Place, Topeka, KS

66615

Studio: 631 SW Commerce Place, Topeka, KS 66615.

Mailing Address: 631 SW Commerce Place, Topeka, KS 66615

Phone: 785-272-6397. Fax: 785-272-0117

E-mail: promotions@wibw.com Web Site: http://www.wibw.com

Technical Facilities: Channel No. 13 (210-216 MHz). Authorized power: 316-kw visual, 63.5-kw aural. Antenna: 1380-ft above av. terrain, 1255-ft. above ground,

2549-ft. above sea level.

18.5° 57.5° Longitude

Transmitter: 18-mi. W of Topeka & 5.5-ml. S of Maple Hill, KS

Digital Facilities: Channel No. 44 (650-656 MHz). Power: 892.3-kw max. visual Antenna: 1381-ft above av. terrain, 1194-ft. abové ground.

Longitude 96 02 58

FCC Digital File Number: BPCDT-19991029ADS. Granted: February 22, 2001.

Note: Latitude and longitude coordinates shown are based on the North American Datum of 1927 (NAD 27) as currently required by the Mass Media Bureau of the FCC.

Multichannel TV Sound: Stereo only

Satellite Earth Stations: Transmitter Harris; Simulsat, 5-meter; Microdyne, 7-

meter; Simulsat, Scientific-Atlanta, RCA, Microdyne receivers.

SNG Mobile Dish: Vertex, 2.6-meter Ku-band

News Services: CBS Newspath, AP

Ownership: Gray Television Inc. (Group Owner).

Began Operation: November 15, 1953. Sale to Stauffer Communications Inc. by Capper Publications approved by FCC December 19, 1956 (Television Digest, Vol. 12:51). Sale to Morris Communications by Stauffer approved by FCC May 2, 1995 (Vol. 34:32). Sale to Benedek Broadcasting Co. LLC by Morris approved by FCC April 12, 1996 (Vol. 35:49). Sale to present owner by Benedek Broadcasting Co. LLC approved by FCC August 29, 2002 (Vol. 42:14).

Represented (sales): Continental Television Sales

Represented (legal): Wiley, Rein Fielding

Personnel:

Steve Cornwell, General Manager

Mike Turner, Operations Manager.

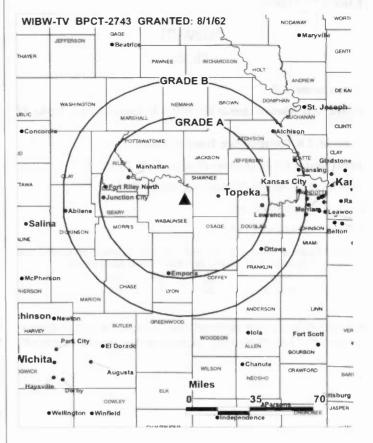
Joy Haverfield, Sales Manager

Jon Janes, News Director.

Elmer Gunderson, Chief Engineer.

Mark Doan, Technical Director

Rick Engstrom, Business Manager,



© 2005 Warren Communications News

Sharon Cole, Program Director.

Donita Mishler, Traffic Manager

Highest 30 Sec. Rate: \$450

City of License: Topeka, Station DMA: Topeka, KS. Rank: 137.

GrandTotal	Cable	Non-cable	Total
	TV Households	TV Households	TV Households
Estimated Station Totals * Average Weekly Circulation (2004) Average Daily Circulation (2004)	216,130 108,995	75,870 39,368	292,000 148,363 81,082

Station DMA Total	Cable	Non-cable	Total
	TV Households	TV Households	TV Households
Estimated Station Totals * Average Weekly Circulation (2004) Average Dally Circulation (2004)	112,530 83,173	57,470 36,240	170,000 119,413 71,055

Other DMA Total	Cable	Non-cable	Total
	TV Households	TV Households	TV Households
Estimated Station Totals * Average Weekly Circulation (2004) Average Daily Circulation (2004)	103,600 25,822	18,400 3,128	122,000 28,950 10,027

^{*}Estimated station totals are sums of the Nielsen TV and Cable TV household estimates for each county in which the station registers viewing of more than 5% as per the Nielsen Survey Methods

KAKE-DT

Ch. 21

Network Service: ABC.

Grantee: Gray Television Licensee Inc., Box 10, Wichita, KS 67201.

Studio: 1500 N. West St., Wichita, Ks 67207.

Mailing Address: 1500 N. West St., Wichita, KS 67207.

Phone: 316-943-4221. Fax: 316-943-5943.

Web Site: http://www.kake.com

Technical Facilities: Channel No. 21 (512-518 MHz). Authorized power: 1000-kw

max. visual. Antenna: 984-ft above av. terrain, 997-ft. above ground.

Latitude Longitude 37° 97° 46' 31' 53

Note: Latitude and longitude coordinates shown are based on the North American Datum of 1927 (NAD 27) as currently required by the Mass Media Bureau of the FCC.

Ownership: Gray Television Inc. (Group Owner).

Began Operation: August 7, 2002. High Definition. Operating under Special Temporary Authority at 87.03-kw max. visual.

Represented (sales): Continental Television Sales.

Represented (legal): Wiley, Rein & Fielding.

Personnel:

Terry Cole, President & General Manager.

Bryan Frye, Marketing & Promotion Director.

Vicki Heckman, Traffic Manager.

Patrick Moyers, Operations Manager & Production Manager.

Dan Wall, General Sales Manager.

George Brown, Local Sales Manager.

Glen Horn, News Director.

Dale Morrell, Chief Engineer.

Joseph Miller, Business Manager.

City of License: Wichita. Station DMA: Wichita-Hutchinson, KS. Rank: 66.

KAKE-TV Ch. 10

(Operates satellites KLBY, Colby; KUPK-TV, Garden City)

Network Service: ABC

Licensee: Gray Television Licensee Inc., Box 10, Wichita, KS 67201.

Studio: 1500 N. West St., Wichita, KS 67203.

Mailing Address: 1500 N. West St., Wichita, KS 67203.

Phone: 316-943-4221. Fax: 316-943-5493.

Web Site: http://www.kake.com

Technical Facilities: Channel No. 10 (192-198 MHz). Authorized power: 316-kw visual, 44.7-kw aural. Antenna: 1025-ft above av. terrain, 1040-ft. above ground,

2411-ft. above sea level.

Latitude 37° 46' 53" Longitude 97° 31' 08"

Transmitter: W. 53rd St.

Digital Facilities: Channel No. 21 (512-518 MHz). Power: 1000-kw max. visual. Antenna: 984-ft above av. terrain, 997-ft, above ground.

Latitude 37° 46' 53' Longitude 97° 31' 07.8'

FCC Digital File Number: BPCDT-19991025AEG. Granted: October 25, 2000.

Note: Latitude and longitude coordinates shown are based on the North American Datum of 1927 (NAD 27) as currently required by the Mass Media Bureau of the FCC.

Multichannel TV Sound: Stereo only.

Satellite Earth Stations: Transmitter RCA; AFC, 3.7-meter Ku-band; Andrew, 4.5-meter C-band; Andrew, 5.6-meter Ku-band; Scientific-Atlanta, 7-meter C-band; Andrew, 7.3-meter C-band; Scientific-Atlanta, M/A-Com, Avantek receivers.

SNG Mobile Dish: Dalsat/Andrew, 3.7-meter Ku-band.

News Services: Conus, AP.

Ownership: Gray Television Inc. (Group Owner).

Began Operation: October 19, 1954. Sale to Chronicle Publishing Co. by KAKE-TV & Radio approved by FCC January 21, 1980 (Television Digest, Vol. 19:14). Station, along with Chronicle's KLBY, KUPK-TV & WOWT, were acquired by LIN Television; and then swapped for Benedek Broadcasting's WWLP. FCC approved deal March 23, 2000. Sale to present owner by Benedek Broadcasting Co. LLC approved by FCC August 29, 2002 (Vol. 42:14).

Represented (sales): Continental Television Sales.

Represented (legal): Wiley, Rein & Fielding.

Personnel:

Terry Cole, President & General Manager.

Bryan Frye, Marketing & Promotion Director.

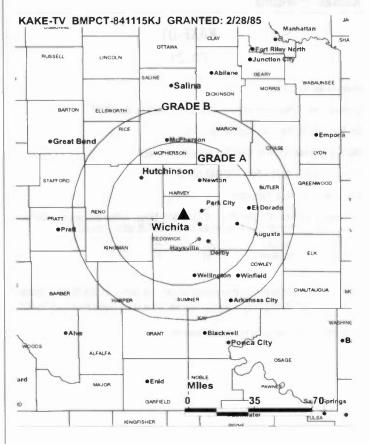
Vicki Heckman, Traffic Manager.

Patrick Myers, Operations Director & Production Manager.

Dan Wall, General Sales Manager.

George Brown, Local Sales Manager.

Glen Horn, News Director.



© 2005 Warren Communications News

Dale Morrell, Chief Engineer

Joseph Miller, Business Manager.

Highest 30 Sec. Rate: \$6000.

City of License: Wichita. Station DMA: Wichita-Hutchinson, KS. Rank: 66.

Circulation © 2004 Nielsen. Coverage based on Nielsen study.

GrandTotal	Cable	Non-cable	Total	
	TV Households	TV Households	TV Households	
Estimated Station Totals * Average Weekly Circulation (2004) Average Daily Circulation (2004)	259,980 169,847	116,990 70,487	376,970 240,334 117,643	
Station DMA Total	Cable	Non-cable	Total	
	TV Households	TV Households	TV Households	
Estimated Station Totals * Average Weekly Circulation (2004) Average Daily Circulation (2004)	246,740 166,683	114,240 70,341	360,980 237,024 116,970	
Other DMA Total	Cable	Non-cable	Total	
	TV Households	TV Households	TV Households	
Estimated Station Totals * Average Weekly Circulation (2004) Average Daily Circulation (2004)	13,240 3,164	2,750 146	15,990 3,310 673	

^{*}Estimated station totals are sums of the Nielsen TV and Cable TV household estimates for each county In which the station registers viewing of more than 5% as per the Nielsen Survey Methods.

KSAS-DT

Ch. 26

Network Service: FOX.

Licensee: Clear Channel Broadcasting Licenses Inc., 200 Concord Plaza, Suite 600,

San Antonio, TX 78216.

Studio: 316 N. West St., Wichita, KS 67203.

Mailing Address: 316 N. West St., Wichita, KS 67203.

Phone: 210-822-2828; 316-942-2424. Fax: 316-942-8927.

E-mail: foxfeedback@foxkansas.com

Web Site: http://www.foxkansas.com

Technical Facilities: Channel No. 26 (542-548 MHz). Authorized power: 300-kw max. visual. Antenna: 1106-ft above av. terrain, 1122-ft. above ground.

Latitude Longitude 37°

46'

Note: Latitude and longitude coordinates shown are based on the North American Datum of 1927 (NAD 27) as currently required by the Mass Media Bureau of the FCC.

Ownership: Clear Channel Communications Inc. (Group Owner).

Began Operation: November 1, 2002. Standard and High Definition.

Represented (sales): Millennium Sales & Marketing.

Personnel:

Kent Cornish, General Manager.

Michael Trueman, Promotion Director.

Ken Whitney, Production Manager.

Shelly Owens, Traffic Manager.

Tom Gateway, Public Service Director.

David Hill, General Sales Manager.

Todd Murphy, National Sales Manager.

David Caruso, Chief Engineer.

Teresa Parten, Business Manager.

Linda Madzey, Program Director.

City of License: Wichita. Station DMA: Wichita-Hutchinson, KS. Rank: 66.

KSAS-TV

Ch. 24

(Operates satellites KBDK, Hoisington; KAAS-TV, Salina)

Network Service: FOX

Licensee: Clear Channel Radio Licenses Inc., 200 Concord Plaza, Suite 600, San Antonio, TX 78265-9512.

Studio: 316 N. West St., Wichita, KS 67203.

Mailing Address: 316 N. West St., Wichita, KS 67203

Phone: 316-942-2424. Fax: 316-942-8927.

E-mail: foxfeedback@foxkansas.com Web Site: http://www.foxkansas.com

Technical Facilities: Channel No. 24 (530-536 MHz). Authorized power: 3303.7-kw max. & 2009-kw horizontal visual, 330.37-kw & 200.9-kw horizontal aural. Antenna: 1120-ft above av. terrain, 1161-ft. above ground, 2531-ft. above sea level.

Longitude

46' 30' 37

Holds CP for change to 3443-kw max. vlsual, 1076-ft above av. terrain, 1074-ft. above ground, 2467-ft. above sea level; lat. 37° 56' 28", long. 97° 30' 42", transmitter to 4-ml. S & 0.4-mi. E of Halstead. BPCT-960312KG.

Transmitter: S of Hwy. 296, 1.4-mi. E of Colwich.

Digital Facilities: Channel No. 26 (542-548 MHz). Power: 300-kw max. visual. Antenna: 1106-ft above av. terrain, 1122-ft. above ground.

> Latitude Longitude

30

FCC Digital File Number: BPCDT-19991018ABE, Granted: February 05, 2001.

Note: Latitude and longitude coordinates shown are based on the North American Datum of 1927 (NAD 27) as currently required by the Mass Media Bureau of the FCC.

Satellite Earth Stations: Transmitter RCA; United Satellite Systems, 3.8-meter C-band; RCA Americom, 3.8-meter C-band; United Satellite Systems, 5-meter C-band; Scientific-Atlanta, M/A-Com receivers.

LMA: Local marketing agreement with KSCC (U), Hutchinson.

Ownership: Clear Channel Communications Inc. (Group Owner)

Began Operation: August 24, 1985.

Represented (sales): Millennium Sales & Marketing

Represented (legal): Wiley, Rein & Fielding.

Personnel:

Kent Cornish, General Manager.

Michael Trueman, Promotion Director.

Ken Whitney, Production Manager

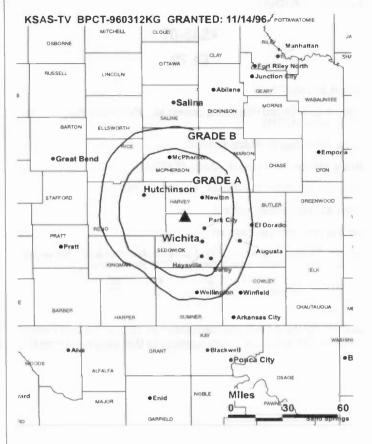
Shelley Owens, Traffic Manager.

Tom Gateway, Public Service Director.

David Hill, General Sales Manager

Todd Murphy, National Sales Manager.

David Caruso, Chief Engineer.



© 2005 Warren Communications News

Teresa Parten, Business Manager

Linda Madzev, Program Director.

Highest 30 Sec. Rate: \$2500.

City of License: Wichita. Station DMA: Wichita-Hutchinson, KS. Rank: 66.

Circulation © 2004 Nielsen. Coverage based on Nielsen study.

GrandTotal	Cable	Non-cable	Total
	TV Households	TV Households	TV Households
Estimated Station Totals * Average Weekly Circulation (2004) Average Daily Circulation (2004)	233,290 107,326	110,600 49,843	343,890 157,169 58,405
Station DMA Total	Cable	Non-cable	Total
	TV Households	TV Households	TV Households
Estimated Station Totals * Average Weekly Circulation (2004) Average Dally Circulation (2004)	230,740 107,033	110,600 49,843	341,340 156,876 58,367
Other DMA Total	Cable	Non-cable	Total
	TV Households	TV Households	TV Households
Estimated Station Totals * Average Weekly Circulation (2004) Average Daily Circulation (2004)	2,550 293	0	2,550 293 38

^{*}Estimated station totals are sums of the Nielsen TV and Cable TV household estimates for each county in which the station registers viewing of more than 5% as per the Nielsen Survey Methods

KSNW

(formerly KARD-TV)

Ch. 3

(Operates satellites KSNC, Great Bend; KSNG, Garden City; KSNK, McCook, NE-Oberlin)

Network Service: NBC.

Licensee: Emmis Television License Corp. of Wichita, 3500 W. Olive Ave., Suite 1450, Burbank, CA 91505-4604.

Studio: 833 N. Main St., Wichita, KS 67203.

Mailing Address: 833 N. Main St., Wichita, KS 67203.

Phone: 316-265-3333. Fax: 316-292-1197

E-mail: soswald@ksn.com
Web Site: http://www.ksn.com

Technical Facilities: Channel No. 3 (60-66 MHz). Authorized power: 100-kw visual, aural. Antenna: 984-ft above av. terrain, 1004-ft. above ground, 2369-ft. above sea

level.

Latitude 37° 46' 25" Longitude 97° 30' 54"

Holds CP for change to 996-ft above av. terrain, 1015-ft. above ground, 2383-ft. above sea level; BPCT-20030930BCM.

Digital Facilities: Channel No. 45 (656-662 MHz). Power: 1000-kw max. visual. Antenna: 906-ft above av. terrain, 925-ft. above ground, 2425-ft. above sea level.

Latitude Longitude 37°

46'

25"

FCC Digital File Number: BPCDT-990709LH. Granted: October 14, 2004.

Note: Latitude and longitude coordinates shown are based on the North American Datum of 1927 (NAD 27) as currently required by the Mass Media Bureau of the FCC.

Multichannel TV Sound: Stereo only.

Satellite Earth Stations: Transmitter RCA; Harris, 3-meter; Superior, 3.6-meter Ku-band; RCA Americom, 3.6-meter; Scientific-Atlanta, 4.6-meter; Harris, 6-meter; Standard Communications, Scientific-Atlanta, Microdyne, Harris receivers.

SNG Mobile Dish: DX Communications,

News Services: NBC News Channel, KSN, Conus, AP.

Ownership: Emmls Communications Corp. (Group Owner)

Began Operation: September 1, 1955. Sale to The Standard Corp. approved by FCC December 30, 1980 (Television Digest, Vol. 19:35, 48). Sale to SJL of Kansas Corp. by Standard Corp. approved by FCC August 8, 1988 (Vol. 28:15, 20). Sale to Lee Enterprises Inc. by SJL of Kansas Corp. approved by FCC June 27, 1995 (Vol. 35:11). Transfer to present owner by Lee Enterprises Inc. approved by FCC September 27, 2000 (Vol. 40:20).

Represented (sales): TeleRep Inc.

Represented (legal): Wiley, Rein & Fielding.

Personnel:

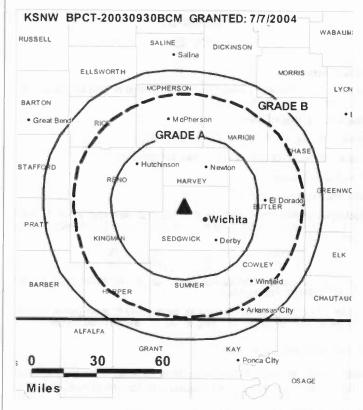
Shawn Oswald, Vice President & General Manager.

David Bell, Promotion Director.

David Thornton, Production Director.

Dan Hogan, Local Sales Manager.

Becky Swan, National Sales Manager.



© 2005 Warren Communications News

Todd Spessard, News Director

Dave Rickels, Chief Engineer.

Georgianna Mattke, Business Manager.

Betty Erickson, Program Coordinator.

Rates: On request.

City of License: Wichita. Station DMA: Wichita-Hutchinson, KS. Rank: 66.

Circulation © 2004 Nielsen. Coverage based on Nielsen study

GrandTotal	Cable TV Households	Non-cable TV Households	Total TV Households
Estimated Station Totals * Average Weekly Circulation (2004) Average Dally Circulation (2004)	246,010 165,962	109,920 59,420	355,930 225,382 118,887
Station OMA Total	Cable	Non-cable	Total

Station OMA Total	Cable	Non-cable	Total
	TV Households	TV Households	TV Households
Estimated Station Totals * Average Weekly Circulation (2004) Average Dally Circulation (2004)	221,340 161,562	108,130 59,304	329,470 220,866 117,411

Other OMA Total	Cable TV Households	Non-cable TV Households	Total TV Households
Estimated Station Totals * Average Weekly Circulation (2004) Average Daily Circulation (2004)	24,670 4,400	1,790 116	26,460 4,516 1,476

^{*}Estimated station totals are sums of the Nielsen TV and Cable TV household estimates for each county in which the station registers viewing of more than 5% as per the Nielsen Survey Methods.

KSNW-DT Ch. 45

Network Service: NBC

Grantee: Ernmis Television License Corp. of Wichita, 3500 W. Olive Ave., Suite 1450, Burbank, CA 91505-4604.

Studio: 833 N. Main St., Wichita, KS 67201.

Mailing Address: 833 N. Main St., Wichita, KS 67201.

Phone: 316-265-3333; 316-292-1111. Fax: 316-292-1197.

E-mail: soswald@ksn.com
Web Site: http://www.ksn.com

Technical Facilities: Channel No. 45 (656-662 MHz). Authorized power: 1000-kw max. visual. Antenna: 906-ft above av. terrain, 925-ft. above ground, 2425-ft. above

sea level.

Latitude Longitude 37°

46'

97° 30' 54"

Holds CP for change to 891-kw max. visual; lat. 37° 46' 26.00", long. 97° 30' 51.80", BMPCDT-20040924AAZ.

Holds CP for change to 1024-ft above av. terrain, 1043-ft. above ground, 2410-ft. above sea level; lat. 37° 46' 26", long. 97° 30' 54", BMPCDT-20030930BCK.

Transmitter: 1.4-mi. ESE of Colwich.

Note: Latitude and longitude coordinates shown are based on the North American Datum of 1927 (NAD 27) as currently required by the Mass Media Bureau of the FCC.

Ownership: Emmis Communications Corp. (Group Owner).

 $\textbf{Began Operation:} \ \textbf{Station operating under Special Temporary Authority; no on-air date}$

Represented (sales): TeleRep Inc.

Represented (engineering): Cavell, Mertz & Davis Inc.

Personnel:

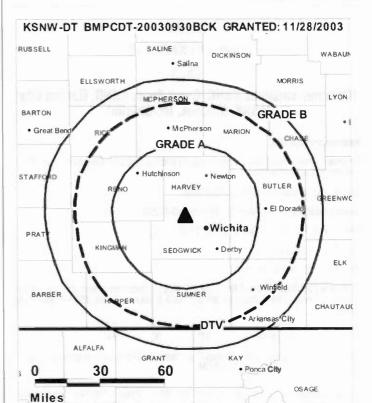
Shawn Oswald, Vice President & General Manager.

David Bell, Promotion Director.

David Thornton, Production Director.

Dan Hogan, Local Sales Manager.

Becky Swan, National Sales Manager.



© 2005 Warren Communications News

Todd Spessard, News Director.

Dave Rickels, Chief Engineer.

Georgianna Mattke, Business Manager.

Betty Erickson, Program Director.

City of License: Wichita. Station DMA: Wichita-Hutchinson, KS. Rank: 66.

KWCV Ch. 33

Network Service: WBN.

Licensee: WLBB Broadcasting LLC, 1124 Merrill St., Winnetka, IL 60093

Studio: 200 W. Douglas Ave., Suite 700, Wichita, KS 67202.

Mailing Address: 200 W. Douglas Ave., Suite 700, Wichita, KS 67202.

Phone: 316-303-0700; 888-250-4988. Fax: 316-303-0160.

E-mail: elassberg@wbkansas.com

Web Site: http://www.wbkansas.com

Technical Facilities: Channel No. 33 (584-590 MHz). Authorized power: 2300-kw max. visual. Antenna: 1076-ft above av. terrain, 1076-ft. above ground, 2461-ft. above sea level.

> Latitude 97° Longitude

Digital Facilities: Channel No. 31 (572-578 MHz). Power: 1000-kw max. visual Antenna: 1132-ft above av. terrain, 1132-ft. abové ground.

Latitude Longitude

311

29"

01"

FCC Digital File Number: BPCDT-19991101AHK. Granted: February 08, 2001.

Note: Latitude and longitude coordinates shown are based on the North American Datum of 1927 (NAD 27) as currently required by the Mass Media Bureau of the FCC.

Ownership: Banks Broadcasting Inc. (Group Owner)

Began Operation: August 5, 1999.

Represented (sales): Petry Television Inc.

Personnel:

Eric Lassberg, General Manager.

Lisa Bryce, Traffic Manager.

Martin Heffner, Chief Engineer.

Sean Genoski, Program & Promotion Director.

City of License: Wichita. Station DMA: Wichita-Hutchinson, KS. Rank: 66.

nications Daily

The Authoritative News Service of **Electronic Communications** For Information, call 800-771-9202

WABAUN ≀USSELL SALINE DICKINSON Salina ELLSWORTH MORRIS LYON **BARTON** MCPHERSON Great Bend RICE MARION HARVEY TAFFORD Hutchinson RENO GRADE B GREENWE GRADE A • El Dorado BUTLER SED KINGMAN

SUMNER

KWCV BMPCT-20000919ABL GRANTED: 11/9/2000

© 2005 Warren Communications News

Circulation © 2004 Nielsen. Coverage based on Nielsen study

HARPER

GRANT

50

BARBER

Miles

ALFALFA

25

GrandTotal	Cable	Non-cable	Total
	TV Households	TV Households	TV Households
Estimated Station Totals * Average Weekly Circulation (2004) Average Daily Circulation (2004)	270,420 84,205	97,090 35,359	367,510 119,564 36,462

Station DMA Total	Cable	Non-cable	Total
	TV Households	TV Households	TV Households
Estimated Station Totals * Average Weekly Circulation (2004) Average Dally Circulation (2004)	268,080 83,976	97,090 35,359	365,170 119,335 36,425

Other DMA Total	Cable	Non-cable	Total
	TV Households	TV Households	TV Households
Estimated Station Totals * Average Weekly Circulation (2004) Average Daily Circulation (2004)	2,340 229	0	2,340 229 37

^{*}Estimated station totals are sums of the Nielsen TV and Cable TV household estimates for each county in which the station registers viewing of more than 5% as per the Nielsen Survey Methods.

ELK

CHAUTAU

OSAGE

COWLEY

Winfield

• Ponca

KWCV-DT Ch. 31

Network Service: WBN.

Grantee: WLBB Broadcasting LLC, 1124 Merrill St., Winnetka, IL 60093.

Studio: 200 W. Douglas Ave., Suite 700, Wichita, KS 67202.

Mailing Address: 250 W. Douglas Ave., Suite 700, Wichita, KS 67202.

Phone: 316-303-0700; 888-250-4988. Fax: 316-303-0160.

E-mail: elassberg@wbkansas.com Web Site: http://www.wbkansas.com

Technical Facilities: Channel No. 31 (572-578 MHz). Authorized power: 1000-kw

max. visual. Antenna: 1132-ft above av. terrain, 1132-ft. above ground.

Latitude Longitude 37° 97°

48'

01" 29" Note: Latitude and longitude coordinates shown are based on the North American Datum of 1927 (NAD 27) as currently required by the Mass Media Bureau of the FCC.

Ownership: Banks Broadcasting Inc. (Group Owner).

Began Operation: April 29, 2002. Standard Definition.

Represented (sales): Petry Television Inc.

Personnel:

Eric Lassberg, General Manager.

Lisa Bryce, Traffic Manager.

Martin Heffner, Chief Engineer.

Sean Genoski, Program & Promotion Director.

City of License: Wichita. Station DMA: Wichita-Hutchinson, KS. Rank: 66.

Kansas — Wichita-Hutchinson

KWCH-DT

Ch. 19

Network Service: CBS.

Grantee: Media General Broadcasting Inc., 333 E. Franklin St., Richmond, VA 23219.

Studio: 2815 E. 37th St. N, Wichita, KS 67219.

Mailing Address: Box 12, Wichita, KS 67201.

Phone: 316-838-1212; 888-512-6397. Fax: 316-831-6190.

E-mail: news@kwch.com

Web Site: http://www.kwch.com

Technical Facilities: Channel No. 19 (500-506 MHz). Authorized power: 1000-kw

max. visual. Antenna: 1424-ft above av. terrain, 1407-ft. above ground.

Latitude Longitude 38°

03'

38" 49"

Note: Latitude and longitude coordinates shown are based on the North American Datum of 1927 (NAD 27) as currently required by the Mass Media Bureau of the FCC.

Ownership: Media General Inc. (Group Owner).

Began Operation: April 19, 2002. High Definition. Operating under Special Temporary Authority at 119-kw max, visual.

Represented (legal): Dow, Lohnes & Albertson PLLC.

Personnel:

Joan Barrett, General Manager.

Deirdre Treacy, Marketing Director.

Cary Wullshleger, Community Affairs Manager.

Tony Thompson, General Sales Manager.

Gary Sotir, National Sales Manager.

Don North, News Director.

Don Vest, Chief Engineer.

Teresa Wilcox, Business Manager.

Laverne Goering, Program & Production Director.

City of License: Hutchinson. Station DMA: Wichita-Hutchinson, KS. Rank: 66.

KWCH-TV

Ch. 12

(Operates satellites KBSH, Hays; KBSL, Goodland; KBSD, Ensign)

Network Service: CBS.

Licensee: Media General Broadcasting of South Carolina Holdings, Inc., 333 E. Franklin St., Richmond, VA 23219.

Studio: 2815 E. 37th St. N, Wichita, KS 67219

Mailing Address: Box 12, Wichita, KS 67201

Phone: 316-838-1212; 888-512-6397. Fax: 316-831-6190

Web Site: http://www.kwch.com

Technical Facilities: Channel No. 12 (204-210 MHz). Authorized power: 316-kw visual, 63.2-kw aural. Antenna: 1522-ft above av. terrain, 1504-ft. above ground, 3049-ft. above sea level

Latitude Longitude 38°

40.5

Transmitter: 9-mi. E of Hutchinson on 4th St.

Digital Facilities: Channel No. 19 (500-506 MHz). Power: 1000-kw max. visual Antenna: 1424-ft above av. terrain, 1407-ft. above ground.

Longitude

49

FCC Digital File Number: BPCDT-19991015ABN. Granted: October 11, 2000

Note: Latitude and longitude coordinates shown are based on the North American Datum of 1927 (NAD 27) as currently required by the Mass Media Bureau of the FCC.

Multichannel TV Sound: Stereo only

Satellite Earth Stations: Transmitter RCA; Scientific-Atlanta, 3-meter Ku-band; AFC, 3-meter Ku-band; Vertex, 4.6-meter KC-band; Scientific-Atlanta, 4.6-meter C-band; Scientific-Atlanta, 7-meter C-band; Microdyne, M/A-Com receivers.

News Services: UPI, AP

Ownership: Media General Inc. (Group Owner).

Began Operation: June 22, 1953. Sale of 80% to Minneapolls Star and Tribune (Cowles) with former owners retaining 20% approved by FCC October 1955 (Television Digest, Vol. 11:28, 43). Sale to Kansas Broadcasting System by Minneapolis Star and Tribune approved by FCC November 24, 1982. Sale to Smith Broadcasting Group Inc. by Kansas Broadcasting Systems approved by FCC October 12, 1988. Later sale approved by FCC February 3, 1989. Sale to Spartan Communications Inc. approved by FCC October 7, 1994 (Vol. 34:27). Sale to present owner by Spartan Communications Inc. approved by FCC March 22, 2000.

Represented (sales): Harrington, Righter & Parsons Inc.

Represented (legal): Dow, Lohnes & Albertson PLLC.

Personnel:

Joan Barrett, General Manager.

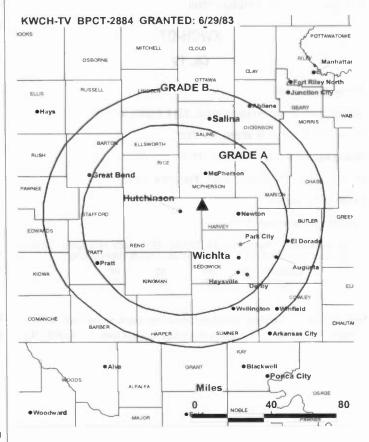
Deirdre Treacy, Marketing Director.

Carey Wullschleger, Community Affairs Manager.

Tony Thompson, General Sales Manager.

Gary Sotir, National Sales Manager.

Don North, News Director.



© 2005 Warren Communications News

Don Vest, Chief Engineer.

Teresa Wilcox, Business Manager

Laverne Goering, Program & Production Director.

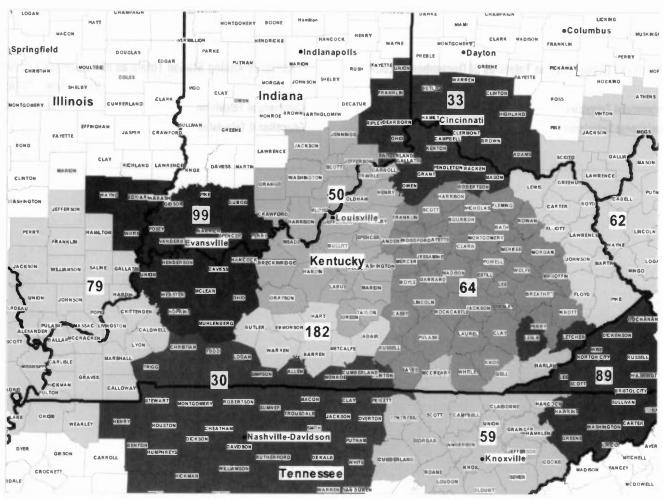
Highest 30 Sec. Rate: \$2500.

City of License: Hutchinson. Station DMA: Wichita-Hutchinson, KS. Rank: 66.

Circulation © 2004 Nielsen. Coverage based on Nielsen study

GrandTotal	Cable TV Households	Non-cable TV Households	Total TV Households	
Estimated Station Totals * Average Weekly Circulation (2004) Average Daily Circulation (2004)	243,250 183,714	116,540 75,020	359,790 258,734 148,618	
Station OMA Total	Cable TV Households	Non-cable TV Households	Total TV Households	
Estimated Station Totals * Average Weekly Circulation (2004) Average Daily Circulation (2004)	238,740 183,377	113,790 74,874	352,530 258,251 148,485	
Other OMA Total	Cable TV Households	Non-cable TV Households	Total TV Households	
Estimated Station Totals * Average Weekly Circulation (2004) Average Daily Circulation (2004)	4,510 337	2,750 146	7,260 483 133	

^{*}Estimated station totals are sums of the Nielsen TV and Cable TV household estimates for each county in which the station registers viewing of more than 5% as per the Nielsen Survey Methods.



© 2005 Warren Communications News

MARKET	NIELSEN DMA V HOUSEHOLDS	RANK	MARKET AREA COMMERCIAL STATIONS
Nashville, TN		30	WHTN-DT (38); WHTN (39); WJFB (66); WKRN-DT (27); WKRN-TV (2); WNAB-DT (23); WNAB (58); WNPX-DT (36); WNPX (28); WPGD-TV (50); WSMV-DT (10); WSMV-TV (4); WTVF-DT (56); WTVF (5); WUXP-DT (21); WUXP-TV (30); WZTV-DT (15); WZTV (17)
Cincinnati, OH		33	WCPO-DT (10); WCPO-TV (9); WKRC-DT (31); WKRC-TV (12); WLWT-DT (35); WLWT (5); WSTR-DT (33); WSTR-TV (64); WXIX-DT (29); WXIX-TV (19)
Loulsville, KY	637,680	50	WAVE-DT (47); WAVE (3); WBKI-TV (34); WBNA-DT (8); WBNA (21); WDRB-DT (49); WDRB (41); WFTE-DT (51); WFTE (58); WHAS-DT (55); WHAS-TV (11); WLKY-DT (26); WLKY-TV (32)
Knoxville, TN	51 3,630	59	WAGV (44); WATE-DT (26); WATE-TV (6); WBIR-DT (31); WBIR-TV (10); WBXX-DT (50); WBXX-TV (20); WPXK-DT (23); WPXK (54); WTNZ-DT (34); WTNZ (43); WVLR (48); WVLT-DT (30); WVLT-TV (8)
Charleston-Huntington, WV	508,750	62	WCHS-DT (54); WCHS-TV (8); WHCP-DT (17); WHCP (30); WLPX-DT (39); WLPX (29); WOWK-DT (47); WOWK-TV (13); WSAZ-DT (23); WSAZ-TV (3); WTSF-DT (44); WTSF (61); WVAH-DT (19); WVAH-TV (11)
Lexington, KY	481,120	64	WDKY-DT (4); WDKY-TV (56); WKYT-DT (59); WKYT-TV (27); WLEX-TV (18); WLJC-TV (65); WTVQ-DT (40); WTVQ-TV (36); WUPX-DT (21); WUPX-TV (67); WYMT-DT (12); WYMT-TV (57)
Paducah, KY-Cape Girardeau-Harrisburg, MO-			
Mount Vemon, IL	384,860	79	KBSI-DT (22); KBSI (23); KFVS-DT (57); KFVS-TV (12); KPOB-TV (15); WDKA-DT (50); WDKA (49); WPSD-DT (32); WPSD-TV (6); WSIL-DT (34); WSIL-TV (3); WTCT-DT (17); WTCT (27)
Trl-Cities (Bristol, VA-Kingsport-Johnson City, TN)	329,910	89	WCYB-DT (28); WCYB-TV (5); WEMT-DT (38); WEMT (39); WJHL-DT (58); WJHL-TV (11); WKPT-DT (27); WKPT-TV (19); WLFG (68)
Evansville, IN	289,840	99	WAZE-DT (20); WAZE-TV (19); WEHT-DT (59); WEHT (25); WEVV (44); WFIE-DT (46); WFIE-TV (14); WTVW-DT (28); WTVW (7)
Bowling Green, KY	81,470	182	WBKO-DT (33); WBKO (13); WNKY-DT (16); WNKY (40)

Kentucky <i>Digital</i> Station Tota	als as of Dece	mber	1, 2004	Kentucky Analog Station Totals a	s of Dece	ember	1, 2004
	VHF	UHF	TOTAL		VHF	UHF	TOTAL
Commercial Television	3	13	16	Commercial Television	4	16	20
Educational Television	0	17	17	Educational Television	0	17	17
	3	30	33		4	33	37

WTSF

Ch. 61

Network Service: IND.

Grantee: Tri-State Family Broadcasting Inc., Box 2320, Ashland, KY 41101.

Studio: 3100 Bath Ave., Ashland, KY 41101.

Mailing Address: Box 2320, Ashland, KY 41101.

Phone: 606-329-2700. Fax: 606-324-9256.

E-mail: gtackett@wtsftv.com

Web Site: http://www.users.wwd.net

Technical Facilities: Channel No. 61 (752-758 MHz). Authorized power: 1963-kw max. & 1610-kw horizontal visual, 196.3-kw & 161-kw horizontal aural. Antenna: 631-ft above av. terrain, 499-ft. above ground, 1352-ft. above sea level.

Latitude 38° 25' 11" Longitude 82° 24' 06"

Transmitter: Rotary Park, Huntington, WV.

Digital Facilities: Channel No. 44 (650-656 MHz). Power: 50-kw max. visual. Antenna: 571-ft above av. terrain, 421-ft. above ground.

Latitude 38° 25' 11

Longitude 82° 24' 06"

FCC Digital File Number: BPCDT-20000501AEQ. Granted: October 18, 2001.

Note: Latitude and longitude coordinates shown are based on the North American Datum of 1927 (NAD 27) as currently required by the Mass Media Bureau of the FCC.

Satellite Earth Station: Transmitter Townsend; Paraclipse, 3.6-meter; Automation Techniques receivers.

Ownership: Tri-State Family Broadcasting Inc. (Group Owner).

Began Operation: April 30, 1983. Transfer to Word of God Fellowship inc. from Messinger Family Trust, et al. approved by FCC April 17, 2003.

Personnel:

Gertrude Tackett, General Manager & Program Director.

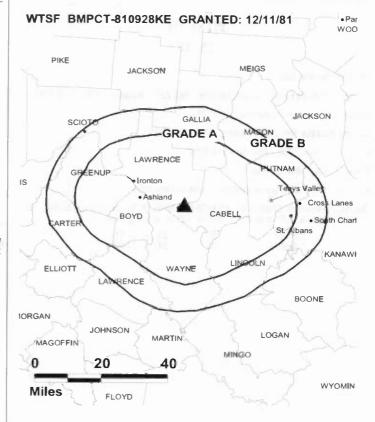
Randy Fleming, Production Manager.

Virgil Adkins, Engineering Director.

Ellen Keaton, Special Promotions.

Highest 30 Sec. Rate: \$25.

City of License: Ashland. Station DMA: Charleston-Huntington, WV. Rank: 62.



© 2005 Warren Communications News

Circulation © 2004 Nielsen, Coverage based on Nielsen study

GrandTotal	Cable	Non-cable	Total
	TV Households	TV Households	TV Households
Estimated Station Totals * Average Weekly Circulation (2004) Average Daily Circulation (2004)	103,150 8,215	0	103,150 8,215 1,859
Station DMA Total	Cable	Non-cable	Total
	TV Households	TV Households	TV Households
Estimated Station Totals * Average Weekly Circulation (2004) Average Daily Circulation (2004)	101,450 8,013	0	101,450 8,013 1,849
Other OMA Total	Cable	Non-cable	Total
	TV Households	TV Households	TV Households
Estimated Station Totals * Average Weekly Circulation (2004) Average Daily Circulation (2004)	1,700 202	0	1,700 202 10

^{*}Estimated station totals are sums of the Nielsen TV and Cable TV household estimates for each county in which the station registers viewing of more than 5% as per the Nielsen Survey Methods.

WTSF-DT Ch. 44

Network Service: IND.

Grantee: Tri-State Family Broadcasting Inc., Box 2320, Ashland, KY 41105-2320.

Studio: 3100 Bath Ave., Ashland, KY 41101.

Mailing Address: Box 2320, Ashland, KY 41101-2320.

Phone: 606-329-2700. Fax: 606-324-9256.

E-mail: gtackett@wtsftv.com

Web Site: http://www.users.wwd.net/user/wtsf/index.html

Technical Facilitles: Channel No. 44 (650-656 MHz). Authorized power: 50-kw max.

visual. Antenna: 571-ft above av. terrain, 421-ft. above ground.

Latitude Longitude 38°

25

11" 06" Note: Latitude and longitude coordinates shown are based on the North American Datum of 1927 (NAD 27) as currently required by the Mass Media Bureau of the FCC.

Ownership: Tri-State Family Broadcasting Inc. (Group Owner).

Began Operation: Station operating under Special Temporary Authority; no on-air date

Personnel:

Gertrude Tackett, General Manager & Program Director.

Virgil Adkins, Engineering Director.

Randy Fleming, Production Manager.

Ellen Keaton, Special Promotions.

City of License: Ashland. Station DMA: Charleston-Huntington, WV. Rank: 62.

WLJC-TV Ch. 65

Network Service: TBN.

Licensee: Hour of Harvest Inc., Station WLJC(FM), Beattyville, KY 41311.

Studio: 219 Radio Station Loop, Beattyville, KY 41311.

Mailing Address: Box Y, Beattyville, KY 41311

Phone: 606-464-3600. Fax: 606-464-5021

E-mall: jonathon@wljc.com
Web Site: http://www.wljc.com

Technical Facilities: Channel No. 65 (776-782 MHz). Authorized power: 73.45-kw max, visual, 7.34-kw aural. Antenna: 632-ft above av. terrain, 501-ft. above ground, 1578 ft above as level.

1578-ft. above sea level.

Latitude 37° 36' 23' Longitude 83° 41' 16'

Requests CP for change to 1259-kw max, visual, 679-ft above av. terraln, 522-ft. above ground, 1624-ft. above sea level; BPCT-20011119AAT.

Transmitter: 2.4-ml. N on Rte. 11, Beattyville.

Digital Facilities: Channel No. 7 (174-180 MHz). Power: 15-kw max. vlsual. Antenna: 630-ft above av. terrain, 473-ft. above ground, 1573-ft. above sea level.

Latitude 37° 36' 23 Longitude 83° 41' 16

Note: Latitude and longitude coordinates shown are based on the North American Datum of 1927 (NAD 27) as currently required by the Mass Media Bureau of the FCC.

Ownership: Hour of Harvest Inc. (Group Owner).

Began Operation: October 18, 1982.

Represented (legal): Reddy, Begley & McCormick.

Represented (engineering): E. Harold Munn Jr. & Associates Inc.

Personnel:

Margaret Drake, President.

Jonathan Drake, General Manager & Chief Engineer.

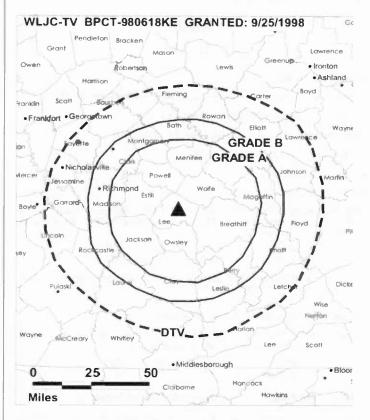
Belinda Addison, Accounting Manager.

Kim Mitchell, Program & Promotion Director.

Rachel Drake, Office Manager.

Highest 30 Sec. Rate: \$95.

City of License: Beattyville. Station DMA: Lexington, KY. Rank: 64.



© 2005 Warren Communications News

Circulation © 2004 Nielsen. Coverage based on Nielsen study

GrandTotal	Cable	Non-cable	Total
	TV Households	TV Households	TV Households
Estimated Station Totals * Average Weekly Circulation (2004) Average Daily Circulation (2004)	37,600 7,501	6,160 771	43,760 8,272 2,295

Station OMA Total	Cable	Non-cable	Total
	TV Households	TV Households	TV Households
Estimated Station Totals * Average Weekly Circulation (2004) Average Daily Circulation (2004)	28,740 6,269	6,160 771	34,900 7,040 1,852

Cable TV Households	Non-cable TV Households	Total TV Households
8,860 1,232	0	8,860 1,232 443
	TV Households 8,860	TV Households TV Households 8,860 0

^{*}Estimated station totals are sums of the Nielsen TV and Cable TV household estimates for each county in which the station registers viewing of more than 5% as per the Nielsen Survey Methods.

WBKO Ch. 13

Network Service: ABC

Licensee: Gray Television Licensee Inc., Box 13000, Bowling Green, KY 42102.

Studio: 2727 Russellville Rd., Bowling Green, KY 42102.

Mailing Address: Box 13000, Bowling Green, KY 42102-9800.

Phone: 270-781-1313. Fax: 270-781-1814.

E-mail: bodil@wbko.com

Web Site: http://www.wbko.com

Technical Facilities: Channel No. 13 (210-216 MHz). Authorized power: 316-kw visual, 31.6-kw aural. Antenna: 740-ft above av. terrain, 598-ft. above ground, 1343-ft. above sea level.

> Latitude Longitude

869

49'

Holds CP for change to 1037-ft above av. terrain, 562-ft, above ground, 1302-ft, above sea level; BPCT-20001129AAG.

Transmitter: Off State Hwy. 185, 5-mi. NE of Bowling Green.

Digital Facilities: Channel No. 33 (584-590 MHz), Power: 905-kw max. visual. Antenna: 741-ft above av. terrain, 561-ft. above ground.

> Latitude Longitude

FCC Digital File Number: BPCDT-19991028ADU. Granted: February 22, 2001.

Note: Latitude and longitude coordinates shown are based on the North American Datum of 1927 (NAD 27) as currently required by the Mass Media Bureau of the FCC.

Satellite Earth Statlons: Transmitter Toshiba; M/A-Com, 3.7-meter Ku-band; Andrew, 4.5-meter C-band; Andrew, 7.3-meter C-band; M/A-Com, Drake, Avantek receivers

SNG Mobile Dish: Andrew, 2.4-meter Ku-band.

News Services: CNN Newsource, AP, ABC NewsOne.

Ownership: Gray Television Inc. (Group Owner).

Began Operation: June 3, 1962. Sale to present owner by Benedek Broadcasting Co LLC approved by FCC August 29, 2002 (Television Digest, Vol. 42:14). Benedek Broadcasting Co. LLC by Bluegrass Media Inc. approved by FCC February 14, 1983. Sale to Bluegrass by Professional Telecasting Systems approved by FCC July 14, 1976. Sale to Professional Telecasting Systems by Argus Broadcasting Co. (George A. Brown Jr., et al.) approved by FCC June 11, 1970.

Represented (sales): Katz

Represented (legal): Wiley, Rein & Fielding.

Personnel:

Rick McCue, Vice President & General Manager

Brad Odil, General Sales & Station Manager

Dave Thomas, Local Sales Mgr.

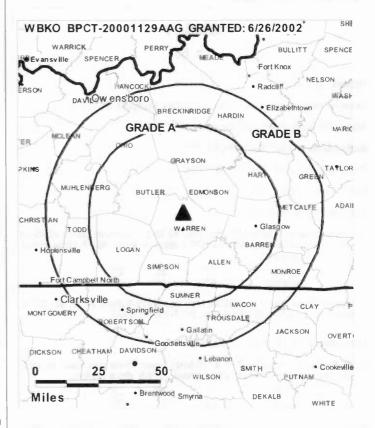
John Preston, News Director

David L. Chumley, Chief Engineer

Paula Phelps, Business Manager

Barbara Powell, Program Director.

Tammy Martin, Promotion & Creative Services Director.



© 2005 Warren Communications News

C. W. Mayes, Production Manager.

Deborah Claypool, Traffic Manager.

Gene Prather, Administrative & Community Services Director.

Highest 30 Sec. Rate: \$700.

Average Daily Circulation (2004)

City of License: Bowling Green. Station DMA: Bowling Green, KY. Rank: 182.

Circulation © 2004 Nielsen. Coverage based on Nielsen study

GrandTotal	Cable	Non-cable	Total
	TV Households	TV Households	TV Households
Estimated Station Totals * Average Weekly Circulation (2004) Average Dally Circulation (2004)	121,090 57,893	85,270 38,335	206,360 96,228 57,264
Station DMA Total	Cable	Non-cable	Total
	TV Households	TV Households	TV Households
Estimated Station Totals * Average Weekly Circulation (2004) Average Daily Circulation (2004)	44,090 35,955	36,110 23,363	80,200 59,318 39,196
Other DMA Total	Cable	Non-cable	Total
	TV Households	TV Households	TV Households
Estimated Station Totals * Average Weekly Circulation (2004)	77,000	49,160	126,160
	21,938	14,972	36,910

[&]quot;Estimated station totals are sums of the Nielsen TV and Cable TV household estimates for each county in which the station registers viewing of more than 5% as per the Nielsen Survey Methods

18,068

Kentucky — Bowling Green

WBKO-DT

Ch. 33

Network Service: ABC.

Grantee: Gray Television Licensee Inc., Box 13000, Bowling Green, KY 42102.

Studio: 2727 Russellville Rd., Bowling Green, KY 42102. Mailing Address: Box 13000, Bowling Green, KY 42102-9800. Phone: 270-781-1313; 502-781-1313. Fax: 270-781-1814.

E-mail: bodil@wbko.com

Web Site: http://www.wbko.com

Technical Facilities: Channel No. 33 (584-590 MHz). Authorized power: 905-kw max.

visual. Antenna: 741-ft above av. terrain, 561-ft. above ground.

Latitude Longitude

031 86° 26

07

Note: Latitude and longitude coordinates shown are based on the North American Datum of 1927 (NAD 27) as currently required by the Mass Media Bureau of the FCC.

Ownership: Gray Television Inc. (Group Owner).

Began Operation: Station operating under Special Temporary Authority; no on-air date

Represented (legal): Wiley, Rein & Fielding.

Represented (sales): Katz.

Personnel:

Rick McCue, Vice President & General Manager.

Brad Odil, General Sales & Station Manager.

Dave Thomas, Local Sales Manager.

John Preston, News Director.

David L Chumley, Chlef Engineer.

Paula Phelps, Business Manager.

Barbara Powell, Program Director.

Tammy Martin, Promotion & Creative Services Director.

C. W. Mayes, Production Manager.

Deborah Claypool, Traffic Manager.

Gene Prather, Administrative & Community Service Director.

City of License: Bowling Green, Station DMA: Bowling Green, KY, Rank: 182.

WNKY Ch. 40

Network Service: NBC

Licensee: MMK License LLC, 900 Laskin Rd., Virginia Beach, VA 23451

Studio: 810 Chestnut St., Bowling Green, KY 42101.

Mailing Address: 810 Chestnut St., Bowling Green, KY 42101

Phone: 270-781-2140. Fax: 270-842-7140.

E-mail: egroves@nbc40.tv Web Site: http://www.nbc40.tv

Technical Facilities: Channel No. 40 (626-632 MHz). Authorized power: 1640-kw max. visual. Antenna: 801-ft above av. terrain, 466-ft. above ground, 1427-ft. above

sea level.

Latitude 10" 10 Longitude 20

Transmitter: 1.8-mi. WNW of Hays, atop Pilots Knob

Digital Facilities: Channel No. 16 (482-488 MHz). Power: 600-kw max. visual.

Antenna: 735-ft above av. terrain, 413-ft. above ground.

Latitude 10 Longitude 869 10 20"

FCC Digital File Number: BPCDT-19991101ADV. Granted: November 08, 2002.

Note: Latitude and longitude coordinates shown are based on the North American Datum of 1927 (NAD 27) as currently required by the Mass Media Bureau of the FCC.

Ownership: Max Media LLC (Group Owner)

Began Operation: November 26, 1991. Sale to present owner by Crossover Licenses Ltd. approved by FCC January 14, 2003. Sale to Crossover Licenses Ltd. by Southern Communications Inc. approved by FCC March 9, 2000.

Represented (sales): Millennium Sales & Marketing

Represented (legal): Smithwick & Belendiuk PC

Personnel:

Ed Groves, General Manager.

Greg Fotos, General & Local Sales Manager

Frank Martin, Chief Engineer.

Ross Baize, Business Manager.

Donna Groves, Program Director.

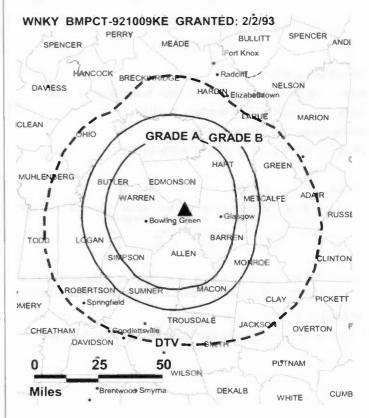
Gerald Keith, Promotion & Creative Services Director.

Heather Davidson, Production Manager.

Kathy Werner, Traffic Manager.

Highest 30 Sec. Rate: \$350.

City of License: Bowling Green. Station DMA: Bowling Green, KY. Rank: 182.



© 2005 Warren Communications News

Circulation © 2004 Nielsen, Coverage based on Nielsen study

GrandTotal	Cable	Non-cable	Total
	TV Households	TV Households	TV Households
Estimated Station Totals * Average Weekly Circulation (2004) Average Daily Circulation (2004)	53,270 20,013	48,490 9,144	101,760 29,157 10,499
Station OMA Total	Cable	Non-cable	Total
	TV Households	TV Households	TV Households
Estimated Station Totals * Average Weekly Circulation (2004) Average Daily Circulation (2004)	44,090 17,985	32,110 7,749	76,200 25,734 9,765
Other OMA Total	Cable	Non-cable	Total
	TV Households	TV Households	TV Households
Estimated Station Totals * Average Weekly Circulation (2004) Average Daily Circulation (2004)	9,180 2,028	16,380 1,395	25,560 3,423 734

^{*}Estimated station totals are sums of the Nielsen TV and Cable TV household estimates for each county in which the station registers viewing of more than 5% as per the Nielsen Survey Methods.

Kentucky — Bowling Green

WNKY-DT Ch. 16

Network Service: NBC.

Grantee: MMK License LLC, 900 Laskin Rd., Virginia Beach, VA 23451.

Studio: 810 Chestnut St., Bowling Green, KY 42101.

Mailing Address: 810 Chestnut St., Bowling Green, KY 42101.

Phone: 270-781-2140. Fax: 270-842-7140.

E-mail: egroves@nbc40.tv
Web Site: http://www.nbc40.tv

Technical Facilities: Channel No. 16 (482-488 MHz). Authorized power: 600-kw max.

visual. Antenna: 735-ft above av. terrain, 413-ft. above ground.

Latitude Longitude 37° 86° 021

10" 20"

Note: Latitude and longitude coordinates shown are based on the North American Datum of 1927 (NAD 27) as currently required by the Mass Media Bureau of the FCC.

Ownership: Max Media LLC (Group Owner).

Began Operation: Station operating under Special Temporary Authority; no on-air date

Represented (sales): Millennium Sales & Marketing.

Represented (legal): Smithwick & Belendiuk PC.

Personnel:

Ed Groves, General Manager.

Greg Fotos, General & Local Sales Manager.

Frank Martin, Chief Engineer.

Ross Baize, Business Manager.

Donna Groves, Program Director.

Gerald Keith, Promotion & Creative Services Director.

Heather Dividson, Production Manager.

Kathy Werner, Traffic Manager.

City of License: Bowling Green. Station DMA: Bowling Green, KY. Rank: 182.

WBKI-TV Ch. 34

(Affiliated with WBKI, Campbellsville)

Network Service: WBN.

Licensee: Louisville Communications LLC, 1601 Alliant Ave., Louisville, KY 40299.

Studio: 1601 Alliant Ave., Louisville, KY 40299.

Mailing Address: 1601 Alliant Ave., Louisville, KY 40299.

Phone: 502-809-3400. Fax: 502-266-6262.

E-mail: gludwig@wbki.tv

Web Site: http://www.wbki.tv

Technical Facilities: Channel No. 34 (590-596 MHz). Authorized power: 5000-kw max. visual, 108-kw aural. Antenna: 1467-ft above av. terrain, 1286-ft. above ground, 2215-ft. above sea level.

Latitude 37° 31' 51" Longitude 85° 26' 45"

Transmitter: Hwy. 55, 4.1-mi, N of Columbia.

Digital Facilities: Channel No. 19 (500-506 MHz). Power: 200-kw max. visual. Antenna: 1214-ft above av. terrain, 1049-ft. above ground.

Latitude 37° 31' 51 Longitude 85° 26' 45

FCC Digital File Number: BPCDT-19991101AKV. Granted: February 07, 2001.

Note: Latitude and longitude coordinates shown are based on the North American Datum of 1927 (NAD 27) as currently required by the Mass Media Bureau of the FCC.

Ownership: Cascade Broadcasting Group LLC (Group Owner)

Began Operation: April 7, 1983. Transfer of control to Jere Barton Davidson Sr. (49% to 100%) by Billy Spear (51% to 0%) approved by FCC June 23, 1999. Sale to present owner by Green River Broadcasting Co Inc. approved by FCC March 9, 2000.

Represented (sales): MMT.

Personnel:

Winnie Sell, General Manager & General Sales Manager.

Kim Grau, National Sales Manager

Gil Ludwig, Chief Engineer.

Le Ann Kamer, Business Mgr.

Myrna Jane Jaspan, Program Director.

Gene Steinburg, Promotion Dir.

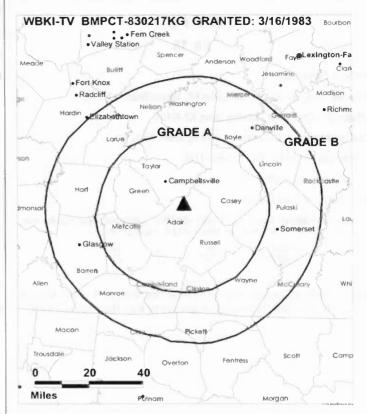
David Beuligmann, Promotion Manager.

Sandy Hinkle, Research Dir.

Jane Roby, Traffic Manager.

Lachlan McLean, Community Affairs Dir.

Lisa Wiening, Office Manager.



© 2005 Warren Communications News

Highest 30 Sec. Rate: \$500.

Average Weekly Circulation (2004)

Average Dally Circulation (2004)

City of License: Campbellsville. Station DMA: Louisville, KY. Rank: 50.

Circulation © 2004 Nielsen. Coverage based on Nielsen study.

GrandTotal	Cable	Non-cable	Total
	TV Households	TV Households	TV Households
Estimated Station Totals * Average Weekly Circulation (2004) Average Daily Circulation (2004)	572,820 143,396	279,390 50,496	852,210 193,892 59,573
Station DMA Total	Cable	Non-cable	Total
	TV Households	TV Households	TV Households
Estimated Station Totals * Average Weekly Circulation (2004) Average Daily Circulation (2004)	396,150 119,205	212,660 40,408	608,810 159,613 50,028
Other DMA Total	Cable	Non-cable	Total
	TV Households	TV Households	TV Households
Estimated Station Totals *	176,670	66,730	.243,400

^{*}Estimated station totals are sums of the Nielsen TV and Cable TV household estimates for each county in which the station registers viewing of more than 5% as per the Nielsen Survey Methods.

24.191

34,279

9.545

10,088

WDKY-DT Ch. 4

Network Service: FOX.

Grantee: WDKY Licensee LLC, 10706 Beaver Dam Rd., Cockeysville, MD 21030.

Studio: 836 Euclid Ave, Chevy Chase Plaza, Lexington, KY 40502.

Mailing Address: 836 Euclid Ave., Chevy Chase Plaza, Lexington, KY 40502.

Phone: 859-269-5656. Fax: 859-269-3774.

E-mail: jottolin@wdky.spgnet.com Web Site: http://www.wdky56.com

Technical Facilities: Channel No. 4 (66-72 MHz). Authorized power: 27-kw visual.

Antenna: 1138-ft above av. terrain, 1043-ft. above ground.

Latitude Longitude 37°

471

181 49"

Holds CP for change to 26.5-kw visual, 1074-ft above av. terrain, 1046-ft. above ground, 1938-ft. above sea level; lat. 37° 52' 51", long. 84° 19' 16", BMPCDT-20020716AAI.

Note: Latitude and longitude coordinates shown are based on the North American Datum of 1927 (NAD 27) as currently required by the Mass Media Bureau of the FCC.

Ownership: Sinclair Broadcast Group Inc. (Group Owner).

Began Operation: Station operating under Special Temporary Authority; no on-air date

Represented (sales): Millennium Sales & Marketing.

Personnel:

Jim Ottolin, General Manager.

Michael Brickey, General & Local Sales Manager.

Jim Ogle, News Director.

Dave Koaller, Chief Engineer.

Terri Wells, Business Manager.

Rick White, Program Director.

Heather McCracken, Promotion Director.

Jerry Spann, Production Director.

Holly Gardner, Research Director.

Barry Black, Traffic Manager.

City of License: Danville. Station DMA: Lexington, KY. Rank: 64.

WDKY-TV Ch. 56

Network Service: FOX.

Licensee: WDKY Licensee LLC, 10706 Beaver Dam Rd., Cockeysville, MD 21030.

Studio: 836 Euclid Ave., Lexington, KY 40502.

Mailing Address: 836 Euclid Ave., Lexington, KY 40502

Phone: 859-269-5656. Fax: 859-269-3774.

E-mail: jottolin@wdky.spgnet.com Web Site: http://www.wdky56.com

Technical Facilities: Channel No. 56 (722-728 MHz). Authorized power: 3390-kw max. visual, 339-kw aural. Antenna: 1151-ft above av. terrain, 1099-ft. above ground, 2044-ft, above sea level.

> Latitude Longitude

37° 84°

18"

Holds CP for change to 5000-kw visual, 1151-ft above av. terrain, 1126-ft above ground, 2018-ft. above sea level; lat. 37° 52' 51", long. 84° 19' 16", BPCT-20020621AAB.

Transmitter: 1204 High Bridge Rd., Lancaster.

Digital Facilities: Channel No. 4 (66-72 MHz). Power: 27-kw visual. Antenna: 1138-ft above av. terrain, 1043-ft. above ground.

Latitude Longitude

84°

401

18"

491

FCC Digital File Number: BPCDT-19991028ACG. Granted: September 29, 2004.

Note: Latitude and longitude coordinates shown are based on the North American Datum of 1927 (NAD 27) as currently required by the Mass Media Bureau of the FCC.

Multichannel TV Sound: Stereo only

Satellite Earth Station: Transmitter NEC; Andrew, 4.6-meter C-band; Scientific-Atlanta receivers

Ownership: Sinclair Broadcast Group Inc. (Group Owner).

Began Operation: February 10, 1986

Represented (sales): Millennium Sales & Marketing.

Represented (legal): Shaw Pittman

Represented (engineering): Denny & Associates PC.

Personnel:

Jim Ottolin, General Manager.

Michael Brickey, General & Local Sales Manager.

Kevin Neunamn, National Sales Manager.

Jim Ogle, News Director.

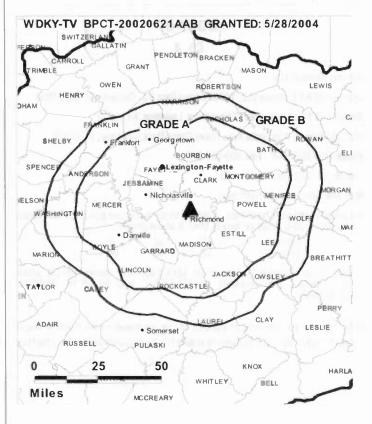
Dave Koaller, Chief Engineer.

Terri Wells, Business Manager

Rick White, Program Director.

Heather McCracken, Promotion Director.

Jerry Spann, Production Director.



© 2005 Warren Communications News

Holly Gardner, Research Director.

Barry Black, Traffic Manager

Highest 30 Sec. Rate: \$1000

City of License: Danville. Station DMA: Lexington, KY. Rank: 64

Circulation © 2004 Nielsen. Coverage based on Nielsen study

Cable TV Households	Non-cable TV Households	Total TV Households
301,120 141,407	170,710 62,075	471,830 203,482 79,401
Cable TV Households	Non-cable TV Households	Total TV Households
282,740 137,689	152,530 60,924	435,270 198,613 78,237
Cable TV Households	Non-cable TV Households	Total TV Households
18,380 3,718	18,180 1,151	36,560 4,869 1,164
	TV Households 301,120 141,407 Cable TV Households 282,740 137,689 Cable TV Households 18,380	TV Households TV Households 301,120

 $^{^{\}circ}$ Estimated station totals are sums of the Nielsen TV and Cable TV household estimates for each county in which the station registers viewing of more than 5% as per the Nielsen Survey Methods.

WAGV Ch. 44

Network Service: IND.

Licensee: Living Faith Ministries Inc., Box 151, Vansant, VA 24656.

Studio: 8594 Hidden Valley Rd., Abingdon, VA 24210.

Mailing Address: 8594 Hidden Valley Rd., Abingdon, VA 24210.

Phone: 276-676-3806. Fax: 276-676-3572. E-mall: mike@livingfaithtelevision.com

Technical Facilities: Channel No. 44 (650-656 MHz). Authorized power: 1000-kw max. visual. Antenna: 1972-ft above av. terrain, 470-ft. above ground, 3790-ft. above sea level.

DOVE SEA IEVEL.

Latitude 36° 48' 00" Longitude 83° 22' 36"

Transmitter: Fox Knob Mountain.

Digital Facilities: Channel No. 51 (692-698 MHz). Power: 550-kw max. visual. Antenna: 1965-ft above av. terraln, 469-ft. above ground.

Latitude 36° 48' 00" Longitude 83° 22' 36"

FCC Digital File Number: BPCDT-19991029AGJ. Granted: September 11, 2003.

Note: Latitude and longitude coordinates shown are based on the North American Datum of 1927 (NAD 27) as currently required by the Mass Media Bureau of the FCC.

Ownership: Living Faith Ministries Inc. (Group Owner).

Began Operation: August 11, 1999. Involuntary transfer of control to Official Board pends.

Represented (legal): Shainis & Peltzman.

Personnel:

Michael D. Smith, President & General Manager.

Lisa Smith, General Sales Manager, Program & Marketing Director.

Frieda King, Chief Financial Officer.

Sue Howington, Traffic Manager.

Rates: On request.

City of License: Harlan. Station DMA: Knoxville, TN. Rank: 59.

Circulation © 2004 Nielsen. Coverage based on Nielsen study.

GrandTotal	Cable TV Households	Non-cable TV Households	Total TV Households
Estimated Station Totals * Average Weekly Circulation (2004) Average Daily Circulation (2004)	32,740 2,828	0	32,740 2,828 510
Station DMA Total	Cable TV Households	Non-cable	Total

Station Differ Total	TV Households	TV Households	TV Households
Estimated Station Totals * Average Weekly Circulation (2004) Average Daily Circulation (2004)	29,660 2,579	0	29,660 2,579 476

Other DMA Total	Cable TV Households	Non-cable TV Households	Total TV Households
Estimated Station Totals *	3,080	0	3,080
Average Weekly Circulation (2004) Average Daily Circulation (2004)	249	0	249 34

*Estimated station totals are sums of the Nielsen TV and Cable TV household estimates for each county in which the station registers viewing of more than 5% as per the Nielsen Survey Methods.

WYMT-DT Ch. 12

Network Service: CBS.

Licensee: Gray Television Licensee Inc., Box 1299, Hazard, KY 41702.

Studio: 199 Blackgold Blvd., Hazard, KY 41701.

Mailing Address: PO Box 1299, Hazard, KY 41702.

Phone: 606-436-5757. Fax: 606-436-1095.

E-mall: diane.bailey@wymtnews.com Web Site: http://www.wymt-tv.com

Technical Facilities: Channel No. 12 (204-210 MHz). Authorized power: 50-kw visual, aural. Antenna: 1304-ft above av. terrain, 722-ft. above ground, 2641-ft. above sea

level.

Latitude 37° 11' 38" Longitude 83° 10' 52"

Note: Latitude and longitude coordinates shown are based on the North American Datum of 1927 (NAD 27) as currently required by the Mass Media Bureau of the FCC.

Ownership: Gray Television Inc. (Group Owner).

Began Operation: May 1, 2004.

Represented (legal): Wiley, Reln & Fielding.

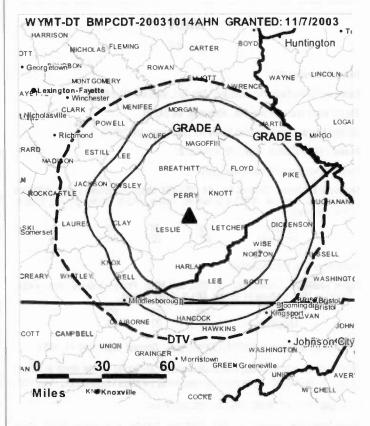
Personnel:

Ernestine Cornett, General Manager.

James S. Boggs, General Sales Manager.

Phil Hayes, Chief Engineer.

Sharon Lindon, Programming Director.



© 2005 Warren Communications News

City of License: Hazard. Station DMA: Lexington, KY. Rank: 64.

WYMT-TV Ch. 57

Network Service: CBS.

Licensee: Gray Television Licensee Inc., Box 1299, Hazard, KY 41702.

Studio: 199 Black Gold Blvd., Hazard, KY 41701. **Mailing Address:** Box 1299, Hazard, KY 41702. **Phone:** 606-436-5757. **Fax:** 606-436-1095.

E-mall: diane.bailey@wymtnews.com Web Site: http://www.wymtnews.com

Technical Facilities: Channel No. 57 (728-734 MHz). Authorized power: 2630-kw max. vlsual, 263-kw aural. Antenna: 1560-ft above av. terrain, 1029-ft. above ground, 2949-ft. above sea level.

TO TE ADOTE SEA POTEI.

Latitude 37° 11' 38' Longitude 83° 10' 52'

Transmitter: Buffalo Mountain, Hazard.

Digital Facilities: Channel No. 12 (204-210 MHz). Power: 50-kw vlsual, aural. Antenna: 1304-ft above av. terraln, 722-ft. above ground, 2641-ft. above sea level.

Latitude 37° 11' 38' Longitude 83° 10' 52'

FCC Digital File Number: BPCDT-990823LC. Granted: January 10, 2001.

Note: Latitude and longitude coordinates shown are based on the North American Datum of 1927 (NAD 27) as currently required by the Mass Media Bureau of the FCC.

Satellite Earth Stations: Transmitter Comark; Harris, 3.5-meter C-band; DH Satellite, 5-meter KC-band; Standard Agile Omni receivers.

SNG Mobile Dish: Nurad,

News Services: CBS Newspath, AP.

Ownership: Gray Television Inc. (Group Owner).

Began Operation: October 20, 1969. Sale to present owner by Don W. Stephens, Rehabilitator, approved by FCC September 1, 1994. Sale to Bluegrass Broadcasting Co. by William D. Gorman, et al., approved by FCC May 22, 1985. Involuntary transfer of control to Don W. Stephens, Rehabilitator, from Kentucky Central Life Insurance Co. approved by FCC March 25, 1993.

Represented (legal): Wiley, Rein & Fielding.

Personnel:

Ernestine Cornett, General Manager.

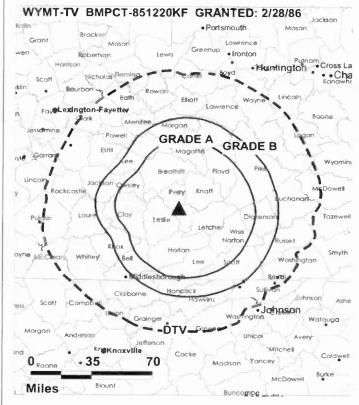
Neil Middleton, News Director.

James S. Boggs, General Sales Manager.

Edna Eldridge, Program Director.

Louise Sizemore, Business Manager.

Phil Hayes, Chief Engineer.



© 2005 Warren Communications News

City of License: Hazard. Station DMA: Lexington, KY. Rank: 64.

Circulation © 2004 Nielsen. Coverage based on Nielsen study.

GrandTotal	Cable	Non-cable	Total
	TV Households	TV Households	TV Households
Estimated Station Totals * Average Weekly Circulation (2004) Average Daily Circulation (2004)	190,990 91,329	6,330 763	197,320 92,092 41,083

Station DMA Total	Cable	Non-cable	Total
	TV Households	TV Households	TV Households
Estimated Station Totals * Average Weekly Circulation (2004) Average Dally Circulation (2004)	73,530 38,504	6,330 763	79,860 39,267 14,664

Other DMA Total	Cable	Non-cable	Total
	TV Households	TV Households	TV Households
Estimated Station Totals * Average Weekly Circulation (2004) Average Daily Circulation (2004)	117,460 52,825	0	117,460 52,825 26,419

^{*}Estimated station totals are sums of the Nielsen TV and Cable TV household estimates for each county in which the station registers viewing of more than 5% as per the Nielsen Survey Methods.

Kentucky — Lexington

WKYT-DT Ch. 59

Network Service: CBS.

Licensee: Gray Television Licensee Inc., Box 55037, Lexington, KY 40555.

Studio: 2851 Winchester Rd., LexIngton, KY 40509.

Mailing Address: Box 55037, Lexington, KY 40555-5037.

Phone: 859-299-0411; 606-299-0411. Fax: 859-299-2494.

E-mail: wmartin@wkyt.com
Web Site: http://www.wkyt.com

Technical Facilities: Channel No. 59 (740-746 MHz). Authorized power: 30-kw visual.

Antenna: 926-ft above av. terrain, 900-ft. above ground.

Latitude Longitude 38° 84° 02'

2' 2 4' 1

Note: Latitude and longitude coordinates shown are based on the North American Datum of 1927 (NAD 27) as currently required by the Mass Media Bureau of the FCC.

Ownership: Gray Television Inc. (Group Owner).

Began Dperation: August 3, 2002. Standard and High Definition.

Represented (legal): Wiley, Rein & Fielding.

Personnel:

Wayne Martin, President & General Manager.

Mike Kanarek, Vice President, Operations and Production.

Connie Joiner, Vice President of Sales.

Chris Martin, National Sales Manager.

Jim Dgle, Vice President of News.

Jamie Pyles, Vice President of Engineering.

Jeremy Morgan, Business Manager.

Barbara Howard, Programming Director.

Paul Smith, Promotion Director.

Sharon Helton, Traffic Manager.

City of License: Lexington. Station DMA: Lexington, KY. Rank: 64.

WKYT-TV Ch. 27

Network Service: CBS

Licensee: Gray Television Group, Inc., 2851 Winchester Road, Box 55037, Lexington,

KY 40555.

Studio: 2851 Winchester Rd., Lexington, KY 40509.

Mailing Address: Box 55037, Lexington, KY 40555-5037.

Phone: 859-299-0411. Fax: 859-299-2494

E-mail: wmartin@wkyt.com Web Site: http://www.wkyt.com

Technical Facilities: Channel No. 27 (548-554 MHz). Authorized power: 1520-kw max. visual. Antenna: 985-ft above av. terraln, 954-ft. above ground, 1945-ft. above

sea level.

Latitude Longitude

Transmitter: N side of U.S. Rte. 60, 2.8-mi. E of New Circle Rd.

Digital Facilities: Channel No. 59 (740-746 MHz). Power: 30-kw visual. Antenna: 926-ft above av. terrain, 900-ft. above ground.

Latitude Longitude 84°

FCC Digital File Number: BMPCDT-20010716AAH, Granted: January 10, 2002.

Note: Latitude and longitude coordinates shown are based on the North American Datum of 1927 (NAD 27) as currently required by the Mass Media Bureau of the FCC.

Satellite Earth Stations: Harris, 6-meter; Scientific-Atlanta, 7-meter; Scientific-Atlanta, Harris receivers.

News Services: NIWS, CBS Newspath, AP.

Ownership: Gray Television Inc. (Group Owner).

Began Operation: September 30, 1957. Sale to present owner by Don W. Stephens, Rehabilitator, approved by FCC September 1, 1994 (Television Digest, Vol. 33:42). Involuntary transfer of control to Don W. Stephens, Rehabilitator, from Kentucky Central Life Insurance Co. granted March 25, 1993. Sale to Bluegrass Broadcasting by Taft Broadcasting approved by FCC April 26, 1967 (Vol. 7:6, 18). Sale to Taft by Frederic Gregg, Charles Wright & Harry Feingold approved by FCC May 1958 (Vol. 14:12, 20). Gregg, et al., acquired Ch. 27 CP when they purchasedradlo WLAP from Gilmore N. Nunn in 1957 (Vol. 13:13).

Represented (sales): Harrington, Righter & Parsons Inc.

Represented (legal): Wiley, Rein & Flelding.

Represented (engineering):

Personnel:

Wayne M. Martin, President & General Manager.

Mike Kanarek, Vice President, Operations & Production Manager

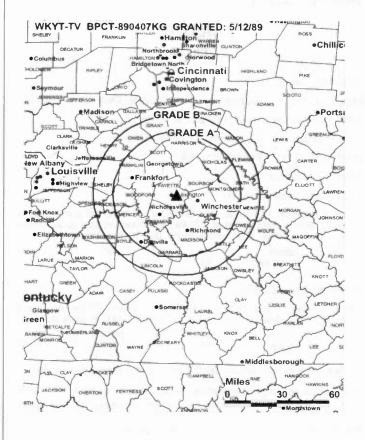
Connie Joiner, Vice President, Sales.

Chris Martin, National Sales Manager.

Jim Ogle, Vice President, News.

Jamie Pyles, Vice President, Englneering.

Jeremy Morgan, Business Manager.



© 2005 Warren Communications News

Barbara Howard, Program Director.

Paul Smith, Promotion Director.

Sharon Helton, Traffic Manager,

Highest 30 Sec. Rate: \$1000.

City of License: Lexington. Station DMA: Lexington, KY. Rank: 64.

Circulation © 2004 Nielsen. Coverage based on Nielsen study.

GrandTotal	Cable	Non-cable	Total
	TV Households	TV Households	TV Households
Estimated Station Totals * Average Weekly Circulation (2004) Average Daily Circulation (2004)	402,260 237,347	176,020 99,023	578,280 336,370 181,245
Station DMA Total	Cable	Non-cable	Total
	TV Households	TV Households	TV Households
Estimated Station Totals * Average Weekly Circulation (2004) Average Daily Circulation (2004)	284,250 206,515	152,530 96,237	436,780 302,752 171,158
Other DMA Total	Cable	Non-cable	Total
	TV Households	TV Households	TV Households
Estimated Station Totals * Average Weekly Circulation (2004) Average Daily Circulation (2004)	118,010 30,832	23,490 2,786	141,500 33,618 10,087

^{*}Estimated station totals are sums of the Nielsen TV and Cable TV household estimates for each county in which the station registers viewing of more than 5% as per the Nielsen Survey Methods

WLEX-TV Ch. 18

Network Service: NBC.

Licensee: WLEX Communications LLC, 134 Columbus St., Charleston, SC 29403.

Studio: 1065A Russell Cave Rd., Lexington, KY 40505.

Mailing Address: Box 1457, Lexington, KY 40588-1457.

Phone: 859-259-1818. Fax: 859-255-2418.

E-mail: wlextv@wlextv.com

Web Site: http://www.wlextv.com/

Technical Facilities: Channel No. 18 (494-500 MHz). Authorized power: 1104-kw max. & 1000-kw horizontal visual, 221-kw & 200-kw horizontal aural. Antenna: 640-ft above av. terrain, 670-ft. above ground, 1620-ft. above sea level.

Latitude 38° 03' 56" Longitude 84° 29' 13"

Transmitter: Russell Cave Pike.

Digital Facilities: Channel No. 39 (320-626 MHz). Power: 475-kw max. visual. Antenna: 945-ft above av. terrain, 911-ft. above ground, 1911-ft. above sea level.

Latitude 38° 002' 003" Longitude 84° 23' 39"

FCC Digital File Number: BPCDT-20000501AJY. Granted: September 02, 2004.

Note: Latitude and longitude coordinates shown are based on the North American Datum of 1927 (NAD 27) as currently required by the Mass Media Bureau of the FCC.

Multichannel TV Sound: Stereo and separate audio program.

Satellite Earth Stations: RCA, Ku-band; Harris, Ku-band; Comtech, 5-meter C-band; Plnzone, M/A-Com, Harris, Cyclesat receivers.

News Service: AP.

Ownership: Evening Post Publishing Co. (Group Owner).

Began Operation: March 15, 1955.

Represented (sales): Katz Communications.

Represented (legal):

Represented (engineering):

Personnel:

Tim Gilbert, President & General Manager.

Sean Franklin, Broadcast Operations & Production Manager.

Mary West, General & Local Sales Manager.

Sandy Stevenson, National Sales Manager.

Bruce Carter, News Director.

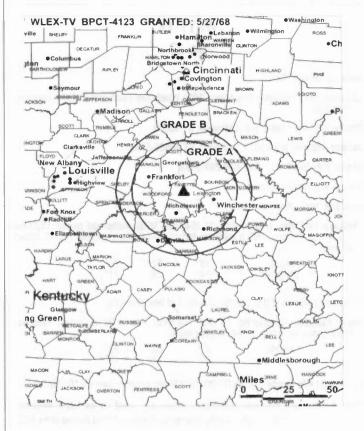
Dave Powell, Chief Engineer.

Sandra J. Byron, Chief Financial Officer & Human Resources Manager.

Teresa Cassidy, Program Director.

Andrew Shenkan, Sales & Marketing Director.

Chip Alfred, Promotion Director.



© 2005 Warren Communications News

Randy Green, Traffic Manager

Highest 30 Sec. Rate: \$1500.

City of License: Lexington. Station DMA: Lexington, KY. Rank: 64.

Circulation © 2004 Nielsen, Coverage based on Nielsen study.

GrandTotal	Cable	Non-cable	Total
	TV Households	TV Households	TV Households
Estimated Station Totals * Average Weekly Circulation (2004) Average Daily Circulation (2004)	338,180 215,705	168,430 92,233	506,610 307,938 162,451

Station DMA Total	Cable	Non-cable	Total
	TV Households	TV Households	TV Households
EstImated Station Totals * Average Weekly Circulation (2004) Average Daily Circulation (2004)	284,250 202,222	152,530 90,174	436,780 292,396 157,764

Other DMA Total	Cable	Non-cable	Total
	TV Households	TV Households	TV Households
Estimated Station Totals * Average Weekly Circulation (2004) Average Dally Circulation (2004)	53,930 13,483	15,900 2,059	69,830 15,542 4,687

^{*}Estimated station totals are sums of the Nielsen TV and Cable TV household estimates for each county in which the station registers viewing of more than 5% as per the Nielsen Survey Methods.

WTVQ-DT Ch. 40

Network Service: ABC.

Grantee: Media General Communications, Inc., 333 E. Franklin St., Richmond, VA

23219.

Studio: 6940 Man-O-War Blvd., Lexington, KY 40509.

Mailing Address: 6940 Man-O-War Blvd., Lexington, KY 40509.

Phone: 859-294-3636. Fax: 859-293-5002.

E-mail: 36onyourside@wtvq.com Web Site: http://www.wtvq.com

Technical Facilities: Channel No. 40 (626-632 MHz), Authorized power: 1000-kw max. visual. Antenna: 938-ft above av. terrain, 902-ft. above ground, 1903-ft. above

sea level.

Latitude 38° 02' 03" Longitude 84° 23' 39"

Transmitter: 6940 Man-O-War Blvd., Lexington.

Note: Latitude and longitude coordinates shown are based on the North American Datum of 1927 (NAD 27) as currently required by the Mass Media Bureau of the FCC. Ownership: Media General Inc. (Group Owner).

Began Operation: February 26, 2002. HIgh Definition. Operating under Special Temporary Authority at 61-kw max. vIsual.

Represented (sales): Millennium Sales & Marketing.

Personnel:

Mark Pimentel, General Manager.

Michael Fowler, Marketing director.

Don Lane, Production Manager.

Jim Brady, Operations Manager.

Ray Mirabella, General Sales Manager.

Don Sparks, Local Sales Manager.

Tal Takahashi, News Director.

Terry Wright, Chief Engineer.

Dennis Bruins, Business Manager.

City of License: Lexington. Station DMA: Lexington, KY. Rank: 64.

WTVQ-TV Ch. 36

Network Service: ABC

Licensee: Media General Communications, Inc., 333 E. Franklin St., Richmond, VA 23219.

Studio: 6940 Man-O-War Blvd., Lexington, KY 40509 Mailing Address: Box 55590, Lexington, KY 40555.

Phone: 859-294-3636. Fax: 859-293-5002.

E-mail: 36onyourside@wtvq.com Web Site: http://www.wtvq.com/

Technical Facilities: Channel No. 36 (602-608 MHz). Authorized power: 2140-kw max. & 1580-kw horizontal visual, 214-kw & 158-kw horizontal aural. Antenna: 1000-ft above av. terrain, 994-ft. above ground, 1994-ft. above sea level.

Latitude 38° 02' 03" Longitude 84° 23' 39"

Transmitter: 6940 Man-O-War Blvd

Digital Facilities: Channel No. 40 (626-632 MHz). Power: 1000-kw max. vlsual. Antenna: 938-ft above av. terrain, 902-ft. above ground, 1903-ft. above sea level.

Latitude 38° 02' 03" Longitude 84° 23' 39"

FCC Digital File Number: BPCDT-19991025ADD. Granted: October 25, 2000.

Note: Latitude and longitude coordinates shown are based on the North American Datum of 1927 (NAD 27) as currently required by the Mass Media Bureau of the FCC.

Multichannel TV Sound: Stereo only.

Satellite Earth Stations: Transmitter RCA; DH Satellite, 4.5-meter KC-band; Andrew, 4.5-meter C-band; Andrew, 4.6-meter Ku-band; DH Satellite, 5-meter C-band; Andrew, 9.3-meter C-band; Standard Communications, Scientific-Atlanta, Harris, DX Communications, Avantek receivers.

Ownership: Media General Inc. (Group Owner)

Began Operation: June 2, 1968. Service started on Ch. 62, moved to Ch. 36 on June 20, 1980. Sale to present owner by Park Acquisition approved by FCC November 22, 1996. Sale to Park Acquisition by Park Broadcasting approved by FCC March 27, 1995. Sale to Park Broadcasting by Sharmrock Broadcasting approved by FCC December 18, 1991. Sale to Sharmrock Broadcasting by Starr Broadcasting Group approved by FCC June 7, 1979. Sale to Starr Broadcasting Group by Roy B. White Jr. & Reeves Telecom Corp. approved by FCC November 14, 1973.

Represented (sales): Millennium Sales & Marketing.

Represented (legal): Dow, Lohnes & Albertson PLLC

Represented (engineering): David Steele PE.

Personnel:

Mark Pimentel, General Manager.

Michael Fowler, Marketing Director.

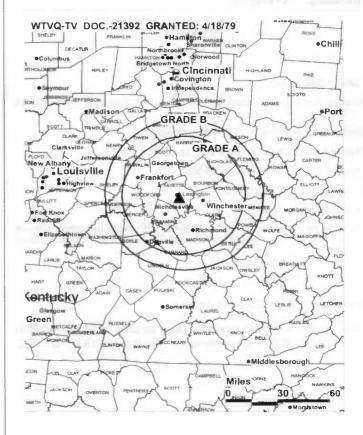
Don Lane, Production Manager

Jim Brady, Operations Manager.

Ray Mirabella, General Sales Manager.

Don Sparks, Local Sales Manager.

Tai Takahashi, News Director



© 2005 Warren Communications News

Terry Wright, Chief Engineer.

Dennis Bruins, Business Manager.

Highest 30 Sec. Rate: \$2000.

GrandTotal

City of License: Lexington. Statlon DMA: Lexington, KY. Rank: 64.

Circulation © 2004 Nielsen. Coverage based on Nielsen study

TV Households	TV Households	TV Households
333,200 180,455	169,930 80,087	503,130 260,542 109,445
Cable TV Households	Non-cable TV Households	Total TV Households
284,250 167,721	150,440 77,922	434,690 245,643 105,562
Cable TV Households	Non-cable TV Households	Total TV Households
48,950 12,734	19,490 2,165	68,440 14,899 3,883
	TV Households 333,200 180,455 Cable TV Households 284,250 167,721 Cable TV Households 48,950	TV Households TV Households 333,200

Cable

Non-cable

Total

^{*}Estimated station totals are sums of the Nielsen TV and Cable TV household estimates for each county in which the station registers viewing of more than 5% as per the Nielsen Survey Methods.

WAVE Ch. 3

Network Service: NBC.

Licensee: LibCo Inc., 639 Isbell Rd., Suite 390, Reno, NV 89509.

Studio: 725 S. Floyd St., Louisville, KY 40203.

Mailing Address: 725 S. Floyd St., Louisville, KY 40203.

Phone: 502-585-2201. Fax: 502-561-4115.

E-mail: wave3news@wave3tv.com
Web Site: http://www.wave3.com

Technical Facilities: Channel No. 3 (60-66 MHz). Authorized power: 100-kw vlsual, 10-kw aural. Antenna: 1820-ft above av. terrain, 1690-ft. above ground, 2549-ft.

above sea level

Latitude 38° 27' 23 Longitude 85° 25' 28

Transmitter: 4.1-mi. NW of LaGrange, N of Hwy. 42, W of Hwy. 53.

Digital Facilities: Channel No. 47 (668-674 MHz). Power: 1000-kw max. visual. Antenna: 1286-ft above av. terrain, 928-ft. above ground, 1913-ft. above sea level.

Latitude 38° 22' 008" Longitude 85° 49' 48"

FCC Digital File Number: BMPCDT-20000501AFG. Granted: August 30, 2002.

Note: Latitude and longitude coordinates shown are based on the North American Datum of 1927 (NAD 27) as currently required by the Mass Media Bureau of the FCC.

Multichannel TV Sound: Stereo only.

Satellite Earth Stations: Transmitter Harris; Andrew, 4.5-meter KC-band; Scientific Atlanta, 7-meter C-band; Scientific-Atlanta, Andrew receivers.

SNG Mobile Dish: Andrew, 2.3-meter Ku-band,

News Services: NBC News Channel, AP.

Ownership: Liberty Communications (Group Owner).

Began Operation: November 24, 1948. Sale to present owner by Orion Broadcasting approved by FCC August 14, 1981 (Television Digest, Vol. 20:24; 21:4).

Represented (sales): Harrington, Righter & Parsons Inc

Represented (legal): Dow, Lohnes & Albertson PLLC.

Represented (engineering): Lohnes & Culver.

Personnel:

Steve Langford, Vice President & General Manager.

Nick Ulmer, General Sales Manager.

Glenn Davis, Local Sales Manager.

Sherry Karrick, National Sales Manager.

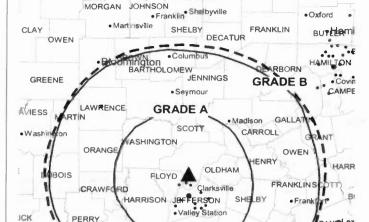
Jeff Hoffman, News Director.

Tommy Johnson, Chief Engineer.

Faith Gibson, Business Manager.

Dan Foos, Program Director.

Bob Mack, Promotion Director.



BULLITT Fort Knox

• Elizabethtown

LARUE

GREEN

METCALFE

NELSON

ANDERSON

Campbellsville

RUSSELL

ADAIR

MAGE

ROCKO

BOYLE GARRARD

LINCOLN

PULASKI

WAVE BPCT-850211KJ GRANTED: 3/28/85

© 2005 Warren Communications News

Marietta Caudill, Traffic Manager.

Gary Pyles, Commercial Services Director.

ME

HARDIN

HART 60

ECKINRIDGE

GRAYS

WARREN

30

Highest 30 Sec. Rate: \$7700.

SPENCE

N

AVACEMENSbor

Miles

оню

City of License: Louisville. Statlon DMA: Louisville, KY. Rank: 50.

Circulation © 2004 Nielsen. Coverage based on Nielsen study

GrandTotal	Cable	Non-cable	Total
	TV Households	TV Households	TV Households
Estimated Station Totals * Average Weekly Circulation (2004) Average Daily Circulation (2004)	473,010 308,550	273,020 141,692	746,030 450,242 227,913

Station DMA Total	Cable	Non-cable	Total
	TV Households	TV Households	TV Households
Estimated Station Totals * Average Weekly Circulation (2004) Average Daily Circulation (2004)	399,960 287,288	215,210 132,247	615,170 419,535 217,821

Other DMA Total	Cable	Non-cable	Total
	TV Households	TV Households	TV Households
Estimated Station Totals * Average Weekly Circulation (2004) Average Daily Circulation (2004)	73,050 21,262	57,810 9,445	130,860 30,707 10,092

^{*}Estimated station totals are sums of the Nielsen TV and Cable TV household estimates for each county in which the station registers viewing of more than 5% as per the Nielsen Survey Methods.

WAVE-DT Ch. 47

Network Service: NBC.

: LibCo Inc., 639 Isbell Rd., Suite 390, Reno, NV 89509.

Studio: 725 S. Floyd St., Louisville, KY 40203.

Mailing Address: 725 S. Floyd St., Louisville, KY 40203.

Phone: 502-585-2201. Fax: 502-561-4115.

E-mail: wave3news@wave3tv.com
Web Site: http://www.wave3.com

Technical Facilitles: Channel No. 47 (668-674 MHz). Authorized power: 1000-kw max. visual. Antenna: 1286-ft above av. terrain, 928-ft. above ground, 1913-ft.

above sea level.

Latitude Longitude 38° 85° 22' 49'

008

48

Note: Latitude and longitude coordinates shown are based on the North American Datum of 1927 (NAD 27) as currently required by the Mass Media Bureau of the FCC.

Ownership: Liberty Communications (Group Owner)

Personnel:

Steve Langford, Vice President & General Manager.

Nick Ulmer, General Sales Manager.

Glenn Davis, Local Sales Manager.

Sherry Karrick, National Sales Manager.


Jeff Hoffman, News Director.

Tommy Johnson, Chief Engineer.

Faith Gibson, Business Manager.

Dan Foos, Program Director.

Bob Mack, Promotion Director.



© 2005 Warren Communications News

Marietta Caudill, Traffic Manager.

Gary Pyles, Commercial Services Director.

City of License: Louisville. Station DMA: Louisville, KY. Rank: 50.

WBNA Ch. 21

Network Service: PAX.

Licensee: Word Broadcasting Network Inc., Box 19859, Louisville, KY 40259.

Studio: 3701 Fem Valley Rd., Louisville, KY 40219

Mailing Address: 3701 Fem Valley Rd., Louisville, KY 40219.

Phone: 502-964-2121. Fax: 502-966-9692.

E-mail: josephkoker@pax.net Web Site: http://www.pax.tv

Technical Facilities: Channel No. 21 (512-518 MHz). Authorized power: 2000-kw max. visual, 200-kw aural. Antenna: 750-ft above av. terrain, 465-ft. above ground,

1349-ft. above sea level.

Latitude 38° 01' 59" Longitude 85° 45' 16"

Holds CP for change to 1710-kw max. visual, 731-ft above av. terrain, 371-ft. above ground, 1345-ft. above sea level; lat. 38° 22' 02", long. 85° 49' 53", transmitter to Bald Knob, Floyds Knob, 3.1-mi. N of New Albany, IN. BPCT-960702KJ.

Transmitter: Brooks Hill, Bullitt County.

Digital Facilities: Channel No. 8 (180-186 MHz), Power: 27-kw visual, Antenna:

656-ft above av. terrain, 384-ft. above ground.

Latitude 38° 01' 59' Longitude 85° 45' 17'

FCC Digital File Number: BPCDT-19991029ACZ. Granted: May 02, 2001.

Note: Latitude and longitude coordinates shown are based on the North American Datum of 1927 (NAD 27) as currently required by the Mass Media Bureau of the FCC.

Ownership: Word Broadcasting Network Inc. (Group Owner).

Began Operation: April 2, 1986.

Represented (legal): Pepper & Corazzini LLP.

Personnel:

Joseph Koker, Vice President & General Manager.

Sally Lawler, General & Local Sales Manager.

Terrell Smith, Chief Engineer.

Talisa Dever, Business Manager.

Jenny Millspaugh, Program Director.

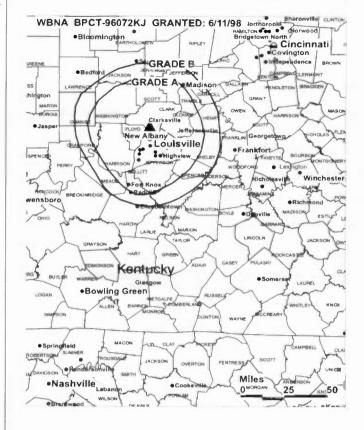
Trevor Crouch, Promotion & Research Director.

Jae Brown, Production Director.

Heather Kennedy, Traffic Manager.

Highest 30 Sec. Rate: \$300.

City of License: Louisville. Station DMA: Louisville, KY. Rank: 50.



© 2005 Warren Communications News

Circulation © 2004 Nielsen. Coverage based on Nielsen study

Grand I otal	TV Households	TV Households	TV Households
Estimated Station Totals * Average Weekly Circulation (2004) Average Daily Circulation (2004)	386,320 52,718	160,040 20,728	546,360 73,446 20,286
Station OMA Total	Cable TV Households	Non-cable TV Households	Total TV Households
Estimated Station Totals * Average Weekly Circulation (2004) Average Daily Circulation (2004)	386,320 52,718	155,330 20,334	541,650 73,052 20,224
Other DMA Total	Cable	Non-cable	Total

Other DMA Total	Cable TV Households	Non-cable TV Households	Total TV Households
Estimated Station Totals * Average Weekly Circulation (2004) Average Daily Circulation (2004)	0	4,710 394	4,710 394 62

^{*}Estimated station totals are surns of the Nielsen TV and Cable TV household estimates for each county in which the station registers viewing of more than 5% as per the Nielsen Survey Methods.

WBNA-DT

Ch. 8

Network Service: PAX.

Licensee: Word Broadcasting Network Inc., 3701 Fern Valley Rd., Louisville, KY 40219.

Studio: 3701 Fern Valley Rd., Louisville, KY 40219

Mailing Address: 3701 Fem Valley Rd., Louisville, KY 40219.

Phone: 502-964-2121. Fax: 502-966-9692

E-mail: josephkoker@pax.net

Web Site: http://www.pax.tv

Technical Facilities: Channel No. 8 (180-186 MHz). Authorized power: 27-kw visual.

Antenna: 656-ft above av. terrain, 384-ft. above ground.

Latitude Longitude 85°

011 45' Note: Latitude and longitude coordinates shown are based on the North American Datūm of 1927 (NAD 27) as currently required by the Mass Media Bureau of the FCC.

Ownership: Word Broadcasting Network Inc. (Group Owner)

Began Operation: Station operating; no on-air date.

Personnel:

Joseph Koker, Vice President & General Manager.

Sally Lawler, General & Local Sales Manager.

Terrell Smith, Chief Engineer.

Talisa Dever, Business Manager

Jenny Millspaugh, Program Director.

Trevor Crouch, Promotion & Research Director.

Jae Brown, Production Manager.

Heather Kennedy, Traffic Manager.

City of License: Louisville. Station DMA: Louisville, KY. Rank: 50.

WDRR Ch. 41

Network Service: FOX.

Licensee: Independence Television Co., One Independence Square, Louisville, KY

40203.

Studio: 624 W. Muhammad Ali Blvd., Louisville, KY 40203.

Mailing Address: 624 W. Muhammed Ali Blvd., Louisville, KY 40203.

Phone: 502-584-6441. Fax: 502-589-0777.

E-mail: blamb@fox41.com Web Site: http://www.fox41.com

Technical Facilities: Channel No. 41 (632-638 MHz). Authorized power: 5000-kw max. visual. Antenna: 1283-ft above av. terrain, 971-ft. above ground, 1932-ft.

above sea level

Latitude Longitude 56.5

Transmitter: W side of Christian Rd., 4-mi. NW of New Albany, IN.

Digital Facilities: Channel No. 49 (680-686 MHz). Power: 1000-kw max, visual. Antenna: 1281-ft above av. terrain, 971-ft, above ground.

> Latitude Longitude 85°

FCC Digital File Number: BPCDT-19991101AFN. Granted: January 26, 2001.

Note: Latitude and longitude coordinates shown are based on the North American Datum of 1927 (NAD 27) as currently required by the Mass Media Bureau of the FCC.

Multichannel TV Sound: Stereo only.

Satellite Earth Stations: Transmitter Comark; AFC, 3.6-meter Ku-band; Microdyne, 4.7-meter C-band; Scientific-Atlanta, 5-meter C-band; Microdyne re-

News Services: CNN Newsource. AP.

LMA: Local marketing agreement with WFTE (U), Salem, IN.

Dwnership: Block Communications Inc. (Group Owner).

Began Dperation: February 28, 1971. Sale to present owner by Cowles Media Co. approved by FCC December 5, 1983 (Television Digest, Vol. 23:26). Sale to Cowles by Owsley & Egerton Welch, J. P. Morgan, Arlle Howard, et al., approved by FCC October 25, 1977 (Vol. 17:21, 51).

Represented (sales): TeleRep Inc.

Represented (legal): Dow, Lohnes & Albertson PLLC

Represented (engineering): Cohen, Dippell & Everist PC.

Personnel:

Bill Lamb, Vice President & General Manager.

Marti Hazel, General Sales Manager.

Lynn Ayes, National Sales Manager.

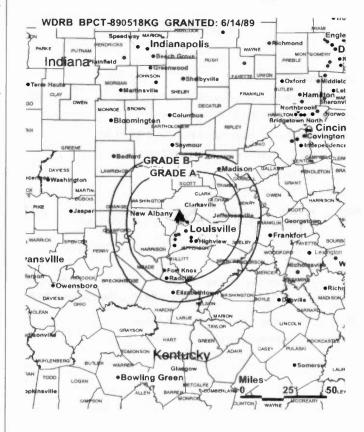
Kathy Lehmann, News Director.

Gary Schroder, Chief Engineer.

Jerry Shrout, Finance & Administration Director.

Harry Beam, Program Director.

Ray Foushee, Marketing & Research Director.



© 2005 Warren Communications News

David Callan, Production Manager.

David Jewell, Creative Services Director

Mary Richbourg, Traffic Manager

Highest 30 Sec. Rate: \$4500.

City of License: Louisville. Station DMA: Louisville, KY. Rank: 50.

Circulation © 2004 Nielsen. Coverage based on Nielsen study

GrandTotal	Cable	Non-cable	Total
	TV Households	TV Households	TV Households
Estimated Statlon Totals * Average Weekly Circulation (2004) Average Daily Circulation (2004)	509,330 268,964	254,640 130,373	763,970 399,337 161,989

Station DMA Total	Cable	Non-cable	Total
	TV Households	TV Households	TV Households
Estimated Station Totals * Average Weekly Circulation (2004) Average Daily Circulation (2004)	399,960 242,226	215,210 125,502	615,170 367,728 154,495

Other DMA Total	Cable	Non-cable	Total
	TV Households	TV Households	TV Households
Estimated Station Totals * Average Weekly Circulation (2004) Average Daily Circulation (2004)	109,370 26,738	39,430 4,871	148,800 31,609 7,494

^{*}Estimated station totals are sums of the Nielsen TV and Cable TV household estimates for each county in which the station registers viewing of more than 5% as per the Nielsen Survey Methods

Kentucky — Louisville

WDRB-DT Ch. 49

Network Service: FOX.

Grantee: Independence Television Co., 624 Muhammed Ali Blvd., Louisville, KY 40203.

Studio: 624 W. Muhammed Ali Blvd., Louisville, KY 40203.

Mailing Address: 624 W. Muhammed Ali Blvd., Louisville, KY 40203.

Phone: 502-584-6441; 419-245-6035. Fax: 502-589-5559.

E-mail: blamb@fox41.com

Web Site: http://www.fox41.com

Technical Facilities: Channel No. 49 (680-686 MHz). Authorized power: 1000-kw

max. visual. Antenna: 1281-ft above av. terrain, 971-ft. above ground.

Latitude Longitude 38° 85° 21' 50' 00" 57"

Note: Latitude and longitude coordinates shown are based on the North American Datum of 1927 (NAD 27) as currently required by the Mass Media Bureau of the FCC.

LMA: Local marketing agreement with WFTE (U), Salem, IN.

Ownership: Block Communications Inc. (Group Owner).

Began Operation: Station operating under Special Temporary Authority; no on-air date

Represented (sales): TeleRep Inc.

Personnel:

Bill Lamb, Vice President & General Manager

Marti Hazel, General Sales Manager.

Lynn Ayes, National Sales Manager.

Kathy Lehmann, News Director.

Gary Schroder, Chief Engineer.

Jerry Shrout, Finance & Administration Director.

Harry Beam, Program Director.

Ray Foushee, Marketing & Research Director.

David Callan, Production Manager.

David Jewell, Creative Services Director.

Mary Richbourg, Traffic Manager.

City of License: Louisville. Station DMA: Louisville, KY. Rank: 50.

WHAS-DT Ch. 55

Network Service: ABC.

Licensee: Belo Kentucky Inc., 520 W. Chestnut St., Louisville, KY 40202.

Studio: 520 W. Chestnut St., Louisville, KY 40202.

Mailing Address: Box 1100, Louisville, KY 40201.

Phone: 502-582-7711; 502-582-7840. Fax: 502-582-7279.

E-mall: assign@whas-tv.com

Web Site: http://www.whas11.com

Technical Facilities: Channel No. 55 (716-722 MHz). Authorized power: 1000-kw max. visual. Antenna: 1214-ft above av. terrain, 878-ft. above ground, 1854-ft.

above sea level.

Latitude Longitude 38°

21'

23"

Transmitter: Christian Rd., 3.6-ml. N of New Albany, IN.

Note: Latitude and longitude coordinates shown are based on the North American Datum of 1927 (NAD 27) as currently required by the Mass Media Bureau of the FCC. Ownership: Belo Corp. (Group Owner).

Began Operation: April 20, 2002. HIgh Definition. Operating under Special Temporary Authority at 46.1-kw max. visual.

Represented (sales): TeleRep Inc.

Represented (legal): Smith & Fisher.

Personnel:

Robert Klingle, Vice President & General Manager.

Lori Morgan, Director of Sales.

Linda Wise, Local Sales Manager.

Doug Roberts, National Sales Manager.

Carolyne Imler, Interim News Director.

Neal Metarski, Chief Engineer.

Joy Pritchetc, Program Director.

Kirk Szesny, Marketing & Creative Services Director.

Libby Wilcoxson, Traffic Director.

City of License: Louisville. Station DMA: Louisville, KY. Rank: 50.

WHAS-TV Ch. 11

Network Service: ABC.

Licensee: Belo TV Inc., 400 S. Record St., Dallas, TX 75202.

Studio: 520 W. Chestnut St., Louisville, KY 40202
Malling Address: Box 1100, Louisville, KY 40201.

Phone: 502-582-7711; 502-582-7840. Fax: 502-582-7279.

E-mail: assign@whas-tv.com

Web Site: http://www.whas11.com

Technical Facilities: Channel No. 11 (198-204 MHz). Authorized power: 135-kw visual, 13.5-kw aural. Antenna: 1280-ft above av. terrain, 984-ft. above ground,

1960-ft. above sea level.

Latitude 38° 21' 23' Longitude 85° 50' 52'

Transmitter: 5667 S. Skyline Dr., Floyds Knob, 3.6-mi. N of New Albany, IN.

Digital Facilities: Channel No. 55 (716-722 MHz). Power: 1000-kw max. vlsual Antenna: 1214-ft above av. terrain, 878-ft. above ground, 1854-ft. above sea level.

Latitude 38° 21' 2 Longitude 85° 50' 5

FCC Digital File Number: BPCDT-990712KE. Granted: October 25, 2000

Note: Latitude and longitude coordinates shown are based on the North American Datum of 1927 (NAD 27) as currently required by the Mass Media Bureau of the FCC.

Multichannel TV Sound: Stereo only.

Satellite Earth Station: Harris, 9-meter; Harris receivers.

News Services: UPI, AP.

Ownership: Belo Corp. (Group Owner).

Began Operation: March 27, 1950. Sale to Providence Journal Co. by Louisville Courier-Journal & Times approved by FCC July 30, 1986 (Television Digest, Vol. 26:2, 23). Sale to present owner by Providence Journal Co. approved by FCC February 28, 1997 (Vol. 36:40; 37:9).

Represented (sales): TeleRep Inc.

Represented (legal): Wiley, Rein & Fielding.

Personnel

Robert Klingle, Vice President & General Manager.

Lori Morgan, Director of Sales.

Linda Wise, Local Sales Manager.

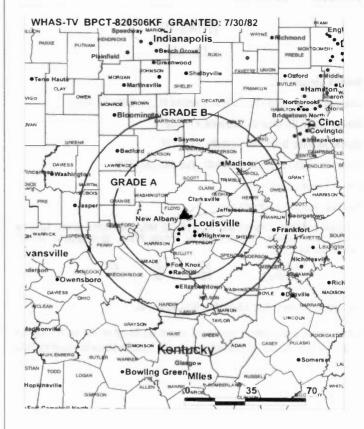
Doug Roberts, National Sales Manager.

Carolyne Imler, Interim News Director.

Neal Metarski, Chief Engineer.

Joy Pritchetc, Program Director.

Kirk Szesny, Marketing & Creative Services Director.



© 2005 Warren Communications News

Libby Wilcoxson, Traffic Director.

Highest 30 Sec. Rate: \$2500.

GrandTotal

City of License: Louisville. Station DMA: Louisville, KY. Rank: 50.

Circulation © 2004 Nielsen. Coverage based on Nielsen study

Estimated Station Totals * Average Weekly Circulation (2004) Average Daily Circulation (2004)	474,410 305,002	263,550 148,616	737,960 453,618 233,810
Station DMA Total	Cable TV Households	Non-cable TV Households	Total TV Households
Estimated Station Totals * Average Weekly Circulation (2004) Average Daily Circulation (2004)	399,960 283,754	215,210 141,565	615,170 425,319 224,567
Other DMA Total	Cable TV Households	Non-cable TV Households	Total TV Households
Estimated Station Totals * Average Weekly Circulation (2004) Average Daily Circulation (2004)	74,450 21,248	48,340 7,051	122,790 28,299 9,243

Cable

Non-cable

TV Households TV Households TV Households

Total

^{*}Estimated station totals are sums of the Nielsen TV and Cable TV household estimates for each county in which the station registers viewing of more than 5% as per the Nielsen Survey Methods.

Kentucky - Louisville

WLKY-DT Ch. 26

Network Service: CBS.

Licensee: WLKY Hearst-Argyle Television Inc., Box 1800, Ralelgh, NC 27602.

Studio: 1918 Mellwood Ave., Louisville, KY 40206.

Mailing Address: 1918 Mellwood Ave., Louisville, KY 40206.

Phone: 502-893-3671. Fax: 502-896-0725. E-mail: jcarter@thelouisvillechannel.com Web Site: http://www.thelouisvillechannel.com

Technical Facilities: Channel No. 26 (542-548 MHz). Authorized power: 600-kw max.

visual. Antenna: 1260-ft above av. terrain, 925-ft. above ground.

Latitude Longitude 38° 85° 22' 50' 10" 02"

Note: Latitude and longitude coordinates shown are based on the North American Datum of 1927 (NAD 27) as currently required by the Mass Media Bureau of the FCC.

Ownership: Hearst-Argyle Television Inc. (Group Owner).

Began Operation: Station operating; no on-air date

Represented (sales): Eagle Television Sales.

Personnel:

James Carter, Vice President & General Manager.

Greg Baird, General Sales Manager.

Gary Jensen, Local Sales Manager.

Mike Neelly, News Director.

Jim Mercer, Chief Engineer.

Leisa Korn, Business Manager.

Janice Seacorn, Program Director.

Bruce Burns, Promotion Director.

David Levy, Production Manager.

Alice Sheffield, Traffic Manager.

City of License: Louisville. Station DMA: Louisville, KY. Rank: 50.

WLKY-TV Ch. 32

Network Service: CBS

Licensee: WLKY Hearst-Argyle Television Inc., 888 7th Ave., New York, NY 10106

Studio: 1918 Mellwood Ave., Louisville, KY 40206.

Mailing Address: 1918 Mellwood Ave., Louisville, KY 40206

Phone: 502-893-3671. Fax: 502-896-0725 E-mail: jcarter@thelouisvillechannel.com

Web Site: http://www.theloulsvillechannel.com

Technical Facilities: Channel No. 32 (578-584 MHz). Authorized power: 4300-kw max. & 1290-kw horizontal vlsual, 860-kw & 257-kw horizontal aural. Antenna: 1260-ft above av. terrain, 985-ft. above ground, 1945-ft. above sea level.

> Latitude 10 85° 02 Longitude

Transmitter: Rte. 1, Floyds Knob, near New Albany, IN.

Digital Facilities: Channel No. 26 (542-548 MHz). Power: 600-kw max. visual. Antenna: 1260-ft above av. terrain, 925-ft, above ground.

Latitude 101 50 02 Longitude 859

FCC Digital File Number: BPCDT-19991209ABU. Granted: June 21, 2001.

Note: Latitude and longitude coordinates shown are based on the North American Datum of 1927 (NAD 27) as currently required by the Mass Media Bureau of the FCC.

Multichannel TV Sound: Stereo and separate audio program.

Satellite Earth Stations: Transmitter Harris; Andrew, 4.5-meter C-band; Comtech, 5-meter KC-band; Andrew, 5.6-meter Ku-band; SatCom, 7-meter C-band; Andrew, 7.3-meter C-band; Plnzone, Microdyne receivers.

SNG Mobile Dish: Andrew, 2.8-meter Ku-band,

News Services: CNN Newsource, AP.

Ownership: Hearst-Argyle Television Inc. (Group Owner)

Began Operation: September 16, 1961. Sale to present owner by Pulitzer Publishing Co. approved by FCC November 24, 1998 (Television Digest, Vol. 38:22, 48) Sale to Pulitzer Publishing Co. by Gannett Co. approved by FCC May 12, 1983 (Vol. 23:2). Merger of Combined Communications & Gannett Co. approved by FCC June 23:2). Merger of Communications a Gamet Co. approved by Foc other 7, 1979 (Vol. 18:20, 38; 19:24). Sale to Combined Communication by Sonderling Broadcasting approved by FCC April 4, 1973 (Vol. 12:33, 41, 3:17). Transfer to Sonderling Broadcasting from George E. Egger, William S. Cutchins, Richard F. Shlvely, Dillman A. Rash & Archibald P. Cochran approved by FCC December 13, 1967 (Vol. 7:51)

Represented (sales): Eagle Television Sales.

Personnel:

James Carter, President & General Manager

Greg Baird, General Sales Manager.

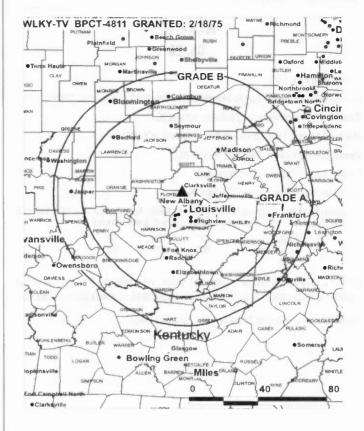
Gary Jensen, Local Sales Manager.

Mike Neelly, News Director.

Jim Mercer, Chief Engineer.

Leisa Korn, Business Manager.

Janice Seacorn, Program Director.



© 2005 Warren Communications News

Bruce Burns, Promotion Director.

David Levy, Production Manager.

Alice Sheffleld, Traffic Manager.

Rates: On request.

City of License: Louisville. Station DMA: Louisville, KY. Rank: 50.

Circulation © 2004 Nielsen. Coverage based on Nielsen study.

GrandTotal	Cable	Non-cable	Total
	TV Households	TV Households	TV Households
Estimated Station Totals * Average Weekly Circulation (2004) Average Daily Circulation (2004)	517,040 334,440	257,270 152,574	774,310 487,014 254,289

Station DMA Total	Cable TV Households	Non-cable TV Households	Total TV Households	
Estimated Station Totals * Average Weekly Circulation (2004) Average Daily Circulation (2004)	399,960 299,568	215,210 146,108	615,170 445,676 241,786	

Other DMA Total	Cable TV Households	Non-cable TV Households	Total TV Households
Estimated Station Totals * Average Weekly Circulation (2004) Average Daily Circulation (2004)	117,080 34,872	42,060 6,466	159,140 41,338 12,503

^{*}Estimated station totals are sums of the Nielsen TV and Cable TV household estimates for each county in which the station registers viewing of more than 5% as per the Nielsen Survey Methods.

Kentucky - Madisonville

WAZE-DT Ch. 20

Network Service: WBN.

Licensee: South Central Communications Corp., Box 3848, Evansville, IN 47736.

WAZE-TV: 1277 N. St. Joseph Ave., Evansville, IN 47720.

Mailing Address: 1277 N. St. Joseph Ave., Evansville, IN 47720.

Phone: 812-425-1900; 812-425-1900. Fax: 812-423-3405.

E-mail: lschulze@wazetv.com

Technical Facilities: Channel No. 20 (506-512 MHz). Authorized power: 1000-kw max, visual. Antenna: 709-ft above av. terrain, 587-ft. above ground.

Latitude Longitude 37° 87° 24'

31'

30"

Requests modification of CP for change to 846-ft above av. terrain, 784-ft. above ground, 1250-ft. above sea level; lat. 37° 59' 001", long. 87° 16' 13", BMPCDT-20040329AKL.

Note: Latitude and longitude coordinates shown are based on the North American Datum of 1927 (NAD 27) as currently required by the Mass Media Bureau of the FCC.

Dwnership: South Central Communications Corp. (Group Owner).

Began Operation: April 2, 2002. Operating under Special Temporary Authority at 1.11-kw max, vlsual.

Represented (sales): Blair Television.

Personnel:

Lyle Schulze, General Manager.

Rudy Winderlich, Operations, Program & Promotion Manager.

Greg Pittman, General & Local Sales Manager.

Lee Thompson, Chief Engineer.

Brian Uhde, Traffic Manager.

City of License: Madisonville. Station DMA: Evansville, IN. Rank: 99.

Kentucky — Madisonville-Evansville

WAZE-TV Ch. 19

Network Service: WBN.

Licensee: South Central Communications Corp., 1162 Mount Aubum Rd., Box 3848, Evansville, IN 47712.

Studio: 1277 N. St. Joseph Ave., Evansville, IN 47720.

Malling Address: 1277 N. St. Joseph Ave., Evansville, IN 47720.

Phone: 812-425-1900. Fax: 812-423-3405.

E-mail: Ishulze@wazetv.com

Technical Facilities: Channel No. 19 (500-506 MHz). Authorized power: 2690-kw max. & 953-kw horizontal visual, 114.3-kw & 95.3-kw horizontal aural. Antenna: 791-ft above av. terrain, 666-ft. above ground, 1220-ft. above sea level.

Latitude 37° 24' 46" Longitude 87° 31' 32"

Transmitter: N side of County Rd. 260, Hopkins County, approx. 2.4-mi W of Hanson.

Digital Facilities: Channel No. 20 (506-512 MHz). Power: 1000-kw max. visual. Antenna: 709-ft above av. terrain, 587-ft. above ground.

Latitude 37° 24' 56' Longitude 87° 31' 30'

FCC Digital File Number: BPCDT-19991101AHC. Granted: January 24, 2001.

Note: Latitude and longitude coordinates shown are based on the North American Datum of 1927 (NAD 27) as currently required by the Mass Media Bureau of the FCC.

Ownership: South Central Communications Corp. (Group Owner).

Began Operation: October 15, 1983.

Represented (sales): Blair Television.

Represented (legal): Fletcher, Heald & Hildreth PLC.

Personnel:

Lyle Schulze, General Manager.

Rudy Windertich, Operations, Program & Promotion Director.


Greg Pittman, General & Local Sales Manager.

Lee Thompson, Chief Engineer.

Brian Uhde, Traffic Manager.

Highest 30 Sec. Rate: \$525.

City of License: Madisonville. Station DMA: Evansville, IN. Rank: 99.



© 2005 Warren Communications News

Circulation © 2004 Nielsen, Coverage trased on Nielsen study

GrandTotal	Cable	Non-cable	Total
	TV Households	TV Households	TV Households
Estimated Station Totals * Average Weekly Circulation (2004) Average Daily Circulation (2004)	36,950 11,997	104,740 16,848	141,690 28,845 7,675

Station OMA Total	Cable	Non-cable	Total
	TV Households	TV Households	TV Households
Estimated Station Totals * Average Weekly Circulation (2004) Average Dally Circulation (2004)	36,950 11,997	96,660 15,685	133,610 27,682 7,467

Other OMA Total	Cable TV Households	Non-cable TV Households	Total TV Households
Estimated Station Totals *	0	8,080	8,080
Average Weekly Circulation (2004) Average Daily Circulation (2004)	0	1,163	1,163 208

^{*}Estimated station totals are sums of the Nielsen TV and Cable TV household estimates for each county in which the station registers viewing of more than 5% as per the Nielsen Survey Methods.

WUPX-DT (formerly WAOM-DT)

Ch. 21

Network Service: PAX.

Grantee: Paxson Lexington License Inc., 601 Clearwater Park Rd., West Palm Beach, FL 33401.

Studio: 2166 McCausey Ridge Rd., Frenchburg, KY 40322.

Mailing Address: HC-71, Box 1906, Frenchburg, KY 40322

Phone: 606-784-7932. Fax: 606-768-9278.

E-mail: mlawson@paxtv.com
Web Site: http://www.paxtv.com

Technical Facilities: Channel No. 21 (512-518 MHz). Authorized power: 719-kw max. visual. Antenna: 1424-ft above av. terrain, 1290-ft. above ground.

Latitude Longitude 37° 83° 54'

27" 00"

Holds CP for change to 1404-ft above av. terrain, 1252-ft. above ground, 2465-ft. above sea level; lat. 37° 54' 26", long. 83° 38' 001", BPCDT-20040610ABJ.

Note: Latitude and longitude coordinates shown are based on the North American Datum of 1927 (NAD 27) as currently required by the Mass Media Bureau of the FCC.

Ownership: Paxson Communications Corp. (Group Owner).

Began Operation: October 25, 2002. Standard Definition.

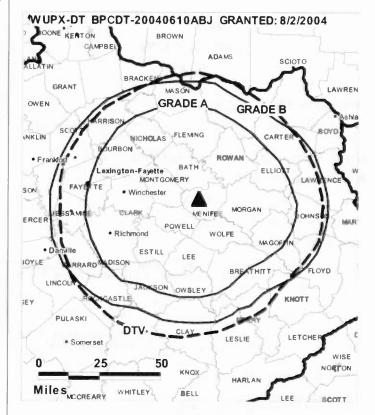
Personnel:

Merv Lawson, General Manager.

Bob Young, Local Sales Manager.

Allen McCarty, Chief Engineer.

Nancy O'Connor, Traffic Manager.



© 2005 Warren Communications News

City of License: Morehead. Station DMA: Lexington, KY. Rank: 64.

WUPX-TV (formerly WAOM)

Ch. 67

Network Service: PAX.

Licensee: Paxson Lexington License Inc., 601 Clearwater Park Rd., West Palm Beach, FL 33401.

Studio: 2166 McCausey Ridge Rd., Frenchburg, KY 40322.

Mailing Address: Box 1906, HC-71, Frenchburg, KY 40322.

Phone: 606-784-7932. Fax: 606-768-9278.

E-mail: mlawson@paxtv.com

Web Site: http://www.paxtv.com

Technical Facilities: Channel No. 67 (788-794 MHz). Authorized power: 5000-kw max. visual. Antenna: 1444-ft above av. terrain, 1325-ft. above ground, 2503-ft. above sea level.

Latitude 37° 54' 27' Longitude 83° 38' 000'

Holds CP for change to 1463-ft above av. terrain, 1310-ft. above ground, 2523-ft. above sea level; lat. 37° 54' 26", long. 83° 38' 001", BPCT-20040610ABK.

Transmitter: McCausey Ridge, Frenchburg.

Digital Facilities: Channel No. 21 (512-518 MHz). Power: 719-kw max. visual. Antenna: 1424-ft above av. terrain, 1290-ft. above ground.

Latitude 37° 54' 27 Longitude 83° 38' 00

FCC Digital File Number: BPCDT-19991020ACE. Granted: August 02, 2004.

Note: Latitude and longitude coordinates shown are based on the North American Datum of 1927 (NAD 27) as currently required by the Mass Media Bureau of the FCC.

Ownership: Paxson Communications Corp. (Group Owner).

Began Operation: June 1, 1998. Sale to present owner by B & C Communications LLC approved by FCC April 27, 2001. Sale to B & C Communications LLC by Garcia Communications approved by FCC December 11, 1997.

Personnel:

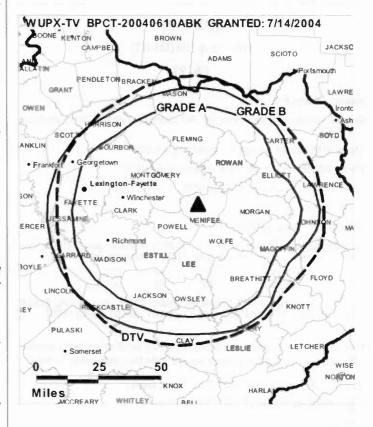
Merv Lawson, General Manager.

Allen McCarty, Chief Engineer.

Bob Young, Local Sales Manager.

Nancy O'Connor, Traffic Manager.

City of License: Morehead. Station DMA: Lexington, KY. Rank: 64.



© 2005 Warren Communications News

Circulation @ 2004 Nielsen. Coverage based on Nielsen study.

GrandTotal	Cable	Non-cable	Total
	TV Households	TV Hous eh olds	TV Households
Estimated Station Totals * Average Weekly Circulation (2004) Average Daily Circulation (2004)	285,190 31,726	34,080 3,504	319,270 35,230 7,551

Station DMA Total	Cable	Non-cable	Total
	TV Households	TV Households	TV Households
Estimated Station Totals * Average Weekly Circulation (2004) Average Daily Circulation (2004)	269,630 30,024	30,120 3,239	299,750 33,263 7,115

Other DMA Total	Cable	Non-cable	Total
	TV Households	TV Households	TV Households
Estimated Station Totals * Average Weekly Circulation (2004) Average Daily Circulation (2004)	15,560 1,702	3,960 265	19,520 1,967 436

^{*}Estimated station totals are sums of the Nielsen TV and Cable TV household estimates for each county in which the station registers viewing of more than 5% as per the Nielsen Survey Methods.

WDKA Ch. 49

Network Service: WBN.

Licensee: WDKA Acquisition Corp., 200 College Place, Suite 118, Norfolk, VA 23510.

Studio: 806 Enterprise St., Cape Girardeau, MO 63701

Mailing Address: 806 Enterprise St., Cape Girardeau, MO 63701.

Phone: 573-334-1223. Fax: 573-334-1208.

E-mail: rblankenship@kbsl.sbgnet.com

Web Site: http://www.wdka49.com

Technical Facilities: Channel No. 49 (680-686 MHz). Authorized power: 2458-kw max. visual. Antenna: 1073-ft above av. terrain, 925-ft. above ground, 1493-ft.

above sea level.

Latitude 88° Longitude 23"

Transmitter: Oak Grove Rd.

Digital Facilitles: Channel No. 50 (686-692 MHz). Power: 1000-kw max. visual. Antenna: 1063-ft above av. terrain, 925-ft. above ground.

Longitude

FCC Digital File Number: BPCDT-19991029ACT. Granted: November 06, 2000.

Note: Latitude and longitude coordinates shown are based on the North American Datum of 1927 (NAD 27) as currently required by the Mass Media Bureau of the FCC.

LMA: Local marketing agreement with KBSI (F), Cape Girardeau, MO.

Ownership: Paul Lucci.

Began Operation: June 5, 1997.

Represented (sales): Millennium Sales & Marketing.

Represented (legal): Fletcher, Heald & Hildreth PLC.

Personnel:

Russell D. Rose, General Manager.

Jennifer Chronister, General Sales Manager.

Wanda Evans, Local Sales Manager.

Jean Graham, National Sales Manager.

Roy Blankenship, Chief Engineer.

Rhonda Margaux, Business Manager.

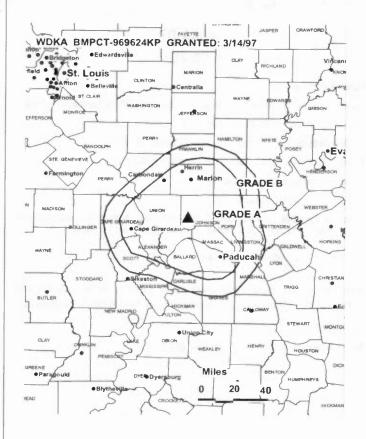
Allan Muster, Program Director.

Chuck Moffet, Promotions Director.

Rob Chronister, Production Director.

John Schreiner, Traffic Manager.

Rates: On request.



© 2005 Warren Communications News

City of License: Paducah.

Station DMA: Paducah, KY-Cape Girardeau-Harrisburg, MO-Mount Vemon, IL.

Rank: 79.

Circulation © 2004 Nielsen. Coverage based on Nielsen study

GrandTotal	Cable	Non-cable	Total
	TV Households	TV Households	TV Households
Estimated Station Totals * Average Weekly Circulation (2004) Average Daily Circulation (2004)	143,980 44,750	134,200 18,626	278,180 63,376 17,838

Station DMA Total	Cable	Non-cable	Total
	TV Households	TV Households	TV Households
Estimated Station Totals * Average Weekly Circulation (2004) Average Daily Circulation (2004)	143,980 44,750	130,800 18,157	274,780 62,907 17,780

Other DMA Total	Cable	Non-cable	Total
	TV Households	TV Households	TV Households
Estimated Station Totals * Average Weekly Circulation (2004) Average Dally Circulation (2004)	0	3,400 469	3,400 469 58

^{*}Estimated station totals are sums of the Nielsen TV and Cable TV household estimates for each county in which the station registers viewing of more than 5% as per the Nielsen Survey Methods

WDKA-DT Ch. 50

Network Service: UPN.

Licensee: WDKA Acquisition Corp., No. 118, 200 College Place, Norfolk, VA 23510.

Studio: 806 Enterprise St., Cape Girardeau, MO 63701.

Mailing Address: 806 Enterprise St., Cape Glrardeau, MO 63701.

Phone: 573-334-1223; 757-624-9742. Fax: 573-334-1208.

E-mail: rblankenship@kbsi.sbgnet.com Web Site: http://www.wdka49.com

Technical Facilities: Channel No. 50 (686-692 MHz). Authorized power: 1000-kw

max. visual. Antenna: 1063-ft above av. terrain, 925-ft. above ground.

Latitude Longitude 37° 88° 23' 56' 42" 23"

Note: Latitude and longitude coordinates shown are based on the North American Datum of 1927 (NAD 27) as currently required by the Mass Media Bureau of the FCC.

Ownership: Paul Lucci.

Began Operation: Station operating; no on-air date.

Represented (sales): Millennium Sales & Marketing.

Personnel:

Russell D. Rose, General Manager.

Jennifer Chronister, General Sales Manager.

Wanda Evans, Local Sales Manager.

Jean Graham, National Sales Manager.

Roy Blankenship, Chief Engineer.

Rhonda Margaux, Business Manager.

Allan Muster, Program Director.

Chuck Moffet, Promotions Director.

Rob Chronister, Production Director.

John Schreiner, Traffic Manager.

City of License: Paducah.

Station DMA: Paducah, KY-Cape Girardeau-Harrisburg, MO-Mount Vernon, IL.

Rank: 79.

Kentucky — Paducah

WPSD-DT Ch. 32

Network Service: NBC.

Licensee: WPSD-TV LLC, 201 S. 4th St., Box 1680, Paducah, KY 42002.

Studio: 100 Television Lane, Paducah, KY 42003.

Mailing Address: Box 1197, Paducah, KY 42002-1197.

Phone: 270-415-1900; 800-497-7388. Fax: 270-715-1995.

E-mail: bevans@wpsdtv.com

Web Site: http://www.wpsdtv.com

Technical Facilities: Channel No. 32 (578-584 MHz), Authorized power: 906-kw max. vlsual. Antenna: 1614-ft above av. terrain, 1608-ft. above ground, 1968-ft. above

sea level.

Latitude Longitude 37°

11'

53"

581

Transmitter: 413 Ogden-Colvin Circle, Kevil.

Note: Latitude and longitude coordinates shown are based on the North American Datum of 1927 (NAD 27) as currently required by the Mass Media Bureau of the FCC.

News Services: NBC News Channel, CNN Newsource, AP.

Ownership: Paxton Media Group Inc. (Group Owner).

Began Operation: February 21, 2002. Operating under Special Temporary Authority at

4.74-kw max. visual.

Represented (sales): Blair Television.

Represented (legal): Covington & Burling.

Represented (engineering): Denny & Associates PC.

Personnel:

Richard Paxton, President & General Manager.

David Jernigan, Vice President, Sales & Programming.

Bob Crosno, Local Sales Manager.

Andrea Underwood, News Director.

Joey Gill, Chief Engineer.

Jeannie Lee, Business Manager.

Cathy Crecelius, Promotion & Public Affairs Manager.

City of License: Paducah.

Station DMA: Paducah, KY-Cape Girardeau-Harrisburg, MO-Mount Vernon, IL.

Rank: 79

WPSD-TV Ch. 6

Network Service: NBC.

Licensee: WPSD-TV LLC, 201 S. 4th St., Box 1680, Paducah, KY 42002.

Studio: 100 Television Lane, Paducah, KY 42003.

Mailing Address: Box 1197, Paducah, KY 42002-1197.

Phone: 270-415-1900; 800-497-7388. Fax: 270-415-1995.

E-mail: bevans@wpsdtv.com

Web Site: http://www.wpsdtv.com

Technical Facilities: Channel No. 6 (82-88 MHz). Authorized power: 100-kw visual, 13.8-kw aural. Antenna: 1585-ft above av. terrain, 1623-ft. above ground, 2000-ft. above sea level

Latitude 37° 11' 31" Longitude 88° 58' 53"

Transmitter: Approx. 23-mi. NW of Paducah near Monkey's Eyebrow.

Digital Facilities: Channel No. 32 (578-584 MHz). Power: 906-kw max. vlsual. Antenna: 1614-ft above av. terrain, 1608-ft. above ground, 1968-ft. above sea level.

Latitude 37° 11' 31" Longitude 88° 58' 53"

FCC Digital File Number: BPCDT-980930KW. Granted: May 02, 2001.

Note: Latitude and longitude coordinates shown are based on the North American Datum of 1927 (NAD 27) as currently required by the Mass Media Bureau of the FCC.

Multichannel TV Sound: Stereo only.

Satellite Earth Stations: Transmitter Harris; Harris, 3-meter; Harris, 6-meter; ADM, 6-meter; Harris receivers.

News Services: NBC News Channel, CNN Newsource, AP.

Ownership: Paxton Media Group Inc. (Group Owner).

Began Operation: May 28, 1957.

Represented (sales): Blair Television.

Represented (legal): Covington & Burling.

Represented (engineering): Denny & Associates PC.

Personnel:

Richard Paxton, President & General Manager.

David Jernigan, Vice President, Sales & Programming.

Bob Crosno, Local Sales Manager.

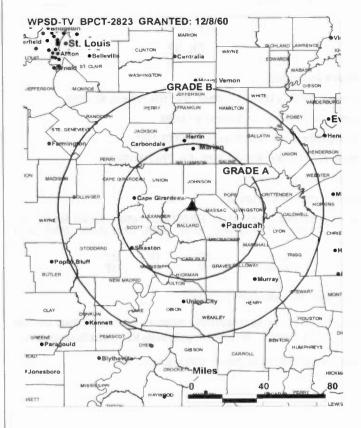
Joey GIII, Chief Engineer.

Andrea Underwood, News Director.

Jeannie Lee, Business Manager.

Cathy Crecelius, Promotion & Public Affairs Manager.

Rates: On request.



© 2005 Warren Communications News

City of License: Paducah.

Average Daily Circulation (2004)

Station DMA: Paducah, KY-Cape Girardeau-Harrisburg, MO-Mount Vemon, IL.

Rank: 79

GrandTotal

Circulation © 2004 Nielsen. Coverage based on Nielsen study.

	I V Mousenoids	IA Monzelloinz	IA Monzenoinz
Estimated Station Totals * Average Weekly Circulation (2004) Average Daily Circulation (2004)	252,990 146,579	210,930 85,024	463,920 231,603 131,803
Station DMA Total	Cable	Non-cable	Total
	TV Households	TV Households	TV Households
Estimated Station Totals * Average Weekly Circulation (2004) Average Daily Circulation (2004)	179,620 125,729	170,490 80,518	350,110 206,247 121,630
Other DMA Total	Cable	Non-cable	Total
	TV Households	TV Households	TV Households
Estimated Station Totals * Average Weekly Circulation (2004)	73,370	40,440	113,810
	20,850	4,506	25,356

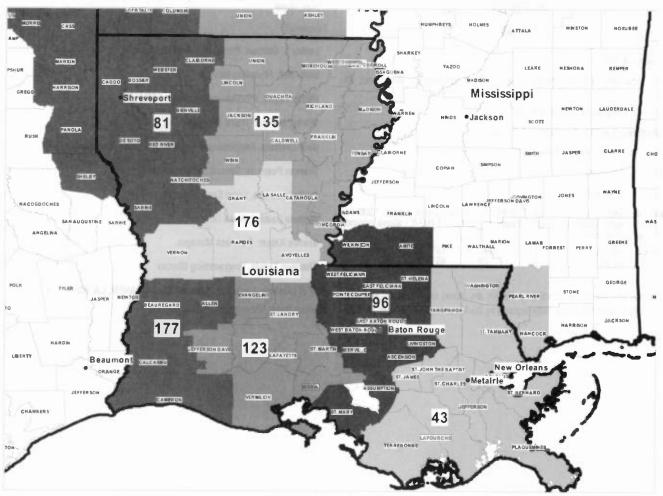
Cable

Non-cable

Total

10,173

^{*}Estimated station totals are sums of the Nielsen TV and Cable TV household estimates for each county in which the station registers viewing of more than 5% as per the Nielsen Survey Methods.



© 2005 Warren Communications	News
------------------------------	------

MARKET	NIELSEN DMA TV HOUSEHOLDS	RANK	MARKET AREA COMMERCIAL STATI
New Orleans, LA	675,760	43	WDSU-DT (43); WDSU (6); WGNO-DT (15); WG WNOL-DT (40); WNOL-TV (38); WPXL-DT ((54); WVUE (8); WWL-DT (36); WWL-TV (4
Shreveport, LA	382,700	81	KMSS-TV (33); KPXJ (21); KSHV (45); KSLA-DT KTBS-DT (28); KTBS-TV (3)
Baton Rouge, LA	306,910	96	WAFB-DT (46); WAFB (9); WBRZ-DT (13); WBR
Lafayette, LA	220,740	123	KADN (15); KATC-DT (28); KATC (3); KLFY-DT
Monroe, LA-El Dorado, AR	176,380	135	KAQY (11); KARD-DT (36); KARD (14); KEJB (4 KNOE-DT (7); KNOE-TV (8); KTVE (10)
Alexandria, LA	94,350	176	KALB-DT (35); KALB-TV (5); KALB-DT (35); KLA
Lake Charles, LA	94,240	177	KPLC-DT (8); KPLC (7); KVHP (29)

Louisiana Digital Station Totals as of December 1, 2004 VHF UHF TOTAL **Commercial Television** 3 17 20

Educational Television 0 5 5 3 22 25

TIONS

/GNO (26); WHNO-DT (21); WHNO (20); [(50); WPXL (49); WUPL-DT (24); WUPL

DT (17); KSLA-TV (12); KTAL-TV (6);

BRZ-TV (2); WGMB (44); WVLA (33)

(56); KLFY-TV (10)

(43); KMCT-DT (38); KMCT-TV (39);

LAX-DT (32); KLAX-TV (31); WNTZ (48)

Louisiana Analog Station Totals as of December 1, 2004

	VHF	UHF	TOTAL
Commercial Television	15	14	29
Educational Television	2	6	8
	17	20	37

Louisiana — Alexandria

KALB-DT

Ch. 35

Network Service: NBC

Grantee: Media General Communications, Inc., 333 E. Franklin St., Richmond, VA

23219.

Studio: 605 Washington St., Alexandria, LA 71301. Mailing Address: Box 951, Alexandria, LA 71309.

Phone: 318-445-2456. Fax: 318-442-7427.

E-mail: listens@kalb.com

Web Site: http://www.kalb.com

Technical Facilities: Channel No. 35 (596-602 MHz). Authorized power: 1000-kw max. visual, aural, Antenna: 1499-ft above av. terrain, 1450-ft. above ground, 1614-ft. above sea level.

002 Latitude Longitude 29' 45'

Note: Latitude and longitude coordinates shown are based on the North American Datum of 1927 (NAD 27) as currently required by the Mass Media Bureau of the FCC.

Ownership: Media General Inc.

Began Operation: May 1, 2002. Operating under Special Temporary Authority at 37-kw max. visual.

Personnel:

Lesley E. Golmon, President & General Manager.

Keith Holt, Marketing Director.

Phillip Taylor, Productions Director.

Mitch Peterson, Traffic Manager.

Gary Coullard, Engineering Director & Operations Manager.

Thomas Pears III, General Sales Manager.

David Lacombe, Local Sales Manager.

Michele Godard, News Director,

Brenda Kaiser, Business Manager.

Shannon Tassin, Programming Director.

City of License: Alexandria. Station DMA: Alexandria, LA. Rank: 176.

KALB-TV Ch. 5

Network Service: NBC

Licensee: Media General Communications, Inc., 333 E. Franklin St., Richmond, VA

23219.

Studio: 605 Washington St., Alexandria, LA 71301. Mailing Address: Box 951, Alexandria, LA 71309 Phone: 318-445-2456. Fax: 318-442-7427.

E-mail: listens@kalb.com Web Site: http://www.kalb.com

Technical Facilities: Channel No. 5 (76-82 MHz). Authorized power: 100-kw visual, 22-kw aural. Antenna: 1590-ft above av. terrain, 1586-ft. above ground, 1749-ft.

above sea level.

Latitude 15 Longitude 45

Transmitter: Forest Hill, LA.

Digital Facilities: Channel No. 35 (596-602 MHz). Power: 1000-kw max. visual, aural. Antenna: 1499-ft above av. terrain, 1450-ft. above ground, 1614-ft. above sea level.

> Latitude Longitude

Note: Latitude and longitude coordinates shown are based on the North American Datum of 1927 (NAD 27) as currently required by the Mass Media Bureau of the FCC.

Multichannel TV Sound: Stereo only.

Satellite Earth Stations: Transmitter Harris; Comtech, 4.2-meter C-band; Harris, 8-meter Ku-band; Harris receivers.

News Services: NBC News Channel, CNN Newsource, AP.

Ownership: Media General Inc. (Group Owner) Began Operation: September 29, 1954

Represented (sales): Blair Television.

Represented (legal): Dow, Lohnes & Albertson PLLC.

Personnel:

Lesley E. Golmon, President & General Manager.

Keith Holt, Marketing Director.

Phillip Taylor, Production Manager.

Mitch Peterson, Traffic Manager.

Gary Coullard, Engineering Director & Operations Manager.

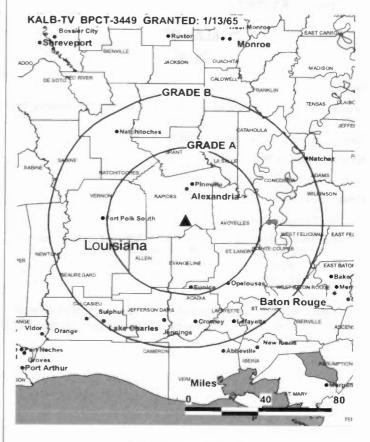
Thomas Pears III, General Sales Manager.

David Lacombe, Local Sales Manager.

Michele Godard, News Director.

Brenda Kaiser, Business Manager.

Shannon Tassin, Programming Director.



© 2005 Warren Communications News

Highest 30 Sec. Rate: \$1200.

City of License: Alexandria. Station DMA: Alexandria, LA. Rank: 176.

Circulation @ 2004 Nielsen. Coverage based on Nielsen study.

GrandTotal	Cable	Non-cable	Total
	TV Households	TV Households	TV Households
Estimated Station Totals * Average Weekly Circulation (2004) Average Daily Circulation (2004)	133,460 85,493	105,170 29,970	238,630 115,463 66,946

Station DMA Total	Cable	Non-cable	Total
	TV Households	TV Households	TV Households
Estimated Station Totals * Average Weekly Circulation (2004) Average Daily Circulation (2004)	61,400 52,264	31,040 17,588	92,440 69,852 47,357

Other DMA Total	Cable	Non-cable	Total
	TV Households	TV Households	TV Households
Estimated Station Totals * Average Weekly Circulation (2004) Average Dally Circulation (2004)	72,060 33,229	74,130 12,382	146,190 45,611 19,589

^{*}Estimated station totals are sums of the Nietsen TV and Cable TV household estimates for each county in which the station registers viewing of more than 5% as per the Nielsen Survey Methods.

KLAX-DT Ch. 32

Network Service: ABC.

Licensee: Pollack/Belz Communication Co., 5118 Park Ave., No. 249, Memphis, TN

38117.

Studio: 1811 England Dr., Alexandria, LA 71303.

Mailing Address: Box 8818, Alexandria, LA 71306.

Phone: 318-473-0031. Fax: 318-442-4646.

E-mail: program@klax-tv.com

Web Site: http://www.klax-tv.com

Technical Facilities: Channel No. 32 (578-584 MHz). Authorized power: 50-kw max.

visual. Antenna: 1093-ft above av. terrain, 1028-ft. above ground.

Latitude Longitude 31° 92° 33'

54" 00"

Note: Latitude and longitude coordinates shown are based on the North American Datum of 1927 (NAD 27) as currently required by the Mass Media Bureau of the FCC. Ownership: Pollack/Belz Broadcasting Co. LLC (Group Owner).

Began Operation: Station operating under Special Temporary Authority; no on-air date

Represented (sales): Blair Television.

Personnel:

Ken Nolan, General Manager.

Frances Yeager, Promotion Director.

Jackie Sanders, Production Manager.

Sharon Smith, Traffic Manager.

Carol Ulmer, Local Sales Manager.

Robert Clark, National Sales Manager.

Wes Fussell, Chief Engineer.

David Carlson, Business Manager.

Vernila Brooks, Program Director.

City of License: Alexandria. Station DMA: Alexandria, LA. Rank: 176.

KLAX-TV Ch. 31

Network Service: ABC

Licensee: Pollack/Belz Communications Co. Inc., 5118 Park Ave., Suite 249, Memphis,

TN 38117

Studio: 1811 England Dr., Alexandria, LA 71303. Mailing Address: Box 8818, Alexandria, LA 71306

Phone: 318-473-0031. Fax: 318-442-4646.

E-mail: program@klax-tv.com Web Site: http://www.klax-tv.com

Technical Facilities: Channel No. 31 (572-578 MHz). Authorized power: 1290-kw max. visual, 130-kw aural. Antenna: 1093-ft above av. terrain, 1027-ft. above

ground, 1253-ft. above sea level.

Latitude Longitude

Transmitter: 1.5-mi. SW of Dry Prong

Digital Facilities: Channel No. 32 (578-584 MHz). Power: 50-kw max. visual. Antenna: 1093-ft above av. terrain, 1028-ft. above ground.

Latitude Longitude

FCC Digital File Number: BPCDT-19991029AET. Granted: May 03, 2001

Note: Latitude and longitude coordinates shown are based on the North American Datum of 1927 (NAD 27) as currently required by the Mass Media Bureau of the FCC.

Satellite Earth Stations: Transmitter RCA; RCA Americom, 4-meter Ku-band; Microdyne, 5-meter C-band; Standard Components, Microdyne receivers.

News Service: AP

Ownership: Pollack/Belz Broadcasting Co. LLC (Group Owner)

Began Operation: March 3, 1983. Sale of station to G. Russell Chambers, et al., approved by FCC December 24, 1986, but not consummated. Sale to present owner by James Richards, Ben Johnson, et al., approved May 13, 1988. Sale to Catamount Broadcasting Group approved by FCC April 5, 1999 but not consummated.

Represented (sales): Blair Television

Represented (legal): Wood & Brinton.

Represented (engineering): Lechman & Johnson Inc.

Personnel:

Ken Nolan, General Manager.

Frances Yeager, Promotion Director.

Jackie Sanders, Production Manager

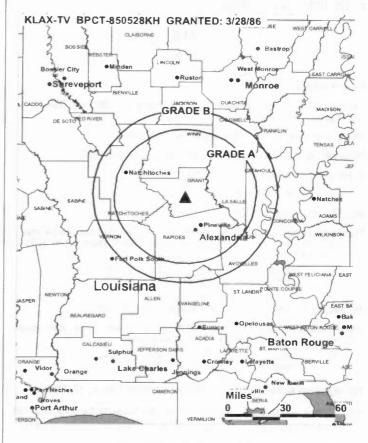
Sharon Smith, Traffic Manager.

Carol Ulmer, Local Sales Manager.

Robert Clark, National Sales Manager.

David L. Carlson, Business Manager.

Wes Fussell, Chief Engineer.



© 2005 Warren Communications News

Vernila Brooks, Program Director.

Highest 30 Sec. Rate: \$600.

City of License: Alexandria, Station DMA: Alexandria, LA. Rank: 176

Circulation © 2004 Nielsen. Coverage based on Nielsen study

GrandTotal	Cable	Non-cable	Total
	TV Households	TV Households	TV Households
Estimated Station Totals * Average Weekly Circulation (2004) Average Daily Circulation (2004)	96,930 42,059	34,130 6,805	131,060 48,864 15,926
Station DMA Total	Cable	Non-cable	Total
	TV Households	TV Households	TV Households
Estimated Station Totals * Average Weekly Circulation (2004) Average Dally Circulation (2004)	61,400 33,148	23,290 5,529	84,690 38,677 13,393
Other DMA Total	Cable	Non-cable	Total
	TV Households	TV Households	TV Households
Estimated Station Totals * Average Weekly Circulation (2004) Average Daily Circulation (2004)	35.530 8,911	10,840 1,276	46,370 10,187 2,533

^{*}Estimated station totals are sums of the Nietsen TV and Cable TV household estimates for each county in which the station registers viewing of more than 5% as per the Nielsen Survey Methods.

WAFB Ch. 9

Network Service: CBS.

Licensee: WAFB License Subsidiary LLC, 201 Monroe St., 20th Floor, RSA Tower, Montgomery, AL 36104.

Studio: 844 Government St., Baton Rouge, LA 70802-6090.

Mailing Address: 844 Government St., Baton Rouge, LA 70802-6090.

Phone: 225-383-9999. Fax: 225-379-7891.

E-mail: nsimonette@wafb.com Web Site: http://www.wafb.com

Technical Facilities: Channel No. 9 (186-192 MHz). Authorized power: 316-kw visual, 57.5-kw aural. Antenna: 1670-ft above av. terrain, 1726-ft. above ground, 1700-ft. above sea level.

Latitude 30° 21' 58' Longitude 91° 12' 47'

Transmitter: E of River Rd. & S of Baton Rouge on Duncan Point.

Digital Facilities: Channel No. 46 (662-668 MHz). Power: 46-kw max. visual. Antenna: 479-ft above av. terrain, 474-ft. above ground.

Latitude 30° 26' 36 Longitude 91° 10' 54

FCC Digital File Number: BPCDT-19991025AEJ. Granted: February 22, 2002.

Note: Latitude and longitude coordinates shown are based on the North American Datum of 1927 (NAD 27) as currently required by the Mass Media Bureau of the FCC.

News Services: UPI, CNN Newsource, CBS Newspath, AP.

Ownership: Raycom Media Inc. (Group Owner).

Began Operation: April 19, 1953. First broadcast on Ch. 28. Shifted to Ch. 9 August 9, 1960 (Television Digest, Vol. 17:7). Sale to Guaranty Broadcasting by WDSU-TV Broadcasting Corp. and associated stockholders approved by FCC January 14, 1964 (Vol. 4:3). Sale to American Farnily Corp. (AFLAC) approved by FCC March 23, 1988. Sale to current owner by AFLAC approved by FCC November 19, 1996. (Vol. 36:34).

Represented (sales): Harrington, Righter & Parsons Inc.

Represented (legal): Covington & Burling.

Represented (engineering): David Steel & Associates Inc.

Personnel:

Nick Simonette, General Manager.

Vicki Kellum, General Sales Manager.

Denise Murrell, Local Sales Manager.

Tommy Dothery, National Sales Manager.

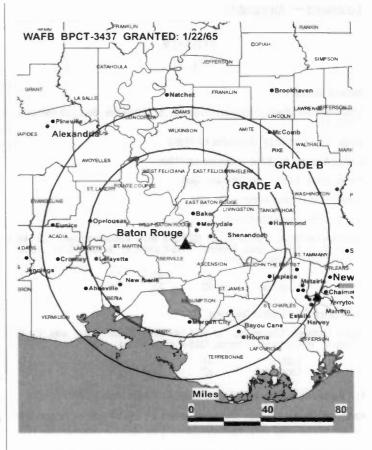
Vicki Zimmerman, News Director.

Dale Russell, Chief Engineer.

Angelle Dunegan, Business Manager.

Kathy Kedroske, Program Coordinator.

Andree Boyd, Promotions Manager.



© 2005 Warren Communications News

Brian Norman, Production Manager.

Paula Moore, Traffic Manager.

Highest 30 Sec. Rate: \$1100.

Average Daily Circulation (2004)

City of License: Baton Rouge. Station DMA: Baton Rouge, LA. Rank: 96

Circulation © 2004 Nielsen. Coverage based on Nielsen study.

GrandTotal	Cable	Non-cable	Total
	TV Households	TV Households	TV Households
Estimated Station Totals * Average Weekly Circulation (2004) Average Daily Circulation (2004)	520,790 272,215	146,120 55,764	666,910 327,979 176,436
Station DMA Total	Cable	Non-cable	Total
	TV Households	TV Households	TV Households
Estimated Station Totals * Average Weekly Circulation (2004) Average Daily Circulation (2004)	226,490 175,293	60,710 43,763	287,200 219,056 137,730
Other DMA Total	Cable	Non-cable	Total
	TV Households	TV Households	TV Households
Estimated Station Totals * Average Weekly Circulation (2004)	294,300	85,410	379,710
	96,922	12,001	108 923

^{*}Estimated station totals are sums of the Nielsen TV and Cable TV household estimates for each county in which the station registers viewing of more than 5% as per the Nielsen Survey Methods.

38,706

WAFB-DT Ch. 46

Network Service: CBS.

Licensee: WAFB License Subsidiary LLC, 201 Monroe St., 20th Floor, RSA Tower, Montgomery, AL 36104.

Studio: 844 Government St., Baton Rouge, LA 70802.

Mailing Address: 844 Government St., Baton Rouge, LA 70802-6090.

Phone: 225-383-9999; 504-383-9999. Fax: 504-379-7891.

E-mail: nsimonette@wafb.com Web Site: http://www.wafb.com

Technical Facilities: Channel No. 46 (662-668 MHz). Authorized power: 46-kw max.

visual. Antenna: 479-ft above av. terrain, 474-ft. above ground.

Latitude Longitude 30°

36° 54°

Note: Latitude and longitude coordinates shown are based on the North American Datum of 1927 (NAD 27) as currently required by the Mass Media Bureau of the FCC.

Ownership: Raycom Media Inc. (Group Owner).

Began Operation: Station operating; no on-air date.

Personnel:

Nick Simonette, General Manager.

Vicki Kellum, General Sales Manager.

Denise Merrell, Local Sales Manager.

Tommy Dothery, National Sales Manager.

Vicki Zimmerman, News Director.

Dale Russell, Chief Engineer.

Angelle Dunegan, Business Manager.

Kathy Kedroske, Programming Coordinator.

Andree Boyd, Promotion Director.

Brian Norman, Production Manager

Paula Moore, Traffic Manager.

City of License: Baton Rouge. Station DMA: Baton Rouge, LA. Rank: 96.

WBRZ-DT Ch. 13

Network Service: ABC

Licensee: Louisiana Television Broadcasting LLC, Box 2906, Baton Rouge, LA 70821

Studio: 1650 Highland Rd., Baton Rouge, LA 70802. Mailing Address: Box 2906, Baton Rouge, LA 70821.

Phone: 225-387-2222. Fax: 225-336-2276.

E-mail: pat@wbrz.com

Web Site: http://www.wbrz.com

Technical Facilities: Channel No. 13 (210-216 MHz). Authorized power: 30-kw visual. Antenna: 1690-ft above av. terrain, 1682-ft. above ground.

Latitude Longitude

30° 91° 171

111

49"

40"

Note: Latitude and longitude coordinates shown are based on the North American Datum of 1927 (NAD 27) as currently required by the Mass Media Bureau of the FCC.

Ownership: Manship Stations (Group Owner).

Began Operation: April 22, 2002. High Definition. Operating under Special Temporary Authority at 30-kw visual

Represented (sales): Blair Television.

Personnel:

Richard F. Manship, President.

Patricia Cheramie, General Manager.

Dan Penny, Sales Manager.

James Daboval III, General Sales Manager.

Russ Kilgore, News Director.

Clyde Pierce, Engineering Director.

Kim Manship, Finance Director.

Denise Akers, Marketing Director.

Raymond Drago, Production Director.

Robert Bernard, Traffic Manager.

Skip Haley, Information Services Director.

Jamie Politz, Human Resources Director.

City of License: Baton Rouge. Station DMA: Baton Rouge, LA. Rank: 96.

WBRZ-TV

Ch. 2

Network Service: ABC.

Licensee: Louisiana Television Broadcasting, Box.2906, Baton Rouge, LA 70821.

Studio: 1650 Highland Rd., Baton Rouge, LA 70802.

Mailing Address: Box 2906, Baton Rouge, LA 70821.

Phone: 225-387-2222. Fax: 225-336-2276.

E-mail: jamie@wbrz.com

Web Site: http://www.theadvocate.com

Technical Facilities: Channel No. 2 (54-60 MHz). Authorized power: 100-kw visual, 15-kw aural. Antenna: 1682-ft above av. terrain, 1724-ft. above ground, 1749-ft. above sea level.

Latitude 30° 17' 49" Longitude 91° 11' 40"

Transmitter: Plaquemine Point.

Digital Facilities: Channel No. 13 (210-216 MHz). Power: 30-kw visual. Antenna: 1690-ft above av. terrain, 1682-ft. above ground.

Latitude 30° 17' 49 Longitude 91° 11' 40

FCC Digital File Number: BPCDT-20001031ABT. Granted: February 08, 2001.

Note: Latitude and longitude coordinates shown are based on the North American Datum of 1927 (NAD 27) as currently required by the Mass Medla Bureau of the FCC.

Satellite Earth Stations: Transmitter RCA; Andrew, 4.5-meter; SatCom, 5.5-meter; Andrew, 7.3-meter; Scientific-Atlanta, 10-meter; Scientific-Atlanta, Microdyne, Avantek receivers.

SNG Mobile Dish: Subcomm RSI, 2.5-meter Ku-band.

News Services: AP, ABC.

Ownership: Manship Stations (Group Owner).

Began Operation: April 14, 1955.

Represented (sales): Blair Television.

Represented (legal): Cohn & Marks.

Personnel:

Richard F. Manship, President.

Patricia L. Cheramie, General Manager.

Dan Penny, Sales Manager.

James Daboval III, General Sales Director.

Russ Kilgore, News Director.

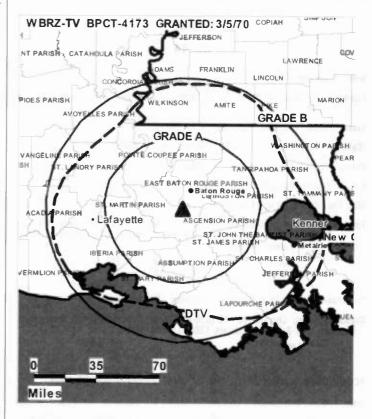
Clyde Pierce, Engineering Director.

Kim Manship, Finance Director.

Denise Akers, Marketing Director.

Raymond J. Drago, Production Director.

Robert Bernard, Traffic Manager.



© 2005 Warren Communications News

Skip Haley, Information Services Director.

Jamie Politz, Human Resources Director.

Rates: On request.

GrandTotal

City of License: Baton Rouge. Station DMA: Baton Rouge, LA. Rank: 96

Circulation © 2004 Nielsen. Coverage based on Nielsen study.

	TV Households	TV Households	TV Households
Estimated Station Totals * Average Weekly Circulation (2004) Average Daily Circulation (2004)	506,190 215,005	117,600 42,437	623,790 257,442 119,968
Station DMA Total	Cable TV Households	Non-cable TV Households	Total TV Households
Estimated Station Totals * Average Weekly Circulation (2004) Average Daily Circulation (2004)	226,490 159,367	60,710 35,153	287,200 194,520 100,904
Other DMA Total	Cable TV Households	Non-cable TV Households	Total TV Households
Estimated Station Totals * Average Weekly Circulation (2004) Average Daily Circulation (2004)	279,700 55,638	56,890 7,284	336,590 62,922 19,064

^{*}Estimated station totals are sums of the Nielsen TV and Cable TV household estimates for each county in which the station registers viewing of more than 5% as per the Nielsen Survey Methods.

WGMB Ch. 44

Network Service: FOX.

Licensee: ComCorp of Baton Rouge License Corp., Box 53708, Lafayette, LA 70505-3708.

Studio: 10000 Perkins Rd., Baton Rouge, LA 70810.

Mailing Address: 10000 Perkins Rd., Baton Rouge, LA 70810.

Phone: 225-769-0044. Fax: 225-769-9462.

E-mail: terry.freeman@fox44.com
Web Site: http://www.fox44.com

Technical Facilities: Channel No. 44 (650-656 MHz). Authorized power: 3870-kw max. visual, 387-kw aural. Antenna: 1398-ft above av. terrain, 1388-ft. above ground, 1401-ft. above sea level.

Latitude 30° 19' 35 Longitude 91° 16' 36

Transmitter: 1.9-mi. W of State Hwy. 1 on Hwy. 1148 near Addis.

Digital Facilities: Channel No. 45 (656-662 MHz), Power: 1000-kw max. visual. Antenna: 1391-ft above av. terrain, 1388-ft. above ground.

Latitude 30° 19' 35 Longitude 91° 16' 36

FCC Digital File Number: BPCDT-19991020ACT. Granted: October 25, 2000.

Note: Latitude and longitude coordinates shown are based on the North American Datum of 1927 (NAD 27) as currently required by the Mass Media Bureau of the FCC.

Satellite Earth Stations: Transmitter Townsend; Comtech, 3.8-meter C-band; Comtech, 5-meter KC-band; Comtech, 5-meter C-band; Anixter, 5-meter C-band; Sony receivers.

Ownership: Communications Corp. of America (Group Owner).

Began Operation: August 11, 1991. Transfer to Apollo Capital Management II Inc. & Thomas R. Galloway Sr. jointly approved by FCC April 16, 2004.

Represented (sales): Millennium Sales & Marketing.

Represented (legal): Skadden, Arps, Slate, Meagher & Flom LLP.

Represented (engineering): Marsand Inc.

Personnel:

Vincent Barresi, General Manager & Program Director.

Lee Stolf, Local Sales Manager.

Terry Freeman, Chief Engineer.

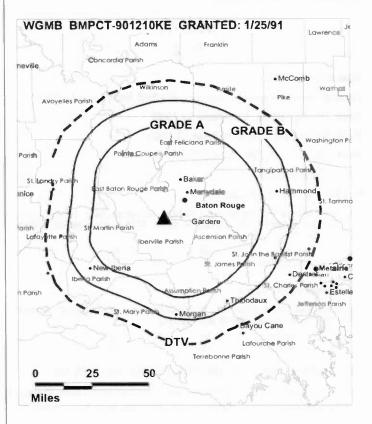
Ursula Glaze, Business Manager.

Cynthia Mars, Program Director.

Robert Blenvenu, Promotions Director.

Vince Lagatutta, Production Manager.

Shannon Guidry, Traffic Manager.



© 2005 Warren Communications News

Highest 30 Sec. Rate: \$900.

City of License: Baton Rouge. Station DMA: Baton Rouge, LA. Rank: 96.

Circulation © 2004 Nielsen. Coverage based on Nielsen study.

GrandTotal	TV Households	TV Households	TV Households
Estimated Station Totals * Average Weekly Circulation (2004) Average Daily Circulation (2004)	232,810 104,089	74,150 23,062	306,960 127,151 47,524
Station DMA Total	Cable TV Households	Non-cable TV Households	Total TV Households
Estimated Station Totals * Average Weekly Circulation (2004) Average Dally Circulation (2004)	226,490 103,672	60,710 22,210	287,200 125,882 47,244
Other DMA Total	Cable TV Households	Non-cable TV Households	Total TV Households
Estimated Station Totals * Average Weekly Circulation (2004) Average Daily Circulation (2004)	6, 32 0 417	13,440 852	19,760 1,269 280

^{*}Estimated station totals are sums of the Nielsen TV and Cable TV household estimates for each county in which the station registers viewing of more than 5% as per the Nielsen Survey Methods.

WVLA Ch. 33

Network Service: NBC

Licensee: Knight Broadcasting of Baton Rouge License, Box 3058, Corp., Lafayette, LA 70502

Studio: 10000 Perkins Rd., Baton Rouge, LA 70810. Mailing Address: Box 82959, Baton Rouge, LA 70884.

Phone: 225-766-3233. Fax: 225-768-9200.

Web Site: http://www.nbc33tv.com

Technical Facilities: Channel No. 33 (584-590 MHz). Authorized power: 5000-kw max. visual, 500-kw aural. Antenna: 1713-ft above av. terrain, 1735-ft. above ground, 1749-ft. above sea level.

> Latitude Longitude

34.61" 36.1"

Transmitter: 1.9-mi. W of Hwy. 1 on Hwy. 1148, Addis.

Digital Facilities: Channel No. 34 (590-596 MHz). Power: 226.5-kw max, visual

Antenna: 1712-ft above av. terrain, 1711-ft. above ground.

Latitude Longitude

191 16

34"

FCC Digital File Number: BPCDT-19991008AAZ, Granted: January 11, 2001.

Note: Latitude and longitude coordinates shown are based on the North American Datum of 1927 (NAD 27) as currently required by the Mass Media Bureau of the FCC.

Multichannel TV Sound: Stereo only.

Satellite Earth Stations: Transmitter Townsend; Harris, 3-meter Ku-band; Microwave Assoc., 5-meter C-band; Microdyne, 7-meter C-band; Harris, 8-meter Ku-band; Microwave Assoc., Microdyne, Harris receivers.

News Services: Skycom, NBC News Channel, AP.

Ownership: White Knight Holdings Inc. (Group Owner)

Began Operation: January 16, 1971

Represented (sales): Continental Television Sales.

Represented (legal): Shaw Pittman.

Personnel:

Dave Brangan, General Manager.

Robert Bienvenu, Promotion & Marketing Director.

Vince Lagattuta, Production Manager.

Carla Hatfield, Research Director.

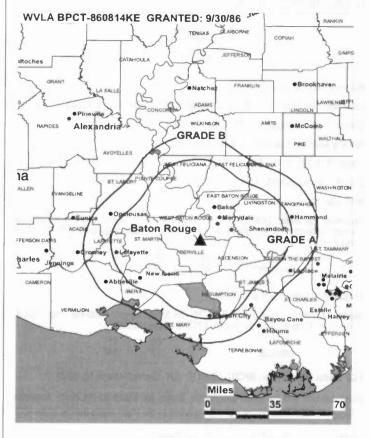
Elaine Harrison, Public Affairs Manager.

Tommy Doherty, National Sales Director.

Fran McRae, Local Sales Director.

Mike Rhodes, News Director

Terry Freeman, Chief Engineer.



© 2005 Warren Communications News

Denise Davidson, Program Director.

Highest 30 Sec. Rate: \$1000.

City of License: Baton Rouge, Station DMA: Baton Rouge, LA, Rank: 96.

Circulation © 2004 Nielsen, Coverage based on Nielsen study.

GrandTotal	Cable	Non-cable	Total
	TV Households	TV Households	TV Households
Estimated Station Totals * Average Weekly Circulation (2004) Average Daily Circulation (2004)	362,890 173,406	115,560 36,690	478,450 210,096 87,991

Station DMA Total	Cable	Non-cable	Total
	TV Households	TV Households	TV Households
Estimated Station Totals * Average Weekly Circulation (2004) Average Daily Circulation (2004)	226,490 134,641	60,710 29,665	287,200 164,306 73,793

Other OMA Total	Cable TV Households	Non-cable TV Households	Total TV Households
Estimated Station Totals * Average Weekly Circulation (2004) Average Daily Circulation (2004)	136,400 38,765	54,850 7,025	191,250 45,790 14,198

^{*}Estimated station totals are sums of the Nielsen TV and Cable TV household estimates for each county in which the station registers viewing of more than 5% as per the Nielsen Survey Methods.

KAQY Ch. 11

Network Service: ABC.

Licensee: Pears Broadcasting Inc., 3100 Sterling Rd., Monroe, LA 71203.

Studio: 3100 Sterlington Rd., Monroe, LA 71203

Mailing Address: Box 4309, Monroe, LA 71211.

Phone: 318-325-3011. Fax: 318-327-7519.

E-mail: jcurried@abc-11.com
Web Site: http://www.abc-11.com

Technical Facilities: Channel No. 11 (198-204 MHz). Authorized power: 316-kw visual. Antenna: 1923-ft above av. terrain, 1788-ft. above ground, 1785-ft. above

sea level.

 $\begin{array}{cccc} \text{Latitude} & 32^{\circ} & 05' & 42" \\ \text{Longitude} & 92^{\circ} & 10' & 34" \end{array}$

Transmitter: 5-ml. WNW of Grayson.

Digital Facilities: Channel No. 57 (728-734 MHz). Power: 1000-kw max. visual. Antenna: 1706-ft above av. terrain, 1715-ft. above ground.

Latitude 32° 05' 42 Longitude 92° 10' 34

FCC Digital File Number: BPCDT-19991101AJY. Granted: March 16, 2000.

Note: Latitude and longitude coordinates shown are based on the North American Datum of 1927 (NAD 27) as currently required by the Mass Media Bureau of the FCC.

Ownership: Pears Broadcasting Inc. (Group Owner).

Began Operation: December 10, 1998. Transfer of control from Thomas G. Pears to Dr. Paul J. Azar Jr. & Charles H. Chatelain approved by FCC February 26, 1999. Transfer of control from Dr. Paul J. Azar Jr. to Charles H. Chatelain approved by FCC June 6, 2001.

Represented (sales): Millennium Sales & Marketing.

Represented (legal): Fletcher, Heald & Hildreth PLC.

Represented (engineering): du Trell, Lundin & Rackley Inc.

Personnel:

Joe Currie, General Manager & National Sales Manager.

Larry Young, Chief Engineer

Larry Clifton, Promotion Director.

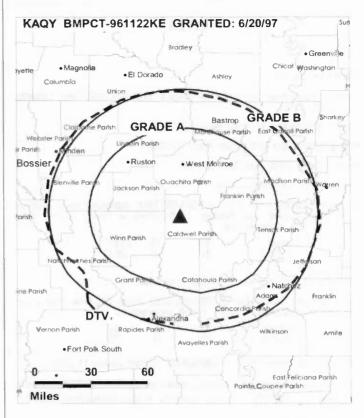
Ooug Ginn, Programming Director.

Donna McDanell, Public Service Manager.

Joan Johnson, Traffic Assistant.

Highest 30 Sec. Rate: \$0.00

City of License: Columbia. Station OMA: Monroe, LA-El Dorado, AR. Rank: 135.



© 2005 Warren Communications News

Circulation © 2004 Nielsen. Coverage based on Nielsen study

GrandTotal	Cable TV Households	Non-cable TV Households	Total TV Households
Estimated Station Totals * Average Weekly Circulation (2004) Average Daily Circulation (2004)	106,010 43,291	75,490 18,481	181,500 61,772 22,127

Station OMA Total	Cable	Non-cable	Total
	TV Households	TV Households	TV Households
Estimated Station Totals * Average Weekly Circulation (2004) Average Daily Circulation (2004)	103,150 42,911	58,630 17,050	161,780 59,961 21,669

Other OMA Total	Cable TV Households	Non-cable TV Households	Total TV Households
Estimated Station Totals * Average Weekly Circulation (2004) Average Daily Circulation (2004)	2,860 380	16,860 1,431	19,720 1,811 458

^{*}Estimated station totals are sums of the Nielsen TV and Cable TV household estimates for each county in which the station registers viewing of more than 5% as per the Nielsen Survey Methods.

KADN Ch. 15

(Operates satellite WNTZ, Natchez)

Network Service: FOX.

Licensee: KADN-15 Inc., 3500 N.W. Evangeline Thruway, Carencro, LA 70520.

Studio: 123 N. Easy St., Lafayette, LA 70503.

Mailing Address: 123 Easy St., Lafayette, LA 70503.

Phone: 337-237-1500. Fax: 337-237-2237.

E-mail: staff@kadn.com

Web Site: http://www.kadn.com

Technical Facilities: Channel No. 15 (476-482 MHz). Authorized power: 2300-kw max, visual, 231-kw aural. Antenna: 1181-ft above av. terraln, 1178-ft. above ground, 1217-ft. above sea level.

Latitude 30° 21' 44 Longitude 92° 12' 53

Transmitter: 3-mi, S of Church Point,

Digital Facilities: Channel No. 16 (482-488 MHz). Power: 800-kw max. visual. Antenna: 1178-ft above av. terrain, 1178-ft. above ground.

Latitude 30° 21' 44' Longitude 92° 12' 53'

FCC Digital File Number: BPCDT-19991101AHD. Granted: May 02, 2001.

Note: Latitude and longitude coordinates shown are based on the North American Datum of 1927 (NAD 27) as currently required by the Mass Media Bureau of the FCC.

Satellite Earth Stations: Transmitter Harris; Scientific-Atlanta, 4.6-meter C-band; KLM, 4.6-meter C-band; Vertex, 5.2-meter Ku-band; Scientific-Atlanta, M/A-Com receivers.

LMA: Local marketing agreement with WGMB (F), Baton Rouge.

Ownership: KADN Broadcasting Inc.

Began Operation: February 27, 1980. Proposed sale to ComCorp of Louisiana License Corp. dlsmissed as defective by FCC September 10, 2004. Sale to ComCorp of Louisiana License Corp. resubmitted September 28, 2004.

Represented (sales): Millennium Sales & Marketing.
Represented (legal): Fletcher, Heald & Hildreth PLC.

Personnel:

Bonnie Roberts, General Manager.

Katie Flash, Promotion Director.

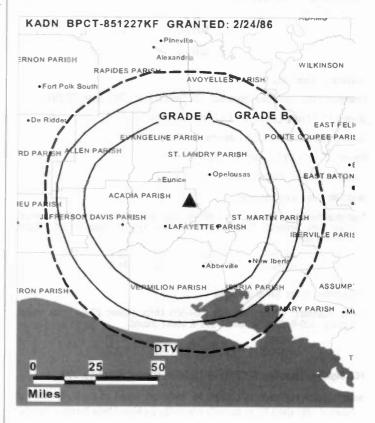
Dwain Thomas, Production Manager.

Lori McCarthy, General Sales Manager.

Tony Guillory, Chief Engineer.

Ben Saunders, Assistant Engineer.

Bridget Gibson, Business Manager & Traffic Manager



© 2005 Warren Communications News

Highest 30 Sec. Rate: \$590

City of License: Lafayette. Station DMA: Lafayette, LA. Rank: 123.

Circulation © 2004 Melsen. Coverage based on Nielsen study.

GrandTotal	Cable TV Households	Non-cable TV Households	Total TV Households
Estimated Station Totals * Average Weekly Circulation (2004) Average Daily Circulation (2004)	174,440 81,101	73,640 27,289	248,080 108,390 40,666
	0.11		

Station DMA Total	Cable	Non-cable	Total
	TV Households	TV Households	TV Households
Estimated Station Totals * Average Weekly Circulation (2004) Average Daily Circulation (2004)	154,730 74,620	61,100 26,016	215,830 100,636 38,109

Other DMA Total	Cable	Non-cable	Total
	TV Households	TV Hõuseholds	TV Households
Estimated Station Totals * Average Weekly Circulation (2004) Average Daily Circulation (2004)	19,710 6,481	12,540 1,273	32,250 7,754 2,557

^{*}Estimated station totals are sums of the Nielsen TV and Cable TV household estimates for each county in which the station registers viewing of more than 5% as per the Nielsen Survey Methods.

KATC Ch. 3

Network Service: ABC.

Licensee: KATC Communications Inc., 134 Columbus St., Charleston, SC 29402.

Studio: 1103 Eraste Landry Rd., Lafayette, LA 70506.

Mailing Address: Box 63333, Lafayette, LA 70596-3333

Phone: 337-235-3333. Fax: 337-235-9363.

E-mail: webmaster@katctv.com Web Site: http://www.katc.com

Technical Facilities: Channel No. 3 (60-66 MHz). Authorized power: 100-kw visual, 20-kw aural. Antenna: 1740-ft above av. terrain, 1793-ft. above ground, 1800-ft.

above sea level.

Latitude 30° 02' 19.1' Longitude 92° 22' 14.9'

Transmitter: 25-ml. SW of city limits.

Digital Facilities: Channel No. 28 (554-560 MHz). Power: 22-kw max. visual. Antenna: 300-ft above av. terrain, 300-ft. above ground.

Latitude 30° 02' 19" Longitude 92° 22' 15"

FCC Digital File Number: BPCDT-19991029ADF. Granted: March 10, 2000.

Note: Latitude and longitude coordinates shown are based on the North American Datum of 1927 (NAD 27) as currently required by the Mass Media Bureau of the FCC.

Satellite Earth Stations: Transmitter Harris; Andrew, 4.5-meter C-band; Scientific-Atlanta, 4.6-meter C-band; Microdyne, 5-meter Ku-band; Andrew, 7.3-meter C-band; Sclentific-Atlanta, Microdyne, Avantek receivers.

News Services: CNN Newsource, AP, ABC NewsOne.

Ownership: Evening Post Publishing Co. (Group Owner).

Began Operation: September 19, 1962. Sale to Loyola University by Acadian TV Corp. approved by FCC April 29, 1982. Sale to ML Media Partners by Loyola University approved by FCC November 28, 1986. Sale to present owner approved by FCC August 2, 1995.

Represented (sales): Continental Television Sales.

Represented (legal): Dow, Lohnes & Albertson PLLC.

Personnel:

Nannette Frye, General Manager.

Tom Poehler, General Sales Manager.

Carol Behrens, Local Sales Manager.

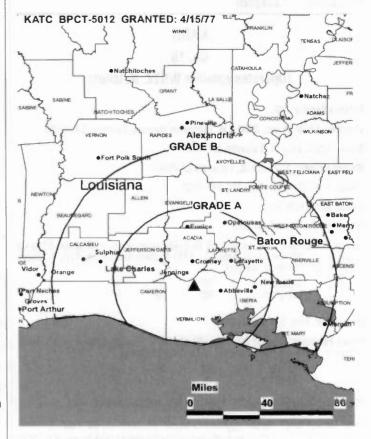
James Warner, News Director.

Patrick O'Brien, Chief Engineer

Artle Richard, Marketing Director.

Mike Falgout, Creative Services Director.

Joy Bernard, Traffic Manager.



© 2005 Warren Communications News

Judi Henderson, Executive Assistant.

Highest 30 Sec. Rate: \$1200.

City of License: Lafayette. Station DMA: Lafayette, LA. Rank: 123.

Circulation © 2004 Nielsen. Coverage based on Nielsen study

GrandTotal	Cable	Non-cable	Total
	TV Households	TV Households	TV Households
Estimated Station Totals * Average Weekly Circulation (2004) Average Daily Circulation (2004)	236,780 128,321	95,810 33,120	332,590 161,441 83,338

Station DMA Total	Cable	Non-cable	Total
	TV Households	TV Households	TV Households
Estimated Station Totals * Average Weekly Circulation (2004) Average Daily Circulation (2004)	154,730 106,167	61,100 28,964	215,830 135,131 73,596

Other DMA Total	Cable	Non-cable	Total
	TV Households	TV Households	TV Households
EstImated Station Totals * Average Weekly Circulation (2004) Average Daily Circulation (2004)	82,050 22,154	34,710 4,156	116,760 26,310 9,742

^{*}Estimated station totals are sums of the Nielsen TV and Cable TV household estimates for each county in which the station registers viewing of more than 5% as per the Nielsen Survey Methods.

Louisiana — Lafayette

KATC-DT Ch. 28

Network Service: ABC.

Licensee: KATC Communications Inc., 134 Columbus St., Charleston, SC 29403.

Studio: 1103 Eraste Landry Rd., Lafayette, LA 70506.

Malling Address: Box 63333, Lafayette, LA 70596-3333.

Phone: 337-235-3333. Fax: 337-235-9363.

E-mail: webmaster@katctv.com; Web Site: http://www.katc.com

Technical Facilities: Channel No. 28 (554-560 MHz). Authorized power: 22-kw max.

visual. Antenna: 300-ft above av. terrain, 300-ft. above ground.

Latitude Longitude 30° 92° 02' 22'

15'

Note: Latitude and longitude coordinates shown are based on the North American

Datum of 1927 (NAD 27) as currently required by the Mass Media Bureau of the FCC.

Ownership: Evening Post Publishing Co. (Group Owner).

Began Operation: Station operating under Special Temporary Authority; no on-air date.

Represented (sales): Continental Television Sales.

Personnel:

Nanette Frye, General Manager.

Tom Poehler, General Sales Manager.

Carol Behrens, Local Sales Manager.

James Warner, News Director.

Patrick O'Brien, Chief Engineer.

Cathy Schexnayder, Business Manager.

Artie Richard, Marketing Director.

Mike Falgout, Creative Services Director.

Joy Bernard, Traffic Manager.

Judi Henderson, Executive Assistant.

City of License: Lafayette. Station DMA: Lafayette, LA. Rank: 123.

Louisiana — Lafayette

KLFY-DT Ch. 56

Network Service: CBS.

Licensee: KLFY LP, 2410 Eraste Landry, Box 90665, Lafayette, LA 70509

Studio: 1808 Eraste Landry, Lafayette, LA 70506.

Mailing Address: Box 90665, Lafayette, LA 70509.

Phone: 337-981-4823. Fax: 337-984-8323.

E-mail: news@klfy.com

Web Site: http://www.klfy.com

Technical Facilities: Channel No. 56 (722-728 MHz). Authorized power: 1000-kw max. visual. Antenna: 1663-ft above av. terrain, 1668-ft. above ground, 1695-ft.

191

19"

above sea level.

Latitude 30° Longitude 92°

Transmitter: 3413 Phillips Rd., Branch.

Note: Latitude and longitude coordinates shown are based on the North American Datum of 1927 (NAD 27) as currently required by the Mass Media Bureau of the FCC. Ownership: Young Broadcasting Inc. (Group Owner).

Began Operation: April 25, 2002. High Definition.

Represented (sales): Adam Young Inc.

Represented (legal): Wiley, Rein & Fielding.

Represented (engineering): Cohen, Dippell & Everist PC.

Personnel:

Mike Barras, President & General Manager.

Sally Thompson, Marketing & Promotion Director.

Sandra Compeaux, Station & Business Manager.

Spencer Bienvenu, General & Local Sales Manager.

C J Hoyt, News Director.

Rodney Evans, Chief Engineer.

Carolyn Chrepien, Program Director & Traffic Manager.

City of License: Lafayette. Station DMA: Lafayette, LA. Rank: 123.

KLFY-TV Ch. 10

Network Service: CBS.

Licensee: KLFY LP, 599 Lexington Ave., 47th Floor, New York, NY 10022

Studio: 1808 Eraste Landry Rd., Lafayette, LA 70506

Mailing Address: Box 90665, Lafayette, LA 70509.

Phone: 337-981-4823. Fax: 337-984-8323.

E-mail: news@klfy.com
Web Site: http://www.klfy.com

Technical Facilities: Channel No. 10 (192-198 MHz). Authorized power: 309-kw visual, 45.7-kw aural. Antenna: 1729-ft above av. terraln, 1775-ft. above ground,

1762-ft. above sea level.

Latitude 30° 19' 19" Longitude 92° 16' 59"

Transmitter: 2-mi. S of Branch.

Digital Facilities: Channel No. 56 (722-728 MHz). Power: 1000-kw max. visual. Antenna: 1663-ft above av. terrain, 1668-ft. above ground, 1695-ft. above sea level.

Latitude 30° 19' 19' Longitude 92° 16' 59"

FCC Digital File Number: BPCDT-990217KE. Granted: October 29, 1999.

Note: Latitude and longitude coordinates shown are based on the North American Datum of 1927 (NAD 27) as currently required by the Mass Media Bureau of the FCC.

Multichannel TV Sound: Stereo only

Satellite Earth Stations: Transmitter Harris; Scientific-Atlanta, 3-meter Ku-band; EASI, 4.3-meter KC-band; Scientific-Atlanta, 4.5-meter Ku-band; Scientific-Atlanta, 4.5-meter C-band; Scientific-Atlanta, 7.2-meter C-band; Scientific-Atlanta, M/A-Com, EASI, Cyclesat receivers.

News Service: AP.

Ownership: Young Broadcasting Inc. (Group Owner).

Began Operation: June 3, 1955. Sale to Texoma Broadcasting Inc. (KWTX) by Camillia Broadcasting Co. Inc., Paul H. DeClouet and associates approved by FCC January 27, 1965 (Television Digest, Vol. 4:48, 5:6). Transfer of control to individual stockholders of KWTX Broadcasting Co., which held 80%, approved by FCC January 22, 1968. Sale to KLFY-TV Ltd. Partnership by Texoma Broadcasts Inc. approved by FCC 1986. Sale to present owner by M. N. Bostick, et al., approved by FCC February 3, 1988.

Represented (sales): Adam Young Inc.

Represented (legal): Wiley, Rein & Fielding.

Personnel:

Michael Barras, President & General Manager.

Sally Thompson, Marketing & Promotion Director.

Sandra Campeaux, Station & Business Manager.

Spencer Blenvenu, General & Local Sales Manager

C J Hoyt, News Director

Rodney Evans, Chief Engineer.



© 2005 Warren Communications News

Carolyn Chrepien, Program Director & Traffic Manager.

Highest 30 Sec. Rate: \$775.

Average Weekly Circulation (2004) Average Daily Circulation (2004)

City of License: Lafayette. Station DMA: Lafayette, LA. Rank: 123.

Circulation © 2004 Nielsen. Coverage based on Nielsen study.

Grand I otal	TV Households	Non-cable TV Households	Total TV Households
Estimated Station Totals * Average Weekly Circulation (2004) Average Daily Circulation (2004)	304,980 201,932	122,250 57,887	427,230 259,819 145,113
Station DMA Total	Cable TV Households	Non-cable TV Households	Total TV Households
Estimated Station Totals * Average Weekly Circulation (2004) Average Daily Circulation (2004)	154,730 123,569	61,100 45,793	215,830 169,362 106,948
Other DMA Total	Cable TV Households	Non-cable TV Households	Total TV Households
Estimated Station Totals *	150,250	61,150	211,400

^{*}Estimated station totals are sums of the Nielsen TV and Cable TV household estimates for each county in which the station registers viewing of more than 5% as per the Nielsen Survey Methods.

78.363

12,094

90,457 38,165

KPLC (formerly KPLC-TV) Ch. 7

Network Service: NBC.

Licensee: LibCo Inc., 639 Isbell Rd., Suite 390, Reno, NV 89509.

Studio: 320 Division St., Lake Charles, LA 70601

Mailing Address: Box 1490, Lake Charles, LA 70602-1490.

Phone: 337-439-9071. Fax: 337-437-7600.

E-mail: jserra@kplctv.com

Web Site: http://www.kplctv.com

Technical Facilities: Channel No. 7 (174-180 MHz). Authorized power: 295-kw visual, 55-kw aural. Antenna: 1480-ft above av. terrain, 1519-ft. above ground, 1549-ft. above sea level.

Latitude 30° 23' 43" Longitude 93° 00' 08"

Holds CP for change to 316-kw visual, 1480-ft above av. terrain, 1476-ft. above ground, 1506-ft. above sea level; lat. 30° 23' 46", long. 93° 000' 003", BPCT-20021002AAR.

Transmitter: Near Fenton,

Digital Facilities: Channel No. 7 (174-180 MHz). Power: 20-kw visual. Antenna: 1480-ft above av. terrain, 1476-ft. above ground, 1506-ft. above sea level.

Latitude 30° 23' 46 Longitude 93° 00' 03

FCC Digital File Number: BMPCDT-20000501ADP. Granted: April 11, 2003.

Note: Latitude and longitude coordinates shown are based on the North American Datum of 1927 (NAD 27) as currently required by the Mass Media Bureau of the FCC.

Satellite Earth Stations: Transmitter Harris; Harris, 3-meter Ku-band; Harris, 3-meter C-band; Comtech, 7-meter KC-band; Harris, 10-meter Ku-band; Omni, Harris receivers.

News Service: AP

Ownership: Cosmos Broadcasting Corp. (Group Owner)

Began Operation: September 29, 1954. Sale to present owner by Channel Communications approved by FCC November 13, 1986 (Television Digest, Vol. 26:39). Sale to Channel Communications by G. Russell Chambers approved by FCC March 31, 1986. Sale to G. Russell Chambers by Calcasleu TV & Radlo Inc. approved by FCC February 18, 1971. Sale to Calcasieu by T. B. Lanford & L. M. Sepaugh Sr. & Jr. approved by FCC June 30, 1964 (Vol. 4:18, 27).

Represented (sales): Harrington, Righter & Parsons Inc.

Represented (legal): Dow, Lohnes & Albertson PLLC.

Personnel:

James D. Serra, Vice President & General Manager.

Tim Bourgeois, Creative Services & Promotion Director.

Mari Wilson, Production Manager & Public Service Director.

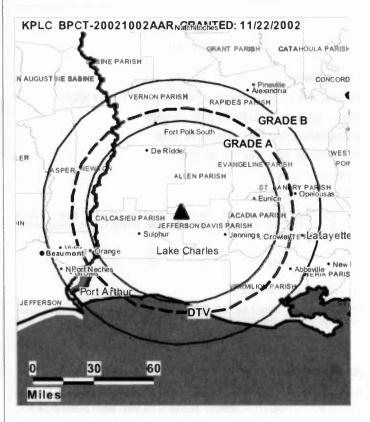
Bridget Courtney, Traffic Manager.

Dianna Mayo, Operations Manager,

Jim Reardon, General Sales Manager.

Bob Dowden, Local Sales Manager.

Ralph Caudill, National Sales Manager.



© 2005 Warren Communications News

Janelle McDonald, Interim News Director.

John Scott, Chief Engineer.

Sandra Thompson, Business Manager.

Robin Daugereau, Program & Marketing Director

Rates: On request.

City of License: Lake Charles. Station DMA: Lake Charles, LA. Rank: 177.

Circulation © 2004 Nielsen. Coverage based on Nielsen study

GrandTotal	Cable TV Households	Non-cable TV Households	Total TV Households
Estimated Station Totals * Average Weekly Circulation (2004) Average Daily Circulation (2004)	194,180 105,893	89,300 33,607	283,480 139,500 75,253
Station DMA Total	Cable	Non-cable	Total

Station DMA Total	Cable	Non-cable	Total
	TV Households	TV Households	TV Households
Estimated Station Totals * Average Weekly Circulation (2004) Average Daily Circulation (2004)	63,280 55,274	29,750 18,827	93,030 74,101 50,101

Other DMA Total	Cable TV Households	Non-cable TV Households	Total TV Households
Estimated Station Totals * Average Weekly Circulation (2004) Average Daily Circulation (2004)	130,900 50,619	59,550 14,780	190,450 65,399 25,152

^{*}Estimated station totals are sums of the Nielsen TV and Cable TV household estimates for each county in which the station registers viewing of more than 5% as per the Nielsen Survey Methods.

KPLC-DT Ch. 8

Network Service: NBC.

Licensee: LibCo Inc., 639 Isbell Rd., Suite 390, Reno, NV 89509.

Studio: 320 Division St., Lake Charles, LA 70601.

Mailing Address: Box 1490, Lake Charles, LA 70602.

Phone: 337-439-9071. Fax: 337-437-7600.

E-mail: jserra@kplctv.com

Web Site: http://www.kplctv.com

Technical Facilities: Channel No. 7 (174-180 MHz). Authorized power: 20-kw visual. Antenna: 1480-ft above av. terrain, 1476-ft. above ground, 1506-ft. above sea level.

Latitude 30° 23' 46" Longitude 93° 00' 03"

Note: Latitude and longitude coordinates shown are based on the North American Datum of 1927 (NAD 27) as currently required by the Mass Media Bureau of the FCC.

Ownership: Cosmos Broadcasting Corp. (Group Owner).

Began Operation: May 1, 2003. Standard Definition. under Special Temporary Authority at 3,4-kw max. visual.

Personnel:

James D. Serra, Vice President & General Manager.

Tim Bourgeois, Creative Services & Promotion Director.

Mari Wilson, Production Manager & Public Service Director.

Bridget Courtney, Traffic Manager.

Diana Mayo, Operations Manager.

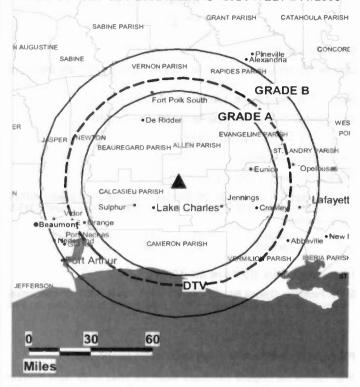
Robin Daugereau, Programming & Marketing Director.

Jim Reardon, General Sales Manager.

Bob Dowden, Local Sales Manager.

Ralph Caudill, National Sales Manager

KPLC-DT BMPCDT-20021002AAU GRANTED: 4/11/2003



© 2005 Warren Communications News

Janelle McDonald, Interim News Director.

John Scott, Chief Engineer.

Sandra Thompson, Business Manager.

City of License: Lake Charles. Station DMA: Lake Charles, LA. Rank: 177.

KVHP Ch. 29

Network Service: FOX

Licensee: National Communications Inc., 129 W. Prien Lake Rd., Lake Charles, LA 70601

Studio: 129 W. Prien Lake Rd., Lake Charles, LA 70601

Mailing Address: 129 W. Prien Lake Rd., Lake Charles, LA 70601

Phone: 337-474-1316. Fax: 337-474-9028.

E-mail: mbonnot@watchfox.com Web Site: http://www.watchfox.com

Technical Facilities: Channel No. 29 (560-566 MHz). Authorized power: 2507-kw max. visual. Antenna: 1293-ft above av. terrain, 1289-ft. above ground, 1319-ft.

above sea level

Latitude Longitude 30°

171

26" 35"

Transmitter: State Rte. 379, 5.9-mi. NW of Edgerly.

Digital Facilities: Channel No. 30 (566-572 MHz). Power: 1000-kw max. visual. Antenna: 1060-ft above av. terrain, 1030-ft. abové ground, 1033-ft. above sea level.

Longitude

309 939 17 34

26" 35"

FCC Digital File Number: BPCDT-990714LD. Granted: May 02, 2001.

Note: Latitude and longitude coordinates shown are based on the North American Datum of 1927 (NAD 27) as currently required by the Mass Media Bureau of the FCC.

Ownership: National Communications Inc. (Group Owner).

Began Operation: January 18, 1983. Sale to Herschell Hardesty & J. W. DiGiglia by Hugh Van Eaton approved by FCC March 3, 1984. Sale to Marvin Gorman Ministries Inc. from receivership approved by FCC July 16, 1986. Sale to KVHP-TV Partners approved by FCC March 12, 1987. Sale to present owner approved by FCC October 3, 1996

Represented (sales): Seltel Inc.

Represented (legal): Baraff, Koerner & Olender PC.

Personnel:

Madeleine Bonnot, General Manager.

Marty Myers, Promotion Director.

Leonard Brown, Operations & Production Manager.

Ken Smith, General & Regional Sales Manager.

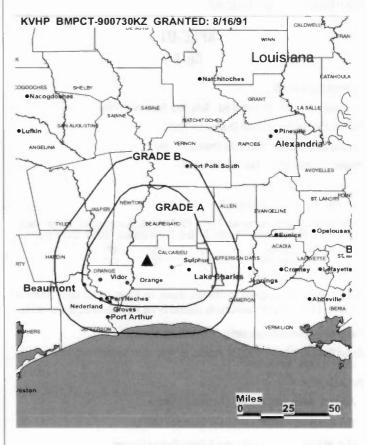
Mary Stephens, National Sales Manager.

John Korbel, News Director.

Bret Thibodeaux, Chief Engineer.

Dianna Thibodeaux, Business Manager.

Tara Hardesty, Program Director



© 2005 Warren Communications News

Highest 30 Sec. Rate: \$450

City of License: Lake Charles. Station DMA: Lake Charles, LA. Rank: 177.

Circulation © 2004 Nielsen. Coverage based on Nielsen study

GrandTotal	Cable	Non-cable	Total
	TV Households	TV Households	TV Households
Estimated Station Totals * Average Weekly Circulation (2004) Average Daily Circulation (2004)	118,490 38,273	76,530 14,003	195,020 52,276 18,462
Station DMA Total	Cable	Non-cable	Total
	TV Households	TV Households	TV Households
Estimated Station Totals * Average Weekly Circulation (2004) Average Daily Circulation (2004)	63,280 32,460	29,750 7,731	93,030 40,191 14,906
Other DMA Total	Cable	Non-cable	Total
	TV Households	TV Households	TV Households
Estimated Station Totals * Average Weekly Circulation (2004) Average Daily Circulation (2004)	55,210 5,813	46,780 6,272	101,990 12,085 3,556

^{*}Estimated station totals are sums of the Melsen TV and Cable TV household estimates for each county in which the station registers viewing of more than 5% as per the Nielsen Survey Methods.

KPXJ-DT Ch. 21

Network Service: UPN.

Licensee: Minden Television Corp., 180 Prominade Ave., Shreveport, LA 71115.

Studio: 312 E. Kings Hwy., Shreveport, LA 71104.

Mailing Address: 312 E. Kings Hwy., Shreveport, LA 71104.

Phone: 318-861-5800. Fax: 318-862-9430.

E-mail: gsirven@ktbs.com

Web Site: http://www.upn-21.com

Technical Facilities: Channel No. 21 (512-518 MHz). Authorized power: 3020-kw max. visual. Antenna: 469-ft above av. terrain, 466-ft. above ground, 679-ft. above

sea level.

Latitude 32° 44' 40' Longitude 93° 22' 54'

Holds CP for change to 1000-kw max. visual, 1647-ft above av. terrain, 1601-ft. above ground, 1850-ft. above sea level; lat. 32° 41' 008", long. 93° 56' 000", BPCDT-20040518ABZ.

 $\label{transmitter: 0.5-mi. from intersection of State Hwy. 7 \& Parish Rd. 18 at a bearing of 60 degrees T.$

Note: Latitude and longitude coordinates shown are based on the North American Datum of 1927 (NAD 27) as currently required by the Mass Media Bureau of the FCC.

Ownership: Lauren B. Wray (Group Owner)

Began Operation: August 31, 1998. as WPXO. Sale to present owner by Paxson Communications Corp approved by FCC April 14, 2004. Proposed sale to River Cities Broadcasting LLC dismissed by FCC October 21, 2003. Received authorization from FCC to convert to digital format June 14, 2004.

Represented (legal): Garvey Schubert Barer.

Represented (sales): Continental Television Sales.

Represented (engineering): D. C. Williams PE.

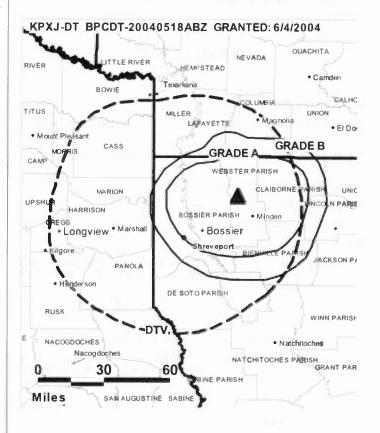
Personnel:

Jan Elkins, News Director,

Lauren Wray, President & General Manager.

Joe Todaro, Promotion Director.

Ron Thoma, Production Manager.



© 2005 Warren Communications News

Judy Miller, Local Sales Manager.

George Sirvin, National Sales Manager.

Valerie Cosby, Regional Sales Manager.

Dale Cassidy, Chief Engineer.

Carol Lowery, Business & Traffic Manager.

Rates: On request.

City of License: Minden. Station DMA: Shreveport, LA. Rank: 81.

KTVE (formerly KRVV) Ch. 10

Network Service: NBC

Licensee: GOCOM-Ouachita License LLC, 7621 Little Ave., Suite 506, Charlotte, NC 28226.

Studios: 400 W. Main St., El Dorado, AR 71730; 200 Pavilian Rd., West Monroe, LA 71292.

Mailing Address: Box 4339, Monroe, LA 71203. Phone: 870-862-6651. Fax: 318-322-9718.

E-mail: lydiag@region10.com

Web Site: http://www.region10.com

Technical Facilities: Channel No. 10 (192-198 MHz). Authorized power: 316-kw visual, 63.1-kw aural. Antenna: 2000-ft above av. terrain, 1980-ft. above ground, 2106-ft. above sea level.

Latitude 33° 04' 41' Longitude 92° 13' 40.6'

Transmitter: 0.5-mi. S of Bolding, on Missouri Pacific RR spur.

Digital Facilities: Channel No. 27 (548-554 MHz). Power: 822.8-kw max. visual. Antenna: 1909-ft above av. terrain, 1883-ft. above ground, 2008-ft. above sea level.

Latitude 33° 04' 41" Longitude 92° 13' 41"

FCC Digital File Number: BPCDT-19991101ALF. Granted: June 20, 2002.

Note: Latitude and longitude coordinates shown are based on the North American Datum of 1927 (NAD 27) as currently required by the Mass Media Bureau of the FCC.

Multichannel TV Sound: Stereo only.

Satellite Earth Stations: Transmitter Harris; Harris, 3-meter C-band; Harris, 3.5-meter Ku-band; Harris, 7-meter Ku-band; Satcom Technologies, 8.3-meter C-band; Microdyne, Harris receivers.

News Service: AP.

Ownership: GOCOM Holdings LLC (Group Owner).

Began Operation: December 18, 1955. Merger with Grapevine Communications Inc. approved by FCC November 1, 1999. Sale to GOCOM Communications LLC by Gocom Broadcasting Corp. approved by FCC July 11, 1997 (Television Digest, Vol. 37:37). Sale to Gocom Broadcasting Corp. by Gray Communications Systems approved by FCC June 21, 1996. Sale to Gray Communications Systems by Fuqua National Inc. approved by FCC December 4, 1967. Sale to Fuqua by William Slmon and WVET-TV approved by FCC November 29, 1963 (Vol. 3:49) Transfer of 32% from Simon to WVET-TV approved by FCC September 8, 1960 (Vol. 16:34). Sale to William Simon (52%) and WVET-TV (48%) by co-equal owners Dr. Joe F. Rushton, W. C. Blewster Jr. & W. M. Bigley approved by FCC July 6, 1960 (Vol. 16:25, 28).

Represented (sales): Continental Television Sales

Represented (legal): Cohn & Marks.

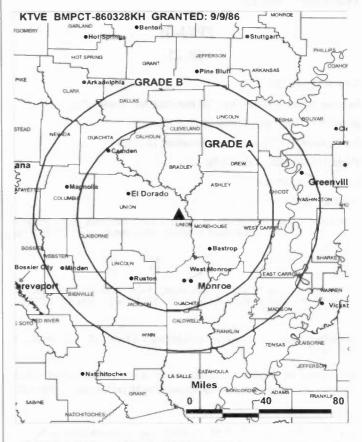
Personnel:

Lydia Guillory, Vice President & General Manager.

Esther Phillips, Promotion Director.

Tami Roberson, Traffic Manager.

JD Hammonds, Operations & Production Manager



© 2005 Warren Communications News

Chris Tingles, General Sales Manager

Tony Tagavore, News Director.

Joe Holland, Chief Engineer.

Betty Smith, Business Director.

City of License: El Dorado, AR. Station DMA: Monroe, LA-El Dorado, AR. Rank: 135.

Circulation © 2004 Nielsen. Coverage based on Nielsen study.

GrandTotal	Cable	Non-cable	Total
	TV Households	TV Households	TV Households
Estimated Station Totals * Average Weekly Circulation (2004) Average Daily Circulation (2004)	14 3 ,400 78,549	89,430 30,436	232,830 108,985 54,359

Station DMA Total	Cable	Non-cable	Total
	TV Households	TV Households	TV Households
Estimated Station Totals * Average Weekly Circulation (2004) Average Daily Circulation (2004)	95,810 65,732	57,230 24,318	153,040 90,050 47,456

-	Other DMA Total	Cable TV Households	Non-cable TV Households	Total TV Households
	Estimated Statlon Totals * Average Weekly Circulation (2004) Average Daily Circulation (2004)	47,590 12,817	32,200 6,118	79,790 18,935 6,903

^{*}Estimated station totals are sums of the Nielsen TV and Cable TV household estimates for each county in which the station registers viewing of more than 5% as per the Nielsen Survey Methods.

Louisiana — Monroe-West Monroe

KNOE-DT

Ch. 7

Network Service: CBS.

Grantee: NOE Corp. LLC, 1400 Oliver Rd., Monroe, LA 71201.

Studio: 1400 Oliver Rd., Monroe, LA 71201. Mailing Address: Box 4067, Monroe, LA 71211. Phone: 318-388-8888. Fax: 318-388-0070.

E-mail: jharkins@knoe.com Web Site: http://www.knoe.com

Technical Facilities: Channel No. 7 (174-180 MHz). Authorized power: 5-kw vlsual.

Antenna: 1699-ft above av. terrain, 1716-ft, above ground.

Latitude Longitude 32°

111

50"

Requests modification of CP for change to 17-kw visual, 1699-ft above av. terrain, 1716-ft. above ground, 1778-ft. above sea level; BMPCDT-20040927AEU.

Note: Latitude and longitude coordinates shown are based on the North American Datum of 1927 (NAD 27) as currently required by the Mass Media Bureau of the FCC.

Ownership: Noe Corp. LLC (Group Owner).

Began Operation: April 12, 2002. Standard Definition. Operating under Special Temporary Authority at 1-kw max. visual.

Represented (sales): Blair Television.

Personnel:

Roy Frostenson, General Manager & Program Director.

Bill Elliott, Promotion & Marketing Director.

Vickie Morris, Traffic Manager.

Laura Z. Roberts, Personnel Director,

Eddie Rayner, Operations & Production Manager.

John Matherne, General & Local Sales Manager.

Andrew Potz, News Director.

Jerry Harkins, Chief Engineer.

Dennis Baker, Business Manager,

City of License: Monroe, Station DMA: Monroe, LA-El Dorado, AR. Rank: 135.

Louisiana - Monroe-West Monroe

KNOE-TV Ch. 8

Network Service: CBS.

Licensee: NOE Corp. LLC, Box 4067, Monroe, LA 71211.

Studio: 1400 Oliver Rd., Monroe, LA 71201.

Mailing Address: Box 4067, Monroe, LA 71211.

Phone: 318-388-8888. Fax: 318-388-0070.

E-mail: jharkins@knoe.com Web Site: http://www.knoe.com

Technical Facilities: Channel No. 8 (180-186 MHz). Authorized power: 316-kw visual, 62,5-kw aural. Antenna: 1989-ft above av. terrain, 1919-ft. above ground, 1981-ft. above sea level.

Latitude 32° 11' 50" Longitude 92° 04' 14"

Transmitter: 232 KNOE tower, Riverton.

Digital Facilities: Channel No. 7 (174-180 MHz). Power: 5-kw visual. Antenna: 1699-ft above av. terrain, 1716-ft. above ground.

Latitude 32° 11' 50" Longitude 92° 04' 14"

FCC Digital File Number: BPCDT-20001024ABE. Granted: February 08, 2001.

Note: Latitude and longitude coordinates shown are based on the North American Datum of 1927 (NAD 27) as currently required by the Mass Media Bureau of the FCC.

Satellite Earth Stations: Transmitter Harris; Scientific-Atlanta, 3.7-meter C-band; RCA, 3.7-meter Ku-band; Simulsat, 7-meter C-band; Scientific-Atlanta, 7-meter C-band; Pinzone, Harris receivers.

AM Affiliate: KNOE, 5-kw, 540 kHz.

FM Affiliate: KNOE-FM, 100-kw, 101.9 MHz (No. 270), 1670-ft.

SNG Mobile Dish: BMS.

News Services: Fox NewsEdge, Potomac News Service, National Weather Service,

Colorgraphics, CNN Newsource, CBS Newspath, AP.

Ownership: Noe Corp. LLC (Group Owner). Began Dperation: September 27, 1953.

Represented (sales): Blair Television.

Represented (legal): Cohn & Marks.

Personnel:

Roy Frostenson, General Manager.

Bill Elliott, Promotion & Marketing Director.

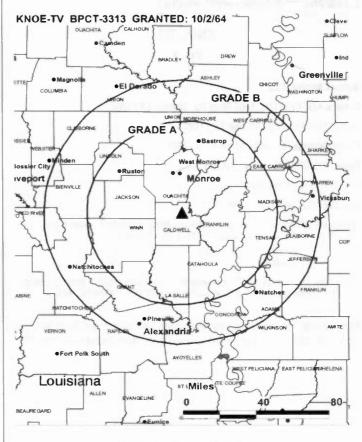
Vickie Morris, Traffic Manager.

Laura Z. Roberts, Personnel Director.

Eddie Rayner, Operations & Production Manager.

John Matherne, General & Local Sales Manager.

Andrew Potz, News Director.



© 2005 Warren Communications News

Jerry Harkins, Chief Engineer.

Denis Baker, Business Manager.

City of License: Monroe. Station DMA: Monroe, LA-El Dorado, AR. Rank: 135.

Circulation © 2004 Nielsen. Coverage based on Nielsen study.

GrandTotal	Cable	Non-cable	Total
	TV Households	TV Households	TV Households
Estimated Station Totals * Average Weekly Circulation (2004) Average Daily Circulation (2004)	122,470 94,825	114,390 44,832	236,860 139,657 83,872
Station DMA Total	Cable	Non-cable	Total
	TV Households	TV Households	TV Households
Estimated Station Totals * Average Weekly Circulation (2004) Average Daily Circulation (2004)	103,150 84,747	62,970 37,538	166,120 122,285 76,572
Other DMA Total	Cable	Non-cable	Total
	TV Households	TV Households	TV Households
Estimated Station Totals * Average Weekly Circulation (2004) Average Daily Circulation (2004)	19,320 10,078	51,420 7,294	70,740 17,372 7,300

^{*}Estimated station totals are sums of the Nielsen TV and Cable TV household estimates for each county in which the station registers viewing of more than 5% as per the Nielsen Survey Methods.

WDSU Ch. 6

Network Service: NBC

Licensee: Hearst-Argyle Television Inc., 888 7th Ave., New York, NY 10106.

Studio: 846 Howard Ave., New Orleans, LA 70113.

Mailing Address: 846 Howard Ave., New Orleans, LA 70113

Phone: 504-679-0600. Fax: 504-679-0745.

E-mail: mgranger@wdsu.com Web Site: http://www.wdsu.com

Technical Facilities: Channel No. 6 (82-88 MHz). Authorized power: 95.5-kw visual, 19.5-kw aural. Antenna: 932-ft above av. terrain, 968-ft. above ground, 971-ft. above sea level

01

Latitude Longitude 28.5"

Transmitter: 221 E. Josephine St., Chalmette.

Digital Facilities: Channel No. 43 (644-650 MHz). Power: 1000-kw max. visual. Antenna: 754-ft above av. terrain, 751-ft. above ground.

> Latitude Longitude

FCC Digital File Number: BMPCDT-20010130ABB. Granted: October 05, 2001

Note: Latitude and longitude coordinates shown are based on the North American Datum of 1927 (NAD 27) as currently required by the Mass Media Bureau of the FCC.

Multichannel TV Sound: Stereo and separate audio program.

Satellite Earth Stations: Transmitter Larcan; Harris, 3.5-meter Ku-band; Andrew, 3.5-meter Ku-band; Scientific-Atlanta, 7-meter C-band; Andrew, 7-meter KC-band; Harris, 8-meter Ku-band; Scientific-Atlanta, Harris receivers.

News Services: NBC News Channel, CNN Newsource, AP

Ownership: Hearst-Argyle Television Inc. (Group Owner)

Began Operation: December 18, 1948. Sale to Cosmos Broadcasting by Royal Street Corp. approved by FCC November 29, 1972 (Television Digest, Vol. 12:15, 49). Sale to Pulitzer Publishing Co. approved by FCC September 22, 1989 (Vol. 29:31, 34, 35). Sale to present owner approved by FCC November 24, 1998 (Vol. 38:22, 48).

Represented (sales): Eagle Television Sales.

Personnel:

Mason Granger, President & General Manager.

Frank Ratermann, General Sales Manager

Giovanna Savorgnan, Local Sales Manager.

Jason Ferguson, National Sales Manager,

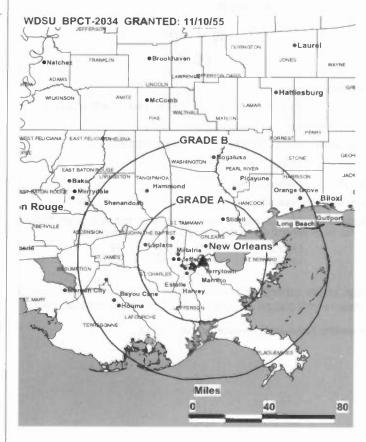
Margaret Cordes, News Director.

Chet Guillot, Chief Engineer.

Suzanne Starr, Business Manager.

Karne Cuevas, Program Coordinator.

Randy Foulds, Promotions & Creative Services Director.



© 2005 Warren Communications News

William Johnson, Research Director

Pat Doherty, Traffic Manager

Rates: On request.

City of License: New Orleans, Station DMA: New Orleans, LA. Rank: 43.

Circulation © 2004 Nielsen, Coverage based on Nielsen study

GrandTotal	Cable	Non-cable	Total
	TV Households	TV Households	TV Households
Estimated Station Totals * Average Weekly Circulation (2004) Average Daily Circulation (2004)	662,820 417,986	167,020 95,272	829,840 513,258 257,473
Station DMA Total	Cable	Non-cable	Total
	TV Households	TV Households	TV Households
Estimated Station Totals * Average Weekly Circulation (2004) Average Daily Circulation (2004)	520,860 368,847	144,330 93,683	665,190 462,530 239,088
Other DMA Total	Cable	Non-cable	Total
	TV Households	TV Households	TV Househo.ds
Estimated Station Totals * Average Weekly Circulation (2004) Average Dally Circulation (2004)	141,960 49,139	22,690 1,589	164,650 50,728 18,385

^{*}Estimated station totals are sums of the Nielsen TV and Cable TV household estimates for each county in which the station registers viewing of more than 5% as per the Nielsen Survey Methods.

WDSU-DT Ch. 43

Network Service: NBC.

Grantee: New Orleans Hearst-Argyle Inc., 846 Howard Ave., New Orleans, LA 70113.

Studio: 846 Howard Ave., New Orleans, LA 70113.

Mailing Address: 846 Howard Ave., New Orleans, LA 70113.

Phone: 504-679-0600. Fax: 504-675-0745.

E-mail: mgranger@wdsu.com Web Site: http://www.wdsu.com

Technical Facilities: Channel No. 43 (644-650 MHz). Authorized power: 1000-kw max. visual. Antenna: 754-ft above av. terrain, 751-ft. above ground.

Latitude Longitude 29°

Note: Latitude and longitude coordinates shown are based on the North American Datum of 1927 (NAD 27) as currently required by the Mass Media Bureau of the FCC.

Ownership: Hearst-Argyle Television Inc. (Group Owner).

Represented (sales): Eagle Television Sales.

Personnel:

Mason Granger, President & General Manager.

Frank Ratermann, General Sales Manager.

Giovanna Savorgnan, Local Sales Manager

Jason Ferguson, National Sales Manager.

Margaret Cordes, News Director.

Chet Guillot, Chief Engineer.

Suzanne Starr, Business Manager.

Karen Cuevas, Program Coordinator.

Randy Foulds, Promotions & Creative Services Director.

William Johnson, Research Director.

Pat Doherty, Traffic Manager.

City of License: New Orleans. Station DMA: New Orleans, LA. Rank: 43.

WGNO Ch. 26

Network Service: ABC.

Licensee: WGNO Inc., 2 Canal St., Suite 2800, New Orleans, LA 70130.

Studios: 2 Canal St., Suite 2800, New Orleans, LA 70130; 1400 Poydras St., Suite 745, New Orleans, LA 70112.

Mailing Address: 2 Canal St., Suite 2800, New Orleans, LA 70130.

Phone: 504-525-3838. Fax: 504-569-0908.

E-mail: wgno-tv@tribune.com

Web Site: http://www.abc26.com

Technical Facilitles: Channel No. 26 (542-548 MHz). Authorized power: 2690-kw max, & 1100-kw horizontal visual, 269-kw & 111-kw horizontal aural. Antenna: 1010-ft above av. terrain, 1049-ft. above ground, 1049-ft. above sea level.

Latitude 29° 58' 55" Longitude 89° 56' 58"

Holds CP for change to 3020-kw visual, 312-ft above av. terrain, 1015-ft. above ground, 1015-ft. above sea level; lat. 29° 58' 57", long. 89° 56' 58", BPCT-20021007AAR

Transmitter: Paris Rd. & Bayou Bienvenue, New Orleans.

Digital Facilities: Channel No. 15 (476-482 MHz), Power: 8700-kw max. visual. Antenna: 1014-ft above av. terrain, 1014-ft. above ground, 1014-ft. above sea level.

Latitude 29° 58' 57' Longitude 89° 56' 58

FCC Digital File Number: BPCDT-19990901AAE. Granted: June 05, 2002.

Note: Latitude and longitude coordinates shown are based on the North American Datum of 1927 (NAD 27) as currently required by the Mass Media Bureau of the FCC.

Satellite Earth Stations: Vertex, 5-meter Ku-band; Simulsat, 7-meter C-band; Sclentific-Atlanta, Harris receivers.

Ownership: Tribune Broadcasting Co. (Group Owner).

Began Operation: October 14, 1967. Sale to Tribune Broadcasting Co. by General Medla Corp. approved by FCC July 22, 1983. Sale to General Media by Seymour Smith, et al., approved June 30, 1978. Previous sale by Receiver in Bankruptcy approved by FCC December 29, 1971. Statlon was originally owned by David W. Wagenvoord, et al.

Represented (sales): TeleRep Inc.

Represented (legal): Sidley & Austin.

Represented (engineering): Edward F. Lorentz & Associates.

Personnel:

Larry Delia, Vice President & General Manager.

Beth Stiles, General Sales Manager.

John Cruse, Local Sales Manager.

Linda Anderson, National Sales Manager.

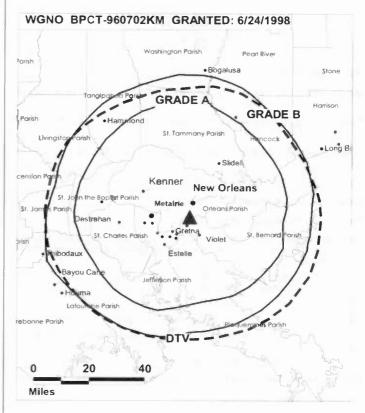
Pat LaBroyere, Regional Sales Manager.

Bob Noonan, News Director.

Steve Zanolini, Chief Engineer.

Patricia Buchert, Controller & Chief Financial Officer.

Claudia Bell, Program Director.



© 2005 Warren Communications News

Elizabeth Whitaker, Promotion Director.

Tracy Roskens, Production Manager.

Jordy Luft, Research Director.

Pat Aymani, Traffic Manager.

Highest 30 Sec. Rate: \$1500.

City of License: New Orleans. Station DMA: New Orleans, LA. Rank: 43.

Circulation © 2004 Nielsen. Coverage based on Nielsen study

GrandTotal	Cable	Non-cable	Total
	TV Households	TV Households	TV Households
Estimated Station Totals * Average Weekly Circulation (2004) Average Daily Circulation (2004)	602,940 284,160	146,520 69,436	749,460 353,596 128,26 1
Station DMA Total	Cable	Non-cable	Total
	TV Households	TV Households	TV Households
Estimated Station Totals * Average Weekly Circulation (2004) Average Daily Circulation (2004)	520,860 268,175	144,330 69,309	665,190 337,484 124,610
Other DMA Total	Cable	Non-cable	Total
	TV Households	TV Households	TV Households
Estimated Station Totals * Average Weekly Circulation (2004) Average Daily Circulation (2004)	82,080 15,985	2,190 127	84,27 0 16,112 3,651

^{*}Estimated station totals are sums of the Nielsen TV and Cable TV household estimates for each county in which the station registers viewing of more than 5% as per the Nielsen Survey Methods.

WGNO-DT Ch. 15

Network Service: ABC.

Grantee: WGNO Inc., 2 Canal St., World Trade Center, Suite 2800, New Orleans, LA 70130.

Studios: 2 Canal St., World Trade Center, Suite 2800, New Orleans, LA 70130; 1400 Poydras St., Suite 745, New Orleans, LA 70112.

Mailing Address: 2 Canal St., World Trade Center, Suite 2800, New Orleans, LA 70130.

Phone: 504-525-3838. Fax: 504-569-0908.

E-mail: wgno-tv@tribune.com
Web Site: http://www.abc26.com

Technical Facilities: Channel No. 15 (476-482 MHz). Authorized power: 8700-kw max. visual. Antenna: 1014-ft above av. terrain, 1014-ft. above ground, 1014-ft.

above sea level.

Latitude 29° 58' 57" Longitude 89° 56' 58"

Note: Latitude and longitude coordinates shown are based on the North American Datum of 1927 (NAD 27) as currently required by the Mass Media Bureau of the FCC.

Ownership: Tribune Broadcasting Co. (Group Owner).

Began Operation: Station operating under Special Temporary Authority; no on-air date

Represented (sales): TeleRep Inc.

Personnel:

Larry Delia, Vice President & General Manager.

Beth Stiles, General Sales Manager.

John Cruse, Local Sales Manager.

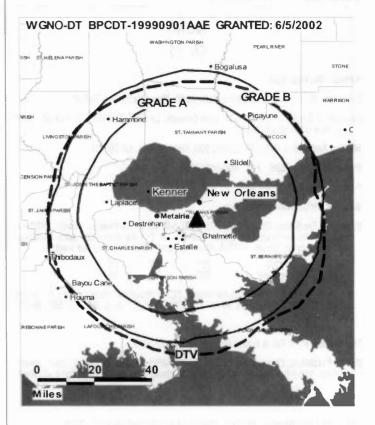
Linda Anderson, National Sales Manager.

Pat LaBroyere, Regional Sales Manager.

Steve Zanolini, Chief Engineer.

Paula Buchert, Controller & Chief Financial Officer.

Claudia Bell, Program Director.



© 2005 Warren Communications News

Elizabeth Whitaker, Promotion Director.

Tracy Roskens, Production Manager.

Jordy Luft, Research Director.

Pat Aymani, Traffic Manager.

City of License: New Orleans. Station DMA: New Orleans, LA. Rank: 43.

WHNO Ch. 20

Network Service: IND

Licensee: LeSea Broadcasting Corp., Box 12, South Bend, IN 46624.

Studio: 1100 S. Jefferson Davis Pkwy., New Orleans, LA 70125.

Mailing Address: 1100 S. Jefferson Davis Pkwy., New Orleans, LA 70125

Phone: 504-822-1920. Fax: 504-822-2060.

E-mail: pbeene@lesea.com Web Site: http://www.whno.com

Technical Facilities: Channel No. 20 (506-512 MHz). Authorized power: 3720-kw max, visual. Antenna: 899-ft above av. terrain, 902-ft. above ground, 902-ft. above

sea level.

Latitude Longitude 90° 29"

Holds CP for change to 5000-kw max. visual, 902-ft above av. terrain; BMPCT-

960702KE.

Transmitter: 3210 Old Behrman Hwy.

Digital Facilities: Channel No. 21 (512-518 MHz). Power: 300-kw max. visual. Antenna: 833-ft above av. terrain, 837-ft. above ground.

Longitude 90°

FCC Digital File Number: BMPCDT-20011213AAC. Granted: January 03, 2002.

Note: Latitude and longitude coordinates shown are based on the North American Datum of 1927 (NAD 27) as currently required by the Mass Media Bureau of the FCC.

Satellite Earth Stations: Transmitter Harris; Comtech, 3.8-meter KC-band; AFC, 5-meter C-band; Scientific-Atlanta, DX Communications receivers.

Ownership: LeSea Broadcasting Corp. (Group Owner).

Began Operation: October 20, 1994.

Represented (legal): Gardner, Carton & Douglas.

Personnel:

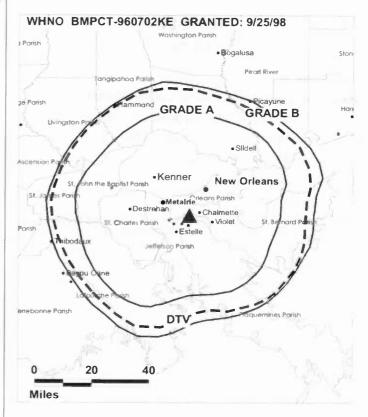
Pamela J. Beene, General Manager & General Sales Manager.

Eugene Johnson, Production Manager.

Shilanda Becnel, Traffic Manager.

Highest 30 Sec. Rate: \$125.

City of License: New Orleans. Station DMA: New Orleans, LA. Rank: 43.



© 2005 Warren Communications News

Circulation © 2004 Nielsen. Coverage based on Nielsen study

GrandTot a l	Cable	Non-cable	Total
	TV Households	TV Households	TV Households
Estimated Station Totals * Average Weekly Circulation (2004) Average Daily Circulation (2004)	337,190 21,489	88,340 13,829	425,530 35,318 11,363

Station DMA Total	Cable	Non-cable	Total
	TV Households	TV Households	TV Households
Estimated Station Totals * Average Weekly Circulation (2004) Average Daily Circulation (2004)	337,190 21,489	88,340 13,829	425,530 35,318 11,363

^{*}Estimated station totals are sums of the Nielsen TV and Cable TV household estimates for each county in which the station registers viewing of more than 5% as per the Nielsen Survey Methods.

WHNO-DT Ch. 21

Network Service: IND.

Licensee: LeSea Broadcasting Corp., Box 12, South Bend, IN 46624.

Studio: 1100 S. Jefferson Davis Pkwy., New Orleans, LA 70125.

Mailing Address: 1100 S. Jefferson Davis Pkwy., New Orleans, LA 70125.

Phone: 507-822-1920. Fax: 504-822-2060.

E-mail: pbeene@lesea.com

Web Site: http://www.whno.com

Technical Facilities: Channel No. 21 (512-518 MHz). Authorized power: 300-kw max. visual. Antenna: 833-ft above av. terrain, 837-ft. above ground.

Latitude Longitude

29"

Note: Latitude and longitude coordinates shown are based on the North American Datum of 1927 (NAD 27) as currently required by the Mass Media Bureau of the FCC.

Ownership: LeSea Broadcasting Corp. (Group Owner).

Began Operation: April 30, 2003. Standard Definition. Operating under Special Temporary Authority at 5.5-kw max. visual.

Represented (legal): John Fiorini.

Represented (engineering): Doug Garlinger.

Personnel:

Pam Beene, General Manager & General Sales Manager.

Eugene Johnson, Production Manager.

Shilanda Becnel, Traffic Manager.

City of License: New Orleans. Station DMA: New Orleans, LA. Rank: 43.

WNOL-DT Ch. 40

Network Service: WBN.

Grantee: Tribune Broadcasting Co., 435 N. Michigan Ave., Chicago, IL 60611.

Studio: 1400 Poydays St., Suite 745, New Orleans, LA 70112.

Mailing Address: 1400 Poydays St., Suite 745, New Orleans, LA 70112-5100.

Phone: 504-525-3838. Fax: 504-569-0908.

E-mail: cdoran@trlbune.com
Web Site: http://www.wb38.com/

Technical Facilities: Channel No. 40 (626-632 MHz). Authorized power: 660-kw max. vlsual. Antenna: 1014-ft above av. terrain, 1015-ft. above ground, 1015-ft. above

sea level.

Latitude 29° 58' 57' Longitude 89° 56' 58'

Note: Latitude and longitude coordinates shown are based on the North American Datum of 1927 (NAD 27) as currently required by the Mass Media Bureau of the FCC.

Ownership: Tribune Broadcasting Co. (Group Owner).

Began Operation: Station operating under Special Temporary Authority; no on-air date Personnel:

Larry Della, General Manager.

Beth Stiles, General Sales Manager.

John Cruse, Local Sales Manager.

Linda Anderson, National Sales Manager.

Pat LeBroyere, Regional Sales Manager.

Steve Zanolini, Chief Engineer.

Patti Butchert, Business Manager.

Tracy Roskens, Production Manager.

Claudia Bell, Program Director.

WNOL-DT BMPCDT-20021107AAV GRANTED: 4/16/2003



© 2005 Warren Communications News

Elizabeth Whitaker, Promotion Director.

Jordi Luft, Research Director.

Pat Aymanl, Traffic Manager.

City of License: New Orleans. Station DMA: New Orleans, LA. Rank: 43.

WNOL^tTV Ch. 38

Network Service: WBN.

Licensee: Tribune Broadcasting Co., 435 N. Michigan Ave., Chicago, IL 60611.

Studio: 1400 Poydras St., Sulte 745, New Orleans, LA 70112.

Mailing Address: 1400 Poydras St., Suite 745, New Orleans, LA 70112.

Phone: 504-525-3838. Fax: 504-569-0908.

E-mail: cdoran@tribune.com

Web Site: http://www.wnol.com/

Technical Facilities: Channel No. 38 (614-620 MHz). Authorized power: 5000-kw max. visual, 500-kw aural. Antenna: 1019-ft above av. terraln, 1018-ft. above ground, 1019-ft. above sea level.

Latitude 29° 58' 41' Longitude 89° 56' 26'

Holds CP for change to 2880-kw max. visual, 1014-ft above av. terrain, 1015-ft. above ground, 1015-ft. above sea level; lat. 29° 58' 57", long. 89° 56' 58", BPCT-20021007AAS.

Transmitter: 0.37-mi. SE of intersection of Rte. 47 & St. Bernard Parish boundary, Chalmette.

Digital Facilities: Channel No. 40 (626-632 MHz). Power: 660-kw max. vlsual. Antenna: 1014-ft above av. terrain, 1015-ft. above ground, 1015-ft. above sea level.

Latitude 29° 58' 57' Longitude 89° 56' 58'

FCC Digital File Number: BPCDT-19991015ABK. Granted: April 16, 2003.

Note: Latitude and longitude coordinates shown are based on the North American Datum of 1927 (NAD 27) as currently required by the Mass Media Bureau of the FCC.

Multichannel TV Sound: Stereo only

Satellite Earth Station: Transmitter RCA; Simulsat, 7-meter; M/A-Com, Harris receivers.

Ownership: Tribune Broadcasting Co. (Group Owner).

Began Operation: March 25, 1984. Sale to TVX Broadcast Group by Channel 38 Assoc. Inc. approved by FCC February 28, 1986 (Television Digest, Vol. 25:50). Sale to Quincy Jones Broadcasting approved by FCC November 17, 1989. Sale to Qwest Broadcasting LLC approved by FCC December 13, 1995 (Vol. 34:47; 35:51). Sale to present owner by Qwest Broadcasting LLC approved by FCC January 12, 2000 (Vol. 39:46; 40:7).

Represented (sales): MMT Sales Inc

Personnel

Larry C. Della, Vice President & General Manager.

Beths Stiles, General Sales Manager.

John Cruse, Local Sales Manager.

Linda Anderson, National Sales Manager.

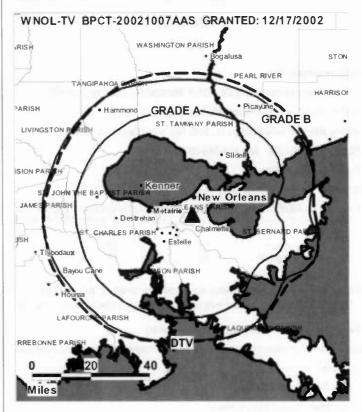
Pat LeBroyere, Regional Sales Manager.

Steve Zanolini, Chief Engineer.

Patti Butchert, Business Manager.

Claudia Bell, Program Director.

Elizabeth Whitaker, Promotion Director.



© 2005 Warren Communications News

Tracy Roskens, Production Manager.

Jordi Luft, Research Director.

Pat Aymani, Traffic Manager.

Rates: On request.

City of License: New Orleans. Station DMA: New Orleans, LA. Rank: 43.

Circulation © 2004 Nielsen. Coverage based on Nielsen study

GrandTotal	Cable	Non-cable	Total
	TV Households	TV Households	TV Households
Estimated Station Totals * Average Weekly Circulation (2004) Average Daily Circulation (2004)	545,840 188,353	143,620 60,259	689,460 248,612 88,893
Station OMA Total	Cable	Non-cable	Total
	TV Households	TV Households	TV Households
Estimated Station Totals * Average Weekly Circulation (2004) Average Dally Circulation (2004)	520,860 186,479	143,620 60,259	664,480 246,738 88,570
Other OMA Total	Cable	Non-cable	Total
	TV Households	TV Households	TV Households
Estimated Station Totals * Average Weekly Circulation (2004) Average Daily Circulation (2004)	24,980 1,874	0	24,980 1,874 323

^{*}Estimated station totals are sums of the Nielsen TV and Cable TV household estimates for each county In which the station registers viewing of more than 5% as per the Nielsen Survey Methods.

WPXL Ch. 49

Network Service: PAX.

Licensee: Flinn Broadcasting Corp., 188 S. Bellevue, Suite 222, Memphis, TN 38104.

Studio: 846 Howard Ave., New Orleans, LA 70113.

Mailing Address: 3900 Veterans Blvd., Suite 202, Metalrie, LA 70002.

Phone: 504-679-0600. Fax: 504-679-0745.

E-mail: amijenkins@pax.net
Web Site: http://www.pax.net

Technical Facilities: Channel No. 49 (680-686 MHz). Authorized power: 5000-kw max. visual, aural. Antenna: 945-ft above av. terrain, 948-ft. above ground, 948-ft.

above sea level.

Latitude 29° 55' 11' 29' 001' 29'

Transmitter:

Digital Facilities: Channel No. 50 (686-692 MHz). Power: 1000-kw visual, aural. Antenna: 892-ft above av. terrain, 895-ft. above ground, 895-ft. above sea level.

Latitude 29° 55' 11 Longitude 90° 001' 29

FCC Digital File Number: BPCDT-19990915ATF. Granted: January 11, 2001.

Note: Latitude and longitude coordinates shown are based on the North American Datum of 1927 (NAD 27) as currently required by the Mass Media Bureau of the FCC.

Ownership: Flinn Broadcasting Corp. (Group Owner).

Began Operation: March 19, 1989. Left alr Spring 1990. Resumed operation under current ownership May 25, 1994.

Represented (legal): Pepper & Corazzini LLP.

Represented (engineering): du Treil, Lundin & Rackley Inc.

Personnel:

Jim Tapley, Sales Assistant & Promotion Director.

Ami Jenkins, Business Manager.

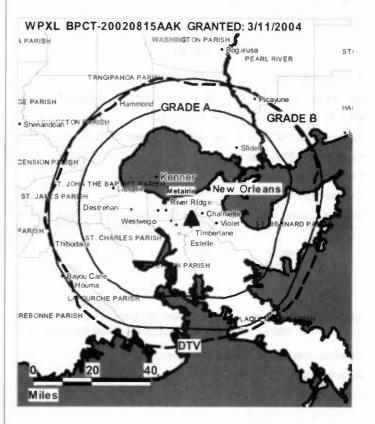
Ernie Harvey, Chief Engineer.

Joy Maurice, Traffic Manager.

Lynn Long, Sales Manager.

Rates: On request.

City of License: New Orleans, Station DMA: New Orleans, LA. Rank: 43.



© 2005 Warren Communications News

Circulation © 2004 Nielsen. Coverage based on Nielsen study.

GrandTotal	Cable	Non-cable	Total
	TV Households	TV Households	TV Households
Estimated Station Totals * Average Weekly Circulation (2004) Average Daily Circulation (2004)	524,140 60,233	111,210 22,403	635,350 82,636 22,625
Station DMA Total	Cable	Non-cable	Total
	TV Households	TV Households	TV Households
Estimated Station Totals * Average Weekly Circulation (2004) Average Daily Circulation (2004)	520,860 59,602	111,210 22,403	632,070 82,005 22,556
Other DMA Total	Cable	Non-cable	Total
	TV Households	TV Households	TV Households
Estimated Station Totals * Average Weekly Circulation (2004) Average Daily Circulation (2004)	3,280 631	0	3,280 631 69

^{*}Estimated station totals are sums of the Nielsen TV and Cable TV household estimates for each county in which the station registers viewing of more than 5% as per the Nielsen Survey Methods.

WPXL-DT Ch. 50

Network Service: PAX.

Licensee: Finn Broadcasting Corp., 188 S. Bellevue, Suite 222, Memphis, TN 38104.

WPXL-DT: 846 Howard Ave., New Orleans, LA 70113.

Mailing Address: 3900 Veterans Blvd., Suite 202, Metalrie, LA 70002.

Phone: 504-679-0600. Fax: 504-679-0745.

E-mail: amijenkins@pax.net Web Site: http://www.pax.net

Technical Facilities: Channel No. 50 (686-692 MHz). Authorized power: 1000-kw visual, aural. Antenna: 892-ft above av. terrain, 895-ft. above ground, 895-ft. above

sea level.

Latitude 29° 55' 11 Longitude 90° 001' 29

Note: Latitude and longitude coordinates shown are based on the North American Datum of 1927 (NAD 27) as currently required by the Mass Media Bureau of the FCC.

Ownership: Flinn Broadcasting Corp. (Group Owner).

Began Operation: April 1, 2004.

Personnel:

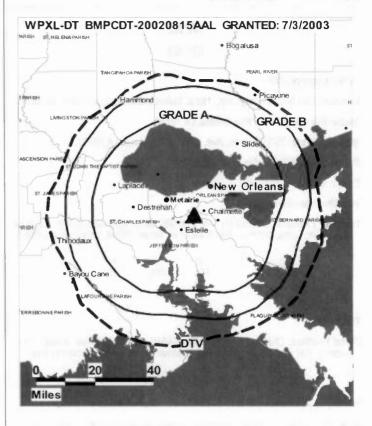
Lynn Long, Sales Manager.

Jim Tapley, Sales Assistant & Promotion Director.

Ernie Harvey, Chief Engineer.

Ami Jenkins, Business Manager.

Joy Maurice, Traffic Manager.



© 2005 Warren Communications News

City of License: New Orleans. Station DMA: New Orleans, LA. Rank: 43. Nelsen Data: Not available.

WVUE (formerly WJMR-TV) Ch. 8

Network Service: FOX

Licensee: Emmis Television License LLC, One Emmis Plaza, 40 Monument Circle,

Suite 700, Indianapolis, IN 46204.

Studio: 1025 S. Jefferson Davis Pkwy., New Orleans, LA 70125.

Mailing Address: 1025 S. Jefferson Davis Pkwy., New Orleans, LA 70125.

Phone: 504-486-6161. Fax: 504-483-1105.

E-mail: info@fox8live.com

Web Site: http://www.fox8live.com

Technical Facilities: Channel No. 8 (180-186 MHz). Authorized power: 316-kw visual, 31.6-kw aural. Antenna: 990-ft above av. terrain, 1046-ft, above ground, 1049-ft.

above sea level.

Latitude 29° 57' 14" Longitude 89° 56' 58"

Transmitter: 3900 Marrietta Rd., Chalmette.

Longitude

Digital Facilities: Channel No. 29 (560-566 MHz). Power: 1000-kw max. visual Antenna: 892-ft above av. terrain, 890-ft. above ground.

Latitude 29° 57' 14

FCC Digital File Number: BPCDT-19991028AEP. Granted: November 06, 2000.

Note: Latitude and longitude coordinates shown are based on the North American Datum of 1927 (NAD 27) as currently required by the Mass Media Bureau of the FCC.

Satellite Earth Stations: Transmitter RCA; Satcom Technologies, 7-meter Kuband; Andrew, 7-meter C-band; Scientific-Atlanta, 9-meter C-band; Andrew, 9-meter C-band; Scientific-Atlanta, Microdyne, Avantek receivers.

News Services: Fox NewsEdge, CNN Newsource, AP.

Ownership: Emmis Communications Corp. (Group Owner).

Began Operation: December 17, 1958.

Represented (sales): Harrington, Righter & Parsons Inc.

Personnel:

Joe Cook, Vice President & General Manager.

Jeff West, General Sales Manager.

Michelle Kehoe, National Sales.

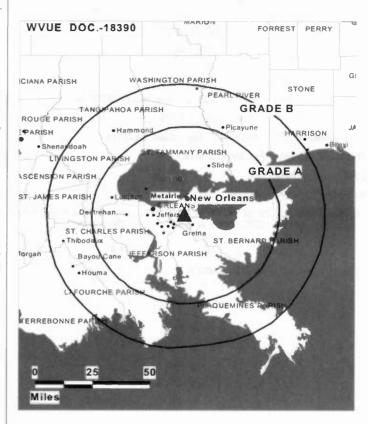
Deedee Indovina, Local Sales Manager.

Al Domescik, Chief Engineer.

Barry Cooney, Finance Director.

Heidi Hofmeister, Programming Director.

Highest 30 Sec. Rate: \$2000.



© 2005 Warren Communications News

City of License: New Orleans. Station DMA: New Orleans, LA. Rank: 43.

Circulation © 2004 Nielsen. Coverage based on Nielsen study.

GrandTotal	Cable	Non-cable	Total
	TV Households	TV Households	TV Households
Estimated Station Totals * Average Weekly Circulation (2004) Average Dally Circulation (2004)	626,810 354,322	159,930 92,714	786,740 447,036 189,999
Station DMA Total	Cable	Non-cable	Total
	TV Households	TV Households	TV Households
Estimated Station Totals * Average Weekly Circulation (2004) Average Daily Circulation (2004)	520,860 327,283	144,330 91,838	665,190 419,121 181,087
Other DMA Total	Cable	Non-cable	Total
	TV Households	TV Households	TV Households
Estimated Station Totals * Average Weekly Circulation (2004) Average Daily Circulation (2004)	105,950 27,039	15,600 876	121,550 27,915 8,912

^{*}Estimated station totals are sums of the Nielsen TV and Cable TV household estimates for each county in which the station registers viewing of more than 5% as per the Nielsen Survey Methods.

Louisiana - New Orleans

WWL-DT Ch. 36

Network Service: CBS.

Licensee: WWL-TV Inc., 1024 N. Rampart St., New Orleans, LA 70115.

Studio: 1024 Rampart St., New Orleans, LA 70115

Mailing Address: 1024 N. Rampart St., New Orleans, LA 70115.

Phone: 504-529-4444. Fax: 504-529-6470.

E-mall: jphillips@wwltv.com Web Site: http://www.wwitv.com

Technical Facilities: Channel No. 36 (602-608 MHz). Authorized power: 957.8-kw max. visual. Antenna: 1020-ft above av. terrain, 1024-ft. above ground.

Latitude Longitude 90°

54' 02'

22.2" 21.9"

Requests modification of CP for change to;

Note: Latitude and longitude coordinates shown are based on the North American Datum of 1927 (NAD 27) as currently required by the Mass Media Bureau of the FCC.

Ownership: Belo Corp. (Group Owner).

Began Operation: April 30, 2002. High Definition.

Represented (sales): TeleRep Inc.

Personnel:

Jimmy Philips, General Manager.

Billie Boanett, General Sales Manager.

Rick Barber, Chief Engineer.

Carol St. Martin, Programming Director.

City of License: New Orleans. Station DMA: New Orleans, LA. Rank: 43.

WWL-TV Ch. 4

Network Service: CBS.

Licensee: WWL-TV Inc., Communications Center, Box 655237, Dallas, TX 75265.

Studio: 1024 N. Rampart St., New Orleans, LA 70116-2487.

Mailing Address: 1024 N. Rampart St., New Orleans, LA 70116-2487.

Phone: 504-529-4444. Fax: 504-529-6470.

E-mail: jphillips@wwltv.com Web Site: http://www.wwltv.com

Technical Facilities: Channel No. 4 (66-72 MHz). Authorized power: 100-kw visual, 10-kw aural. Antenna: 965-ft above av. terrain, 968-ft. above ground, 968-ft. above

sea level.

Latitude Longitude

Transmitter: 4 Cooper Rd., Gretna.

Digital Facilities: Channel No. 36 (602-608 MHz). Power: 957.8-kw max. visual.

Antenna: 1020-ft above av. terrain, 1024-ft. above ground.

Latitude 299 22.2 90 21 9 Longitude

Note: Latitude and longitude coordinates shown are based on the North American Datum of 1927 (NAD 27) as currently required by the Mass Media Bureau of the FCC.

Multichannel TV Sound: Stereo only

Satellite Earth Station: Transmitter Harris; EASI, 4.5-meter KC-band; Standard Electronics receivers

SNG Mobile Dish: Dalsat, 4.2-meter Ku-band.

News Services: UPI, AP.

Ownership: Belo Corp. (Group Owner). Began Operation: September 7, 1957

Represented (sales): TeleRep Inc.

Represented (legal): Wiley, Rein & Fielding.

Personnel:

Jimmy Phillips, Vice President & General Manager

Billie Boannett, National Sales Manager.

Tod Smith, Local Sales Manager

Sandra Breland, News Director,

Carol St. Martin, Programming Director.

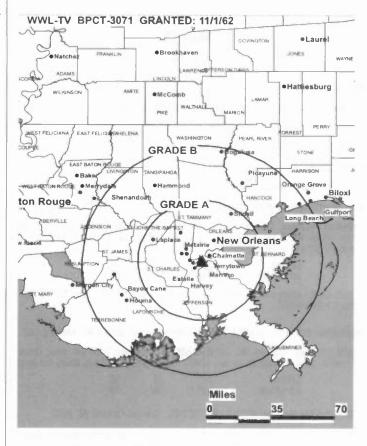
Bill Dyer, Human Resources.

Weezie Porter, Local Sales Manager.

Jerry Seregni, Research Director.

Kevin Rupert, Finance Director.

Rick W. Barber, Engineering Director.



© 2005 Warren Communications News

Rates: On request

City of License: New Orleans. Station DMA: New Orleans, LA. Rank: 43.

Circulation © 2004 Nielsen. Coverage based on Nielsen study.

GrandTotal	Cable	Non-cable	Total
	TV Households	TV Households	TV Households
Estimated Station Totals * Average Weekly Circulation (2004) Average Daily Circulation (2004)	672,340 476,128	174,600 106,796	846,940 582,924 357,400
Station DMA Total	Cable	Non-cable	Total
	TV Households	TV Households	TV Households
Estimated Station Totals * Average Weekly Circulation (2004)	520,860 429 168	144,330	665,190 533,951

Average Daily Circulation (2004)	423,100	104,703	337,592
Other DMA Total	Cable TV Households	Non-cable TV Households	Total TV Households
Estimated Station Totals * Average Weekly Circulation (2004) Average Dally Circulation (2004)	151,480 46,960	30,270 2,013	181,750 48,973 19,808

^{*}Estimated station totals are sums of the Nielsen TV and Cable TV household estimates for each county in which the station registers viewing of more than 5% as per the Nielsen Survey Methods.

KMSS-TV

Ch. 33

Network Service: FOX.

Licensee: ComCorp of Texas License Corp., Box 53708, Lafayette, LA 70503-3708.

Studio: 3519 Jewella Ave., Shreveport, LA 71109.

Mailing Address: Box 30033, Shreveport, LA 71130.

Phone: 318-631-5677. Fax: 318-631-4195.

E-mail: jwimberly@kmsstv.com

Web Site: http://www.kmsstv.com

Technical Facilities: Channel No. 33 (584-590 MHz). Authorized power: 4532-kw max. visual, 453.2-kw aural. Antenna: 1813-ft above av. terrain, 1749-ft. above ground, 2014-ft. above sea level.

Latitude 32° 40' Longitude 93° 56'

Holds CP for change to 4570-kw max. visual; lat. 32° 39'58", long. 93° 55'59", BMPCT-990402KH.

Transmitter: 0.57-mi. S of KSLA-TV transmitter site on St. John's Rd., Mooringsport.

Digital Facilities: Channel No. 34 (590-596 MHz). Power: 1000-kw max, visual. Antenna: 1808-ft above av. terrain, 1749-ft. above ground, 2014-ft. above sea level.

Latitude 32° 39' 58' Longitude 93° 55' 59'

FCC Digital File Number: BPCDT-19991022ABL. Granted: October 25, 2000.

Note: Latitude and longitude coordinates shown are based on the North American Datum of 1927 (NAD 27) as currently required by the Mass Media Bureau of the FCC.

Multichannel TV Sound: Stereo only

Satellite Earth Stations: Transmitter Comark; AFC, 3.7-meter Ku-band; Comtech, 5-meter C-band; M/A-Com, Agile receivers.

News Service: Fox NewsEdge.

LMA: Local marketing agreement with KSHV (UW), Shreveport.

Ownership: Communications Corp. of America (Group Owner).

Began Operation: October 6, 1985. Sale by J. D. Waggoner & G. Teekell, et al., to SWMM/Shreveport Corp. approved by FCC June 24, 1987. Transfer to White Knight approved by FCC February 18, 1994. Transfer to present owner approved by FCC July 26, 1994. Transfer to Apollo Capital Management II Inc. & Thomas R. Galloway Sr. Jointly approved by FCC April 16, 2004.

Represented (legal): Skadden, Arps, Slate, Meagher & Flom LLP.

Represented (sales): Millennium Sales & Marketing

Personnel:

Mark Cummings, General Manager.

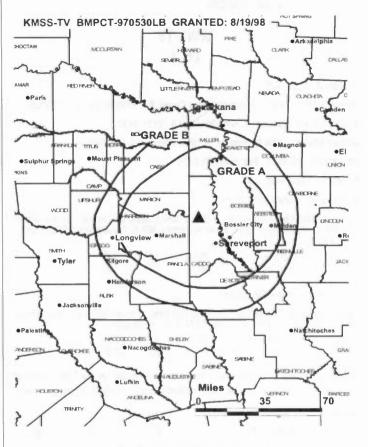
Cheryl May, Promotions Director.

Jim Dull, Production Manager.

Susan Newman, General Sales Manager.

Margie Bueche, Local Sales Manager.

Dale Beasley, Business Manager.



© 2005 Warren Communications News

Jerry Wimberley, Engineering Director.

Doug Ginn, Program Director.

Highest 30 Sec. Rate: \$1900.

City of License: Shreveport. Station DMA: Shreveport, LA. Rank: 81.

Circulation © 2004 Nielsen. Coverage based on Nielsen study.

GrandTotal	Cable TV Households	Non-cable TV Households	Total TV Households
Estimated Station Totals * Average Weekly Circulation (2004) Average Daily Circulation (2004)	224,330 88,368	173,340 46,159	397,670 134,527 45,663
Station DMA Total	Cable	Non-cable	Total

Station DMA Total	Cable	Non-cable	Total
	TV Households	TV Households	TV Households
Estimated Station Totals * Average Weekly Circulation (2004) Average Daily Circulation (2004)	206,120 86,734	147,930 44,028	354,050 130,762 44,850

Other DMA Total	Cable	Non-cable	Total
	TV Households	TV Households	TV Households
Estimated Station Totals * Average Weekly Circulation (2004) Average Daily Circulation (2004)	18,210 1,634	25,410 2,131	43,620 3,765 813

^{*}Estimated station totals are sums of the Nielsen TV and Cable TV household estimates for each county in which the station registers viewing of more than 5% as per the Nielsen Survey Methods,

KSHV Ch. 45

Network Service: WBN, UPN,

Licensee: White Knight Broadcasting of Shreveport LLC, Box 3058, Lafayette, LA

70502.

Studio: 3519 Jewella Ave., Shreveport, LA 71109. Mailing Address: Box 30045, Shreveport, LA 71130.

Phone: 318-631-4545. Fax: 318-631-4195

E-mail: jwimberly@kmss.tv Web Site: http://www.kshv.com

Technical Facilities: Channel No. 45 (656-662 MHz). Authorized power: 2982-kw max. visual. Antenna: 1664-ft above av. terrain, 1600-ft. above ground, 1865-ft.

above sea level.

Latitude 40 02" Longitude 93° 561

Transmitter: St. Johns Rd., Mooringsport.

Digital Facilities: Channel No. 44 (650-656 MHz), Power: 500-kw max, visual, Antenna: 1657-ft above av. terrain, 1600-ft. above ground.

Latitude 32° 391 58" Longitude 93° 55

FCC Digital File Number: BPCDT-19991027ADK. Granted: October 31, 2000.

Note: Latitude and longitude coordinates shown are based on the North American Datum of 1927 (NAD 27) as currently required by the Mass Media Bureau of the FCC.

News Services: Conus, Capitol News.

LMA: Local marketing agreement with KMSS-TV (F), Shreveport.

Ownership: White Knight Holdings Inc. (Group Owner).

Began Operation: April 15, 1994. Sale to present owner by Word of Life Ministries

approved by FCC May 9, 1995.

Represented (sales): Millennium Sales & Marketing

Personnel:

Cheryl May, Promotion & Marketing Director.

Jim Dull, Production Manager.

Merlene Jackson, Traffic Manager.

Margie Bueche, Local Sales Manager.

Cindy Gleason, Local Sales Manager.

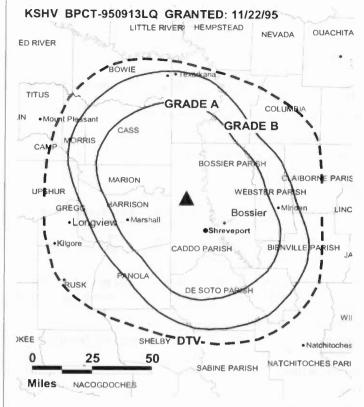
Susan Newman, National Sales Manager.

Sheldon Galloway, Owner.

Jerry Wimberly, Chief Engineer.

Dale Beasley, Business Manager,

Isaac Turner, Program Director



© 2005 Warren Communications News

Highest 30 Sec. Rate: \$700.

City of License: Shreveport, Station DMA: Shreveport, LA, Rank; 81,

Circulation © 2004 Nielsen. Coverage based on Nielsen study

GrandTotal	Cable	Non-cable	Total
	TV Households	TV Households	TV Households
Estimated Station Totals * Average Weekly Circulation (2004) Average Daily Circulation (2004)	197,320 63,382	139,050 28,248	336,370 91,630 31,062
Station DMA Total	Cable	Non-cable	Total
	TV Households	TV Households	TV Households
Estimated Station Totals * Average Weekly Circulation (2004) Average Daily Circulation (2004)	193,700 62,269	135,920 28,060	329,620 90,329 30,765
Other DMA Total	Cable	Non-cable	Total
	TV Households	TV Households	TV Households
Estimated Station Totals * Average Weekly Circulation (2004) Average Daily Circulation (2004)	3,620 1,113	3,130 188	6,750 1,301 297

^{*}Estimated station totals are sums of the Nielsen TV and Cable TV household estimates for each county in which the station registers viewing of more than 5% as per the Nielsen Survey Methods.

KSLA-DT Ch. 17

Network Service: CBS.

Licensee: KLSA License Subsidiary LLC, 201 Monroe St., 20th Floor, RSA Tower,

Montgomery, AL 36104.

Studio: 1812 Fairfield Ave., Shreveport, LA 71101.

Mailing Address: 1812 Fairfield Ave., Shreveport, LA 71101.

Phone: 318-222-1212. Fax: 318-677-6703.

E-mail: jcummings@ksla.com Web Site: http://www.ksla.com

Technical Facilities: Channel No. 17 (488-494 MHz). Authorized power: 175-kw max.

visual. Antenna: 1699-ft above av. terrain, 1650-ft. above ground.

Latitude Longitude 32° 93°

56

28

Note: Latitude and longitude coordinates shown are based on the North American Datum of 1927 (NAD 27) as currently required by the Mass Media Bureau of the FCC.

Dwnership: Raycom Media Inc. (Group Owner).

Began Operation: May 1, 2002. High Definition. Operating under Special Temporary

Authority at 20-kw max. visual.

Represented (sales): TeleRep Inc.

Personnel:

Ed Bradley, Vice President & General Manager.

Julie Foster, Research Director.

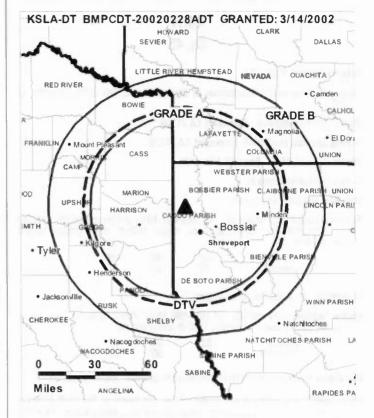
Cindy Delaney, General Sales Manager.

Mike Manard, National & Regional Sales Manager.

bob Cashen, News Director.

Ted Small, Director of Engineering

John Cummings, Chief Engineer.



© 2005 Warren Communications News

Cindy Townsend, Business Manager.

Barb Bennett, Programming & Marketing Director.

City of License: Shreveport. Station DMA: Shreveport, LA. Rank: 81.

KSLA-TV Ch. 12

Network Service: CBS.

Licensee: KSLA License Subsidiary LLC, 201 Monroe St., 20th Floor, RSA Tower,

Montgomery, AL 36104.

Studio: 1812 Fairfield Ave., Shreveport, LA 71101.

Mailing Address: 1812 Fairfield Ave., Shreveport, LA 71101.

Phone: 318-222-1212. Fax: 318-677-6703.

E-mail: jcummlngs@ksla.com Web Site: http://www.ksla.com

Technical Facilities: Channel No. 12 (204-210 MHz). Authorized power: 316-kw visual, 38-kw aural. Antenna: 1800-ft above av. terrain, 1794-ft. above ground,

2049-ft. above sea level.

Latitude 32° 40' 29" Longitude 93° 55' 59"

Transmitter: 2-mi. ESE of Mooringsport.

Digital Facilities: Channel No. 17 (488-494 MHz). Power: 175-kw max. visual. Antenna: 1699-ft above av. terrain, 1650-ft. above ground.

199-it above av. terrani, 1000-it, above ground

Latitude 32° 40' 28' Longitude 93° 56' 00'

FCC Digital File Number: BMPCDT-20020228ADT. Granted: March 14, 2002.

Note: Latitude and longitude coordinates shown are based on the North American Datum of 1927 (NAD 27) as currently required by the Mass Media Bureau of the FCC.

Satellite Earth Stations: RCA, Ku-band; Scientific-Atlanta, 4.6-meter; Scientific-Atlanta, 7-meter; Scientific-Atlanta, M/A-Com receivers.

News Services: CBS Newspath, AP.

Ownership: Raycom Media Inc. (Group Owner).

Began Operation: December 22, 1953. Station started as KSLA Interim Television Corp., equally owned by KRMD, KCIJ and grantee. On May 19, 1955, final decision was granted to Shreveport Television Co. (Television Digest, Vol. 11:21). Sale to KSLA-TV by Mrs. George, et al., who retained minority interest, approved by FCC May 25, 1960 (Vol. 16:6, 24). Sale to Viacom International Inc. approved by FCC March 29, 1983 (Vol. 23:3). Sale to Ellis Communications approved by FCC August 24, 1995 (Vol. 34:38; 35:20). Transfer of control to present owner approved by FCC July 26, 1996.

Represented (sales): TeleRep Inc.

Represented (legal): Goldberg, Godles, Wiener & Wright,

Personnel:

Edward Bradley, Vice President & General Manager.

Julie Foster, Research Director.

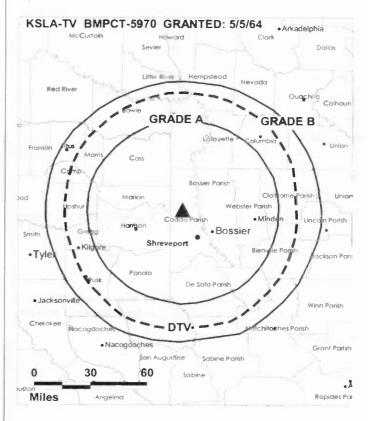
Cindy Delaney, General Sales Manager.

Mike Manard, National & Regional Sales Manager.

Bob Cashen, News Director.

Ted Small, Director Of Engineering.

John Cummings, Chief Engineer.



© 2005 Warren Communications News

Cindy Townsend, Business Manager.

Barb Bennett, Programming & Marketing Director.

Highest 30 Sec. Rate: \$2500.

City of License: Shreveport, Station DMA: Shreveport, LA. Rank: 81

Circulation © 2004 Nielsen. Coverage based on Nielsen study

Gran dT otal	Cable	Non-cable	Total
	TV Households	TV Households	TV Households
Estimated Station Totals * Average Weekly Circulation (2004) Average Daily Circulation (2004)	311,640 201,200	227,310 101,437	538,950 302,637 166,202
Station DMA Total	Cable	Non-cable	Total
	TV Households	TV Households	TV Households
Estimated Station Totals * Average Weekly Circulation (2004) Average Daily Circulation (2004)	206,120 156,387	153,980 88,528	360,100 244,915 142,884
Other DMA Total	Cable	Non-cable	Total
	TV Households	TV Households	TV Households
Estimated Station Totals * Average Weekly Circulation (2004) Average Dally Circulation (2004)	105,520 44,813	73,330 12,909	178,850 57,722 23,318

^{*}Estimated station totals are sums of the Nielsen TV and Cable TV household estimates for each county in which the station registers viewing of more than 5% as per the Nielsen Survey Methods.

Louisiana - Shreveport

KTBS-DT Ch. 28

Network Service: ABC.

Licensee: KTBS Inc., 312 E. Kings Hwy., Shreveport, LA 71104.

Studio: 312 E. Kings Highway, Shreveport, LA 71104.

Mailing Address: Box 44227, Shreveport, LA 71134-4227.

Phone: 318-861-5800. Fax: 318-862-9434.

E-mail: gsirven@ktbs.com Web Site: http://www.ktbs.com

Technical Facilities: Channel No. 28 (554-560 MHz). Authorized power: 1000-kw max. visual. Antenna: 1847-ft above av. terrain, 1795-ft, above ground, 2016-ft.

above sea level.

Latitude 32° 41' 08" Longitude 93° 56' 00"

Note: Latitude and longitude coordinates shown are based on the North American Datum of 1927 (NAD 27) as currently required by the Mass Media Bureau of the FCC.

Ownership: KTBS Inc. (Group Owner).

Began Operation: June 3, 2002. Standard and High Definition.

Represented (sales): Continental Television Sales.

Personnel:

Edwin N. Wray, President & General Manager.

Don Wiegel, Marketing Director.

Joe Todaro, Promotion Manager.

Ron Thoma, Production Manager.

Carolyn Lowery, Traffic Manager.

Melissa Parkerson, Community Affairs Director.

George Sirven, Station & General Sales Manager.

Judy Meller, Local & Regional Sales Manager.

Jan Elkins, News Director.

David L. Hendricks, Chief Engineer.

Sherri McCallie, Business Manager.

City of License: Shreveport. Station DMA: Shreveport, LA. Rank: 81.

KTBS-TV Ch. 3

Network Service: ABC

Licensee: KTBS Inc., 312 E. Kings Hwy., Shreveport, LA 71104.

Studio: 312 E. Kings Hwy., Shreveport, LA 71104.

Mailing Address: Box 44227, Shreveport, LA 71134-4227.

Phone: 318-861-5800. Fax: 318-862-9434.

E-mail: gsirven@ktbs.com Web Site: http://www.ktbs.com

Technical Facilities: Channel No. 3 (60-66 MHz). Authorized power: 100-kw visual, 10-kw aural. Antenna: 1781-ft above av. terrain, 1801-ft. above ground, 2049-ft.

above sea level.

Latitude 08" Longitude 56 00"

Holds CP for change to 1775-ft above av. terrain, 1729-ft. above ground, 1978-ft. above sea level; BPCT-20020805AAP.

Transmitter: 1.5-mi. SE of Mooringsport.

Digital Facilities: Channel No. 28 (554-560 MHz), Power; 1000-kw max. visual, Antenna: 1847-ft above av. terrain, 1795-ft. above ground, 2016-ft. above sea level

> 411 Latitude 08 Longitude 93 56 00

FCC Digital File Number: BPCDT-990909AAC. Granted: December 27, 2000.

Note: Latitude and longitude coordinates shown are based on the North American Datum of 1927 (NAD 27) as currently required by the Mass Media Bureau of the FCC.

Multichannel TV Sound: Stereo only.

Satellite Earth Stations: Transmitter Larcan; RCA, 3.7-meter; Andrew, 4.5-meter C-band; EASI, 4.6-meter KC-band; ADM, 6.5-meter C-band; Andrew, 7.3-meter C-band; Standard Communications, Scientific-Atlanta, Avantek receivers.

News Services: AP. ABC NewsOne.

Ownership: KTBS Inc. (Group Owner)

Began Operation: September 3, 1955.

Represented (sales): Continental Television Sales. Represented (legal): Fletcher, Heald & Hildreth PLC

Personnel:

Edwin N. Wray, President & General Manager.

Don Wiegel, Marketing Director.

Ron Thoma, Production Manager.

Joe Todaro, Promotion Manager.

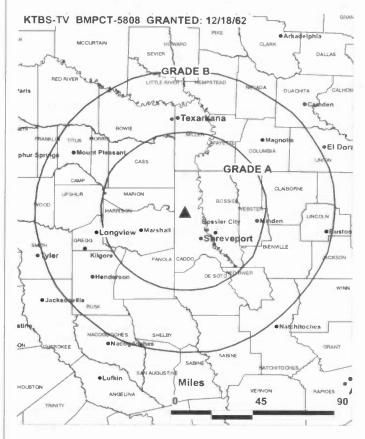
Carolyn Lowry, Traffic Manager.

Mellssa Parkerson, Community Affairs Director.

George Sirven, Station & General Sales Manager.

Judy Meller, Local & Regional Sales Manager.

Jan Elkins, News Director.



© 2005 Warren Communications News

David L. Hendricks, Chlef Engineer.

Sherri McCallle, Business Manager.

Rates: On request,

City of License: Shreveport, Station DMA: Shreveport, LA. Rank; 81.

Circulation © 2004 Nielsen. Coverage based on Nielsen study.

GrandTotal	Cable TV Households	Non-cable TV Households	Total TV Households
Estimated Station Totals * Average Weekly Circulation (2004) Average Dally Circulation (2004)	283,850 169,753	237,170 99,684	521,020 269,437 147,513
Station DMA Total	Cable	Non cable	Total

Station DMA Total	Cable	Non-cable	Total
	TV Households	TV Households	TV Households
Estimated Station Totals * Average Weekly Circulation (2004) Average Daily Circulation (2004)	206,120 146,337	153,980 90,880	360,100 237,217 135,615

Other OMA Total	Cable	Non-cable	Total
	TV Households	TV Households	TV Households
Estimated Station Totals * Average Weekly Circulation (2004) Average Daily Circulation (2004)	77,730 23,416	83,190 8,804	160,920 32,220 11,898

^{*}Estimated station totals are sums of the Nielsen TV and Cable TV household estimates for each county in which the station registers viewing of more than 5% as per the Nielsen Survey Methods.

Louisiana — Shreveport, LA-Texarkana, TX

KTAL-TV Ch. 6

Network Service: NBC.

Licensee: Nexstar Finance Inc., 909 Lake Carolyn Pkwy., Suite 1450, Irving, TX 75039.

Studios: 132 Central Mall, Texarkana, TX 75503; 3150 N. Market St., Shreveport, LA 71107

Mailing Address: 3150 N. Market St., Shreveport, LA 71107.

Phone: 318-629-6000; 903-793-1133. Fax: 318-629-6001.

E-mail: ktal@newschannel6.tv

Web Site: http://www.newschannel6.tv

Technical Facilities: Channel No. 6 (82-88 MHz). Authorized power: 100-kw visual 10-kw aural. Antenna: 1580-ft above av. terrain, 1553-ft. above ground, 1849-ft.

above sea level.

Latitude 32° 54' 11' Longitude 94° 00' 22'

Transmitter: 2.3-mi. NNW of Vivian, W of County Rd.

Digital Facilities: Channel No. 15 (476-482 MHz). Power: 1000-kw max. visual. Antenna: 1467-ft above av. terrain, 1401-ft. above ground, 1696-ft. above sea level.

Latitude 32° 54' 11" Longitude 94° 00' 20"

FCC Digital File Number: BPCDT-990114KE. Granted: March 19, 1999.

Note: Latitude and longitude coordinates shown are based on the North American Datum of 1927 (NAD 27) as currently required by the Mass Media Bureau of the FCC.

AM Affiliate: KCMC, 1-kw, 740 kHz (ABC).

FM Affiliate: KTAL-FM, 100-kw, 98.1 MHz (No. 251), 1447-ft.

News Service: AP.

Ownership: Nexstar Broadcasting Group Inc. (Group Owner).

Began Operation: August 16, 1953.

Represented (sales): Blair Television.

Represented (legal): Drinker Biddle & Reath LLP.

Personnel:

Scott Thomas, Vice President & General Manager.

Jay Barton, Promotion Manager.

C. L. Key, Production Manager.

Sandra Lewis, Traffic Manager.

Cheryl Olive, General Sales Manager.

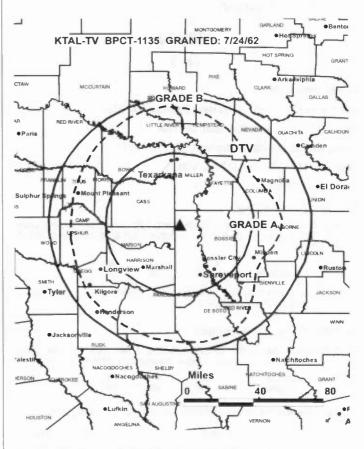
Tom Miles, Texarkana Local Sales Manager.

Jessica Pace, Shreveport Local Sales Manager.

Sean Kennedy, News Director.

Stuart Rowland, Chief Engineer.

Rhonda Randolph, Business Manager.



© 2005 Warren Communications News

Jean Byrd, Program Director.

Highest 30 Sec. Rate: \$1500.

City of License: Texarkana. Station DMA: Shreveport, LA. Rank: 81.

Circulation © 2004 Nielsen. Coverage based on Nielsen study

GrandTotal	Cable TV Households	Non-cable TV Households	Total TV Households
Estimated Station Totals * Average Weekly Circulation (2004) Average Daily Circulation (2004)	249,330 132,764	208,970 79,986	458,300 212,750 98,469
A B		м	

Station DMA Total	Cable	Non-cable	Total
	TV Households	TV Households	TV Households
Estimated Station Totals * Average Weekly Circulation (2004) Average Dally Circulation (2004)	192,730 126,069	153,980 73,350	346,710 199,419 93,881

Other OMA Total	Cable	Non-cable	Total
	TV Households	TV Households	TV Households
Estimated Station Totals * Average Weekly Circulation (2004) Average Daily Circulation (2004)	56,600 6,695	54,990 6,636	111,590 13,331 4,588

^{*}Estimated station totals are sums of the Nielsen TV and Cable TV household estimates for each county in which the station registers viewing of more than 5% as per the Nielsen Survey Methods.

WUPL Ch. 54

Network Service: UPN

Licensee: UPN Television Stations Inc., 2000 K St. NW, Suite 725, Washington, DC

20006.

Studio: 3850 N. Causeway St., Suite 454, Metairie, LA 70002.

Mailing Address: 3850 N. Causeway St., Suite 454, Metairie, LA 70002

Phone: 504-828-5454. Fax: 504-828-5455.

E-mail: cvisco@upn54.com Web Site: http://www.upn54.com

Technical Facilities: Channel No. 54 (710-716 MHz). Authorized power: 4376-kw max. visual. Antenna: 700-ft above av. terrain, 710-ft. above ground, 717-ft. above

sea level.

08.7" Longitude 18.2"

Transmitter: 59131 Transmitter Rd., 2-mi. SE of Lacombe.

Digital Facilitles: Channel No. 24 (530-536 MHz). Power: 1000-kw max. visual.

Antenna: 583-ft above av. terrain, 590-ft. above ground.

Latitude 30° 17' Longitude 89° 54 17.6"

Note: Latitude and longitude coordinates shown are based on the North American Datum of 1927 (NAD 27) as currently required by the Mass Media Bureau of the FCC.

Ownership: Viacom Inc. (Group Owner).

Began Operation: June 1, 1995. Sale to present owner by Middle America Communications Inc. approved by FCC September 29, 1997.

Represented (sales): Millennium Sales & Marketing.

Represented (legal): Hardy & Carey LLP.

Personnel:

Mike Conway, Vice President & General Manager.

Peter Uzelac, General Sales Manager.

Laura Long, Local Sales Manager

John Moore, Chief Engineer.

Jeff Timpa, Programming Coordinator.

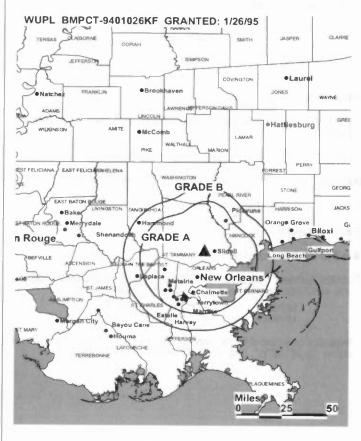
Joe Spragio, Account Executive.

Lisa Navo, Traffic Manager.

Kyle Claude, Promotion Director.

Rates: On request.

City of License: Slidell. Station DMA: New Orleans, LA. Rank: 43.



© 2005 Warren Communications News

Circulation © 2004 Nielsen. Coverage based on Nielsen study

GrandTotal	Cable	Non-cable	Total
	TV Households	TV Households	TV Households
Estimated Station Totals * Average Weekly Circulation (2004) Average Dally Circulation (2004)	531,500 120,055	141,460 32,552	672,960 152,607 51,528

Station OMA Total	Cable	Non-cable	Total
	TV Households	TV Households	TV Households
Estimated Station Totals * Average Weekly Circulation (2004) Average Daily Circulation (2004)	514,540 118,661	141,460 32,552	656,000 151,213 51,169

Other OMA Total	Cable	Non-cable	Total
	TV Households	TV Households	TV Households
Estimated Station Totals * Average Weekly Circulation (2004) Average Daily Circulation (2004)	16,960 1,394	0	16,960 1,394 359

^{*}Estimated station totals are sums of the Nielsen TV and Cable TV household estimates for each county in which the station registers viewing of more than 5% as per the Nielsen Survey Methods,

WUPL-DT

Ch. 24

Network Service: UPN.

Grantee: UPN Television Stations Inc., 2000 K St. NW, Suite 2000, Washington, DC

20006

UPN54: 3850 N. Causeway Blvd., Suite 454, Metairie, LA 70002.

Mailing Address: 3850 N. Causeway Blvd., Suite 454, Metairie, LA 70002.

Phone: 504-828-5454. Fax: 504-828-5455.

E-mail: cviso@upn54.com

Web Site: http://www.upn54.com

Technical Facilities: Channel No. 24 (530-536 MHz). Authorized power: 1000-kw

max. visual. Antenna: 583-ft above av. terrain, 590-ft. above ground.

Latitude

Longitude

30° 89°

17' 541

07.4" 17.6"

Requests modification of CP for change to 892-ft above av. terrain, 896-ft. above ground; lat. 29° 55° 11", long. 90° 01° 29", BMPCDT-20010823AAA.

Note: Latitude and longitude coordinates shown are based on the North American Datum of 1927 (NAD 27) as currently required by the Mass Media Bureau of the FCC.

Ownership: Viacom Inc. (Group Owner).

Began Operation: July 26, 2002. High Definition. Operating under Special Temporary Authority at 3-kw max. visual.

Represented (sales): HRP.

Personnel:

Mike Conway, Vice President & General Manager.

John Moore, Chief Engineer.

Peter Uzelac, General Sales Manager

Laura Long, Local Sales Manager.

Jeff Timpa, Programming Coordinator.

Kyle Claude, Promotion Director.

Joe Spragio, Account Executive.

Lisa Navo, Traffic Manager.

City of License: Slidell. Station DMA: New Orleans, LA. Rank: 43.

Louisiana — West Monroe

KMCT-DT Ch. 38

Network Service: IND.

Grantee: Louislana Christian Broadcasting Inc., 701 Parkwood Dr., West Monroe, LA

71291.

Studio: 701 Parkwood Dr., West Monroe, LA 71291. Mailing Address: Box 1345, Monroe, LA 71210.

Phone: 318-322-1399; 800-249-1399. Fax: 318-323-3783.

E-mail: mike.reed@lambbroadcasting.org Web Site: http://www.lambbroadcasting.org

Technical Facilities: Channel No. 38 (614-620 MHz). Authorized power: 50-kw max. visual. Antenna: 502-ft above av. terrain, 518-ft. above ground.

Latitude Longitude

30'

21" 55"

Note: Latitude and longitude coordinates shown are based on the North American Datum of 1927 (NAD 27) as currently required by the Mass Media Bureau of the FCC.

Ownership: Louisiana Christian Broadcasting Inc.

Began Operation: April 18, 2002. Operating under Special Temporary Authority at 8.1-kw max. visual.

Represented (legal): Hardy Carey & Chautin LLP.

Personnel:

Mike Reed, President, General Manager & Program Manager.

Amanda Deason, Traffic Manager.

Lisa Harris, General Sales Manager.

Dave Thompson, Chief Engineer.

City of License: West Monroe. Station DMA: Monroe, LA-El Dorado, AR. Rank: 135.

KMCT-TV Ch. 39

Network Service: IND.

Licensee: Louisiana Christian Broadcasting Inc., 701 Parkwood Dr., West Monroe, LA 71291.

Studio: 701 Parkwood Dr., West Monroe, LA 71291.

Mailing Address: Box 1345, Monroe, LA 71210.

Phone: 318-322-1399; 800-249-1399. Fax: 318-323-3783.

E-mail: mlke.reed@lambbroadcasting.org
Web Site: http://www.lambbroadcasting.org

Technical Facilities: Channel No. 39 (320-626 MHz). Authorized power: 560-kw max. visual, 56-kw aural. Antenna: 498-ft above av. terrain, 514-ft. above ground, 583-ft. above sea level.

Latitude 32° 30' 21" Longitude 92° 08' 54"

Transmitter: 701 Parkwood Dr.

Digital Facilities: Channel No. 38 (614-620 MHz). Power: 50-kw max. visual. Antenna: 502-ft above av. terrain, 518-ft. above ground.

Latitude 32° 30' 21' Longitude 92° 08' 55

FCC Digital File Number: BPCDT-19991029ADX. Granted: November 09, 2000.

Note: Latitude and longitude coordinates shown are based on the North American Datum of 1927 (NAD 27) as currently required by the Mass Media Bureau of the FCC.

Dwnership: Louisiana Christian Broadcasting Inc.

Began Dperation: April 7, 1986. Involuntary transfer of control from Old Shareholder Board to New Shareholder Board approved by FCC June 14, 2004.

Represented (legal): Hardy Carey & Chautin LLP.

Personnel

Mike Reed, President, General Manager & Program Director.

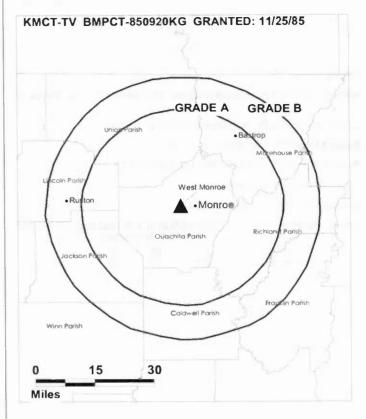
Amanda Deason, Traffic Manager.

Lisa Harris, General Sales Manager.

Dave Thompson, Chief Engineer.

Rates: On request

City of License: West Monroe. Station DMA: Monroe, LA-El Dorado, AR. Rank: 135.



© 2005 Warren Communications News

Circulation © 2004 Nielsen. Coverage based on Nielsen study.

Average Daily Circulation (2004)

GrandTotal	Cable	Non-cable	Total
	TV Households	TV Households	TV Households
Estimated Statlon Totals * Average Weekly Circulation (2004) Average Daily Circulation (2004)	47,760 3,640	0	47,760 3,640 913
Station OMA Total	Cable	Non-cable	Total
	TV Households	TV Households	TV Households
Estimated Station Totals * Average Weekly Circulation (2004)	47,760 3,640	0	47,760 3,640

^{*}Estimated station totals are sums of the Nielsen TV and Cable TV household estimates for each county in which the station registers viewing of more than 5% as per the Nielsen Survey Methods.

913

KARD

Ch. 14

Network Service: FOX.

Licensee: Nexstar Finance Inc., 909 Lake Carolyn Pkwy., Suite 1450, Irving, TX 75039.

Studio: 200 Pavilion Rd., West Monroe, LA 71292.

Mailing Address: 200 Pavilion Rd., West Monroe, LA 71292.

Phone: 318-323-1972. Fax: 318-322-0926.

E-mail: jholland@kard.com

Web Site: http://www.kard.com/

Technical Facilities: Channel No. 14 (470-476 MHz). Authorized power: 5000-kw max. visual, 500-kw aural. Antenna: 1876-ft. above av. terrain, 1929-ft. above

ground, 2049-ft. above sea level.

Latitude 32° 05' 41" Longitude 92° 10' 39"

Transmitter: 5.5-mi. W of Columbia, 1.5-mi. S of Hwy. 4.

Digital Facilities: Channel No. 36 (602-608 MHz). Power: 1000-kw max. visual. Antenna: 1870-ft above av. terrain, 1880-ft. above ground.

Latitude 32° 05' 42 Longitude 92° 10' 34

FCC Digital File Number: BPDCT-19991101ADC. Granted: January 22, 2001.

Note: Latitude and longitude coordinates shown are based on the North American Datum of 1927 (NAD 27) as currently required by the Mass Media Bureau of the FCC.

Multichannel TV Sound: Stereo only

Satellite Earth Stations: Andrew, 3.5-meter; Andrew, 7-meter; Microwave Assoc., Andrew receivers.

Ownership: Nexstar Broadcasting Group Inc. (Group Owner).

Began Operation: August 19, 1967. Operation as KUZN-TV on Ch. 39 ended December 12, 1968 when station left air. It resumed operation under new ownership August 13, 1970; left air again August 16, 1971. Changed to Ch. 14 and resumed operation October 6, 1974. Transfer of control to Kenneth E. Meyer, et al., approved by FCC January 31, 1978. Sale to Charles Woods by Meyer, et al., approved by FCC November 2, 1984. Assignment to Banam Broadcasting Inc. approved by FCC March 16, 1993. Sale to Petracom Equity Partners LP approved by FCC May 31, 1995. Sale to Quorum Broadcast Holdings Inc. by Petracom Equity Partners LP approved by FCC May 4, 1998 (Television Digest, Vol. 37:37). Sale to Nexstar Broadcasting was approved by the FCC November 28, 2000 but never consummated. Merger of Quorum Broadcast Holdings Inc. Into present owner approved by FCC October 30, 2003.

Represented (sales): Continental Television Sales.

Represented (legal): Drinker Biddle & Reath LLP.

Represented (engineering): Cohen, Dippell & Everist PC.

Personnel:

Lydia Guillory, Vice President & General Manager.

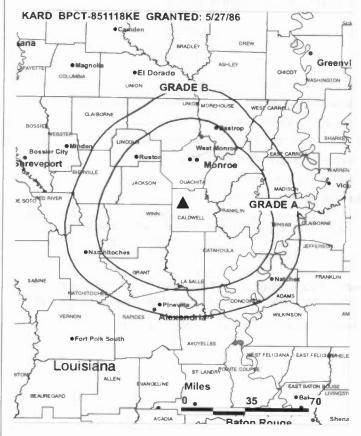
Susan Cumption, General Sales Manager.

Tony Tagaelvore, News Director.

Joe Holland, Chief Engineer.

Betty Smith, Business Manager.

Irma Campbell, Program Director.



© 2005 Warren Communications News

Esther Phillips, Promotion Director

J. D. Hammons, Production Manager.

Tammy Robinson, Traffic Manager.

Highest 30 Sec. Rate: \$600.

City of License: West Monroe. Station DMA: Monroe, LA-El Dorado, AR. Rank: 135.

Circulation © 2004 Nielsen. Coverage based on Nielsen study.

GrandTotal	Cable	Non-cable	Total
	TV Households	TV Households	TV Households
Estimated Station Totals * Average Weekly Circulation (2004) Average Daily Circulation (2004)	108,560 47,857	76,450 20,484	185,010 68,341 23,184
Station OMA Total	Cable	Non-cable	Total
	TV Households	TV Households	TV Households
Estimated Station Totals * Average Weekly Circulation (2004) Average Daily Circulation (2004)	103,150 46,407	54,230 17,478	157,380 63,885 21,922
Other OMA Total	Cable	Non-cable	Total
	TV Households	TV Households	TV Households
Estimated Station Totals * Average Weekly Circulation (2004) Average Daily Circulation (2004)	5,410 1,450	22,220 3,006	27,630 4,456 1,262

^{*}Estimated station totals are sums of the Nielsen TV and Cable TV household estimates for each county in which the station registers viewing of more than 5% as per the Nielsen Survey Methods.

Louisiana - West Monroe-Monroe

KARD-DT Ch. 36

Network Service: FOX.

Grantee: Nexstar Finance Inc., 909 Lake Carolyn Pkwy., Suite 1450, Irving, TX 75039.

Studio: 200 Pavillion Rd., West Monroe, LA 71292.

Mailing Address: 200 Pavillion Rd., West Monroe, LA 71292.

Phone: 318-323-1972. Fax: 318-322-0926.

E-mail: Jholland@kard.com Web Site: http://www.kard.com

Technical Facilities: Channel No. 36 (602-608 MHz). Authorized power: 1000-kw

max. visual. Antenna: 1870-ft above av. terrain, 1880-ft. above ground.

Latitude Longitude 32° 92° 05' 10'

5' 42

Note: Latitude and longitude coordinates shown are based on the North American Datum of 1927 (NAD 27) as currently required by the Mass Media Bureau of the FCC.

Dwnership: Nexstar Broadcasting Group Inc. (Group Owner).

Began Dperation: Station operating under Special Temporary Authority; no on-air date

Represented (legal): Drinker Biddle & Reath LLP.

Represented (sales): Continental Television Sales.

Personnel:

Lydia Guillory, Vice President & General Manager.

Susan Cumption, General Sales Manager.

Tony Tagaelvore, News Director.

Joe Holland, Chief Engineer.

Betty Smith, Business Manager.

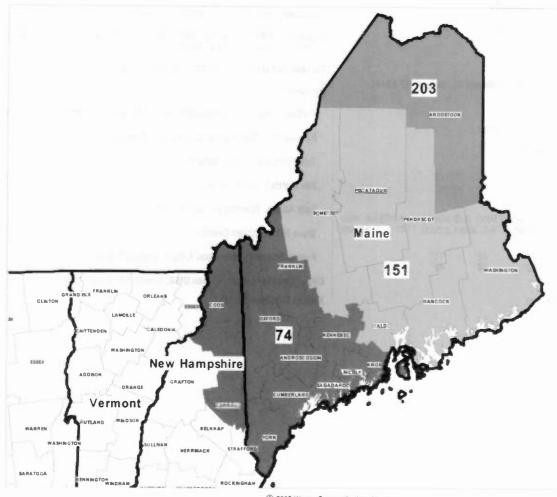
Erma Campbell, Programming Director.

Esther Phillips, Promotions Manager.

J.D. Hammons, Productions Manager.

Tammy Robinson, Traffic Manager.

City of License: West Monroe. Station DMA: Monroe, LA-El Dorado, AR. Rank: 135.



© 2005 Warren Communications News

MARKET	NIELSEN DMA TV HOUSEHOLDS	
Portland-Auburn, ME.	409,060	74
Bangor, ME. Presque Isle, ME.		151 203

MARKET AREA COMMERCIAL STATIONS

WCSH-DT (44); WCSH (6); WGME-DT (38); WGME-TV (13); WMTW-DT (46); WMTW-TV (8); WPF0 (23); WPME (35); WPXT (51)
WABI-DT (19); WABI-TV (5); WLBZ-DT (25); WLBZ (2); WVII-DT (14); WVII-TV (7)
WAGM-DT (16); WAGM-TV (8)

Maine <u>Digital</u> Station Totals as of December 1, 2004				
	VHF	UHF	TOTAL	
Commercial Television	0	7	7	
Educational Television	0	5	5	
	0	12	12	

Maine Analog Station Totals as of December 1, 2004			
	VHF	UHF	TOTAL
Commercial Television	7	3	10
Educational Television	4	1	5
	11	4	15

WABI-DT

Ch. 19

Network Service: CBS.

Grantee: Community Broadcasting Service, 35 Hildreth St., Bangor, ME 04401.

Studio: 35 Hildreth St., Bangor, ME 04401.

Mailing Address: 35 Hildreth St., Bangor, ME 04401.

Phone: 207-947-8321. Fax: 207-941-9378.

E-mail: wabi@wabi.tv

Web Site: http://www.wabi.tv

Technical Facilities: Channel No. 19 (500-506 MHz), Authorized power: 363-kw max. visual. Antenna: 1282-ft above av. terrain, 474-ft, above ground, 1181-ft, above sea

level.

Latitude 44° 42' 11' Longitude 69° 04' 47'

Transmitter: Peaked Mountain, Dixmont.

Note: Latitude and longitude coordinates shown are based on the North American Datum of 1927 (NAD 27) as currently required by the Mass Media Bureau of the FCC.

Ownership: Diversified Communications (Group Owner).

Began Operation: June 20, 2002. Standard Definition. Operating under Special Temporary Authority at 235-kw max, visual.

Represented (sales): Continental Television Sales.

Personnel:

Michael T. Young, Vice President, General Manager & General Sales Manager.

Dale Carter, Chief Engineer & Operations Director.

Tom Gass, Local Sales Manager.

Jim Morris, News Director.

Pam Adams, Business & Traffic Manager.

Steve Hiltz, Program Director.

Paul Saliwanchik, Promotion & Public Service Director.

City of License: Bangor. Station DMA: Bangor, ME. Rank: 151.

WABI-TV Ch. 5

Network Service: CBS.

Licensee: Community Broadcasting Service, 35 Hildreth St., Bangor, ME 04401.

Studio: 35 Hildreth St., Bangor, ME 04401.

Mailing Address: 35 Hildreth St., Bangor, ME 04401.

Phone: 207-947-8321. Fax: 207-941-9378.

E-mail: wabi@wabi.tv

Web Site: http://www.wabi.tv

Technical Facilities: Channel No. 5 (76-82 MHz). Authorized power: 40-kw visual, 6-kw aural. Antenna: 1320-ft above av. terrain, 529-ft. above ground, 1749-ft.

above sea level.

Latitude 44° 42° 13″ Longitude 69° 04° 47″

Transmitter: Pickard Mountain, near Maine Rte. 9.

Digital Facilities: Channel No. 19 (500-506 MHz). Power: 363-kw max. visual Antenna: 1282-ft above av. terrain, 474-ft. above ground, 1181-ft. above sea level.

Latitude 44° 42' 11" Longitude 69° 04' 47"

FCC Digital File Number: BPCDT-19991101AHF. Granted: May 25, 2001.

Note: Latitude and longitude coordinates shown are based on the North American Datum of 1927 (NAD 27) as currently required by the Mass Media Bureau of the FCC.

Satellite Earth Stations: Transmitter Larcan; Scientific-Atlanta, 7-meter; M/A-Com, Ku-band; M/A-Com, Scientific-Atlanta receivers.

News Services: Fox NewsEdge, CNN Newsource, AP. Ownership: Diversified Communications (Group Owner).

Began Operation: January 25, 1953.

Represented (sales): Continental Television Sales.

Represented (legal): Irwin, Campbell & Tannenwald PC.

Personnel:

Michael T. Young, Vice President, General Manager & General Sales Manager.

Dale Carter, Operations Director & Chief Engineer.

Tom Gass, General & Local Sales Manager.

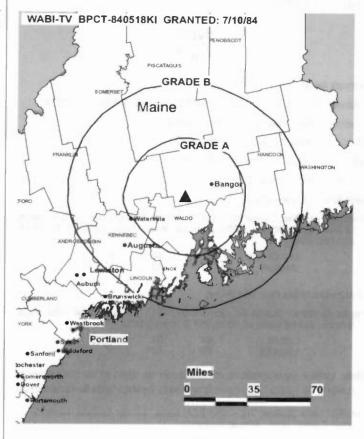
Jim Morris, News Director.

Pam Adams, Business & Traffic Manager.

Steve Hiltz, Program Director.

Paul Saliwanchik, Promotion & Public Service Director.

Rates: On request.



© 2005 Warren Communications News

City of License: Bangor. Station DMA: Bangor, ME. Rank: 151.

Circulation © 2004 Nielsen. Coverage based on Nielsen study.

GrandTotal	Cable TV Households	Non-cable TV Households	Total TV Households
Estimated Station Totals * Average Weekly Circulation (2004) Average Daily Circulation (2004)	142,140 82,130	100,450 53,358	242,590 135,488 77,385
Station OMA Total	Cable	Non-cable	Total

Station OMA Total	Cable	Non-cable	Total
	TV Households	TV Households	TV Households
Estimated Station Totals * Average Weekly Circulation (2004) Average Dally Circulation (2004)	66,400 54,007	73,150 47,086	139,550 101,093 60,833

Other OMA Total	Cable	Non-cable	Total
	TV Households	TV Households	TV Households
Estimated Station Totals * Average Weekly Circulation (2004) Average Daily Circulation (2004)	75,740 28,123	27,300 6,272	103,040 34,395 16,552

^{*}Estimated station totals are sums of the Nielsen TV and Cable TV household estimates for each county in which the station registers viewing of more than 5% as per the Nielsen Survey Methods,

WLBZ Ch. 2

Network Service: NBC.

Licensee: Pacific & Southern Co. Inc., 1100 Wilson Blvd., Arlington, VA 22234.

Studio: 329 Mount Hope Ave., Bangor, ME 04401 **Mailing Address:** Box 415, Bangor, ME 04402. **Phone:** 207-942-4821. **Fax:** 207-945-6816.

E-mail: stu.pruzansky@wchs6.com Web Site: http://www.wlbz.com

Technical Facilities: Channel No. 2 (54-60 MHz). Authorized power: 51.3-kw visual, 10.2-kw aural. Antenna: 640-ft above av. terrain, 99-ft. above ground, 941-ft.

above sea level.

Latitude 44° 44¹ 10″ Longitude 68° 40¹ 17″

Transmitter: Riders Peak, near Holden.

Digital Facilities: Channel No. 25 (536-542 MHz). Power: 400-kw max. visual. Antenna: 1094-ft above av. terrain, 264-ft. above ground.

Latitude 44° 34' 50' Longitude 68° 53' 53'

Note: Latitude and longitude coordinates shown are based on the North American Datum of 1927 (NAD 27) as currently required by the Mass Media Bureau of the FCC.

Satellite Earth Stations: Transmitter RCA; Harris, 3-meter Ku-band; Harris, 5-meter C-band; Harris, 8-meter Ku-band.

News Services: NBC News Channel, AP.

Ownership: Gannett Broadcasting Group (Group Owner).

Began Operation: September 12, 1954. Sale to present owner by Maine Broadcasting Co. approved by FCC January 2, 1998. (Television Digest, Vol. 37:42; 38:3). Sale as WTWO to Maine Broadcasting Co. by Murray Carpenter approved by FCC May 14, 1958 (Vol. 14:12, 16, 20).

Represented (sales): Blair Television.

Represented (legal): Reed, Smith, Shaw & McClay.
Represented (engineering): Denny & Associates PC.

Personnel:

Judy Horan, Vice President & General Manager.

Stuart Pruzansky, General Sales Manager.

Bud Cushman, Creative Services & Local Sales Manager.

Pat Archambault, National Sales Manager.

Mike Curry, News Director.

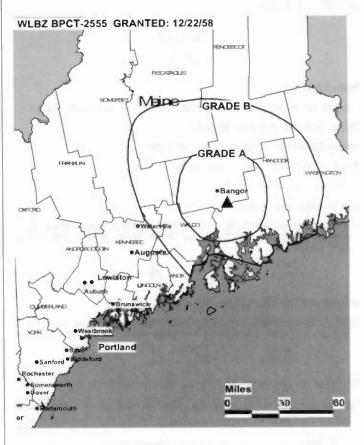
David Mundee, Chief Engineer.

Cindy Kasprzak, Business Manager.

Eric Peters, Program Director.

Mark Parent, Promotion & Marketing Director.

Mike Kasprzak, Production Manager.



© 2005 Warren Communications News

Betty Strout, Traffic Manager.

Rates: On request.

City of License: Bangor, Station DMA: Bangor, ME. Rank: 151.

Circulation © 2004 Nielsen. Coverage based on Nielsen study.

GrandTotal	Cable	Non-cable	Total
	TV Households	TV Households	TV Households
EstImated Station Totals * Average Weekly Circulation (2004) Average Daily Circulation (2004)	129,220 73,100	93,250 41,201	222,470 114,301 65,276
Station DMA Total	Cable	Non-cable	Total
	TV Households	TV Households	TV Households

Other DMA Total	Cable	Non-cable	Total
	TV Households	TV Households	TV Households
Estimated Station Totals * Average Weekly Circulation (2004) Average Daily Circulation (2004)	66,400 53,557	73,150 39,556	139,550 93,113 56,520

Other DMA Total	TV Households	TV Households	TV Households
Estimated Station Totals * Average Weekly Circulation (2004) Average Daily Circulation (2004)	62,820 19,543	20,100 1,645	82,920 21,188 8,756

^{*}Estimated station totals are sums of the Nielsen TV and Cable TV household estimates for each county in which the station registers viewing of more than 5% as per the Nielsen Survey Methods.

WLBZ-DT

Ch. 25

Network Service: NBC.

Grantee: Pacific & Southern Co. Inc., 329 Mount Hope Ave., Bangor, ME 04401-4210.

Studio: 329 Mt. Hope Ave., Bangor, ME 04401-4210.

Mailing Address: Box 415, Bangor, ME 04402.

Phone: 207-942-4821. Fax: 207-945-6816.

E-mail: stu.pruzansky@wchs6.com Web Site: http://www.wlbz.com

Technical Facilities: Channel No. 25 (536-542 MHz). Authorized power: 400-kw max

visual. Antenna: 1094-ft above av. terrain, 264-ft. above ground.

Latitude Longitude 44° 68° 34' 53' 50" 53"

Holds CP for change to 1000-kw max. visual, 652-ft above av. terraln, 66-ft. above ground; lat. 44° 44° 10° , long. 68° 40° 17° , BMPCDT-20020304ABW.

Transmitter: Ryders Bluff, East Holden.

Note: Latitude and longitude coordinates shown are based on the North American Datum of 1927 (NAD 27) as currently required by the Mass Media Bureau of the FCC.

Ownership: Gannett Broadcasting Group (Group Owner).

Began Operation: May 1, 2002. Operating under Special Temporary at 500-kw max. visual.

Represented (sales): Blair Television.

Represented (legal): Wiley, Rein & Fielding.

Represented (engineering): Cavel, Mertz & Davis, Inc.

Personnel:

Judy Horan, Vice President & General Manager.

Stu Pruzansky, Genereal Sales Manager.

Bud Cushman, Creative Services & Local Sales Manager.

Pat Archambault, National Sales Manager.

Mike Curry, News Director.

David Mundee, Chief Engineer.

Cindy Kasprzak, Business Manager.

Eric Peters, Program Director.

Mark Parent, Promotion & Marketing Director.

Mike Kasprzak, Production Manager.

Betty Strout, Traffic Manager.

City of License: Bangor. Station DMA: Bangor, ME. Rank: 151.

WVII-DT Ch. 14

Network Service: ABC.

Grantee: Bangor Communications LLC, 885 3rd Ave., 34th Floor, New York, NY 10022.

Studio: 371 Target Industrial Circle, Bangor, ME 04401.

Mailing Address: 371 Target Industrial Circle, Bangor, ME 04401.

Phone: 207-945-6457. Fax: 207-942-0511.

Web Site: http://www.wvii.com

Technical Facilities: Channel No. 14 (470-476 MHz). Authorized power: 532-kw max.

visual. Antenna: 820-ft above av. terrain, 138-ft. ábove ground.

Latitude Longitude 44° 68° 451

35" 01"

Requests modification of CP for change to 856-ft above av. terrain, 174-ft. above ground, 1171-ft. above sea level; BMPCDT-20040507ABD.

Note: Latitude and longitude coordinates shown are based on the North American Datum of 1927 (NAD 27) as currently required by the Mass Media Bureau of the FCC.

Ownership: Seaway Holdings Inc. (Group Owner).

Began Operation: Station operating under Special Temporary Authority; no on-air date

Represented (sales): Millennium Sales & Marketing.

Represented (legal): Wiley, Rein & Flelding.

Personnel:

Michael Palmer, Vice President & General Manager.

Greg Buzzell, Chief Engineer.

Tim Stuber, Business Manager.

Mike Palmer, Program Director.

City of License: Bangor. Station DMA: Bangor, ME. Rank: 151.

WVII-TV Ch. 7

Network Service: ABC

Licensee: Bangor Communications LLC, 885 3rd Ave., 34th Floor, New York, NY 10022

Studio: 371 Target Industrial Circle, Bangor, ME 04401

Mailing Address: 371 Target Industrial Circle, Bangor, ME 04401

Phone: 207-945-6457. Fax: 207-942-0511.

Web Site: http://www.wvii.com

Technical Facilities: Channel No. 7 (174-180 MHz). Authorized power: 316-kw visual, 31.6-kw aural. Antenna: 819-ft above av. terrain, 137-ft. above ground, 1134-ft.

above sea level.

Latitude 45 35" 68 Longitude 01

Transmitter: Black Cap Mountain, Eddington.

Digital Facilities: Channel No. 14 (470-476 MHz). Power: 532-kw max. visual. Antenna: 820-ft above av. terrain, 138-ft. above ground.

> Latitude 44° 451 35" Longitude 68° 34 01"

FCC Digital File Number: BPCDT-19991021ABO, Granted: April 19, 2000

Note: Latitude and longitude coordinates shown are based on the North American Datum of 1927 (NAD 27) as currently required by the Mass Media Bureau of the FCC.

Multichannel TV Sound: Stereo only.

Satellite Earth Stations: Transmitter Larcan; Unimesh, 3.1-meter KC-band: Gabriel, 3.7-meter KC-band; Andrew, 4.5-meter C-band; Comtech, 5-meter C-band; Toshlba, Standard Communications, Pinzone, Chapparal, Andrew receivers

News Services: CNN Newsource, AP, ABC NewsOne.

Ownership: Seaway Holdings Inc. (Group Owner)

Began Operation: October 15, 1965. Sale to present owner by Eastern Maine Broadcasting System Inc. (John J. Pineau) approved by FCC July 23, 1982. Sale to Pineau by Downeast TV Inc., Debtor-In-Possession, approved by FCC January 20,

Represented (legal): Wiley, Rein & Fielding

Represented (sales): Millennium Sales & Marketing

Personnel:

Michael Palmer, Vice President & General Manager,

Jan Smith, News Director

Greg Buzzell, Chief Engineer.

Tim Stuber, Business Manager

Rates: On request.



© 2005 Warren Communications News

City of License: Bangor. Station DMA: Bangor, ME. Rank: 151.

Circulation © 2004 Nielsen, Coverage trased on Nielsen study

GrandTotał	Cable	Non-cable	Total
	TV Households	TV Households	TV Households
Estimated Station Totals * Average Weekly Circulation (2004) Average Daily Circulation (2004)	91,710 51,297	88,410 34,358	180,120 85,655 35,382
Station DMA Total	Cable	Non-cable	Total
	TV Households	TV Households	TV Households

	IV Households	IV Households	TV Households
EstImated Station Totals * Average Weekly Circulation (2004) Average Daily Circulation (2004)	66,400 40,248	73,150 33,084	139,550 73,332 32,348
Other DMA Total	Cable	Non-cable	Total

——————————————————————————————————————	TV Households	TV Households	TV Households
Estimated Station Totals * Average Weekly Circulation (2004) Average Daily Circulation (2004)	25,310 11,049	15,260 1,274	40,570 12,323 3,034

^{*}Estimated station totals are sums of the Nielsen TV and Cable TV household estimates for each county in which the station registers viewing of more than 5% as per the Nielsen Survey Methods.

WPME Ch. 35

Network Service: UPN.

Licensee: KB Prime Media Inc., 1320 Lafayette Rd., Gladwyne, PA 19035.

Studio: 4 Ledgeview Dr., Westbrook, ME 04092.

Mailing Address: 4 Ledgeview Dr., Westbrook, ME 04092.

Phone: 207-774-0051. Fax: 207-774-6849.

E-mail: mainesupn@ourmaine.com Web Site: http://www.ourmaine.com

Technical Facilities: Channel No. 35 (596-602 MHz). Authorized power: 1108-kw max. visual, 100-kw aural. Antenna: 912-ft above av. terrain, 663-ft. above ground,

1132-ft. above sea level.

Latitude 43° 51' 06' Longitude 70° 19' 39'

Transmitter: Eagles Nest Rd., Gray.

Digital Facilities: Channel No. 28 (554-560 MHz). Power: 200-kw max. visual. Antenna: 824-ft above av. terrain, 610-ft. above ground, 1076-ft. above sea level.

Latitude 43° 51' 06' Longitude 70° 19' 40'

FCC Digital File Number: BPCDT-980831KE. (pending).

Note: Latitude and longitude coordinates shown are based on the North American Datum of 1927 (NAD 27) as currently required by the Mass Media Bureau of the FCC.

LMA: Local marketing agreement with WPXT (W), Portland.

Ownership: KB Prime Media LLC (Group Owner)

Began Operation: August 1, 1997. Sale pends to WPME License Corp. (Pegasus Communications Corp.). Sale to present owner by New England Television Inc. approved by FCC December 5, 2000.

Represented (sales): Petry Television Inc.

Represented (legal): Drinker Biddle & Reath LLP.

Represented (engineering): du Treil, Lundin & Rackley.

Personnel:

Ann Gagne, General Manager.

James Jasper, Station Manager.

Dennis Holland, General Sales Manager.

Dan Mecca, National Sales Manager.

Roy Ouelette, Chief Engineer.

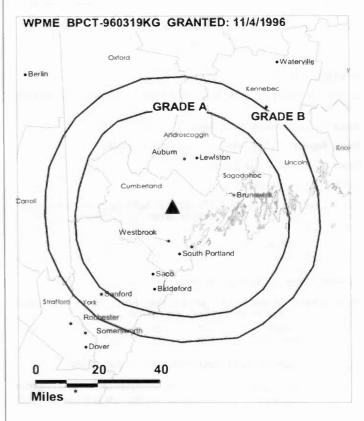
Karen Smith, Business Manager.

Laurie Nappi, Program Director

Todd Leddy, Promotion Director

Leurie Dee Whitman, Production Manager.

Vicki Hammlin-Zahn, Traffic Manager.



© 2005 Warren Communications News

Rates: On request.

City of License: Lewiston. Station DMA: Portland-Aubum, ME. Rank: 74.

Circulation © 2004 Nielsen, Coverage based on Nielsen study.

GrandTotal	Cable TV Households	Non-cable TV Households	Total TV Households	
Estimated Station Totals * Average Weekly Circulation (2004) Average Daily Circulation (2004)	303,330 57,982	59,040 8,554	362,370 66,536 18,498	
Station OMA Total	Cable TV Households	Non-cable TV Households	Total TV Households	
Estimated Station Totals * Average Weekly Circulation (2004) Average Daily Circulation (2004)	292,820 55,670	59,040 8,554	351,860 64,224 18,067	
Other OMA Total	Cable TV Households	Non-cable TV Households	Total TV Households	
Estimated Station Totals * Average Weekly Circulation (2004) Average Dally Circulation (2004)	10,510 2,312	0	10,510 2,312 431	

^{*}Estimated station totals are sums of the Nielsen TV and Cable TV household estimates for each county in which the station registers viewing of more than 5% as per the Nielsen Survey Methods.

WCSH Ch. 6

Network Service: NBC.

Licensee: Pacific & Southern Co. Inc., 1100 Wilson Blvd., ArlIngton, VA 22234

Studio: One Congress Square, Portland, ME 04101

Mailing Address: One Congress Square, Portland, ME 04101.

Phone: 207-828-6666; 800-464-1213. Fax: 207-828-6610.

E-mail: info@wcsh6.com; dave.dundee@wcsh6.com

Web Site: http://www.wcsh6.com

Technical Facilities: Channel No. 6 (82-88 MHz). Authorized power: 100-kw visual, 20-kw aural. Antenna: 2001-ft above av. terrain, 1273-ft. above ground, 2503-ft. above sea level.

ve sea ievei.

Latitude 43° 51' 30" Longitude 70° 42' 41"

Transmitter: Winn Mountain, Sebago.

Digital Facilities: Channel No. 44 (650-656 MHz). Power: 1000-kw max. visual. Antenna: 1929-ft above av. terrain, 1204-ft. above ground, 2433-ft. above sea level.

Latitude 43° 51' 30" Longitude 70° 42' 41"

Note: Latitude and longitude coordinates shown are based on the North American Datum of 1927 (NAD 27) as currently required by the Mass Media Bureau of the FCC.

Satellite Earth Station: Satcom Technologies, 7-meter; M/A-Com receivers.

News Services: NBC News Channel, AP.

Ownership: Gannett Broadcasting Group (Group Owner).

Began Operation: December 1, 1953. Represented (sales): Blair Television.

Represented (legal):

Represented (engineering): Denny & Associates PC.

Personnel:

Steve Thaxton, President & General Manager.

Stuart Pruzansky, General Sales Manager.

Lila Saindon, Local Sales Manager.

Pat Archamboult, National Sales Manager.

Mike Curry, News Director.

Dave Mundee, Chief Engineer.

Pam Remieres, Business Manager.

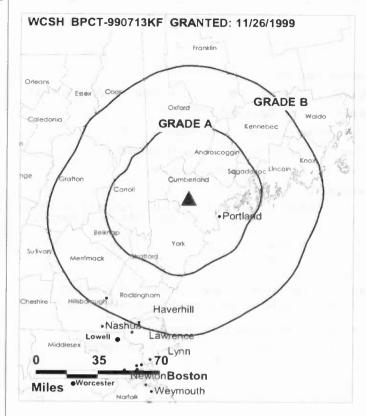
Mike Marshall, Program & Promotions Director.

Debbie Briggs, Marketing Director

Paul Doughty, Production Manager.

Stephanie Elston, Traffic Manager.

Charlene Belanger, Community Relations Manager.



© 2005 Warren Communications News

Fred Nutter, Public Affairs & Editorial Director.

Rates: On request.

City of License: Portland. Station DMA: Portland-Auburn, ME. Rank: 74.

Circulation © 2004 Nielsen. Coverage based on Nielsen study

GrandTotal	Cable TV Households	Non-cable TV Households	Total TV Households
Estimated Station Totals * Average Weekly Circulation (2004) Average Daily Circulation (2004)	438,380 251,941	137,400 62,533	575,780 314,474 182,649
C			

Station OMA Total	Cable	Non-cable	Total
	TV Households	TV Households	TV Households
Estimated Station Totals * Average Weekly Circulation (2004) Average Daily Circulation (2004)	302,050 229,926	91,590 55,246	393,640 285,172 172,154

Other OMA Total	Cable	Non-cable	Total
	TV Households	TV Households	TV Households
Estimated Station Totals * Average Weekly Circulation (2004) Average Daily Circulation (2004)	136,330 22,015	45,810 7,287	182,140 29,302 10,495

[&]quot;Estimated station totals are sums of the Nielsen TV and Cable TV household estimates for each county in which the station registers viewing of more than 5% as per the Nielsen Survey Methods.

WCSH-DT Ch. 44

Network Service: NBC.

Grantee: Pacific & Southern Co. Inc., One Congress Square, Portland, ME 04101-3801.

Studio: One Congress Square, Portland, ME 04101.

Mailing Address: One Congress Square, Portland, ME 04101.

Phone: 207-828-6666; 800-464-1213. Fax: 207-826-6630.

E-mail: info@wcsh6.com;dave.dundee@wcsh6.com

Web Site: http://www.wcsh6.com

Technical Facilities: Channel No. 44 (650-656 MHz). Authorized power: 1000-kw max. visual. Antenna: 1929-ft above av. terrain, 1204-ft. above ground, 2433-ft.

above sea level.

Latitude 43° 51' 30" Longitude 70° 42' 41"

Note: Latitude and longitude coordinates shown are based on the North American Datum of 1927 (NAD 27) as currently required by the Mass Media Bureau of the FCC.

Ownership: Gannett Broadcasting Group (Group Owner).

Began Operation: April 29, 2002. Standard Definition. Operating under Special Temporary Authority at 500-kw max. visual.

Represented (sales): Blair Television.

Personnel:

Steve Thaxton, President & General Manager.

Stuart Pruzansky, General Sales Manager.

Lila Saindon, Local Sales Manager.

Pat Archamboult, National Sales Manager.

Pam Remieres, Business Manager.

Mike Curry, News Director.

Dave Mundee, Chief Engineer.

Mike Marshall, Program & Promotions Director.

Debbie Briggs, Marketing Director.

Paul Doughty, Production Manager.

Stephanie Elston, Traffic Manager.

Charlene Belanger, Community Relations Manager.

Fred Nutter, Public Affairs & Editorial Director.

City of License: Portland. Station DMA: Portland-Aubum, ME. Rank: 74.

WGME-DT Ch. 38

Network Service: CBS.

Grantee: WGME Licensee LLC, 10706 Beaver Dam Rd., Cockeysville, MD 21030.

Studio: 1335 Washington Ave., Portland, ME 04103.

Mailing Address: 1335 Washington Ave., Portland, ME 04103.

Phone: 207-797-1313. Fax: 207-878-3205.

E-mail: acartwri@wgme.com Web Site: http://www.wgme.com

Technical Facilities: Channel No. 38 (614-620 MHz). Authorized power: 1000-kw

max. visual. Antenna: 1611-ft above av. terrain, 1565-ft. above ground.

Longitude

43° 70°

551 291

28"

Note: Latitude and longitude coordinates shown are based on the North American Datum of 1927 (NAD 27) as currently required by the Mass Media Bureau of the FCC.

Ownership: Sinclair Broadcast Group Inc. (Group Owner).

Began Operation: April 19, 2002. Standard Definition. Operating under Special

Temporary Authority at 100-kw max. visual.

Represented (sales): Millennium Sales & Marketing

Personnel:

Alan Cartwright, General Manager.

Gary Legters, Operations Manager.

Don Barr, General Sales Manager.

George Baines, Local Sales Manager.

Sue Bonin, National Sales Manager.

Dave Kaplar, News Director.

Craig Clark, Chief Engineer.

Staphanie Cook, Business Manager.

Kate Reilly, Program Coordinator.

Jerry Mocciola, Promotion Director.

John Shrank, Production Manager.

Kelly Dendy, Traffic Manager.

City of License: Portland. Station DMA: Portland-Aubum, ME. Rank: 74.

WGME-TV Ch. 13

Network Service: CBS

Licensee: Sinclair Communications Inc., 10706 Beaver Dam Rd., Cockeysville, MD 21030.

Studio: 1335 Washington Ave., Portland, ME 04103

Mailing Address: 1335 Washington Ave., Portland, ME 04103.

Phone: 207-797-1313. Fax: 207-878-7482.

E-mail: acartwri@wgme.com
Web Site: http://www.wgme.com

Technical Facilities: Channel No. 13 (210-216 MHz). Authorized power: 295-kw max. visual, 29.5-kw aural. Antenna: 1516-ft above av. terrain, 1562-ft. above ground, 1988-ft. above sea level.

DOVE SEA IEVEI.

Latitude 43° 55' 29" Longitude 70° 29' 29"

Transmitter: Brown Hill, approx. 2-mi. NE of Raymond.

Digital Facilities: Channel No. 38 (614-620 MHz). Power: 1000-kw max. visual. Antenna: 1611-ft above av. terrain, 1565-ft. above ground.

Latitude 43° 55' 28' Longitude 70° 29' 28'

FCC Digital File Number: BPCDT-19991028ACC. Granted: September 27, 2001.

Note: Latitude and longitude coordinates shown are based on the North American Datum of 1927 (NAD 27) as currently required by the Mass Media Bureau of the FCC.

News Services: AP, CBS Newspath.

Ownership: Sinclair Broadcast Group Inc. (Group Owner).

Began Operation: May 16, 1954. Sale to present owner by Guy Gannett Communications approved by FCC April 5, 1999 (Television Digest, Vol. 38:36, 37).

Represented (sales): Millennium Sales & Marketing.

Represented (legal): Dow, Lohnes & Albertson PLLC.

Represented (engineering): Lohnes & Culver.

Personnel:

Alan Cartwright, General Manager.

Gary Legters, Operations Manager.

Don Barr, General Sales Manager.

George Baines, Local Sales Manager.

Sue Bonin, National Sales Manager.

Dave Kaplar, News Director.

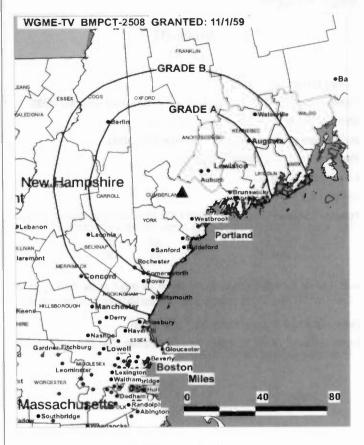
Craig Clark, Chief Engineer.

Stephanie Cook, Business Manager.

Kate Reilly, Program Coordinator.

John Shrank, Production Director.

Jerry Mocciola, Promotion Director.



© 2005 Warren Communications News

Kelly Dendy, Traffic Manager

Highest 30 Sec. Rate: \$1000.

City of License: Portland. Station DMA: Portland-Auburn, ME. Rank: 74.

Circulation © 2004 Nielsen. Coverage based on Nielsen study

GrandTotal	Cable TV Households	Non-cable TV Households	Total TV Households	
Estimated Station Totals * Average Weekly Circulation (2004) Average Daily Circulation (2004)	359,960 234,193	104,580 53,074	464,540 287,267 145,858	
Station DMA Total	Cable	Non-cable	Total	

Station DMA Total	Cable	Non-cable	Total
	TV Households	TV Households	TV Households
Estimated Station Totals * Average Weekly Circulation (2004) Average Daily Circulation (2004)	302,050 210,987	91,590 51,253	393,640 262,240 134,623

Other DMA Total	Cable	Non-cable	Total
	TV Households	TV Households	TV Households
Estimated Station Totals * Average Weekly Circulation (2004) Average Daily Circulation (2004)	57,910 23,206	12,990 1,821	70,900 25,027 11,235

^{*}Estimated station totals are sums of the Nielsen TV and Cable TV household estimates for each county in which the station registers viewing of more than 5% as per the Nielsen Survey Methods.

WPXT Ch. 51

Network Service: WBN.

Licensee: HMW Inc., 2320 Congress St., Portland, ME 04102.

Studio: 4 Ledgeview Dr., Westbrook, ME 04092.

Mailing Address: 4 Ledgeview Dr., Westbrook, ME 04092.

Phone: 207-774-0051. Fax: 207-774-6849.

E-mail: maineswb@ourmaine.com
Web Site: http://www.ourmaine.com

Technical Facilities: Channel No. 51 (692-698 MHz). Authorized power: 3011-kw max_visual, 301-kw aural. Antenna: 917-ft above av. terrain, 697-ft. above ground,

1177-ft. above sea level.

Latitude 43° 51' 05.5" Longitude 70° 19' 40"

Transmitter: 2.5-mi, S of Gray.

Digital Facilities: Channel No. 4 (66-72 MHz). Power: 750-kw visual. Antenna: 869-ft above av. terrain, 643-ft. above ground, 1122-ft. above sea level.

Latitude 43° 51' 006" Longitude 70° 19' 40"

FCC Digital File Number: BPCDT-980825KF. Granted: June 14, 2004.

Note: Latitude and longitude coordinates shown are based on the North American Datum of 1927 (NAD 27) as currently required by the Mass Media Bureau of the FCC.

Multichannel TV Sound: Stereo only.

Satellite Earth Stations: Transmitter Comark; Vertex, Ku-band; Scientific-Atlanta, Ku-band; Comtech, C-band; Chapparal, C-band; Standard Communications, Scientific-Atlanta, Pinzone, M/A-Com receivers.

LMA: Local marketing agreement with WPME (U), Lewiston.

Ownership: Pegasus Communications Corp. (Group Owner)

Began Dperation: September 14, 1986. Transfer of control to John W. Bride approved by FCC October 6, 1986. Sale to present owner approved by FCC May 17, 1996 (Television Digest, Vol. 36:6).

Represented (sales): Petry Television Inc.

Represented (legal): Shaw Pittman.

Personnel:

Ann Gagne, General Manager.

Todd Leddy, Promotion Manager.

Laurie Nappi, Program Director.

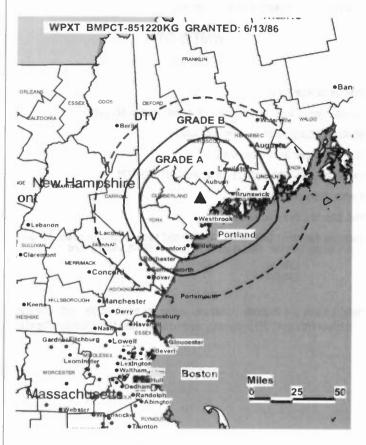
Roy Duellette, Chief Engineer.

Dennis Holland, General Sales Manager.

Dan Mecca, National Sales Manager.

Pat Washburn, News Director.

Vicki Hamlin-Zahn, Traffic Manager.



© 2005 Warren Communications News

Rates: On request

City of License: Portland. Station DMA: Portland-Auburn, ME. Rank: 74.

Circulation © 2004 Nielsen. Coverage based on Nielsen study.

GrandTotal	Cable	Non-cable	Total
	TV Households	TV Households	TV Households
Estimated Statlon Totals * Average Weekly Circulation (2004) Average Daily Circulation (2004)	303,330 93,354	69,920 10,564	373,250 103,918 34,345
Station DMA Total	Cable	Non-cable	Total
	TV Households	TV Households	TV Households
Estimated Station Totals * Average Weekly Circulation (2004) Average Daily Circulation (2004)	292,820 89,318	69,920 10,564	362,740 99,882 33,672
Other DMA Total	Cable	Non-cable	Total
	TV Households	TV Households	TV Households
Estimated Station Totals * Average Weekly Circulation (2004) Average Daily Circulation (2004)	10,510 4,036	0	10,510 4,036 673

^{*}Estimated station totals are sums of the Nielsen TV and Cable TV household estimates for each county in which the station registers viewing of more than 5% as per the Nielsen Survey Methods.

Maine - Portland-Poland Spring

WMTW-DT Ch. 46

Network Service: ABC.

Grantee: Hearst-Argyle Properties Inc., Box 1800, Raleigh, NC 27602.

Studio: 477 Congress St., Portland, ME 04101.

Mailing Address: Box 8, Aubum, ME 04212.

Phone: 207-782-1800; 207-775-1800. Fax: 207-783-7371.

E-mail: kbauder@wmtw.com

Web Site: http://www.wmtw.com

Technical Facilities: Channel No. 46 (662-668 MHz). Authorized power: 1000-kw max. visual. Antenna: 1993-ft above av. terrain, 1558-ft. above ground.

Latitude Longitude 43°

50'

44"

Note: Latitude and longitude coordinates shown are based on the North American Datum of 1927 (NAD 27) as currently required by the Mass Media Bureau of the FCC.

Ownership: Hearst-Argyle Television Inc. (Group Owner).

Began Operation: Station operating under Special Temporary Authority; no on-air date

Represented (legal): Brooks, Pierce, McLendon, Humphrey & Leonard.

Personnel:

Ken Bauder, President & General Manager.

Gary Jensen, General Sales Manager.

Douglas Alpert, National Sales Manager.

David Baer, News Director.

Jack Conner, Engineering Director.

John MacMillan, Controller.

Carey O'Neill, Marketing Director.

John Gregory, Production Manager.

Darlene Sterling, Traffic Manager.

City of License: Poland Spring. Station DMA: Portland-Auburn, ME. Rank: 74.

WMTW-TV Ch. 8

Network Service: ABC.

Licensee: Hearst-Argyle Properties Inc., Box 1800, Raleigh, NC 27602.

Studio: 477 Congress St., Portland, ME 04101.

Mailing Address: Box 8, Auburn, ME 04212.

Phone: 207-782-1800 (Studio); 207-775-1800 (Sales). Fax: 207-783-7371.

E-mail: wmtwviewerlink@wmtw.com

Web Site: http://www.wmtw.com

Technical Facilities: Channel No. 8 (180-186 MHz). Authorized power: 105-kw visual, 17.4-kw aural. Antenna: 3871-ft above av. terrain, 120-ft. above ground, 6374-ft. above sea level

Latitude 44° 16' 13" Longitude 71° 18' 13"

Holds CP for change to 316-kw visual, 1995-ft above av. terrain, 1631-ft. above ground, 2513-ft. above sea level; lat. 43° 50' 44° , long. 70° 45' 43° , transmitter to 1.2-mi NE of intersection of State Rfe. 113 & High Rd., Baldwin. BPCT-960422KE.

Transmitter: Mount Washington, NH.

Digital Facilities: Channel No. 46 (662-668 MHz), Power: 1000-kw max, visual. Antenna: 1993-ft above av. terrain, 1558-ft, above ground.

1993-π above av. terrain, 1558-π, above ground.

Latitude 43° 50' 44' Longitude 77° 45' 43

FCC Digital File Number: BPCDT-19991101AGK. Granted: June 08, 2001.

Note: Latitude and longitude coordinates shown are based on the North American Datum of 1927 (NAD 27) as currently required by the Mass Media Bureau of the FCC.

Multichannel TV Sound: Stereo only.

News Services: ABC NewsOne. AP.

Ownership: Hearst-Argyle Television Inc. (Group Owner).

Began Operation: August 31, 1954. Sale of 80% control to Dolphin Enterprises approved by FCC April 15, 1964 (Television Digest, Vol. 3:40, 41; 4:16). Sale to Mid New York Broadcasting (Harron) approved by FCC November 8, 1967 (Vol. 7:46). Name changed to WMTW Broadcast Group LLC upon sale of cable holdings to Adelphia Communications in 1999. Sale to present owner by WMTW Broadcast Group LLC approved by FCC May 11, 2004.

Represented (sales): HRP.

Represented (legal): Brooks, Pierce, McLendon, Humphrey & Leonard.

Personnel:

Ken Bauder, President & General Manager.

Gary Jensen, General Sales Manager.

Douglas Alpert, National Sales Manager.

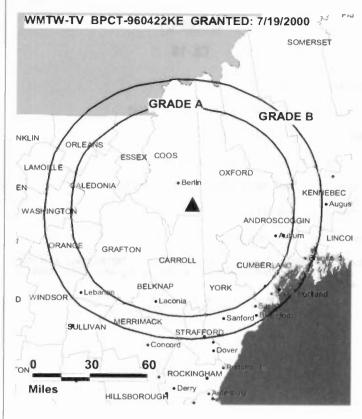
David Baer, News Director.

Jack Conner, Engineering Director.

John MacMillan, Controller.

Carey O'Neill, Marketing Manager.

John Gregory, Production Manager.



© 2005 Warren Communications News

Darlene Sterling, Traffic Manager.

Rates: On request.

City of License: Poland Spring. Station DMA: Portland-Auburn, ME. Rank: 74.

Circulation @ 2004 Nielsen. Coverage based on Nielsen study.

GrandTotal	Cable TV Households	Non-cable TV Households	Total TV Households
Estimated Station Totals * Average Weekly Circulation (2004) Average Daily Circulation (2004)	333,940 188,972	111,230 45,242	445,170 234,214 102,709
Station DMA Total	Cable TV Households	Non-cable TV Households	Total TV Households
Estimated Station Totals * Average Weekly Circulation (2004) Average Daily Circulation (2004)	302,050 177,338	91,590 43,618	393,640 220,956 99,182
Other DMA Total	Cable TV Households	Non-cable TV Households	Total TV Households
Estimated Station Totals * Average Weekly Circulation (2004) Average Daily Circulation (2004)	31,890 11,634	19,640 1,624	51,530 13,258 3 527

^{*}Estimated station totals are sums of the Nielsen TV and Cable TV household estimates for each county in which the station registers viewing of more than 5% as per the Nielsen Survey Methods.

WAGM-DT

Ch. 16

Network Service: CBS.

Licensee: NEPSK Inc., Box 1149, Presque Isle, ME 04769.

Studio: 12 Brewer Rd., Presque Isle, ME 04769.

Mailing Address: Box 1149, Presque Isle, ME 04769.

Phone: 207-764-4461; 800-393-9246. Fax: 207-764-5329.

E-mail: gwark@wagmtv.com

Web Site: http://www.wagm-tv.com

Technical Facilities: Channel No. 16 (482-488 MHz). Authorized power: 3-kw max. visual. Antenna: 1093-ft above av. terraln, 89-ft. above ground, 1670-ft. above sea

level.

Latitude 46° 33' 05' Longitude 67° 48' 36'

Note: Latitude and longitude coordinates shown are based on the North American Datum of 1927 (NAD 27) as currently required by the Mass Media Bureau of the FCC.

Ownership: NEPSK Inc. (Group Owner).

Began Operation: Station operating; no on-air date
Represented (sales): Continental Television Sales.

Personnel:

Gordon Wark, President & General Manager.

Kelly Landeen, Local Sales Manager.

Linda Connelly, National & Regional Sales Manager & Program Director.

Jon Gulliver, News Director.

Gene Brewer, Engineering Director.

Cathy Donovan, Chief Financial Officer.

Dylan Robinett, Promotion Director.

City of License: Presque Isle. Statlon DMA: Presque Isle, ME. Rank: 203.

WAGM-TV Ch. 8

Network Service: CBS.

Licensee: NEPSK Inc., 12 Brewer Road, Presque Isle, ME 04096.

Studio: 12 Brewer Rd., Presque Isle, ME 04769.

Mailing Address: Box 1149, Presque Isle, ME 04769.

Phone: 207-764-4461; 800-393-9246. Fax: 207-764-5329.

E-mail: gwark@wagm-tv.com

Web Site: http://www.wagm-tv.com

Technical Facilities: Channel No. 8 (180-186 MHz). Authorized power: 120-kw visual. Antenna: 1148-ft above av. terrain, 138-ft, above ground, 1722-ft, above sea level.

Latitude 46° 33' 04" Longitude 67° 48' 35"

Transmitter: Mars Hill, 3.6-mi. NE of center of Mars Hill Community.

Digital Facilities: Channel No. 16 (482-488 MHz). Power: 3-kw max. visual. Antenna: 1093-ft above av. terrajn, 89-ft. above ground, 1670-ft. above sea level.

Latitude 46° 33' 05" Longitude 67° 48' 36"

FCC Digital File Number: BPCDT-19991021ACE, Granted: August 05, 2003,

Note: Latitude and longitude coordinates shown are based on the North American Datum of 1927 (NAD 27) as currently required by the Mass Media Bureau of the FCC.

Ownership: NEPSK Inc. (Group Owner).

Began Operation: October 13, 1956. Sale of 94.8% to Hildreth family by Harold Glidden approved by FCC September 19, 1956 (Television Digest, Vol. 13:39). Sale to present owner approved by FCC February 8, 1984. Sale to Max Media Properties LLC approved by FCC February 18, 1999 but never consummated.

Represented (sales): Continental Television Sales.

Represented (legal): Koteen & Naftalin LLP

Represented (engineering): Denny & Associates PC.

Personnel:

Gordon Wark. President & General Manager.

Kelly Landeen, Local Sales Manager.

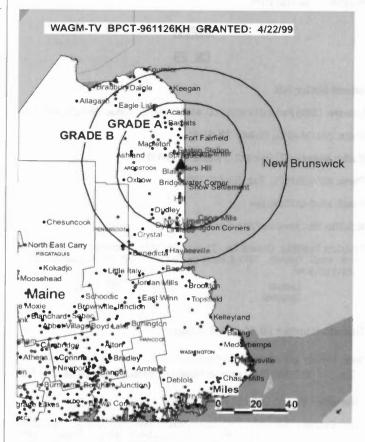
Linda Connolly, National & Regional Sales Manager & Program Director

Jon Gulliver, News Director.

Gene Brewer, Engineering Director.

Cathy Donovan, Chief Financial Officer.

Dylan Robinett, Promotion Director.



© 2005 Warren Communications News

Rates: On request.

City of License: Presque Isle. Station DMA: Presque Isle, ME. Rank: 203.

Circulation © 2004 Nielsen, Coverage based on Nielsen study

GrandTotal	Cable TV Households	Non-cable TV Households	Total TV Households	
Estimated Station Totals * Average Weekly Circulation (2004) Average Daily Circulation (2004)	18,350 16,020	11,580 6,392	29,930 22,412 15,504	
Station DMA Total	0-11-	41		

Station DMA Total	Cable	Non-cable	Total
	TV Households	TV Households	TV Households
Estimated Station Totals * Average Weekly Circulation (2004) Average Daily Circulation (2004)	18,350 16,020	11,580 6,392	29,930 22,412 15,504

^{*}Estimated station totals are sums of the Nielsen TV and Cable TV household estimates for each county in which the station registers viewing of more than 5% as per the Nielsen Survey Methods.

WPF0

Ch. 23

Network Service: FOX.

Licensee: CMCG Portland License LLC, 4414 Tejon Rd., Toledo, OH 43623-2554

Studio: 233 Oxford St., Portland, ME 04101

Mailing Address: 233 Oxford St., Portland, ME 04101.

Phone: 207-828-0023. Fax: 207-347-7323.

E-mail: info@fox23me.com

Web Site: http://www.fox23me.com

Technical Facilities: Channel No. 23 (524-530 MHz). Authorized power: 5000-kw max. visual. Antenna: 1011-ft above av. terraln, 604-ft. above ground, 1293-ft. above sea level.

Latitude 44° 09' 16" Longitude 70° 00' 37"

Transmitter: Danforth Hill, 10-mi. ENE of Augusta

Note: Latitude and longitude coordinates shown are based on the North American Datum of 1927 (NAD 27) as currently required by the Mass Media Bureau of the FCC.

Ownership: CMCG St. Croix LLC (Group Owner).

Began Operation: August 27, 1999. Sale to present owner by Paxson Communications Corp. approved by FCC February 7, 2003. Transfer of control to Paxson Communications Corp. by WinStar Communications Inc. approved by FCC September 4, 1998.

Represented (legal): Shook Hardy & Bacon LLP.

Represented (engineering): Bond & Pecaro Inc.

Personnel:

Mitch Lambert, Vice President & General Manager.

Tom MacArthur, General Sales Manager.

Michael Grant, Local Sales Manager.

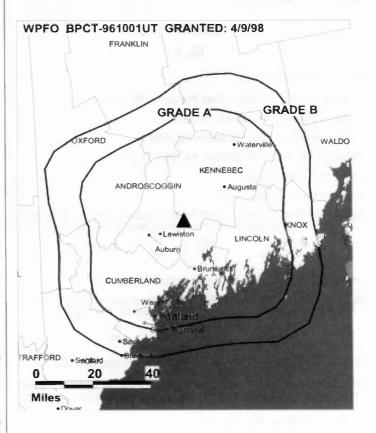
Karen Bowen, Business Manager.

Jennifer Van Der Werf, Promotions & Programming Manager.

Cathy Robbins, Traffic Manager.

Rates: On request.

City of License: Waterville. Station DMA: Portland-Aubum, ME. Rank: 74.



© 2005 Warren Communications News

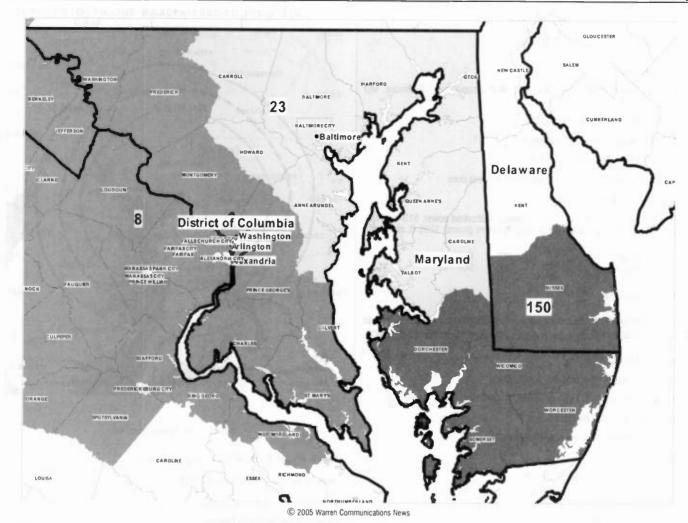
Circulation © 2004 Nielsen. Coverage based on Nielsen study.

GrandTotal	Cable TV Households	Non-cable TV Households	Total TV Households	
Estimated Station Totals * Average Weekly Circulation (2004) Average Dally Circulation (2004)	307,900 93,942	72,580 11,673	380,480 105,615 26,891	
Station DMA Total	Cable	Non-cable	Total	

Station DMA Total	Cable	Non-cable	Total
	TV Households	TV Households	TV Households
Estimated Station Totals * Average Weekly Circulation (2004) Average Dally Circulation (2004)	292,820 90,744	62,520 11,090	355,340 101,834 25,951

Other DMA Total	Cable	Non-cable	Total
	TV Households	TV Households	TV Households
Estimated Station Totals * Average Weekly Circulation (2004) Average Daily Circulation (2004)	15,080 3,198	10,060 583	25,140 3,781 940

^{*}Estimated station totals are sums of the Nielsen TV and Cable TV household estimates for each county in which the station registers viewing of more than 5% as per the Nielsen Survey Methods.



MARKET	ARKET NIELSEN DMA TV HOUSEHOLDS	
Washington, DC (Hagerstown, MD)	2,241,610	8
Baltimore, MD		23
Salisbury, MD	146,510	150

MARKET AREA COMMERCIAL STATIONS

WBDC-DT (51); WBDC-TV (50); WDCA-DT (35); WDCA (20); WFDC-TV (14); WHAG-DT (55); WHAG-TV (25); WJAL (68); WJLA-DT (39); WJLA-TV (7); WPXW-DT (43); WPXW (66); WRC-DT (48); WRC-TV (4); WTTG-DT (36); WTTG (5); WUSA-DT (34); WUSA (9); WWPX-DT (12); WWPX (60)

WBAL-DT (59); WBAL-TV (11); WBFF-DT (46); WBFF (45); WJZ-DT (38); WJZ-TV (13); WMAR-DT (52); WMAR-TV (2); WNUV-DT (40); WNUV (54); WUTB-DT (41); WUTB (24)

WBOC-DT (21); WBOC-TV (16); WMDT-DT (53); WMDT (47)

Maryland <u>Digital</u> Station Totals as	1aryland <u>Digital</u> Station Totals as of December 1, 200				
	VHF	UHF	TOTAL		
Commercial Television	0	9	9		
Educational Television	0	4	4		
	0	13	13		

Maryland Analog Station Totals as of December 1, 2004				
	VHF	UHF	TOTAL	
Commercial Television	3	7	10	
Educational Television	0	6	6	
	3	13	16	

WBAL-DT Ch. 59

Network Service: NBC.

Licensee: WBAL Hearst-Argyle Television Inc., 3800 Hooper Ave., Baltimore, MD

21211.

Studio: 3800 Hooper Ave., Baltimore, MD 21211.

Mailing Address: 3800 Hooper Ave., Baltimore, MD 21211.

Phone: 410-467-3000. Fax: 410-338-6526

E-mail: 11news@thewbalchannel.com; banderson@hearst.com

Web Site: http://www.thewbalchannel.com

Technical Facilities: Channel No. 59 (740-746 MHz). Authorized power: 513-kw max. visual. Antenna: 1024-ft above av. terrain, 981-ft. above ground, 1299-ft. above sea

level.

Latitude 39° 20' 005" Longitude 76° 39' 003"

Transmitter: Television Hill.

Note: Latitude and longitude coordinates shown are based on the North American Datum of 1927 (NAD 27) as currently required by the Mass Media Bureau of the FCC.

Multichannel TV Sound: Stereo only.

Ownership: Hearst-Argyle Television Inc. (Group Owner).

Began Operation: December 8, 1999. Standard Definition.

Represented (sales): Eagle Television Sales.

Represented (engineering): Denny & Associates PC

Personnel:

William Fine, President & General Manager.

Jordan Wertleib, General Sales Manager.

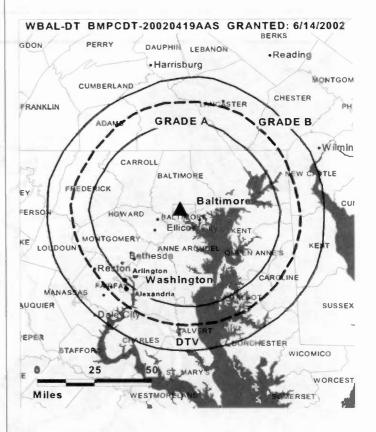
Joshua Nair, National Sales Manager.

Barbara Anderson, Local Sales Manager.

Michelle Butt, News Director.

Hank Volpe, Chief Engineer.

Ellie McShea, Business Manager.



© 2005 Warren Communications News

Wanda Draper, Public Affairs & Program Director.

Mike Winner, Marketing Sales Manager.

Peter Schnell, Production Director.

Victoria Rose, Research Director.

Russ Nelligan, Creative Services Director.

Kate Cremen, Traffic Manager.

City of License: Baltimore. Station DMA: Baltimore, MD. Rank: 23.

WBAL-TV Ch. 11

Network Service: NBC.

Licensee: WBAL Hearst-Argyle Television Inc., 3800 Hooper Ave., Baltimore, MD

21211

Studio: 3800 Hooper Ave., Baltimore, MD 21211.

Mailing Address: 3800 Hooper Ave., Baltimore, MD 21211.

Phone: 410-467-3000. Fax: 410-338-6526.

E-mail: 11news@thewbalchannel.com; banderson@hearst.com

Web Site: http://www.thewbalchannel.com

Technical Facilities: Channel No. 11 (198-204 MHz). Authorized power: 316-kw visual, 31.6-kw aural. Antenna: 981-ft above av. terrain, 938-ft. above ground,

1257-ft. above sea level.

Latitude 39° 20' 05" Longitude 76° 39' 03"

Transmitter: 3800 Hooper Ave.

Digital Facilities: Channel No. 59 (740-746 MHz). Power: 513-kw max. visual. Antenna: 1024-ft above av. terraln, 981-ft. above ground, 1299-ft. above sea level.

Latitude 39° 20' 005" Longitude 76° 39' 003"

FCC Digital File Number: BMPCDT-20020419AAS. Granted: June 14, 2002.

Note: Latitude and longitude coordinates shown are based on the North American Datum of 1927 (NAD 27) as currently required by the Mass Media Bureau of the FCC.

Multichannel TV Sound: Stereo and separate audio program.

Satellite Earth Stations: Transmitter Larcan; Andrew, 4.5-meter KC-band; Sat-com Technologies, 5.5-meter Ku-band; Scientific-Atlanta, 7-meter C-band; Scientific-Atlanta, M/A-Com, Agile Omni receivers.

AM Affiliate: WBAL, 50-kw, 1090 kHz (NBC).

FM Affiliate: WIYY, 20-kw, 97.9 MHZ (No. 250), 960-ft. SNG Mobile Dish: Wolf Coach Powertruck, Ku-band.

News Services: UPI, Conus, CNN Newsource, AP.
Ownership: Hearst-Argyle Television Inc. (Group Owner).

Began Operation: March 11, 1948.

Represented (sales): Eagle Television Sales.

Represented (legal): Brooks, Pierce, McLendon, Humphrey & Leonard.

Personnel:

William Fine, President & General Manager.

Jordan Wertlieb, General Sales Manager.

Barbara Anderson, Local Sales Manager.

Joshua Nair, National Sales Manager.

Michelle Butt, News Director.

Hank Volpe, Chief Engineer.

Jeanna Stanley, Business Manager.

Mike Winner, Marketing Sales Manager.

Peter Schnell, Production Director.



© 2005 Warren Communications News

Victoria Rose, Research Director.

Russ Nelligan, Creative Services Director.

Wanda Draper, Public Affairs & Program Director.

Kate Cremen, Traffic Manager.

Rates: On request.

City of License: Baltimore. Station DMA: Baltimore, MD. Rank: 23.

Circulation © 2004 Nielsen. Coverage based on Nielsen study

Gran dT otal	Cable	Non-cable	Total
	TV Households	TV Households	TV Households
Estimated Station Totals * Average Weekly Circulation (2004) Average Daily Circulation (2004)	1,364,670 667,322	457,450 222,845	1,822,120 890,167 459,295
Station DMA Total	Cable	Non-cable	Total
	TV Households	TV Households	TV Households
Estimated Station Totals * Average Weekly Circulation (2004) Average Daily Circulation (2004)	794,970 546,756	280,100 205,361	1,075,070 752,117 410,706
Other DMA Total	Cable	Non-cable	Total
	TV Households	TV Households	TV Households
EstImated Station Totals * Average Weekly Circulation (2004) Average Daily Circulation (2004)	569,700 120,566	177,350 17,484	747,050 138,050 48,589

^{*}Estimated station totals are sums of the Nielsen TV and Cable TV household estimates for each county in which the station registers viewing of more than 5% as per the Nielsen Survey Methods.

WBFF Ch. 45

Network Service: FOX

Licensee: Chesapeake Television Licensee LLC, 10706 Beaver Dam Rd., Cockeysville, MD 21030

Studio: 2000 W. 41st St., Baltimore, MD 21211-1420.

Mailing Address: 2000 W. 41st St., Baltimore, MD 21211-1420.

Phone: 410-467-4545. Fax: 410-467-5090.

E-mail: news@foxbaltimore.com; lcastrio@foxbaltimore.com

Web Site: http://www.foxbaltimore.com

Technical Facilities: Channel No. 45 (656-662 MHz). Authorized power: 1292-kw max, visual. Antenna: 1238-ft above av. terrain, 1259-ft. above ground, 1549-ft. above sea level

Latitude

Longitude

39° 76° 201 381

10" 59

Holds CP for change to 1290-kw max. visual, 1258-ft above av. terrain, 1264-ft. above ground, 1533-ft. above sea level; BMPCT-20030116AAX.

Transmitter: 0.24-mi. NNW of intersection of Hooper Ave. & 41st St., Baltimore.

Digital Facilities: Channel No. 46 (662-668 MHz). Power: 955-kw max, visual Antenna: 1243-ft above av. terrain, 1247-ft. above ground, 1516-ft. above sea level.

Longitude

76°

20 10°

FCC Digital File Number: BPCDT-980803KR. (pending).

Note: Latitude and longitude coordinates shown are based on the North American Datum of 1927 (NAD 27) as currently required by the Mass Media Bureau of the FCC.

LMA: Local marketing agreement with WNUV (W), Baltimore

Ownership: Sinclair Broadcast Group Inc. (Group Owner)

Began Operation: April 11, 1971.

Represented (sales): Millennium Sales & Marketing

Represented (legal): Shaw Pittman.

Represented (engineering): Carl T. Jones Corp.

Personnel:

William Fanshawe, General Manager.

Russell Lucas, Operations Manager

Lou Castriota, General Sales Manager.

Greg Sodana, National Sales Manager.

Scott Livingston, News Director.

Dennis Winters, Chief Engineer.

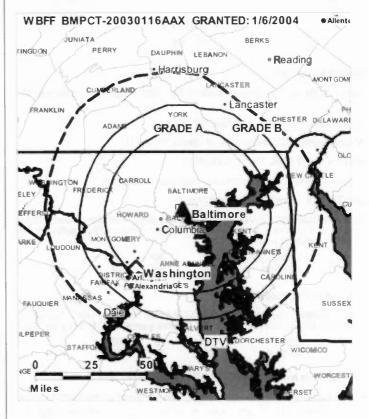
William Murphy, Business Manager.

David Hackney, Chief Financial Officer.

Mary Press, Program Director.

Peter Ferraro, Promotion Manager.

Dwight Weems, Production Manager



© 2005 Warren Communications News

Wendy Fodel, Research Director

Sharon Hennegan, Traffic Manager

Sharon Wylle, Public Affairs Manager.

Highest 30 Sec. Rate: \$4000.

City of License: Baltimore. Station DMA: Baltimore, MD. Rank: 23

Circulation © 2004 Nielsen, Coverage based on Nielsen study

GrandTotal	Cable	Non-cable	Total
	TV Households	TV Households	TV Households
Estimated Station Totals * Average Weekly Circulation (2004) Average Dally Circulation (2004)	812,890 423,139	353,920 153,829	1,166,810 576,968 216,652

Station DMA Total	Cable	Non-cable	Total
	TV Households	TV Households	TV Households
Estimated Station Totals * Average Weekly Circulation (2004) Average Daily Circulation (2004)	794,970 417,863	280,100 148,594	1,075,070 566,457 214,449

Other DMA Total	Cable	Non-cable	Total
	TV Households	TV Households	TV Households
Estimated Station Totals * Average Weekly Circulation (2004) Average Daily Circulation (2004)	17,920 5,276	73,820 5,235	91,740 10,511 2,203

^{*}Estimated station totals are sums of the Nielsen TV and Cable TV household estimates for each county in which the station registers viewing of more than 5% as per the Nielsen Survey Methods

WBFF-DT Ch. 46

Network Service: FOX

Licensee: Chesapeake Television License Inc., 10706 Beaver Dam Rd., Cockeysville,

MD 21030.

Studio: 2000 W. 41st St., Baltimore, MD 21211-1420.

Mailing Address: 2000 W. 41st St., Baltimore, MD 21211-1420.

Phone: 410-467-4545. Fax: 410-467-5090.

E-mail: news@foxbaltimore.com; lcastrio@foxbaltimore.com

Web Site: http://www.foxbaltimore.com

Technical Facilities: Channel No. 46 (662-668 MHz), Authorized power: 955-kw max. visual. Antenna: 1243-ft above av. terrain, 1247-ft. above ground, 1516-ft. above

sea level.

39° Latitude 20' 38' 59" Longitude

Transmitter: 3900 Hooper Ave.

Note: Latitude and longitude coordinates shown are based on the North American Datum of 1927 (NAD 27) as currently required by the Mass Media Bureau of the FCC.

Ownership: Sinclair Broadcast Group Inc. (Group Owner).

Began Operation: March 30, 2000. Standard Definition. Represented (sales): Millennium Sales & Marketing

Personnel:

William Fanshawe, General Manager.

Russell Lucas, Operations Manager.

Lou Castriota, General Sales Manager.

Greg Sodana, National Sales Manager.

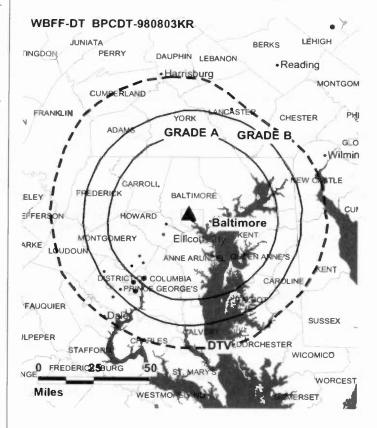
Scott Livingston, News Director.

Dennis Winters, Chief Engineer.

William Murphy, Business Manager.

David Hackney, Chief Financial Officer.

Mary Press, Program Director.



© 2005 Warren Communications News

Peter Ferraro, Promotion Director.

Dwight Weems, Production Manager.

Wendy Fodel, Research Director.

Sharon Hennegan, Traffic Manager.

Sharon Wylle, Public Affairs Manager

Rates: On request.

City of License: Baltimore. Station DMA; Baltimore, MD. Rank: 23.

WJZ-DT Ch. 38

Network Service: CBS.

Licensee: Viacom Inc., 2000 K St. NW, Suite 725, Washington, DC 20006.

Studio: Television Hill, 3725 Malden Ave., Baltimore, MD 21211.

Mailing Address: 3725 Malden Ave., Television Hill, Baltimore, MD 21211.

Phone: 410-466-0013. Fax: 410-578-7502.

E-mail: newman]@wjz.com Web Site: http://www.wjz.com

Technical Facilities: Channel No. 38 (614-620 MHz). Authorized power: 522.4-kw max. visual. Antenna: 1024-ft above av. terrain, 978-ft. above ground, 1296-ft.

above sea level.

Latitude Longitude

39°

20'

05" 03"

Requests CP for change to 306-kw max. visual, 928-ft above av. terrain, 906-ft. above ground, 318-ft. above sea level; lat. 39° 20' 05° , long. 76° 39' 03° , BPCDT-20000516ABD.

Holds CP for change to 1000-kw max. visual; BPCDT-20000501ADV.

Transmitter: Television Hill, 3725 Malden Ave.

Note: Latitude and longitude coordinates shown are based on the North American Datum of 1927 (NAD 27) as currently required by the Mass Media Bureau of the FCC.

Ownership: Viacom Inc. (Group Owner).

Began Operation: April 7, 2000. High Definition.

Represented (legal): Leventhal, Senter & Lerman PLLC.

Personnel:

Jay Newman, Vice President & General Manager.

Fred Thomas, Broadcast Operations Manager.

David Morris, Director of Sales

John Kenealy, Local Sales Manager.

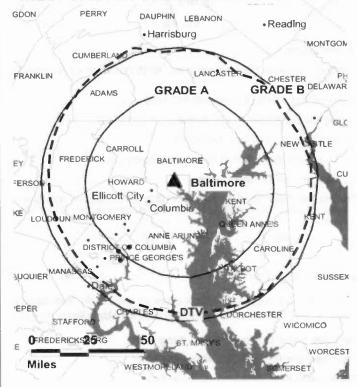
Michelle Willson, National Sales Manager.

Gail Bending, News Director.

Rick Seaby, Director of Broadcast Operations & Engineering

Pete Mentch, Engineering Manager.

WJZ-DT BPCDT-980724KL GRANTED: 8/17/1998



© 2005 Warren Communications News

Bob Imhoff, Controller

Brenda Comfort, Assistant controller.

Michelle Dowd-Wood, Program Administrator.

Ruth Heltne-Carlin, Marketing & Development Director.

Donna Bertling, Promotion & Creative Services Director.

Susan Otradovec, Public Affairs Manager.

Rates: On request.

City of License: Baltimore. Station DMA: Baltimore, MD. Rank: 23.

WJZ-TV Ch. 13

Network Service: CBS.

Licensee: Viacom Inc., 2000 K St. NW, Suite 725, Washington, DC 20006.

Studio: Television Hill, 3725 Malden Ave., Baltimore, MD 21211.

Mailing Address: 3725 Malden Ave., Television Hill, Baltimore, MD 21211.

Phone: 410-466-0013. Fax: 410-578-7502.

E-mail: newmanl@wjz.com
Web Site: http://www.wjz.com

Technical Facilities: Channel No. 13 (210-216 MHz). Authorized power: 316-kw visual, 31.6-kw aural. Antenna: 958-ft above av. terrain, 935-ft. above ground,

1253-ft. above sea level.

Latitude 39° 20' 05' Longitude 76° 39' 03"

Transmitter: Television Hill, 3725 Malden Ave.

Digital Facilities: Channel No. 38 (614-620 MHz). Power: 522.4-kw max. visual. Antenna: 1024-ft above av. terraln, 978-ft. above ground, 1296-ft. above sea level.

Latitude 39° 20' 05' Longitude 76° 39' 03'

Note: Latitude and longitude coordinates shown are based on the North American Datum of 1927 (NAD 27) as currently required by the Mass Media Bureau of the FCC.

Multichannel TV Sound: Stereo only

Satellite Earth Stations: Transmitter Harris; EASI, 4.6-meter KC-band; Andrew, 4.6-meter Ku-band; Andrew, 7.5-meter C-band; Standard Components receivers.

AM Affiliate: WJFK Baltimore 1300 AM. FM Affiliate: WLIF Baltimore 101.9 FM.

SNG Mobile Dish: Advent, 1.2-meter Ku-band.

News Services: CNN Newsource, CBS Newspath, AP

Ownership: Viacom Inc. (Group Owner).

Began Operation: November 2, 1948. Sale to Westinghouse Broadcasting by Ben & Herman Cohen families approved by FCC June 27, 1957 (Television Digest, Vol. 13:18, 19, 26). Sale to present owner from CBS Inc. approved by FCC May 3, 2000.

Represented (sales): CBS/Group W TV Sales.

Represented (legal): Leventhal, Senter & Lerman PLLC.

Personnel:

Jay Newman, Vice President & General Manager.

Fred Thomas, Broadcast Operation Manager

John Kenealy, Local Sales Manager.

David Morris, Director of Sales.

Michelle Wilson, National Sales Manager.

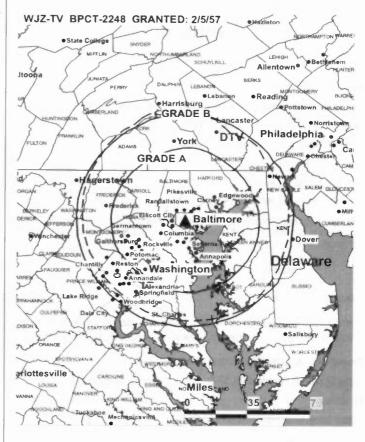
Gail Bending, News Director.

Rick Seaby, Director of Broadcast Operations & Engineering.

Pete Mentch, Engineering Manager.

Bob Imhoff, Controller.

Brenda Comfort, Assistant Controller



© 2005 Warren Communications News

Michelle Dowd-Wood, Program Administrator

Ruth Heltne-Carlin, Marketing & Development Director.

Donna Bertling, Promotion & Creative Services Director.

Susan Otradovec, Public Affairs Director.

Rates: On request.

City of License: Baltimore. Station DMA: Baltimore, MD. Rank: 23.

Circulation © 2004 Nielsen. Coverage based on Nielsen study

GrandTotal	Cable	Non-cable	Total
	TV Households	TV Households	TV Households
Estimated Station Totals * Average Weekly Circulation (2004) Average Daily Circulation (2004)	1,336,310 663,357	489,140 231,987	1,825,450 895,344 462,344
Station OMA Total	Cable	Non-cable	Total
	TV Households	TV Households	TV Households
Estimated Station Totals * Average Weekly Circulation (2004) Average Daily Circulation (2004)	794,970 548,972	280,100 209,627	1,075,070 758,599 417,020
Other OMA Total	Cable	Non-cable	Total
	TV Households	TV Households	TV Households
Estimated Station Totals * Average Weekly Circulation (2004) Average Daily Circulation (2004)	541,340 114,385	209,040 22,360	750,380 136,745 45,324

^{*}Estimated station totals are sums of the Nielsen TV and Cable TV household estimates for each county in which the station registers viewing of more than 5% as per the Nielsen Survey Methods.

WMAR-DT Ch. 52

Network Service: ABC.

Licensee: Scripps Howard Broadcasting Co., 312 Walnut St., Cincinnati, OH 45202.

Studio: 6400 York Rd., Baltimore, MD 21212.

Mailing Address: 6400 York Rd., Baltimore, MD 21212.

Phone: 410-377-2222. Fax: 410-377-3010.

E-mail: draman@wmar.com

Web Site: http://www.ABC2news.com

Technical Facilities: Channel No. 52 (698-704 MHz). Authorized power: 602.6-kw max. visual. Antenna: 1020-ft above av. terrain, 978-ft. above ground, 1296-ft.

05'

above sea level.

Latitude 39° 20' Longitude 76° 39'

Transmitter: 3724 Parkdale Ave.

Note: Latitude and longitude coordinates shown are based on the North American Datum of 1927 (NAD 27) as currently required by the Mass Media Bureau of the FCC.

Ownership: E. W. Scripps Co. (Group Owner)

Began Operation: December 20, 1999. Standard and High Definition.

Personnel:

Drew Berry, Vice President & General Manager.

Michael Draman, Station Manager.

Carl Miller, Sales Director.

Connie Howard, News Director.

Joseph M. Bruno, Engineering Director.

Tom Beaufelter, Controller.

Darlene Dorman, Program Director.

Harry Kakel, Production Manager

Christina Clemson, Research Director.

WMAR-DT BPCDT-980731KE GRANTED: 8/17/1998



© 2005 Warren Communications News

Maria Mager, Creative Services Director.

Don Smith, Traffic Manager.

Cheron Porter, Community Affairs Director.

Rates: On request.

City of License: Baltimore. Station DMA: Baltimore, MD. Rank: 23.

WMAR-TV Ch. 2

Network Service: ABC.

Licensee: Scripps Howard Broadcasting Co., 6400 York Rd., Baltimore, MD 21212.

Studio: 6400 York Rd., Baltimore, MD 21212.

Malling Address: 6400 York Rd., Baltimore, MD 21212.

Phone: 410-377-2222. Fax: 410-377-3010.

E-mail: draman@wmar.com

Web Site: http://www.ABC2news.com

Technical Facilities: Channel No. 2 (54-60 MHz). Authorized power: 100-kw visual, 11-kw aural. Antenna: 974-ft above av. terrain, 931-ft. above ground, 1250-ft.

above sea level.

Latitude 39° 20' 05" Longitude 76° 39' 03"

Transmitter: Television Hill, 3724 Parkdale Ave.

Digital Facilities: Channel No. 52 (698-704 MHz). Power: 602.6-kw max. visual. Antenna: 1020-ft above av. terrain, 978-ft. above ground, 1296-ft. above sea level.

Latitude 39° 20' 05 Longitude 76° 39' 03

FCC Digital File Number: BPCDT-980713KE. Granted: August 17, 1998.

Note: Latitude and longitude coordinates shown are based on the North American Datum of 1927 (NAD 27) as currently required by the Mass Media Bureau of the FCC.

Multichannel TV Sound: Stereo only.

Satellite Earth Stations: Transmitter Harris; AFC, 3.2-meter Ku-band; Andrew, 3.6-meter Ku-band; Andrew, 4.5-meter KC-band; Scientific-Atlanta, 7-meter C-band; Standard Communications, Scientific-Atlanta, M/A-Com, DX Engineering, Andrew receivers.

SNG Mobile Dish: Frontline/Andrew, 2.4-meter Ku-band.

News Service: AP.

Ownership: E. W. Scripps Co. (Group Owner).

Began Operation: October 27, 1947. Sale to present owner by Gillett Holdings Inc. approved by FCC December 19, 1990 (Televislon Digest, Vol. 30:30, 33; 31:5, 6, 14). Station sold by Abell Communications to Times Mirror, who subsequently sold to Gillett (Vol. 26:28). FCC approved sale September 4, 1986.

Represented (sales): Harrington, Righter & Parsons Inc.

Represented (legal): Baker & Hostetler.

Personnel:

Drew Berry, Vice President & General Manager.

Michael Draman, Station Manager.

Carl Miller, Sales Director.

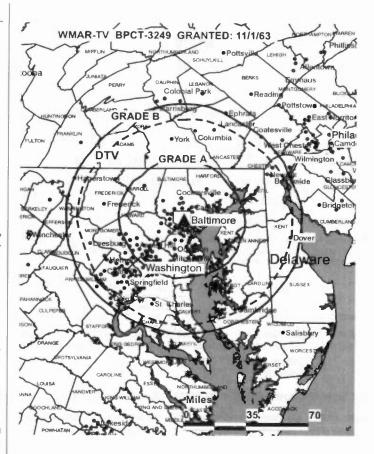
Connie Howard, News Manager.

Joseph M. Bruno, Engineering Director.

Tom Beaufelter, Controller.

Darlene Dorman, Program Director.

Harry Kakel, Production Manager.



© 2005 Warren Communications News

Christina Clemson, Research Director.

Maria Mager, Creative Services Director.

Don Smith, Traffic Manager.

Cheron Porter, Community Affairs Director.

Rates: On request.

City of License: Baltimore. Station DMA: Baltimore, MD. Rank: 23.

Circulation © 2004 Nielsen, Coverage based on Nielsen study

GrandTotal	Cable	Non-cable	Total
	TV Households	TV Households	TV Households
Estimated Station Totals * Average Weekly Circulation (2004) Average Daily Circulation (2004)	1,124,980 516,401	376,720 176,469	1,501,700 692,870 287,544

Station DMA Total	Cable	Non-cable	Total
	TV Households	TV Households	TV Households
Estimated Station Totals * Average Weekly Circulation (2004) Average Daily Circulation (2004)	790,150 432,744	280,100 163,429	1,070,250 596,173 258,474

Other DMA Total	Cable	Non-cable	Total
	TV Households	TV Households	TV Households
Estimated Station Totals * Average Weekly Circulation (2004) Average Daily Circulation (2004)	334,830 83,657	96,620 13,040	431,450 96,697 29,070

^{*}Estimated station totals are sums of the Nielsen TV and Cable TV household estimates for each county In which the station registers viewing of more than 5% as per the Nielsen Survey Methods.

WNUV Ch. 54

Network Service: WBN.

Licensee: Baltimore (WNUV-TV) Licensee Inc., 2000 W. 41st St., Baltimore, MD 21211

Studio: 2000 W. 41st St., Baltimore, MD 21211.

Mailing Address: 2000 W. 41st St., Baltimore, MD 21211-1420.

Phone: 410-467-8854: 410-467-4545. Fax: 410-235-8450.

E-mail: wfanshawe@sbgnet.com

Web Site: http://www.wbbaltimore.com

Technical Facilities: Channel No. 54 (710-716 MHz). Authorized power: 5000-kw max. vlsual, 500-kw aural. Antenna: 1148-ft above av. terrain, 998-ft. above

ground, 1505-ft. above sea level.

Latitude 39° 17' 15" Longitude 76° 45' 38"

Transmitter: 2038 Powers Lane, Catonsville.

Digital Facilities: Channel No. 40 (626-632 MHz). Power: 845-kw max. visual. Antenna: 1223-ft above av. terrain, 1230-ft. above ground, 1499-ft. above sea level.

Latitude 39° 20' 10" Longitude 76° 38' 59"

FCC Digital File Number: BPCDT-19990930AAV. Granted: May 28, 2003

Note: Latitude and longitude coordinates shown are based on the North American Datum of 1927 (NAD 27) as currently required by the Mass Media Bureau of the FCC.

Multichannel TV Sound: Stereo only.

Satellite Earth Stations: AFC, 3.8-meter Ku-band; Microdyne, 5-meter C-band; Microdyne, 7-meter C-band; Microdyne, M/A-Com, Agile Omni receivers.

LMA: Local marketing agreement with WBFF (F), Baltimore.

Ownership: Cunningham Broadcasting Corp. (Group Owner).

Began Operation: July 1, 1982.

Represented (sales): Millennium Sales & Marketing.

Represented (legal): Shaw Pittman.

Represented (engineering): du Trell, Lundin & Rackley Inc.

Personnel:

William Fanshawe, General Manager.

Russell Lucas, Operations Manager.

Billy Robbins, General Sales Manager.

Greg Sodana, National Sales Manager.

Dennis Winters, Chief Engineer.

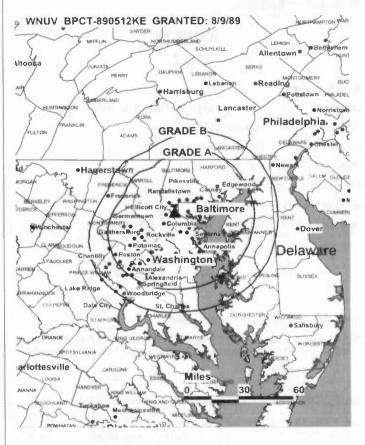
David Hackney, Chief Financial Officer.

Bill Murphy, Business Manager.

Mary Press, Program Director.

Pete Ferraro, Promotion Director.

Dwight Weems, Production Manager.



© 2005 Warren Communications News

Wendy Fodel, Research Director.

Sharon Hennegan, Traffic Manager.

Rates: On request.

Estimated Station Totals *

Average Weekly Circulation (2004)

City of License: Baltimore. Station DMA: Baltimore, MD. Rank: 23.

Circulation © 2004 Nielsen. Coverage based on Nielsen study.

GrandTotal	Cable	Non-cable	Total
	TV Households	TV Households	TV Households
Estimated Station Totals * Average Weekly Circulation (2004) Average Daily Circulation (2004)	803,630 260,304	382,290 102,130	1,185,920 362,434 113,113
Station DMA Total	Cable	Non-cable	Total
	TV Households	TV Households	TV Households

Average Daily Circulation (2004)	200,100	02,001	111,566
Other DMA Total	Cable TV Households	Non-cable TV Households	Total TV Households
Estimated Station Totals * Average Weekly Circulation (2004) Average Daily Circulation (2004)	8,660 1,524	102,190 9,263	110,850 10,787 1,547

794,970

258 780

1,075,070

351 647

280,100

92 867

^{*}Estimated station totals are sums of the Nielsen TV and Cable TV household estimates for each county in which the station registers viewing of more than 5% as per the Nielsen Survey Methods.

WNUV-DT Ch. 40

Network Service: WBN.

Grantee: Baltimore (WNUV-TV) Licensee Inc., 2000 W. 41st St., Baltimore, MD 21211.

Studio: 2000 W. 41st Street, Baltimore, MD 21211.

Mailing Address: 2000 W. 41st St., Baltimore, MD 21211-1420.

Phone: 410-467-8854. Fax: 410-467-5090.

E-mail: wfanshawe@sbgnet.com

Web Site: http://www.wbbaltimore.com

Technical Facilities: Channel No. 40 (626-632 MHz). Authorized power: 845-kw max. visual. Antenna: 1223-ft above av. terrain, 1230-ft. above ground, 1499-ft. above

10"

sea level.

Latitude Longitude 59

Note: Latitude and longitude coordinates shown are based on the North American Datum of 1927 (NAD 27) as currently required by the Mass Media Bureau of the FCC.

Ownership: Cunningham Broadcasting Corp. (Group Owner).

Began Operation: Station operating under Special Temporary Authority; no on-air date

Represented (sales): Millennium Sales & Marketing

Personnel:

William Fanshawe, General Manager.

Russell Lucas, Operations Manager.

Billy Robbins, General Sales Manager.

Greg Sodana, National Sales Manager.

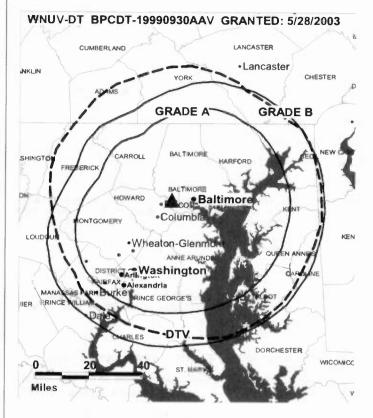
Dennis Winters, Chief Engineer.

David Hackney, Chief Financial Officer.

Bill Murphy, Business Manager.

Mary Press, Program Director.

Pete Ferraro, Promotion Director.



© 2005 Warren Communications News

Owight Weems, Production manager.

Wendy Fodel, Research Director.

Sharon Hennegan, Traffic Manager.

City of License: Baltimore. Statlon DMA: Baltimore, MD. Rank: 23.

WUTB Ch. 24

Network Service: UPN

Licensee: Fox Television Stations Inc., 5151 Wisconsin Ave. NW, Washington, DC 20016.

Studio: 4820 Seton Dr., Sulte M-N, Baltimore, MD 21215.

Mailing Address: 4820 Seton Dr., Suite M-N, Baltimore, MD 21215.

Phone: 410-358-2400. Fax: 410-764-7232.

Web Site: http://www.upn24.com

Technical Facilities: Channel No. 24 (530-536 MHz). Authorized power: 1180-kw max. visual, 118-kw aural. Antenna: 1073-ft above av. terrain, 900-ft. above ground, 1405-ft. above sea level.

Latitude 39° 17' 15" Longitude 76° 45' 38"

Transmitter: 2038 Powers Lane, Catonsville.

Digital Facilities: Channel No. 41 (632-638 MHz). Power: 24.5-kw max. visual. Antenna: 1027-ft above av. terrain, 850-ft. above ground, 1359-ft. above sea level.

Latitude 39° 17' 15" Longitude 76° 45' 38"

FCC Digital File Number: BPCDT-19991101AFG. Granted: August 16, 2004

Note: Latitude and longitude coordinates shown are based on the North American Datum of 1927 (NAD 27) as currently required by the Mass Media Bureau of the FCC.

Satellite Earth Stations: Transmitter Harris; M/A-Com, 3-meter C-band; Weather-scan, 3.9-meter C-band; M/A-Com, DX Engineering receivers.

Ownership: Fox Television Stations Inc. (Group Owner).

Began Operation: December 24, 1985. Sale to Silver King Communications by Sam Moore, et al., approved by FCC November 6, 1986 (Television Digest, Vol. 26:33, 45). Sale to United Television Inc. by Silver King Communications approved by FCC January 15, 1998. Sale to present owner by United Television Inc. approved by FCC July 23, 2001 (Vol. 40:34; 41:31).

Represented (legal): Skadden, Arps, Slate, Meagher & Flom LLP.

Personnel:

Kerry Moylan, Vice President, General & Station Manager.

Brian Knopf, National Sales Manager.

Cheryl Pridgen, Local Sales Manager.

Duane A. Myers, Chief Engineer.

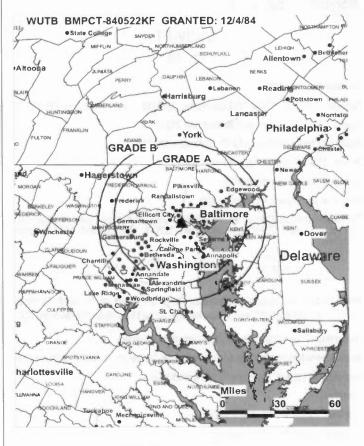
Bonnie McCausey, Production & Community Affairs Director.

Dan Carlin, Programming Director.

Sherry Reed, Traffic Manager.

Lindsay Gverke, Sales Assistant.

Highest 30 Sec. Rate: \$2500.



© 2005 Warren Communications News

City of License: Baltimore. Station DMA: Baltimore, MD. Rank: 23.

Circulation © 2004 Nielsen. Coverage based on Nielsen study.

GrandTotal	Cable TV Households	Non-cable TV Households	Total TV Households
Estimated Station Totals * Average Weekly Circulation (2004) Average Daily Circulation (2004)	803,630 232,778	531,730 121,896	1,335,360 354,674 112,696
Station DMA Total	Cable TV Households	Non-cable TV Households	Total TV Households
Estimated Station Totals * Average Weekly Circulation (2004) Average Daily Circulation (2004)	794,970 230,570	280,100 104,107	1,075,070 334,677 110,333
Other DMA Total	Cable TV Households	Non-cable TV Households	Total TV Households
Estimated Station Totals * Average Weekly Circulation (2004) Average Daily Circulation (2004)	8,660 2,208	251,630 17,7 8 9	260,290 19,997 2,363

^{*}Estimated station totals are sums of the Nielsen TV and Cable TV household estimates for each county in which the station registers viewing of more than 5% as per the Nielsen Survey Methods.

WUTB-DT Ch. 41

Network Service: UPN.

Grantee: Fox Television Stations Inc., 5151 Wisconsin Ave., Washington, DC 20016.

Studio: 4820 Seton Dr., Suite M-N, Baltimore, MD 21215.

Malling Address: 4820 Seton Dr., Suite M-N, Baltimore, MD 21215.

Phone: 410-358-2400; 410-585-2400. Fax: 410-764-7232.

Web Site: http://www.upn24.com

Technical Facilities: Channel No. 41 (632-638 MHz). Authorized power: 24.5-kw max. visual. Antenna: 1027-ft above av. terrain, 850-ft. above ground, 1359-ft. above sea level.

bove sea level.

Latitude Longitude

39°

17'

38"

Holds CP for change to 200-kw max. visual; BMPCDT-20040608ABC

Note: Latitude and longitude coordinates shown are based on the North American Datum of 1927 (NAD 27) as currently required by the Mass Media Bureau of the FCC.

Ownership: Fox Television Stations Inc. (Group Owner).

Began Operation: March 25, 2002. High Definition. Operating under Special Temporary Authority at 0.53-kw max. visual.

Personnel:

Kerry Moylan, Vice President, General & Station Manger

Cheryl Pridgen, Local Sales Manager.

Brian Knopf, National Sales Manager

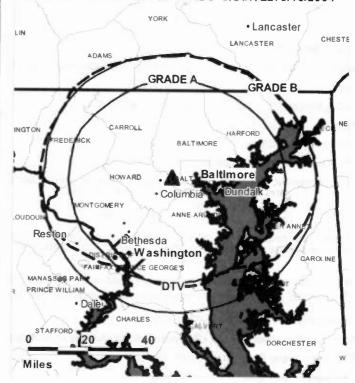
Duane A. Myers, Chief Engineer.

Dan Carlin, Programming Director.

Bonnie McCausey, Production & Community Affairs Director.

Sherry Reed, Traffic Manager.

WUTB-DT BMPCDT-20040608ABC GRANTED: 8/16/2004



© 2005 Warren Communications News

Lindsay Guerke, Sales Assistant,

City of License: Baltimore. Station DMA: Baltimore, MD. Rank: 23.

WHAG-DT Ch. 55

Network Service: NBC.

Grantee: Nexstar Finance Inc., 909 Lake Carolyn Pkwy., Suite 1450, Irving, TX 75039.

Studlo: 13 E. Washington St., Hagerstown, MD 21740.

Mailing Address: 13 E. Washington St., Hagerstown, MD 21740.

Phone: 301-797-4400. Fax: 301-733-1735.

E-mail: nbc25@nbc25.com
Web Site: http://www.nbc25.com

Technical Facilities: Channel No. 55 (716-722 MHz). Authorized power: 1000-kw

max. visual. Antenna: 1175-ft above av. terrain, 370-ft. above ground.

Latitude 39° 39' 35' Longitude 77° 57' 57'

Holds CP for change to 1176-ft above av. terrain, 370-ft. above ground, 1779-ft. above sea level; lat. 39° 39' 45", long. 77° 57' 54", BMPCDT-20021203ACX.

Note: Latitude and longitude coordinates shown are based on the North American Datum of 1927 (NAD 27) as currently required by the Mass Media Bureau of the FCC.

Ownership: Nexstar Broadcasting Group Inc. (Group Owner).

Began Operation: Station operating under Special Temporary Authority; no on-air date.

Represented (legal): Drinker Biddle & Reath LLP.

Represented (sales): Continental Television Sales.

Personnel:

Hugh Breslin III, Vice President, General Manager & General Sales Manager.

Shari Leadman, Local Sales Manager.

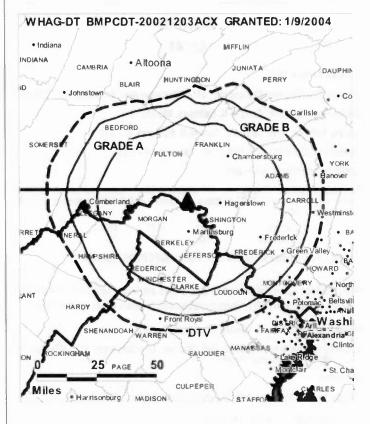
Tim Wesolek, National Sales Manager.

Mark Kraham, News Director.

Phil Kiel, Chief Engineer & Information Systems Director.

Michelle Mong, Business Manager.

Kerri Millay, Promotion Director.



© 2005 Warren Communications News

Greg Suchanek, Production Manager.

Nancy Van Houten, Traffic Manager.

City of License: Hagerstown. Station DMA: Washington, DC (Hagerstown, MD).

Rank: 8.

WHAG-TV Ch. 25

Network Service: NBC

Licensee: Nexstar Finance Inc., 909 Lake Carolyn Pkwy., Suite 1450, Irving, TX 75039.

Studio: 13 E. Washington St., Hagerstown, MD 21740

Mailing Address: 13 E. Washington St., Hagerstown, MD 21740

Phone: 301-797-4400. Fax: 301-733-1735.

E-mail: nbc25@nbc25.com Web Site: http://www.nbc25.com

Technical Facilities: Channel No. 25 (536-542 MHz). Authorized power: 1358-kw max. visual. Antenna: 1230-ft above av. terrain, 427-ft. above ground, 1864-ft.

above sea level

Latitude Longitude

Holds CP for change to 1350-kw max. visual, 1231-ft above av. terrain, 425-ft. above ground, 1834-ft. above sea level; lat. 39° 39' 45", long. 77° 57' 54", BPCT-20021203ACY

Transmitter: 1.8-mi. W of Clear Spring, Fairview Mountain.

Digital Facilities: Channel No. 55 (716-722 MHz). Power: 1000-kw max. visual. Antenna: 1175-ft above av. terrain, 370-ft. above ground.

Longitude

FCC Digital File Number: BPCDT-19991101ACZ. Granted: January 09, 2004.

Note: Latitude and longitude coordinates shown are based on the North American Datum of 1927 (NAD 27) as currently required by the Mass Media Bureau of the FCC.

Multichannel TV Sound: Stereo only

Satellite Earth Stations: Transmitter Comark; Harris, 3-meter Ku-band; Comtech. 5-meter C-band; Harris, 6.1-meter Ku-band; Pinzone, Harris receivers.

News Services: NBC News Channel, AP.

Ownership: Nexstar Broadcasting Group Inc. (Group Owner).

Began Operation: January 3, 1970. Merger of Quorum Broadcast Holdings Inc. Into present owner approved by FCC October 30, 2003. Sale to Quorum Broadcast Holdings Inc. by Great Trails Broadcasting Corp. approved by FCC In 1998 (Television Digest, Vol. 36:46). Sale to Great Trails Broadcasting Corp. by Richard Henson, et al., approved by FCC July 30, 1981 (Vol. 21:6). Transfer of control to Richard Henson, et al., from Alder Communications Corp. approved by FCC September 18,

Represented (sales): Continental Television Sales.

Represented (legal): Drinker Biddle & Reath LLP.

Represented (engineering): Cohen, Dippell & Everist PC.

Personnel:

Hugh Breslin III, Vice President, General Manager & General Sales Manager.

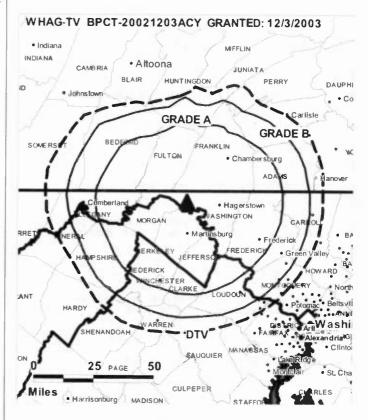
Shari Leadman, Local Sales Manager

Tim Wesolek, National Sales Manager.

Kepper, Tupper & Company

We brokered the sale of WHAG-TV

112 High Ridge Avenue, Ridgefield, CT (203)431-3366



© 2005 Warren Communications News

Mark Kraham, News Director.

Phil Kiel, Chief Engineer & Information Systems Director.

Michelle Mong, Business Manager.

Kerri Millay, Promotion Director.

Greg Suchanek, Production Manager

Nancy Van Houten, Traffic Manager

Highest 30 Sec. Rate: \$2500.

City of License: Hagerstown. Station DMA: Washington, DC (Hagerstown, MD).

Circulation @ 2004 Nielsen, Coverage based on Nielsen study

GrandTotal	Cable TV Households	Non-cable TV Households	Total TV Households
Estimated Station Totals * Average Weekly Circulation (2004) Average Daily Circulation (2004)	262,320 99,412	42,960 9,491	305,280 108,903 54,567
Station OMA Total	Cable	Non-cable	Total

Station OMA Total	Cable	Non-cable	Total
	TV Households	TV Households	TV Households
Estimated Station Totals * Average Weekly Circulation (2004) Average Daily Circulation (2004)	204,580 85,242	20,020 4,820	224,600 90,062 44,198

Other OMA Total	Cable	Non-cable	Total
	TV Households	TV Households	TV Households
Estimated Station Totals * Average Weekly Circulation (2004) Average Dally Circulation (2004)	57,740 14,17 0	22,940 4,671	80,68 0 18,841 10,369

^{*}Estimated station totals are sums of the Nielsen TV and Cable TV household estimates for each county in which the station registers viewing of more than 5% as per the Nielsen Survey Methods.

Maryland — Hagerstown-Chambersburg

WJAL Ch. 68

Network Service: IND.

Licensee: Entravision Holdings LLC, 2425 Olympic Blvd., Suite 6000W, Santa Monica, CA 90404.

Studio: 262 Swamp Fox Rd., Chambersburg, PA 17201.

Mailing Address: Box 190, Chambersburg, PA 17201.

Phone: 717-375-4000. Fax: 717-375-4052.

E-mall: adsales@wjal.com; rguernica@entravision.com

Web Site: http://www.wjal.com

Technical Facilitles: Channel No. 68 (794-800 MHz). Authorized power: 3910-kw max. vlsual. Antenna: 1293-ft above av. terrain, 276-ft. above ground, 2277-ft. above sea level.

Latitude 39° 53' 31 Longitude 77° 58' 02

Digital Facilities: Channel No. 16 (482-488 MHz). Power: 49.2-kw max. vlsual. Antenna: 1293-ft above av. terraln, 254-ft. above ground.

Latitude 39° 53' 31' Longitude 77° 58' 02'

FCC Digital File Number: BPCDT-19991101ADQ. (pending).

Note: Latitude and longitude coordinates shown are based on the North American Datum of 1927 (NAD 27) as currently required by the Mass Media Bureau of the FCC.

Satellite Earth Stations: Transmitter Comark; Winegard, 3-meter KC-band; Paraclipse, 3-meter KC-band; AFC, 3.6-meter Ku-band; Scientific-Atlanta, 5-meter C-band.

Ownership: Entravision Communications Corp. (Group Owner).

Began Operation: May 5, 1987. Sale to present owner by Good Companion Broadcasting Co. Inc. approved by FCC June 20, 2001.

Represented (legal): Leventhal, Senter & Lerman PLLC.

Represented (engineering): E. Harold Munn Jr. & Associates Inc.

Personnel:

Rudy Guernica, General Manager.

Steve Ullom, General Sales & Station Manager.

Karen Coyler, Sales Representative.

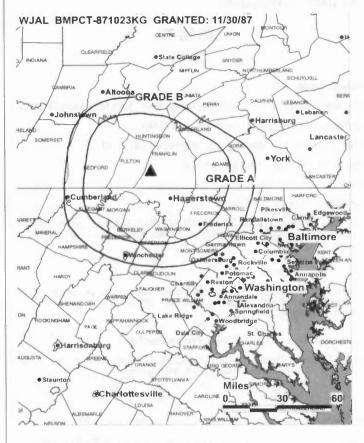
Charles Griffin, Chief Engineer, Production, Traffic & Promotion Manager.

Michelle Stoner, Office & Business Manager.

Highest 30 Sec. Rate: \$150.

City of License: Hagerstown. Station DMA: Washington, DC (Hagerstown, MD)

Rank: 8.



© 2005 Warren Communications News

Circulation © 2004 Nielsen. Coverage based on Nielsen study

GrandTotal	Cable	Non-cable	Total
	TV Households	TV Households	TV Households
Estimated Station Totals * Average Weekly Circulation (2004) Average Daily Circulation (2004)	92,240 9,358	17,670 2,221	109,910 11,579 1,477

Station DMA Total	Cable	Non-cable	Total
	TV Households	TV Households	TV Households
Estimated Station Totals * Average Weekly Circulation (2004) Average Daily Circulation (2004)	92,240 9,358	7,780 490	100,020 9,848 1,279

Other DMA Total	Cable TV Households	Non-cable TV Households	Total TV Households
Estimated Station Totals *	0	9,890	9,890
Average Weekly Circulation (2004) Average Daily Circulation (2004)	0	1,731	1,731 198

^{*}Estimated station totals are sums of the Nielsen TV and Cable TV household estimates for each county in which the statlon registers viewing of more than 5% as per the Nielsen Survey Methods.

WBOC-DT Ch. 21

Network Service: CBS.

Grantee: WBOC Inc., 1729 N. Salisbury Blvd., Salisbury, MD 21801.

Studio: 1729 N. Salisbury Blvd., Salisbury, MD 21801.

Mailing Address: 1729 N. Salisbury Blvd., Salisbury, MD 21801.

Phone: 410-749-1111. Fax: 410-749-2361.

E-mail: wboc@wboc.com
Web Site: http://www.wboc.com

Technical Facilities: Channel No. 21 (512-518 MHz). Authorized power: 500-kw max. visual. Antenna: 927-ft above av. terrain, 902-ft. above ground, 1020-ft. above sea

evel

Latitude Longitude 38°

30' 38'

20191200

Transmitter: 1.2-mi. S of Rtes. 24 & 347, near Sharptown.

Note: Latitude and longitude coordinates shown are based on the North American Datum of 1927 (NAD 27) as currently required by the Mass Media Bureau of the FCC.

Ownership: Draper Holdings Business Trust.

Began Operation: November 14, 2001. High Definition. Operating under Special Temporary Authority at 200-kw max. visual.

Represented (sales): Continental Television Sales.

Represented (legal): Covington & Burling.

Represented (engineering): D. L. Markley & Associates Inc.

Personnel

Rick Jordan, General Manager.

Bill Hahn, General Sales Manager.

John Dearing, News Director.

Dan Panichella, Chief Engineer.

Jennifer Furbay, Business Manager & Community Affairs Director.

Betty Ann Dailey, Programming Coordinator.

Tara Zaiser, Promotion Director.

Denise Waller, Creative Services & Traffic Manager.

Greg Gay, Information Technologies Director.

City of License: Salisbury. Station DMA: Salisbury, MD. Rank: 150.

WBOC-TV Ch. 16

Network Service: CBS.

Licensee: WBOC Inc., 1729 N. Salisbury Blvd., Salisbury, MD 21801.

Studio: 1729 N. Salisbury Blvd., Salisbury, MD 21801

Mailing Address: 1729 N. Salisbury Blvd., Salisbury, MD 21801.

Phone: 410-749-1111. Fax: 410-749-2361.

E-mail: wboc@wboc.com

Web Site: http://www.wboc.com

Technical Facilities: Channel No. 16 (482-488 MHz). Authorized power: 4070-kw max. & 933-kw horizontal visual, 407-kw & 93.3-kw horizontal aural. Antenna: 980-ft above av. terrain, 1003-ft. above ground, 1049-ft. above sea level.

Latitude 38° 30' 16' Longitude 75° 38' 35'

Holds CP for change to 4057-kw max. visual, 990-ft above av. terrain, 965-ft. above ground, 1011-ft. above sea level; BMPCT-2000303AAM.

Transmitter: 1.2-mi. S of intersection of Rtes. 24 & 347, approx. 5-mi. SE of Sharptown.

Digital Facilities: Channel No. 21 (512-518 MHz). Power: 500-kw max. visual. Antenna: 927-ft above av. terrain, 902-ft. above ground, 1020-ft. above sea level.

Latitude 38° 30' 17 Longitude 75° 38' 35

FCC Digital File Number: BMPCDT-20000501ADX, Granted: February 05, 2001.

Note: Latitude and longitude coordinates shown are based on the North American Datum of 1927 (NAD 27) as currently required by the Mass Medla Bureau of the FCC.

Satellite Earth Station: ADM, 6.8-meter; Scientific-Atlanta receivers.

News Service: AP.

Ownership: Draper Holdings Business Trust (Group Owner).

Began Operation: July 15, 1954. Sale to present owner by The A. S. Abell Co. approved by FCC September 5, 1980.

Represented (sales): Continental Television Sales.

Represented (legal): Covington & Burling.

Personnel:

Rick Jordan, General Manager.

Bill Hahn, General Sales Manager.

John Dearing, News Director.

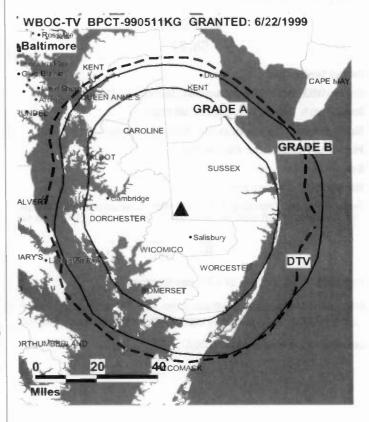
Dan Panichella, Chief Engineer.

Jennifer Furbay, Business Manager & Community Affairs Director.

Betty Ann Dailey, Program Coordinator.

Tara Zaiser, Promotion Director.

Denise Waller, Creative Services & Traffic Manager.



© 2005 Warren Communications News

Greg Gay, Information Technologies Director.

Highest 30 Sec. Rate: \$1000.

City of License: Salisbury. Station DMA: Salisbury, MD. Rank: 150.

Circulation © 2004 Nielsen. Coverage based on Nielsen study

GrandTotal	Cable	Non-cable	Total
	TV Households	TV Households	TV Households
Estimated Station Totals * Average Weekly Circulation (2004) Average Daily Circulation (2004)	176,030 117,932	68,780 33,304	244,810 151,236 93,526
Station DMA Total	Cable	Non-cable	Total
	TV Households	TV Households	TV Households
Estimated Station Totals * Average Weekly Circulation (2004) Average Daily Circulation (2004)	111,440 85,508	33,840 22,345	145,280 107,853 69,577
Other DMA Total	Cable	Non-cable	Total
	TV Households	TV Households	TV Households
Estimated Station Totals * Average Weekly Circulation (2004) Average Daily Circulation (2004)	64,590 32,424	34,940 10,959	99,530 43,383 23,949

^{*}Estimated station totals are sums of the Nielsen TV and Cable TV household estimates for each county in which the station registers viewing of more than 5% as per the Nielsen Survey Methods.

WMDT Ch. 47

Network Service: FOX, ABC.

Licensee: Delmarva Broadcast Service Gen. Partnership, Box 4009, Salisbury, MD

21803-4009.

Studio: 202 Downtown Plaza, Salisbury, MD 21801.

Mailing Address: Box 4009, Salisbury, MD 21803-4009.

Phone: 410-742-4747. Fax: 410-742-5767.

E-mail: kmclain@wmdt.com Web Site: http://www.wmdt.com

Technical Facilities: Channel No. 47 (668-674 MHz). Authorized power: 2190-kw max. visual. Antenna: 997-ft above av. terrain, 1001-ft. above ground, 1024-ft.

above sea level.

Latitude 38° 30' 06" Longitude 75° 44' 09"

Holds CP for change to; lat. 38° 30' 06.5", long. 75° 44' 07", BPCT-20001101AAI.

Transmitter: 0.2-ml. NW of intersection of Snethen Church Rd. & San Domingo Rd., Sharptown.

Digital Facilities: Channel No. 53 (704-710 MHz). Power: 250-kw max. visual.

Antenna: 997-ft above av. terrain, 1001-ft. above ground.

Latitude 38° 30' 06.5" Longitude 75° 44' 07"

FCC Digital File Number: BMPCDT-20000501ABT. Granted: May 02, 2001.

Note: Latitude and longitude coordinates shown are based on the North American Datum of 1927 (NAD 27) as currently required by the Mass Media Bureau of the FCC.

Multichannel TV Sound: Stereo and separate audio program.

Satellite Earth Stations: Transmitter Townsend; Paraclipse, 3-meter KC-band; Andrew, 4.5-meter C-band; ADM, 6-meter C-band; Standard Aglie Omni, Avantek receivers.

News Services: CNN Newsource, AP, ABC NewsOne.

Ownership: Delmarva Broadcast Service GP (Group Owner).

Began Operation: April 11, 1980. Sale to present owner approved by FCC May 5, 1982

Represented (sales): Millennium Sales & Marketing

Represented (legal): Cohn & Marks.

Represented (engineering): Denny & Associates PC.

Personnel:

Kathleen G. McLain, General Manager.

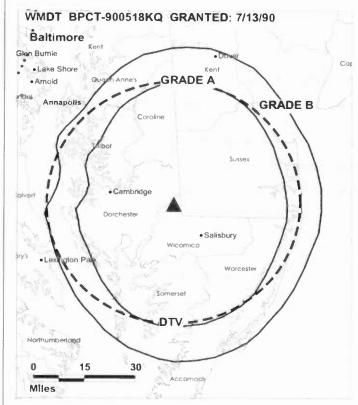
Phil Bankert, Sales Manager.

Dawn Mitchell, News Director.

William Hoctor, Chief Engineer.

Terry Bullock, Business Manager.

Ken Evans, Program & Traffic Director.



© 2005 Warren Communications News

Andrew Prouse, Creative Services Manager.

Highest 30 Sec. Rate: \$425.

ConnetTatal

City of License: Salisbury. Station DMA: Salisbury, MD. Rank: 150.

Circulation © 2004 Nielsen. Coverage based on Nielsen study.

TV Households	TV Households	Total TV Households
167,880 93,188	68,780 17,299	236,660 110,487 50,055
Cable TV Households	Non-cable TV Households	Total TV Households
111,440 70,429	33, 840 12,503	145,280 82,932 38,358
Cable TV Households	Non-cable TV Households	Total TV Households
56,440 22,759	34,940 4,796	91,380 27,555 11,697
	167,880 93,188 Cable TV Households 111,440 70,429 Cable TV Households 56,440	167,880 68,780 93,188 17,299 Cable TV Households TV Households 111,440 33,840 70,429 12,503 Cable TV Households TV Households TV Households TV Households 56,440 34,940

^{*}Estimated station totals are sums of the Nielsen TV and Cable TV household estimates for each county in which the station registers viewing of more than 5% as per the Nielsen Survey Methods.

WMDT-DT

Ch. 53

Network Service: WBN, ABC.

Grantee: Delmarva Broadcast Service Gen. Partnership, Box 4009, Salisbury, MD

21801.

Studio: 202 Downtown Plaza, Salisbury, MD 21801.

Mailing Address: Box 4009, Salisbury, MD 21803.

Phone: 410-742-4747. Fax: 410-742-5767.

E-mail: kmclain@wmdt.com

Web Site: http://www.wmdt.com

Technical Facilities: Channel No. 53 (704-710 MHz). Authorized power: 250-kw max.

visual. Antenna: 997-ft above av. terrain, 1001-ft. above ground.

Latitude Longitude 38° 75° 30'

06.5"

07

Note: Latitude and longitude coordinates shown are based on the North American Datum of 1927 (NAD 27) as currently required by the Mass Media Bureau of the FCC.

Ownership: Delmarva Broadcast Service GP (Group Owner).

Began Operation: Station operating under Special Temporary Authority; no on-air date

Represented (sales): Millennium Sales & Marketing.

Personnel:

Kathleen G. McLain, General Manager.

Phil Bankert, Sales Manager.

Dawn Mitchell, News Director.

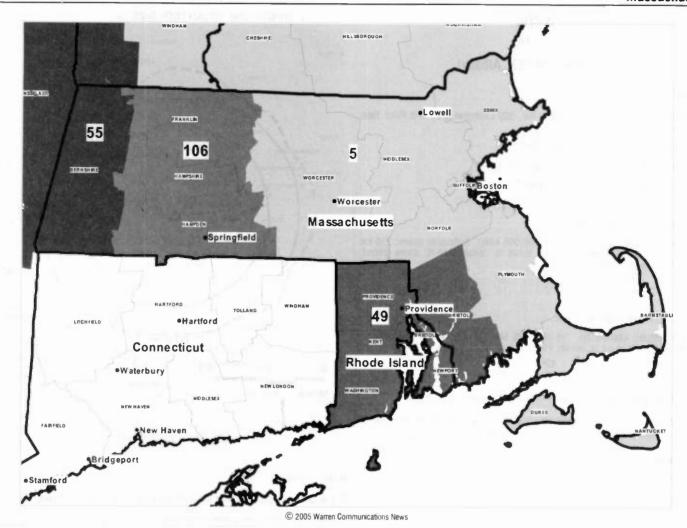
William Hoctor, Chief Engineer.

Terry Bullock, Business Manager.

Ken Evans, Program & Traffic Director.

Andrew Prouse, Creative Services Director.

City of License: Salisbury. Station DMA: Salisbury, MD. Rank: 150.



MARKET	NIELSEN DMA HOUSEHOLDS	RANK
Boston, MA-Manchester, NH	2,391,840	5
Providence Ol New Padford MA	644.000	10
Providence, RI-New Bedford, MA Albany-Schenectady-Troy, NY		49 55
Springfield-Holyake MA	267 500	106

MARKET AREA COMMERCIAL STATIONS

WBPX (68); WBZ-DT (30); WBZ-TV (4); WCVB-DT (20); WCVB-TV (5); WDPX-DT (40); WDPX (58); WFXT-DT (31); WFXT (25); WHDH-DT (42); WHDH-TV (7); WLVI-DT (41); WLVI-TV (56); WMFP (62); WMUR-DT (59); WMUR-TV (9); WNDS-DT (35); WNDS (50); WNEU-DT (34); WNEU (60); WPXG (21); WSBK-DT (39); WSBK-TV (38); WUIII (27); WUTF-DT (23); WUTF-TV (66); WWDP-DT (52); WWDP (46) WJAR (10); WLNE-TV (6); WLWC (28); WNAC-TV (64); WPRI-DT (13); WPRI-TV (12); WPXQ (69) WCDC-DT (36); WCDC (19); WEWB (45); WNYA (51); WNYT-DT (12); WNYT (13);

WCDC-DT (36); WCDC (19); WEWB (45); WNYA (51); WNYT-DT (12); WNYT (13); WRGB-DT (39); WRGB (6); WTEN (10); WXXA-TV (23); WYPX (55) WGGB-DT (55); WGGB-TV (40); WWLP-DT (11); WWLP (22)

Massachusetts <u>Digital</u> Station Totals as of December 1, 2004

	VHF	UHF	TOTAL
Commercial Television	2	11	13
Educational Television	0	3	3
	2	14	16

Massachusetts Analog Station Totals as of December 1, 2004

	VHF	UHF	TOTAL
Commercial Television	3	13	16
Educational Television	1	3	4
	4	16	20

WCDC Ch. 19 (Satellite of WTEN, Albany)

Network Service: ABC

Licensee: Young Broadcasting of Albany Inc., 599 Lexington Ave., 47th Floor, New

York, NY 10022

Studio: 341 Northern Blvd., Albany, NY 12204.

Mailing Address: 341 Northern Blvd., Albany, NY 12204.

Phone: 518-436-4822; 413-743-5326. Fax: 518-437-7557.

E-mail: rene.laspina@wten.com Web Site: http://www.wten.com

Technical Facilities: Channel No. 19 (500-506 MHz). Authorized power: 220-kw visual, 20-kw aural. Antenna: 2090-ft above av. terrain, 248-ft. above ground,

3688-ft. above sea level.

Latitude 42° 38' 14" Longitude 73° 10' 07"

Transmitter: Mount Greylock, Adams.

Digital Facilities: Channel No. 36 (602-608 MHz), Power: 46-kw max. visual.

Äntenna: 2110-ft above av. terrain, 217-ft. above ground.

Latitude 42° 38' 14 Longitude 73° 10' 08

FCC Digital File Number: BPCDT-19991022ABA. Granted: July 31, 2000

Note: Latitude and longitude coordinates shown are based on the North American Datum of 1927 (NAD 27) as currently required by the Mass Media Bureau of the FCC.

News Services: UPI, AP.

Ownership: Young Broadcasting Inc. (Group Owner).

Began Operation: February 5, 1954.

Represented (sales): Adam Young Inc.

Represented (legal): Wiley, Rein & Fielding.

Represented (engineering): Smith & Fisher

Personnel:

Rene Laspina, President, General Manager & Program Director.

Vera Hope, General Sales Manager.

Mike Bruno, National Sales Manager.

Bob Puglisi, News Director.

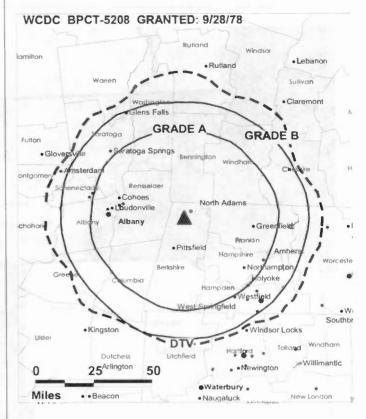
Skeeter Lansing, Chief Engineer.

Connie Scott, Business Manager.

Terry Kowalski, Marketing & Promotion Director.

Lynn Riley, Production Manager.

Jane Robinson, Traffic Manager



© 2005 Warren Communications News

Rates: On request.

City of License: Adams. Station DMA: Albany-Schenectady-Troy, NY. Rank: 55.

Circulation © 2004 Nielsen. Coverage based on Nielsen study.

GrandTotal	Cable	Non-cable	Total
	TV Households	TV Households	TV Households
Estimated Station Totals * Average Weekly Circulation (2004) Average Dally Circulation (2004)	55,880 10,454	28,630 3,324	84,510 13,778 5,136

Station DMA Total	Cable	Non-cable	Total
	TV Households	TV Households	TV Households
Estimated Station Totals * Average Weekly Circulation (2004) Average Daily Circulation (2004)	45,500 9,146	28,630 3,324	74,130 12,470 5,011

Other DMA Total	Cable TV Households	Non-cable TV Households	Total TV Households
Estimated Station Totals *	10,380	0	10,380
Average Weekly Circulation (2004) Average Daily Circulation (2004)	1,308	0	1,308 125

^{*}Estimated station totals are sums of the Nielsen TV and Cable TV household estimates for each county in which the station registers viewing of more than 5% as per the Nielsen Survey Methods.

Massachusetts - Adams

WCDC-DT Ch. 36

Network Service: ABC.

Grantee: Young Broadcasting of Albany Inc., 341 Northern Blvd., Albany, NY 12204.

Studio: 341 Northern Blvd., Albany, NY 12204.

Mailing Address: 341 Northern Blvd., Albany, NY 12204.

Phone: 518-436-4822; 413-746-5326. Fax: 518-436-7557.

E-mail: rene.laspina@wten.com

Web Site: http://www.wten.com

Technical Facilities: Channel No. 36 (602-608 MHz). Authorized power: 46-kw max.

visual. Antenna: 2110-ft above av. terrain, 217-ft. above ground.

Latitude Longitude 42°

38'

14"

Note: Latitude and longitude coordinates shown are based on the North American Datum of 1927 (NAD 27) as currently required by the Mass Media Bureau of the FCC.

Ownership: Young Broadcasting Inc. (Group Owner).

Began Operation: Station operating under Special Temporary Authority; no on-air date.

Personnel:

Rene Laspina, President & General Manager.

Vera Hope, General Sales Manager.

Mike Bruno, National Sales Manager.

Bob Puglisi, News Director.

Skeeter Lansing, Chief Engineer.

Connie Scott, Business Manager.

Terry Kowalski, Marketing & Promotions Director.

Lynn Riley, Production Manager.

Jane Robinson, Traffic Manager.

City of License: Adams. Station DMA: Albany-Schenectady-Troy, NY. Rank: 55.

WBPX

Ch. 68

(Operates satellites WPXG, Concord; WDPX, Vineyard Haven)

Network Service: PAX

Licensee: Paxson Boston-68 License Inc., 601 Clearwater Park Rd., West Palm Beach,

FL 33401

Studio: 1120 Soldiers Field Rd., Boston, MA 02134.

Mailing Address: 1120 Soldiers Field Rd., Boston, MA 02134.

Phone: 617-787-6868. Fax: 617-787-4114.

E-mail: robertgilbert@pax.net Web Site: http://www.pax.tv

Technical Facilities: Channel No. 68 (794-800 MHz), Authorized power: 1350-kw max. vlsual, 135-kw aural. Antenna: 770-ft above av. terraln, 836-ft. above ground,

846-ft. above sea level.

Latitude 42° 20' 50" Longitude 71° 04' 59"

Transmitter: Prudential Center, 800 Boylston St.

Digital Facilities: Channel No. 32 (578-584 MHz). Power: 300-kw visual, aural. Antenna: 958-ft above av. terrain, 1000-ft. above ground, 1099-ft. above sea level.

Latitude 42° 18° 27" Longitude 71° 13' 27"

FCC Digital File Number: BPCDT-19991101AFA, Granted: February 18, 2004.

Note: Latitude and longitude coordinates shown are based on the North American Datum of 1927 (NAD 27) as currently required by the Mass Media Bureau of the FCC.

Satellite Earth Stations: Transmitter Comark; Vertex, 1.5-meter C-band; Vertex, 3.5-meter Ku-band; Andrew, 4.5-meter KC-band; M/A-Com, Andrew receivers.

Ownership: Paxson Communications Corp. (Group Owner).

Began Operation: January 3, 1979. Sale to Monitor Television by Arlington Broadcast Group approved by FCC October 6, 1986 (Television Digest, Vol. 26:23). Sale to Arlington approved by FCC March 22, 1982. Sale to Boston U. Communications by Monitor Television approved by FCC September 3, 1993 (Vol. 33:26). Sale to DP Media, who then immediately sold to present owner, approved by FCC May 2, 2000 (Vol. 39:48).

Personnel:

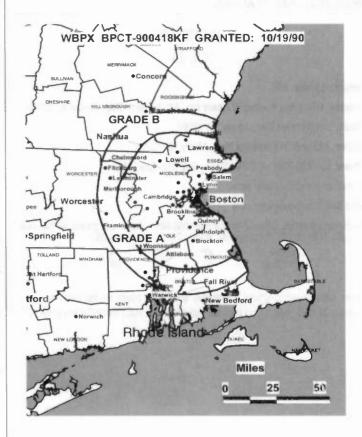
Robert P. Gilbert, Vice President, General Manager & Sales Manager.

Paul Strieby, Chief Engineer.

Bill Maraglia, Business Manager

Jennie DiBartolomeo, Promotion Director.

April Killen, Production Manager & Public Affairs Director.



© 2005 Warren Communications News

Dianne McLaughlin, Traffic Manager.

Rates: On request.

City of License: Boston. Station DMA: Boston, MA-Manchester, NH. Rank: 5.

Circulation © 2004 Nielsen. Coverage based on Nielsen study

GrandTotal	Cable TV Households	Non-cable TV Households	Total TV Households
Estimated Station Totals * Average Weekly Circulation (2004) Average Daily Circulation (2004)	1,608,270 275,598	244,130 42,055	1,852,400 317,653 88,510
Station DMA Total	Cable	Non-cable	Total

Station DMA Total	Cable TV Households	Non-cable TV Households	Total TV Households
Estimated Station Totals * Average Weekly Circulation (2004) Average Daily Circulation (2004)	1,608,270 275,598	244,130 42,055	1,852,400 317,653 88,510

^{*}Estimated station totals are sums of the Nielsen TV and Cable TV household estimates for each county in which the station registers viewing of more than 5% as per the Nielsen Survey Methods.

WBZ-DT Ch. 30

Network Service: CBS.

Licensee: Viacom Inc., 2000 K St. NW, Suite 725, Washington, DC 20006.

Studio: 1170 Soldiers Field Rd., Boston, MA 02134.

Mailing Address: 1170 Soldiers Field Rd., Boston, MA 02134.

Phone: 617-787-7000. Fax: 617-787-5969.

E-mail: goldman@boston.cbs.com

Web Site: http://www.wbz4.com

Technical Facilities: Channel No. 30 (566-572 MHz). Authorized power: 725-kw max. visual. Antenna: 1280-ft above av. terrain, 1270-ft. above ground, 1424-ft. above sea level.

Latitude Longitude

€

18' 14' 37" 14"

Requests CP for change to 825-kw visual; BPCDT-20040617AAG

Transmitter: 350 Cedar St., Needham.

Note: Latitude and longitude coordinates shown are based on the North American Datum of 1927 (NAD 27) as currently required by the Mass Media Bureau of the FCC.

Ownership: Viacom Inc. (Group Owner).

Began Operation: May 10, 1999. High Definition.

Represented (legal): Leventhal, Senter & Lerman PLLC.

Personnel:

Ed Goldman, Vice President & General Manager.

Jack Berry, Director of Operations & Engineering.

Al Turner, Executive Director of Sales.

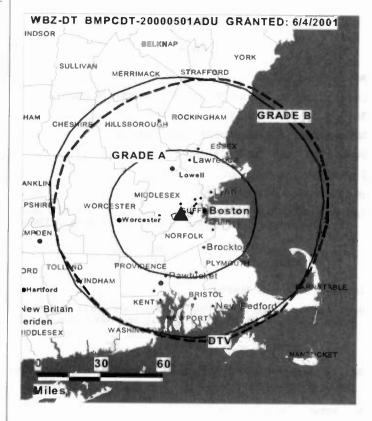
Deb Killick, Local Sales Manager.

Matt Ellis, News Director.

Bob Hess, Chief Engineer.

Bob Houghton, Business Manager.

Lee Kinberg, Program & Research Director.



© 2005 Warren Communications News

Maria Nocito, Marketing Projects Director.

Paul Pabis, Production Manager.

Kenny Lawrence, Creative Services Director.

Pat Kreger, Public Affairs Director.

City of License: Boston. Station DMA: Boston, MA-Manchester, NH. Rank: 5.

WBZ-TV Ch. 4

Network Service: CBS

Licensee: Viacom Inc., 2000 K St. NW, Suite 725, Washington, DC 20006.

Studio: 1170 Soldiers Field Rd., Boston, MA 02134.

Mailing Address: 1170 Soldiers Field Rd., Boston, MA 02134.

Phone: 617-787-7000. Fax: 617-787-5969

E-mail: goldman@boston.cbs.com Web Site: http://www.wbz4.com

Technical Facilities: Channel No. 4 (66-72 MHz). Authorized power: 60.3-kw visual, 9.75-kw aural. Antenna: 1158-ft above av. terrain, 1148-ft. above ground, 1302-ft above sea level.

Latitude

٦

18 14

8' 3

Transmitter: 350 Cedar St., Needham.

Longitude

Digital Facilities: Channel No. 30 (566-572 MHz). Power: 725-kw max. visual. Antenna: 1280-ft above av. terrain, 1270-ft. above ground, 1424-ft. above sea level.

Latitude Longitude

42°

18'

37" 14"

Note: Latitude and longitude coordinates shown are based on the North American Datum of 1927 (NAD 27) as currently required by the Mass Media Bureau of the FCC.

Multichannel TV Sound: Stereo only

Satellite Earth Statlons: Transmitter RCA; Scientific-Atlanta, 10-meter C-band; Satcom Technologies, 5.5-meter Ku-band; Standard Communications, Scientific-Atlanta receivers.

AM Affiliate: WBZ, 50-kw, 1030 kHz.

SNG Mobile Dish: Satcom Technologies, 2.4-meter Ku-band.

News Services: UPI, CNN Newsource, AP

Ownership: Viacom Inc. (Group Owner).

Began Operation: June 9, 1948. Original licensee Westinghouse Broadcasting (Group W) acquired CBS Inc. November 22, 1995. Merger of CBS Inc. into present owner approved by FCC May 3, 2000.

Represented (sales): Viacom Stations Sales.

Represented (legal): Leventhal, Senter & Lerman PLLC.

Personnel:

Ed Goldman, Vice President & General Manager.

Jack Berry, Director of Operations & Engineering.

Al Turner, Executive Director of Sales

Deb Killick, Local Sales Manager.

Matt Ellis, News Director.

Bob Hess, Chief Engineer.

Bob Houghton, Business Manager.

Lee Kinberg, Program & Research Director.

Maria Nocito, Marketing Projects Director.



WBZ-TV BPCT-981203KF GRANTED: 12/15/99 Portland

itchburg • Gr mpshire **Boston** • Braintree Woonsocket - Windso Attlebor ford Bristol . Fall River Newingto 1eriden Nantucket 60 30 n

© 2005 Warren Communications News

Paul Pabis, Production Manager.

Kenny Lawrence, Creative Services Director.

Pat Kreger, Public Affairs Director.

Rates: On request.

Miles

City of License: Boston. Station DMA: Boston, MA-Manchester, NH. Rank: 5.

Circulation © 2004 Nielsen. Coverage based on Nielsen study

GrandTotal	Cable	Non-cable	Total
	TV Households	TV Households	TV Households
Estimated Station Totals * Average Weekly Circulation (2004) Average Daily Circulation (2004)	2,668,200 1,672,281	422,600 216,109	3,090,800 1,888,390 903,190

Station DMA Total	Cable	Non-cable	Total
	TV Households	TV Households	TV Households
Estimated Station Totals * Average Weekly Circulation (2004) Average Daily Circulation (2004)	2,006,590 1,517,326	304,490 199,828	2,311,080 1,717,154 841,899

Other DMA Total	Cable	Non-cable	Total
	TV Households	TV Households	TV Households
Estimated Station Totals * Average Weekly Circulation (2004) Average Daily Circulation (2004)	661,610 154,955	118,110 16,281	779,720 171,236 61,291

*Estimated station totals are sums of the Nielsen TV and Cable TV household estimates for each county in which the station registers viewing of more than 5% as per the Nielsen Survey Methods.

WCVB-DT Ch. 20

Network Service: ABC.

Licensee: WCVB Hearst-Argyle Television Inc., 888 7th Ave., New York, NY 10016.

Studio: 5 TV Place, Needham, MA 02494.

Mailing Address: 5 TV Place, Needham, MA 02494.

Phone: 781-449-0400. Fax: 781-449-0260.

E-mail: wcvb@aol.com

Web Site: http://www.thebostonchannel.com

Technical Facilities: Channel No. 20 (506-512 MHz). Authorized power: 200-kw max visual. Antenna: 627-ft above av. terrain, 617-ft. above ground, 771-ft. above sea

level.

Latitude Longitude

Holds CP for change to 700-kw max. visual, 1280-ft above av. terrain, 1270-ft.

above ground, 1421-ft. above sea level; BMPCDT-981221KG.

Transmitter: 350 Cedar St., Needham, Norfolk County.

Note: Latitude and longitude coordinates shown are based on the North American Datum of 1927 (NAD 27) as currently required by the Mass Media Bureau of the FCC.

Ownership: Hearst-Argyle Television Inc. (Group Owner).

Began Operation: October 28, 1998.

Represented (sales): Eagle Television Sales.

Represented (engineering): Cavell, Mertz & Davis Inc.

Personnel:

Paul A. La Camera, President & General Manager.

Joe Rebelo, Commercial Operations Director.

Andy Hoffman, General Sales Manager.

Peter Hennessey, General Sales Manager.

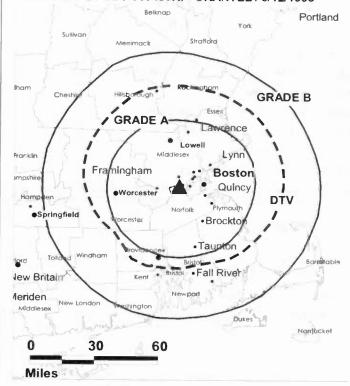
Marc Fauci, Local Sales Manager.

Brian P. O'Keefe, National Sales Manager.

Coleen Marren, News Director

David Kaylor, Engineering Director.

WCVB-DT BPCDT-980430KF GRANTED: 6/12/1998



© 2005 Warren Communications News

Gloria Spence, Finance Director.

Elizabeth Cheng, Vice President & Program Director.

Patrick Baldwin, Promotion & Creative Services Director.

Rena Salzman, Research Director.

Karen Holmes Ward, Director of Public Affairs & Community Services.

Nancy Allan, Assistant to the General Manager.

Rates: On request.

City of License: Boston. Station DMA: Boston, MA-Manchester, NH. Rank: 5.

WCVB-TV Ch. 5

Network Service: ABC.

Licensee: WCVB Hearst-Argyle Television Inc., 888 7th Ave., New York, NY 10106.

Studio: 5 TV Place, Needham, MA 02494.

Mailing Address: 5 TV Place, Needham, MA 02494.

Phone: 781-449-0400. Fax: 781-449-0260.

E-mail: wcvb@aol.com

Web Site: http://www.thebostonchannel.com

Technical Facilities: Channel No. 5 (76-82 MHz). Authorized power: 100-kw visual, 10-kw aural. Antenna: 960-ft above av. terrain, 1199-ft. above ground, 1200-ft. above sea level.

Latitude Longitude 42°

18'

' 37" ' 14"

Holds CP for change to 91.2-kw visual, 748-ft above av. terrain, 738-ft. above ground, 889-ft. above sea level; BPCT-981123KI.

Transmitter: 350 Cedar St., Needham.

Digital Facilities: Channel No. 20 (506-512 MHz). Power: 200-kw max. visual. Antenna: 627-ft above av, terrain, 617-ft, above ground, 771-ft, above sea level.

Latitude Longitude 42°

18'

37" 14"

Note: Latitude and longitude coordinates shown are based on the North American Datum of 1927 (NAD 27) as currently required by the Mass Media Bureau of the FCC.

Multichannel TV Sound: Stereo only.

Satellite Earth Stations: Transmitter RCA; Vertex, 4.5-meter Ku-band; Sclentific-Atlanta, 4.5-meter C-band; Harris, 6.1-meter Ku-band; Harris, 6.1-meter C-band; Andrew, 7-meter C-band; Sclentific-Atlanta, M/A-Com, Harris, Avantek receivers.

News Services: UPI, CNN Newsource, AP, ABC NewsOne.

Ownership: Hearst-Argyle Television Inc. (Group Owner).

Began Dperation: March 19, 1972. Merger with Argyle Television Inc. to form present owner approved by FCC June 2, 1997 (Television Digest, Vol. 37:13, 29, 35). Sale to Hearst Broadcasting by Metromedia approved by FCC November 14, 1985. Sale to Metromedia by Boston Broadcasters approved by FCC April 1, 1982 (Vol. 21:30, 31, 22:1, 14).

Represented (sales): Eagle Television Sales.

Personnel:

Paul A. La Camera, President & General Manager.

Joe Rebelo, Commercial Operations Director.

Andy Hoffman, General Sales Manager.

Peter Hennessey, General Sales Manager.

Marc Fauci, Local Sales Manager.

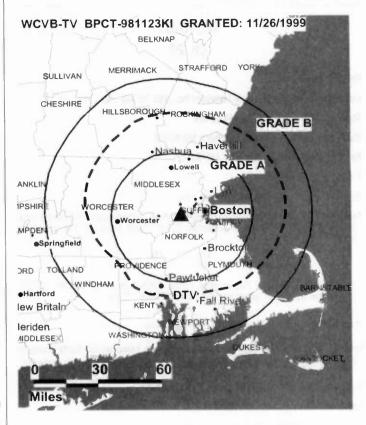
Brian P. O'Keefe, National Sales Manager.

Coleen Marren, News Director.

David Kaylor, Engineering Director.

Gloria Spence, Finance Director.

Elizabeth Cheng, Vice President & Program Director.



© 2005 Warren Communications News

Patrick Baldwin, Promotion & Creative Services Director.

Rena Salzman, Research Director.

Karen Holmes Ward, Director of Public Affairs & Community Services.

Nancy Allan, Assistant to the General Manager.

Rates: On request.

City of License: Boston, Station DMA: Boston, MA-Manchester, NH. Rank: 5

Circulation © 2004 Nielsen. Coverage based on Nielsen study

Cable TV Households	Non-cable TV Households	Total TV Households
2,496,840 1,600,205	405,270 215,072	2,902,110 1,815,277 864,319
Cable TV Households	Non-cable TV Households	Total TV Households
2,006,590 1,461,287	304,490 202,027	2,311,080 1,663,314 809,153
Cable TV Households	Non-cable TV Households	Total TV Households
490,250 138,918	100,780 13,045	591,030 151,963 55,166
	TV Households 2,496,840 1,600,205 Cable TV Households 2,006,590 1,461,287 Cable TV Households 490,250	TV Households TV Households 2,496,840

^{*}Estimated station totals are sums of the Nielsen TV and Cable TV household estimates for each county in which the station registers viewing of more than 5% as per the Nielsen Survey Methods.

WFXT Ch. 25

Network Service: FOX.

Licensee: Fox Television Stations Inc., 5151 Wisconsin Ave. NW, Washington, DC

20016

Studio: 25 Fox Dr., Dedham, MA 02027.

Mailing Address: Box 9125, Dedham, MA 02027-9125.

Phone: 781-467-2525. Fax: 781-467-7213.

Web Site: http://www.fox25.com

Technical Facilities: Channel No. 25 (536-542 MHz). Authorized power: 1380-kw max. visual. Antenna: 1170-ft above av. terraln, 1168-ft. above ground, 1316-ft.

above sea level.

Latitude 42° 18' 12" Longitude 71° 13' 08"

Transmitter: 144 Cabot St.

Digital Facilities: Channel No. 31 (572-578 MHz). Power: 78-kw max. visual. Antenna: 1083-ft above av. terraln, 1076-ft. above ground, 1224-ft. above sea level.

Latitude 42° 18' 12" Longitude 71° 13' 08"

Note: Latitude and longitude coordinates shown are based on the North American Datum of 1927 (NAD 27) as currently required by the Mass Medla Bureau of the FCC.

Satellite Earth Station: Transmitter RCA; Scientific-Atlanta, 10-meter C-band; Scientific-Atlanta receivers.

News Service: UPI.

Ownership: Fox Television Stations Inc. (Group Owner).

Began Operation: October 10, 1977. Sale to Fox Television Stations by CBN Broadcasting Network Inc. approved by FCC November 18, 1986 (Television Digest, Vol. 26:33). Transfer of control to trustees approved by FCC April 26, 1989 (Vol. 28:11, 17, 25; 29:18). Sale to Boston Celtics Communications LP approved by FCC April 25, 1990 (Vol. 29: 39) Sale to present owner approved by FCC June 7, 1995 (Vol. 34:48, 49, 50).

Represented (legal): Hogan & Hartson LLP.

Personnel:

Gregg Kelley, Vice President & General Manager.

Chris Tzianabos, General Sales Manager.

Rob Willinger, Local Sales Manager.

Jody Robie, Local Sales Manager.

Keith MacPherson, National Sales Manager.

Scott Matthews, Vice President & News Director.

Lisa Graham, Vice President & News Director.

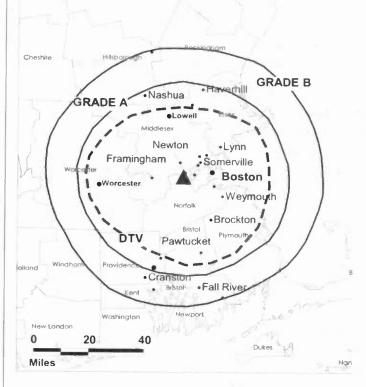
Paul Harrigan, Vice President, Finance.

Tricia Maloney, Program & Research Director.

Susan Pascal, Vice President, Creative Services.

Debbie Pellerin, Traffic Director.

WFXT BMLCT-911001LV GRANTED: 3/26/92



© 2005 Warren Communications News

Linda DiStefano, Director of Human Resources

Rates: On request.

City of License: Boston, Station DMA; Boston, MA-Manchester, NH, Rank; 5.

Circulation © 2004 Nielsen. Coverage based on Nielsen study.

GrandTotal	Cable	Non-cable	Total
	TV Households	TV Households	TV Households
Estimated Station Totals * Average Weekly Circulation (2004) Average Daily Circulation (2004)	2,327,200 1,341,488	417,290 194,798	2,744,490 1,536,286 595,390
Station DMA Total	Cable	Non-cable	Total
	TV Households	TV Households	TV Households
Estimated Station Totals * Average Weekly Circulation (2004) Average Daily Circulation (2004)	2,006,590 1,264,564	304,490 176,651	2,311,080 1,441,215 567,449
Other DMA Total	Cable	Non-cable	Total
	TV Households	TV Households	TV Households
Estimated Station Totals * Average Weekly Circulation (2004) Average Daily Circulation (2004)	320,610 76,924	112,800 18,147	433,410 95,071 27,941

^{*}Estimated station totals are sums of the Nielsen TV and Cable TV household estimates for each county in which the station registers viewing of more than 5% as per the Nielsen Survey Methods.

WFXT-DT Ch. 31

Network Service: FOX.

Licensee: Fox Television Stations Inc., 5151 Wisconsin Ave. NW, Washington, DC

20016.

Studio: 25 Fox Dr., Dedham, MA 02027.

Mailing Address: Box 9125, Dedham, MA 02027-9125.

Phone: 781-467-2525. Fax: 781-467-7213.

Web Site: http://www.fox25.com

Technical Facilities: Channel No. 31 (572-578 MHz). Authorized power: 78-kw max. visual. Antenna: 1083-ft above av. terrain, 1076-ft. above ground, 1224-ft. above

sea level.

Latitude Longitude 42°

18' 13'

8' 12" 3' 08"

Requests CP for change to 154-kw max. visual; BPCDT-990526KH.

Transmitter: 140 Cabot St., Needham.

Note: Latitude and longitude coordinates shown are based on the North American Datum of 1927 (NAD 27) as currently required by the Mass Media Bureau of the FCC.

Ownership: Fox Television Stations Inc. (Group Owner).

Began Operation: April 15, 1999.

Personnel:

Gregg Kelley, Vice President & General Manager.

Chris Tzianabos, General Sales Manager.

Rob Willinger, Local Sales Manager.

Jody Robie, Local Sales Manager.

Keith MacPherson, National Sales Manager.

Scott Matthews, Vice President & News Director.

Lisa Graham, Vice President, News.

Paul Harrigan, Vice President, Finance.

Tricia Maloney, Program & Research Director.

Cheshire Hillsborough GRADE B Haverhill Middlesex Newton Framingham Somerville Boston Weymouth

Pawtucket

Brockton

• Fall Rive

WFXT-DT BPCDT-980501KF GRANTED: 7/23/1998

© 2005 Warren Communications News

Susan Pascal, Vice President, Creative Services

40

Debby Pellerin, Traffic Director.

20

Linda DIStefano, Director of Human Resources.

Rates: On request.

folland

0

Miles

City of License: Boston. Station DMA: Boston, MA-Manchester, NH. Rank: 5.

WHDH-DT Ch. 42

Network Service: NBC

Licensee: WHDH-TV, Government Center, 7 Bullfinch Place, Boston, MA 02114-2977.

Studio: Government Center, 7 Bullfinch Place, Boston, MA 02114-2977.

Malling Address: 7 Bullfinch Place, Government Center, Boston, MA 02114-2977.

Phone: 617-725-0777; 617-725-0757. Fax: 617-723-6117.

E-mail: webmaster@whdh.com

Web Site: http://www.whdh.com

Technical Facilitles: Channel No. 42 (638-644 MHz). Authorized power: 948-kw max. visual. Antenna: 945-ft above av. terrain, 978-ft. above ground, 1089-ft. above sea

level.

Latitude 42° 18' 41 Longitude 71° 13' 00

Transmitter: MA-45 Tower Rd., Newton.

Note: Latitude and longitude coordinates shown are based on the North American Datum of 1927 (NAD 27) as currently required by the Mass Media Bureau of the FCC.

SNG Mobile Dish: Frontline, 2.3-meter Ku-band.

Ownership: Sunbeam Television Corp. (Group Owner).

Began Operation: May 1, 1999.

Represented (sales): TeleRep Inc.

Personnel:

Michael Carson, Vice President & General Manager.

Ed Kosowski, Senior VP, News & Station Manager.

Michelle Dempsey-Dubrow, General Sales Manager.

Neil Kelleher, Local Sales Manager.

Christian Wayland, National Sales Manager.

James Shultis, Vice President & Engineering Director.

Mike Smith, Business Manager.

Joan McCready, Program Director.

Valerie Sheehy, Program Coordinator.

Steve Donald, Promotion Director.

Kouri Cataldo, Research Director.

Patricia Markham, Traffic Manager.

Rates: On request.

City of License: Boston. Station DMA: Boston, MA-Manchester, NH. Rank: 5.

WHDH-TV Ch. 7

Network Service: NBC

Licensee: WHDH-TV Co., Government Center, 7 Bulfinch Place, Boston, MA 02114-2977

Studio: Government Center, 7 Bulfinch Place, Boston, MA 02114-2977.

Mailing Address: Government Center, 7 Bulfinch Place, Boston, MA 02114-2977.

Phone: 617-725-0777; 617-725-0757. Fax: 617-723-6117.

E-mail: webmaster@whdh.com
Web Site: http://www.whdh.com

Technical Facilities: Channel No. 7 (174-180 MHz). Authorized power: 316-kw visual, 63.2-kw aural. Antenna: 1000-ft above av. terrain, 1069-ft. above ground, 1184-ft. above sea level.

Latitude 42° 18' 40" Longitude 71° 13' 00"

Transmitter: Tower Rd., Newton

Digital Facilities: Channel No. 42 (638-644 MHz). Power: 948-kw max. visual. Antenna: 945-ft above av. terrain, 978-ft. above ground, 1089-ft. above sea level.

Latitude 42° 18' 41" Longitude 71° 13' 00"

FCC Digital File Number: BPCDT-980326KF. Granted: July 23, 1998

Note: Latitude and longitude coordinates shown are based on the North American Datum of 1927 (NAD 27) as currently required by the Mass Media Bureau of the FCC.

Multichannel TV Sound: Stereo only.

Satellite Earth Stations: Transmitter Larcan; Andrew, 4.5-meter KC-band; Andrew, 4.6-meter Ku-band; Andrew, 5.6-meter Ku-band; Scientific-Atlanta, 7-meter C-band; Andrew, 9-meter C-band; Standard Agile Omni, Scientific-Atlanta receivers.

News Services: Reuters TV, NBC News Channel, CNN Newsource, AP.

Ownership: Sunbeam Television Corp. (Group Owner).

Began Operation: June 21, 1948. Original owner was RKO General Inc. Following loss of station license, combination of two competing applicants began operation May 22, 1982 (Televislon Digest, Vol. 18:17, 36; 21:49; 22:1, 4, 19). Sale to present owner approved by FCC June 3, 1993 (Vol. 33:17).

Represented (sales): TeleRep Inc.

Represented (legal): Koteen & Naftalin LLP.

Personnel:

Michael Carson, Vice President & General Manager.

Ed Kosowski, Senior VP, News & Station Manager,

Michele Dempsey-Dubrow, General Sales Manager.

Neil Kelleher, Local Sales Manager.

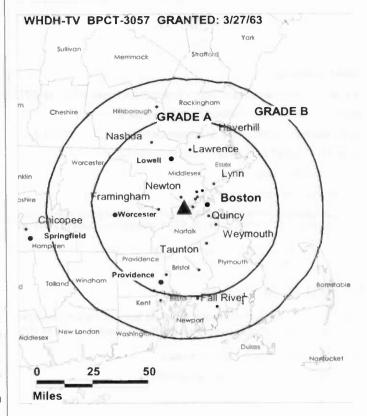
Christian Wayland, National Sales Manager.

Jim Shultis, Vice President, Engineering.

Mike Smith, Business Manager.

Joan McCready, Program Director.

Valerie Sheehy, Program Coordinator.



© 2005 Warren Communications News

Steve Donald, Promotion Director.

Kouri Cataldo, Research Director

Patricia Markham, Traffic Manager.

Rates: On request.

City of License: Boston. Station DMA: Boston, MA-Manchester, NH. Rank: 5.

Circulation © 2004 Nielsen, Coverage based on Nielsen study.

GrandTotal	Cable	Non-cable	Total
	TV Households	TV Households	TV Households
Estimated Station Totals * Average Weekly Circulation (2004) Average Daily Circulation (2004)	2,350,670 1,689,044	431,120 245,155	2,781,790 1,934,199 1,027,145
Station OMA Total	Cable	Non-cable	Total
	TV Households	TV Households	TV Households
Estimated Station Totals * Average Weekly Circulation (2004) Average Daily Circulation (2004)	2,006,590 1,558,275	304,490 224,479	2,311,080 1,782,754 964,213
Other OMA Total	Cable	Non-cable	Total
	TV Households	TV Households	TV Households
Estimated Station Totals * Average Weekly Circulation (2004) Average Daily Circulation (2004)	344,080 130,769	126,630 20,676	470,710 151,445 62,932

*Estimated station totals are sums of the Nielsen TV and Cable TV household estimates for each county in which the station registers viewing of more than 5% as per the Nielsen Survey Methods.

Massachusetts - Boston

WSBK-DT

Ch. 39

Network Service: UPN.

Licensee: Viacom Inc., 5202 River Rd., Bethesda, MD 20816.

Studio: 1170 Soldiers Field Rd., Boston, MA 02134.

Mailing Address: 1170 Soldiers Field Rd., Boston, MA 02134.

Phone: 617-787-7000. Fax: 617-787-5969.

E-mail: webmaster@upn38.com Web Site: http://www.upn38.com

Technical Facilities: Channel No. 39 (320-626 MHz). Authorized power: 135-kw max.

visual. Antenna: 1280-ft above av. terrain, 1270-ft. above ground.

Latitude Longitude

42°

181

. . .

Note: Latitude and longitude coordinates shown are based on the North American Datum of 1927 (NAD 27) as currently required by the Mass Media Bureau of the FCC.

Ownership: Viacom Inc. (Group Owner).

Began Operation: January 1, 2002. Standard Definition.

Represented (sales): Millennium Sales & Marketing.

Personnel:

Julio Marenghi, Vice President & General Manager.

John Antaya, Sales Director.

Scott McGavrick, General Sales Manager.

Marty Breden, Traffic Manager.

Christine Braga, Program Coordinator.

Matt Ellis, News Director.

Lee Kinberg, Program Director.

Pat Kreger, Public Affairs Director.

Jack Berry, Chief Engineer.

City of License: Boston. Station DMA: Boston, MA-Manchester, NH. Rank: 5.

WSBK-TV Ch. 38

Network Service: UPN

Licensee: Viacom Inc., 2000 K St. NW, Suite 725, Washington, DC 20006

Studio: 1170 Soldiers Field Rd., Boston, MA 02134.

Mailing Address: 1170 Soldiers Field Rd., Brighton, MA 02134.

Phone: 617-787-7000. Fax: 617-787-5969.

E-mail: webmaster@upn38.com Web Site: http://www.upn38.com

Technical Facilities: Channel No. 38 (614-620 MHz). Authorized power: 2370-kw max. visual. Antenna: 1180-ft above av. terrain, 1201-ft. above ground, 1349-ft.

above sea level.

Latitude Longitude

Transmitter: 0.33-mi. E of Highland Ave. & Rte. 128, Needham.

Digital Facilities: Channel No. 39 (320-626 MHz). Power: 135-kw max. visual. Antenna: 1280-ft above av. terrain, 1270-ft. above ground.

14 Longitude

FCC Digital File Number: BPCDT-19991029AEJ. Granted: January 10, 2002.

Note: Latitude and longitude coordinates shown are based on the North American Datum of 1927 (NAD 27) as currently required by the Mass Media Bureau of the FCC.

Satellite Earth Stations: Transmitter Harris; Vertex, 6.2-meter; Scientific-Atlanta, 10-meter, Standard Communications, Scientific-Atlanta receivers.

News Service: AP

Ownership: Viacom Inc. (Group Owner).

Began Operation: October 12, 1964. Transfer of control to Storer Broadcasting by Catholic TV Center approved by FCC July 29, 1966 (Television Digest, Vol. 6:15, 31). Transfer of control to SCI Television approved by FCC October 29, 1987. Transfer of control by Clifford E. Eley, trustee, approved by FCC September 1, 1992. Transfer of control to New World Television Inc. approved by FCC March 22, 1993. Sale to present owner by New World Television Inc. approved by FCC February 27, 1995 (Vol. 34:49, 35:11)

Represented (sales): Millennium Sales & Marketing.

Personnel:

Julio Marenghi, Vice President & General Manager.

Patrick Commaine, Local Sales Manager.

Marty Breden, Traffic Manager.

Christine Braga, Program Coordinator.

Scott McGavick, General Sales Manager.

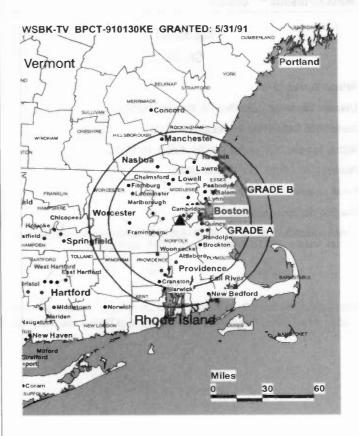
Matt Ellis, News Director

John Antava, Sales Director.

Jack Berry, Chief Engineer.

Lee Kinberg, Program Director

Ross Kramer, Research Director.



© 2005 Warren Communications News

Kenny Lawrence, Marketing & Creative Services Director.

Pat Kreger, Public Affairs Director.

Rates: On request.

GrandTotal

City of License: Boston, Station DMA: Boston, MA-Manchester, NH. Rank: 5.

Circulation © 2004 Nielsen. Coverage based on Nielsen study

	TV Households	TV Households	TV Households
Estimated Station Totals * Average Weekly Circulation (2004) Average Daily Circulation (2004)	2,863,430 1,204,570	717,450 186,240	3,580,880 1,390,810 454,486
Station OMA Total	Cable TV Households	Non-cable TV Households	Total TV Households
Estimated Station Totals *	2 006 590	297.100	2.303.690

Cable

Non-cable

Total

Average Weekly Circulation (2004) Average Daily Circulation (2004)	1,043,228	149,202	1,192,430 411,018
Other OMA Total	Cable TV Households	Non-cable TV Households	Total TV Households
Estimated Station Totals * Average Weekly Circulation (2004) Average Dally Circulation (2004)	856,840 161,342	420,350 37,038	1,277,190 198,380 43,468

^{*}Estimated station totals are sums of the Nielsen TV and Cable TV household estimates for each county in which the station registers viewing of more than 5% as per the Nielsen Survey Methods.

WLVI-DT Ch. 41

Network Service: WBN.

Grantee: WLVI Inc., 435 N. Michigan Ave., Chicago, IL 60611.

Studio: 75 Morrissey Blvd., Boston, MA 02125.

Mailing Address: 75 Morrissey Blvd., Boston, MA 02125.

Phone: 617-265-5656. Fax: 617-265-2538.

E-mail: vmanzi@tribune.com

Web Site: http://www.wb56.com

Technical Facilities: Channel No. 41 (632-638 MHz). Authorized power: 550-kw max. visual. Antenna: 1132-ft above av. terrain, 1127-ft. above ground, 1273-ft. above

sea level.

Latitude Longitude

12"

008

Note: Latitude and longitude coordinates shown are based on the North American Datum of 1927 (NAD 27) as currently required by the Mass Media Bureau of the FCC.

Ownership: Tribune Broadcasting Co. (Group Owner)

Began Operation: April 15, 2003. Operating under Special Temporary Authority at 30-kw max. visual.

Personnel:

Vincent Manzi, Vice President & General Manager.

Richard Graziono, General Sales Manager

Mark Oxton, Local Sales Manager.

Robert Burns, National Sales Manager.

Kristin Schrule, Regional Sales Manager.

Pamela Johnston, News Director,

Franco LaPietra, Chief Engineer.

Jeff Laturno, Director of Finance.

Steve Ratner, Creative Services, Promotion & Program Director.



© 2005 Warren Communications News

James Norton, Research Director,

Ruth Stroman, Traffic Manager.

Kristen Holgerson, Community Affairs & Public Relations Director.

City of License: Cambridge. Station DMA: Boston, MA-Manchester, NH. Rank: 5.

WLVI-TV Ch. 56

Network Service: WBN.

Licensee: WLVI-TV Inc., 435 N. Michigan Ave., Chicago, IL 60611.

Studio: 75 Morrissey Blvd., Boston, MA 02125.

Mailing Address: 75 Morrissey Blvd., Boston, MA 02125.

Phone: 617-265-5656. Fax: 617-265-2538.

E-mail: vmanzi@tribune.com
Web Site: http://www.wb56.com

Technical Facilities: Channel No. 56 (722-728 MHz). Authorized power: 2240-kw max. & 1660-kw horizontal visual, 226-kw & 166-kw horizontal aural. Antenna: 1180-ft above av. terrain, 1201-ft. above ground, 1349-ft. above sea level.

Latitude 42° 18' 12' Longitude 71° 13' 08'

Transmitter: 140 Cabot St., Needham.

Digital Facilities: Channel No. 41 (632-638 MHz). Power: 550-kw max. visual. Antenna: 1132-ft above av. terraln, 127-ft. above ground, 1273-ft. above sea level.

Latitude 42° 18' 12' Longitude 71° 13' 008'

FCC Digital File Number: BPCDT-19990909AAH. Granted: January 14, 2004.

Note: Latitude and longitude coordinates shown are based on the North American Datum of 1927 (NAD 27) as currently required by the Mass Media Bureau of the FCC.

Satellite Earth Statlons: Transmitter Comark; EASI, 4.6-meter Ku-band; Cyclesat, 4.6-meter KC-band; Vertex, 5-meter Ku-band; Microdyne, 5-meter KC-band; Standard Agile Omni receivers.

News Services: CNN Newsource, AP.

Ownership: Tribune Broadcasting Co. (Group Owner).

Began Operation: August 31, 1953. Left air March 30, 1956. Sale to Harvey Radio Labs by Middlesex Broadcasting approved by FCC September 1, 1959. Harvey operated station experimentally from May 17 to November 17, 1962. Sale to Kaiser Broadcasting approved by FCC October 20, 1966 (Television Digest, Vol. 6:26, 43) and station resumed operation December 21, 1966. Sale to Field by Kaiser approved by FCC June 22, 1977 (Vol. 16:51; 17:26). Sale to Gannett Broadcasting Group by Field Communications approved by FCC May 12, 1983 (Vol. 22:47). Sale to present owner by Gannett approved by FCC April 6, 1994 (Vol. 34:15).

Represented (sales): HRP.

Personnel:

Vincent Manzi, Vice President & General Manager.

Richard Graziano, General Sales Manager

Mark Oxton, Local Sales Manager.

Robert Burns, National Sales Manager.

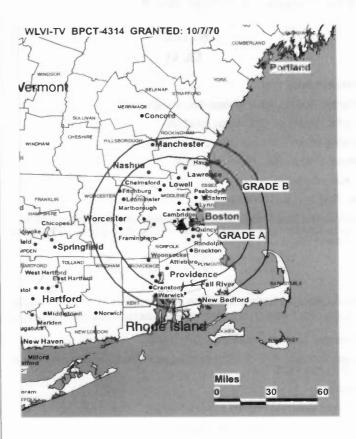
Kristin Schrule, Regional Sales Manager.

Pamela Johnston, News Director.

Franco La Pietra, Chief Englneer.

Jeff Laturno, Director of Finance.

Steven A. Ratner, Creative Services, Promotion & Program Director.



© 2005 Warren Communications News

James Norton, Research Director.

Ruth Stroman, Traffic Manager

Kristen Holgerson, Community Affairs & Public Relations Director.

Rates: On request.

City of License: Cambridge. Station DMA: Boston, MA-Manchester, NH. Rank: 5.

Circulation © 2004 Nielsen. Coverage based on Nielsen study

GrandTotal	Cable	Non-cable	Total
	TV Households	TV Households	TV Households
Estimated Station Totals * Average Weekly Circulation (2004) Average Daily Circulation (2004)	2,268,440 1,165,319	397,000 147,006	2,665,440 1,312,325 513,508

Station OMA Total	Cable	Non-cable	Total
	TV Households	TV Households	TV Households
Estimated Station Totals * Average Weekly Circulation (2004) Average Daily Circulation (2004)	1,996,210 1,093,142	297,100 133,716	2,293,310 1,226,858 486,755

Other OMA Total	Cable	Non-cable	Total
	TV Households	TV Households	TV Households
Estimated Station Totals * Average Weekly Circulation (2004) Average Daily Circulation (2004)	272,230 72,177	99,900 13,290	372,130 85,467 26,753

^{*}Estimated station totals are sums of the Nielsen TV and Cable TV household estimates for each county in which the station registers viewing of more than 5% as per the Nielsen Survey Methods.

WMFP Ch. 62

Network Service: IND.

Licensee: WSAH License Inc., 312 Walnut St., Suite 2800, Cincinnati, OH 45202.

Studio: One Beacon St., 35th Floor, Boston, MA 02108.

Mailing Address: One Beacon St., 35th Floor, Boston, MA 02108.

Phone: 617-720-1062. Fax: 617-720-0462.

Technical Facilities: Channel No. 62 (758-764 MHz). Authorized power: 5000-kw max. visual. Antenna: 610-ft above av. terrain, 604-ft. above ground, 663-ft. above sea level.

> Latitude 29" Longitude

Transmitter: One Beacon St

Digital Facilities: Channel No. 18 (494-500 MHz). Power: 1000-kw max. visual. Antenna: 1172-ft above av. terrain, 1214-ft. above ground, 1313-ft. above sea level.

Longitude

FCC Digital File Number: BPCDT-19991101AFC. (pending)

Note: Latitude and longitude coordinates shown are based on the North American Datum of 1927 (NAD 27) as currently required by the Mass Media Bureau of the FCC.

Satellite Earth Station: Transmitter Comark; Paraclipse, 3.8-meter.

Ownership: E. W. Scripps Co. (Group Owner).

Began Operation: October 16, 1987. Transfer of control from MFP Inc. to Shop At Home Inc. approved by FCC July 18, 1994. Shop At Home Inc. became Summit America Television Inc. after The E. W. Scripps Co. acquired 70% interest October 31, 2002. Transfer to present owner by Summit America Television Inc. approved by FCC February 27, 2004.

Represented (legal): Baker & Hostetler LLP.

Represented (engineering): Moffet, Larson & Johnson Inc.

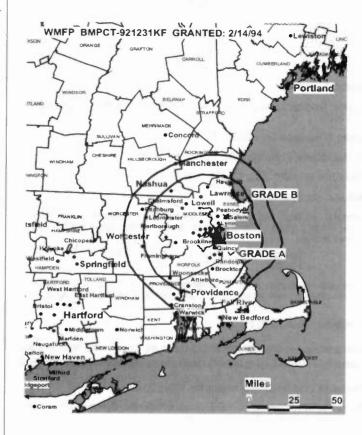
Personnel:

Bill Desmond, General Manager & Chief Engineer.

Von Rommel, Operator & Traffic Manager.

Rates: On request

City of License: Lawrence. Station DMA: Boston, MA-Manchester, NH. Rank: 5.



© 2005 Warren Communications News

Circulation © 2004 Nielsen. Coverage based on Nielsen study

GrandTotal	Cable	Non-cable	Total
	TV Households	TV Households	TV Households
Estimated Station Totals * Average Weekly Circulation (2004) Average Daily Circulation (2004)	25,520 1,567	0	25,520 1,567 221
Station DMA Total	Cable	Non-cable	Total
	TV Households	TV Households	TV House ho lds
Estimated Station Totals * Average Weekly Circulation (2004) Average Daily Circulation (2004)	25,520 1,567	0	25,520 1,567 221

[&]quot;Estimated station totals are sums of the Nielsen TV and Cable TV household estimates for each county in which the station registers viewing of more than 5% as per the Nielsen Survey Methods.

221

WUTF-DT Ch. 23

Network Service: TEL

Grantee: Univision Partnership, 1999 Avenue of the Stars, Suite 3050, Los Angeles,

Studio: 71 Parmenter Rd., Hudson, MA 01749.

Mailing Address: 71 Parmenter Rd., Hudson, MA 01749.

Phone: 978-562-0660. Fax: 978-562-1166.

Web Site: http://www.univision.com

Technical Facilities: Channel No. 23 (524-530 MHz). Authorized power: 49.6-kw max. visual. Antenna: 1070-ft above av. terrain, 1129-ft. above ground, 1332-ft. above sea level.

Sea level.

Latitude Longitude 42°

23'

03" 41"

Requests modification of CP for change to 100-kw max. visual, 1095-ft above av. terrain, 1148-ft. above ground, 1352-ft. above sea level; BMPCDT-981008KE.

Transmitter: 1.9-mi. N270 E.

Note: Latitude and longitude coordinates shown are based on the North American Datum of 1927 (NAD 27) as currently required by the Mass Media Bureau of the FCC.

Ownership: Univision Communications Inc. (Group Owner).

Began Operation: January 1, 1998. Standard Definition. Operating under Special Temporary Authority at 50-kw max. visual.

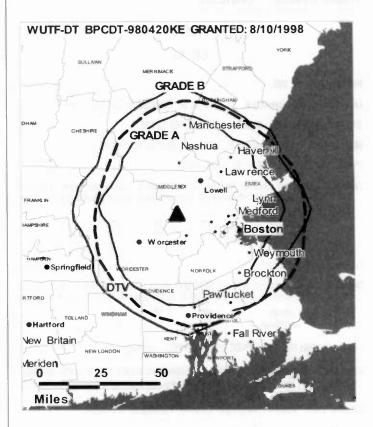
Represented (engineering): John F. X. Browne & Associates PC.

Personnel:

Augustine Martinez, General Manager.

Heather Robinson, Traffic Manager.

Alexander Von Lichtenberg, Station & Sales Manager.



© 2005 Warren Communications News

Richard Peper, Chief Engineer.

City of License: Marlborough. Station DMA: Boston, MA-Manchester, NH. Rank: 5. Nielsen Data: Not available.

WUTF-TV Ch. 66

Network Service: TEL.

Licensee: Telefutura Boston LLC, 1999 Avenue of the Stars, Suite 3050, Los Angeles, CA 90067.

Studio: 71 Parmenter Rd., Hudson, MA 01749.

Mailing Address: 71 Parmenter Rd., Hudson, MA 01749.

Phone: 978-562-0660. Fax: 978-562-1166.

Web Site: http://www.univision.com

Technical Facilities: Channel No. 66 (782-788 MHz). Authorized power: 3630-kw max. visual. Antenna: 1168-ft above av. terrain, 1227-ft. above ground, 1430-ft. above sea level.

Latitude 42° 23' 03" Longitude 71° 29' 41"

Requests CP for change to 3311-kw max. visual, 1168-ft above av. terrain, 1227-ft. above ground, 1430-ft. above sea level; lat. 42° 23' 002", long. 71° 29' 37", BPCT-20040218AAB.

Transmitter: 71 Parmenter Rd., Hudson.

Digital Facilities: Channel No. 23 (524-530 MHz). Power: 49.6-kw max. visual Antenna: 1070-ft above av. terrain, 1129-ft. above ground, 1332-ft. above sea level.

Latitude 42° 23' 03 Longitude 71° 29' 41

Note: Latitude and longitude coordinates shown are based on the North American Datum of 1927 (NAD 27) as currently required by the Mass Media Bureau of the FCC.

Multichannel TV Sound: Stereo and separate audio program.

Satellite Earth Stations: Vertex, 4.5-meter C-band; Comtech, 7.3-meter C-band; Plnzone receivers.

Ownership: Univision Communications Inc. (Group Owner)

Began Operation: February 12, 1985. Sale to present owner by USA Broadcasting approved by FCC May 21, 2001. Sale to USA Broadcasting by Amold Ginsburg & John Garabedian approved by FCC September 23, 1986 (Television Digest, Vol. 26:32, 45).

Represented (legal): Shaw Pittman.

Personnel:

Augustine Martinez, General Manager

Heather Robinson, Traffic Manager.

Alexander Von Lichtenberg, Station & Sales Manager.

Richard Peper, Chief Engineer.

Rates: On request.



© 2005 Warren Communications News

City of License: Marlborough. Station DMA: Boston, MA-Manchester, NH. Rank: 5.

Circulation © 2004 Nielsen, Coverage based on Nielsen study

GrandTotal	Cable	Non-cable	Total
	TV Households	TV Households	TV Households
Estimated Station Totals * Average Weekly Circulation (2004) Average Daily Circulation (2004)	674,730 39,790	52,630 4,210	727,360 44,000 11,358

Station OMA Total	Cable	Non-cable	Total
	TV Households	TV Households	TV Households
Estimated Station Totals * Average Weekly Circulation (2004) Average Daily Circulation (2004)	674,730 3 9,790	52,630 4,210	727,360 44,000 11,358

^{*}Estimated station totals are sums of the Nielsen TV and Cable TV household estimates for each county in which the station registers viewing of more than 5% as per the Nielsen Survey Methods.

WWDP

Ch. 46

Network Service: IND.

Licensee: Norwell Television LLC, 50 S. Hwy. 1, Suite 204, Jupiter, FL 33477.

Studio: 2 Bert Dr., West Bridgewater, MA 02379.

Mailing Address: 2 Bert Dr., West Bridgewater, MA 02379.

Phone: 508-586-4677. Fax: 508-587-0219.

Technical Facilitles: Channel No. 46 (662-668 MHz). Authorized power: 500-kw max. visual. Antenna: 351-ft above av. terrain, 384-ft. above ground, 462-ft. above sea level

Latitude 42° 01' 36' Longitude 71° 03' 35'

Requests CP for change to 1900-kw max. visual, 810-ft above av. terrain, 804-ft. above ground, 922-ft. above sea level; lat. 42° 00' 45", long. 71° 05' 39", transmitter to 0.2-mi. at 147 degrees T from intersection of Town Dump Rd. & Prospect St. BPCT-19990322KF.

Transmitter: 0.2-mi. N of West St., near Brockton.

Digital Facilities: Channel No. 52 (698-704 MHz). Power: 1000-kw max. visual. Antenna: 472-ft above av. terraln, 497-ft. above ground, 577-ft. above sea level.

Latitude 42° 000' 38 Longitude 71° 002' 42

Note: Latitude and longitude coordinates shown are based on the North American Datum of 1927 (NAD 27) as currently required by the Mass Media Bureau of the FCC.

Ownership: Norwell Television LLC (Group Owner).

Began Operation: December 6, 1986. Transfer of control to ValueVision Media Inc. (formerly ValueVision International Inc.) approved by FCC March 14, 2003.

Represented (legal): Wilmer, Cutler & Pickering.

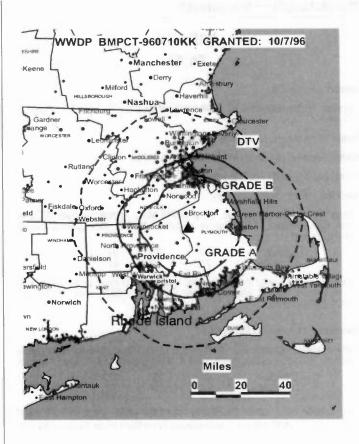
Personnel:

Patricia Domeniconi, General Manager.

Jeff Kline, Operations Manager.

Rates: On request.

City of License: Norwell. Station DMA: Boston, MA-Manchester, NH. Rank: 5.



© 2005 Warren Communications News

Circulation © 2004 Nielsen. Coverage based on Nielsen study.

GrandTotal	Cable TV Households	Non-cable TV Households	Total TV Households
Estimated Station Totals * Average Weekly Circulation (2004) Average Daily Circulation (2004)	4,140 261	0	4,140 261 25
Station DMA Total	Cable	Non-cable	Total

Station DMA Total	Cable TV Households	Non-cable TV Households	Total TV Households
Estimated Station Totals *	4.140	0	4.140
Average Weekly Circulation (2004) Average Daily Circulation (2004)	261	0	261 25

^{*}Estimated station totals are sums of the Nielsen TV and Cable TV household estimates for each county In which the station registers viewing of more than 5% as per the Nielsen Survey Methods.

WWDP-DT Ch. 52

Network Service: IND

Licensee: Norwell Television LLC, 50 S. Hwy. 1, Suite 204, Jupiter, FL 33477

Studio: 2 Bert Dr., West Bridgewater, MA 02379.

Mailing Address: 2 Bert Dr., West Bridgewater, MA 02379.

Phone: 561-833-1096.

Technical Facilities: Channel No. 52 (698-704 MHz). Authorized power: 1000-kw max. visual. Antenna: 472-ft above av. terrain, 497-ft. above ground, 577-ft. above sea level.

000' Latitude Longitude

Transmitter: Approx. 0.21-mi. at a bearing of 147 degrees T from the intersection of Town Dump Rd. & Prospect St.

Note: Latitude and longitude coordinates shown are based on the North American Datum of 1927 (NAD 27) as currently required by the Mass Media Bureau of the FCC.

Ownership: Norwell Television LLC (Group Owner).

Began Operation: March 16, 2004.

Represented (legal): Wilmer, Cutler & Pickering.

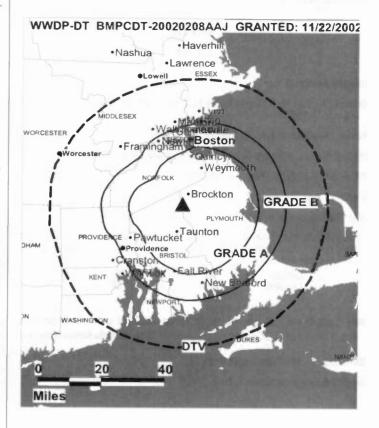
Represented (engineering): du Treil, Lundin & Rackley Inc.

Personnel:

Patricia Domeniconi, General Manager.

Jeff Kline, Operations Manager.

City of License: Norwell. Station DMA: Boston, MA-Manchester, NH. Rank: 5.



© 2005 Warren Communications News

WNYA Ch. 51

Network Service: UPN.

Grantee: Venture Technologies Group LLC, 5670 Wilshlre Blvd., Suite 1300, Los Angeles, CA 90036.

Studio: 1400 Balltown Rd., Schenectady, NY 12309.

Mailing Address: 1400 Ball Town Road, Schenectady, NY 12309.

Phone: 518-381-3751. Fax: 518-381-3740.

E-mail: wnya@loop.com

Web Site: http://www.wnyatv.com

Technical Facilities: Channel No. 51 (692-698 MHz). Authorized power: 1580-kw max. visual, aural. Antenna: 1001-ft above av. terrain, 141-ft. above ground, 2346-ft. above sea level.

Latitude 42° 30' 009" Longitude 73° 18' 58"

Note: Latitude and longitude coordinates shown are based on the North American Datum of 1927 (NAD 27) as currently required by the Mass Media Bureau of the FCC.

Ownership: Venture Technologies Group LLC.

Began Operation: September 1, 2003.

Personnel:

Duncan Brown, Station Manager.

Matt Sames, General Sales Manager.

Renee McAllister, Traffic Manager.

City of License: Pittsfield. Station DMA: Albany-Schenectady-Troy, NY. Rank: 55.

Circulation © 2004 Nielsen. Coverage based on Nielsen study.

GrandTotal	Cable	Non-cable	Total
	TV Households	TV Households	TV Households
Estimated Station Totals * Average Weekly Circulation (2004) Average Daily Circulation (2004)	323,000 20,790	6,540 458	329,540 21,248 4,174
Station DMA Total	Cable	Non-cable	Total
	TV Households	TV Households	TV Households
Estimated Station Totals * Average Weekly Circulation (2004) Average Daily Circulation (2004)	313,550 20,270	6,540 458	320,090 20,728 4,108
Other DMA Total	Cable	Non-cable	Total
	TV Households	TV Households	TV Households
Estimated Station Totals * Average Weekly Circulation (2004) Average Dally Circulation (2004)	9,450 520	0	9,450 520 66

 $^{^{\}rm a}$ Estimated station totals are sums of the Nielsen TV and Cable TV household estimates for each county in which the station registers viewing of more than 5% as per the Nielsen Survey Methods.

Massachusetts --- Pittsfield

WNYA-DT

Ch. 4

Network Service: UPN.

Grantee: Venture Technologies Group LLC, 5670 Wilshire Blvd., Suite 1300, Los

Angeles, CA 90036.

Studio: 1400 Balltown Rd., Schenectady, NY 12309.

Mailing Address: 1400 Ball Town Road, Schenectady, NY 12309.

Phone: 518-381-3751. Fax: 518-381-3740.

E-mail: wnya@loop.com

Web Site: http://www.wnyatv.com

Technical Facilities: Authorized power: visual, 4.15-kw aural, Antenna: 1302-ft above av. terraln, 362-ft. above ground, 2142-ft. above sea level.

Latitude Longitude

37' 000

Note: Latitude and longitude coordinates shown are based on the North American Datum of 1927 (NAD 27) as currently required by the Mass Media Bureau of the FCC.

Ownership: Venture Technologies Group LLC.

Began Operation: September 1, 2003. Station operating under Special Temporary Authority.

Personnel:

Duncan Brown, Station Manager.

Matt Sames, General Sales Manager.

Renee McAllister, Traffic Manager.

City of License: Pittsfield. Station DMA: Albany-Schenectady-Troy, NY. Rank: 55.

WWLP

Network Service: NBC.

Licensee: LIN Television Corp., 4 Richmond Square, Suite 200, Providence, RI 02906.

Studio: One Broadcast Center, Chicopee, MA 01013.

Mailing Address: Box 2210, Spingfield, MA 01102-2210.

Phone: 413-786-2200. Fax: 413-786-7144.

E-mail: news@wwlp.com

Web Site: http://www.wwlp.com/

Technical Facilitles: Channel No. 22 (518-524 MHz). Authorized power: 3390-kw max, visual. Antenna: 880-ft above av. terrain, 530-ft. above ground, 1170-ft. above sea level

Latitude 42° 05' 05' Longitude 72° 42' 14'

Holds CP for change to 4455-kw max. visual, 876-ft above av. terrain, 495-ft. above ground, 1135-ft. above sea level; transmitter to 591 Northwest St., Agawam. BPCT-930826KE.

Transmitter: Provin Mountain, Agawam.

Digital Facilities: Channel No. 11 (198-204 MHz). Power: 1.95-kw visual. Antenna: 879-ft above av. terrain, 495-ft. above ground, 1135-ft. above sea level.

Latitude 42° 005' 005 Longitude 72° 42' 14

Note: Latitude and longitude coordinates shown are based on the North American Datum of 1927 (NAD 27) as currently required by the Mass Medla Bureau of the FCC.

Multichannel TV Sound: Stereo only

Satellite Earth Station: Transmitter Comark; Microdyne, 7-meter; Harris, Channel-Master receivers.

News Service: AP

Ownership: LIN TV Corp. (Group Owner)

Began Operation: March 17, 1953. Sale to Adams Communications by Springfield TV Corp. approved by FCC January 9, 1984 (Television Digest, Vol. 23:35). Sale to Brissette TV by Adams Communication Inc. approved by FCC December 24, 1991. Sale to Benedek Broadcasting Co. LLC by Brissette TV approved by FCC May 22, 1996 (Vol. 35:37, 52). Benedek swapped station with LIN Television Corp. for KAKE-TV, KLBY, KUPK-TV & WOWT, which LIN had acquired from Chronicle Publishing. FCC approved deal March 23, 2000 (Vol. 40:7).

Represented (sales): Petry Television Inc.

Personnel:

William Pepin, Vice President & General Manager

John Baran, Station Manager

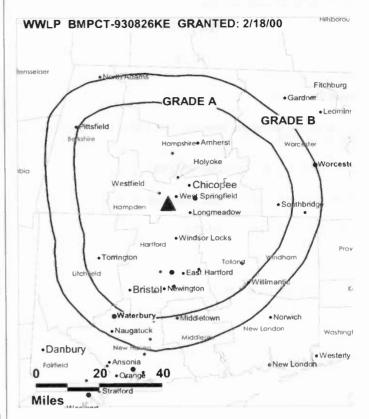
Lisa Hansen, Business Manager

Fred Steinman, General Sales Manager.

Maripat Jordan, National Sales Manager.

Dave Cote, Chief Engineer.

Michael Garreffi, News Director.



© 2005 Warren Communications News

Joan Davidson, Traffic Supervisor.

Rich Tettemer, Sports Director.

Highest 30 Sec. Rate: \$1000.

City of License: Springfield. Station DMA: Springfield-Holyoke, MA. Rank: 106.

Circulation © 2004 Nielsen. Coverage based on Nielsen study.

GrandTotal	Cable	Non-cable	Total
	TV Households	TV Households	TV Households
Estimated Station Totals * Average Weekly Circulation (2004) Average Daily Circulation (2004)	316,830 181,726	79,790 24,841	396,620 206,567 118,872
Station OMA Total	Cable	Non-cable	Total
	TV Households	TV Households	TV Households
Estimated Station Totals * Average Weekly Circulation (2004) Average Daily Circulation (2004)	224,950 173,119	35,930 19,499	260,880 192,618 114,492
Other OMA Total	Cable	Non-cable	Total
	TV Households	TV Households	TV Households
Estimated Station Totals * Average Weekly Circulation (2004) Average Daily Circulation (2004)	91,880 8,607	43,860 5,342	135,740 13,949 4,380

^{*}Estimated station totals are sums of the Nielsen TV and Cable TV household estimates for each county in which the station registers viewing of more than 5% as per the Nielsen Survey Methods.

WWLP-DT

Ch. 11

Network Service: NBC.

Grantee: LIN Television Corp., 4 Richmond Square, Suite 200, Providence, RI 02906.

Studio: One Broadcast Center, Chicopee, MA 01013.

Mailing Address: Box 2210, Springfield, MA 01102-2210.

Phone: 413-786-2200. Fax: 413-786-7144.

E-mail: Email: news@wwlp.com Web Site: http://www.wwlp.com

Technical Facilities: Channel No. 11 (198-204 MHz). Authorized power: 1.95-kw visual. Antenna: 879-ft above av. terrain, 495-ft. above ground, 1135-ft. above sea

level.

Latitude Longitude

42°

005' 42' 005" 14"

Holds CP for change to 10-kw visual; BMPCDT-20010926ABO.

Note: Latitude and longitude coordinates shown are based on the North American Datum of 1927 (NAD 27) as currently required by the Mass Media Bureau of the FCC.

Ownership: LIN TV Corp. (Group Owner).

Began Operation: Station operating under Special Temporary Authority; no on-air date

Represented (sales): Petry Television Inc.

Personnel:

William M. Pepin, General Manager.

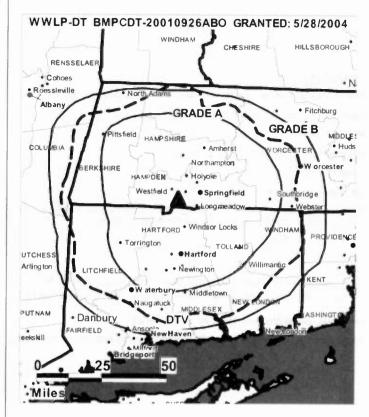
Fred Steinman, Sales Manager.

David Cote, Chief Engineer.

Lisa Hansen, Business Manager.

John Baran, Station Manager.

Maripat Jordan, National Sales Manager.



© 2005 Warren Communications News

Joan Davidson, Traffic Supervisor.

Rich Tettemer, Sports Director.

City of License: Springfield. Station DMA: Springfield-Holyoke, MA. Rank: 106.

Massachusetts - Springfield-Holyoke

WGGB-DT Ch. 55

Network Service: ABC.

Grantee: WGGB Licensee LLC., 10706 Beaver Dam Rd., Cockeysville, MD 21030.

Studio: 1300 Liberty St., Springfield, MA 01104.

Mailing Address: 1300 Liberty St., Springfield, MA 01104.

Phone: 410-733-4040. Fax: 413-788-7640.

E-mail: cmoran@sbgnet.com
Web Site: http://www.wggb.com

Technical Facilities: Channel No. 55 (716-722 MHz). Authorized power: 500-kw max.

visual. Antenna: 1063-ft above av. terrain, 174-ft. above ground

Latitude Longitude 42°

14'

30' 57'

Note: Latitude and longitude coordinates shown are based on the North American Datum of 1927 (NAD 27) as currently required by the Mass Media Bureau of the FCC.

Ownership: Sinclair Broadcast Group Inc. (Group Owner).

Began Dperation: Station operating under Special Temporary Authority; no on-air date

Represented (sales): Millennium Sales & Marketing.

Personnel:

Christopher Westerkamp, President & General Manager.

Sean Davey, Local Sales Manager.

Patrick Berry, National Sales Manager.

Kathy Tobin, News Director.

Peter M. Hayes, Director of Operations & Engineering.

Linda Cross, Business Manager.

Carol Moran, Program Director & Assistant to the General Manager.

Jason Brusa, Marketing & Creative Services Director.

Jim McKeever, Promotion Director.

Brian Pelletier, Production Manager.

Mark Bartos, Regional Sales Manager.

Susan Moran, Traffic Manager.

City of License: Springfield. Station DMA: Springfield-Holyoke, MA. Rank: 106.

WGGB-TV Ch. 40

Network Service: ABC.

Licensee: SInclair Communications Inc., 10706 Beaver Dam Rd., Cockeysville, MD 21030

Studio: 1300 Liberty St., Springfield, MA 01104.

Mailing Address: 1300 Liberty St., Springfield, MA 01104.

Phone: 413-733-4040. Fax: 413-788-7640.

E-mail: cmoran@sbgnet.com
Web Site: http://www.wggb.com

Technical Facilities: Channel No. 40 (626-632 MHz). Authorized power: 3720-kw max. visual. Antenna: 1014-ft above av. terrain, 125-ft. above ground, 1325-ft. above sea level

e sea ievei.

Latitude 42° 14' 30" Longitude 72° 38' 57"

Transmitter: Top of Mount Tom, Holyoke.

Digital Facilities: Channel No. 55 (716-722 MHz), Power: 500-kw max. visual. Antenna: 1063-ft above av. terraln, 174-ft. above ground.

Latitude 42° 14' 30 Longitude 72° 38' 57

FCC Digital File Number: BPCDT-19991015ABL. Granted: January 10, 2001.

Note: Latitude and longitude coordinates shown are based on the North American Datum of 1927 (NAD 27) as currently required by the Mass Media Bureau of the FCC.

Multichannel TV Sound: Stereo only.

Satellite Earth Stations: Transmitter Comark; Comtech, 3.5-meter C-band; Sclentific-Atlanta, 4.5-meter Ku-band; Andrew, 4.5-meter C-band; DH Satellite, 5-meter KC-band; Andrew, 7.5-meter C-band; Standard Components, Microdyne, M/A-Com, Avantek receivers.

News Services: AP, ABC NewsOne.

Ownership: Sinclair Broadcast Group Inc. (Group Owner).

Began Operation: April 14, 1953. Sale to present owner from Guy Gannett Communications Inc. approved by FCC April 5, 1999 (Television Digest, Vol. 38:36, 37). Sale with AM & FM affiliates to Guy Gannett Communications Inc. by Hampden-Hampshire Corp. approved by FCC June 7, 1967 (Vol. 6:44). Previous sale of 50% to Republican TV Inc. approved by FCC July 21, 1954 (Vol. 10:10, 30).

Represented (sales): Millennium Sales & Marketing.

Represented (legal): Dow, Lohnes & Albertson PLLC.

Represented (engineering): Lohnes & Culver.

Personnel:

Christopher Westerkamp, President & General Manager,

Peter M. Hayes, Director of Station Operations & Engineering.

Sean Davey, Local Sales Manager.

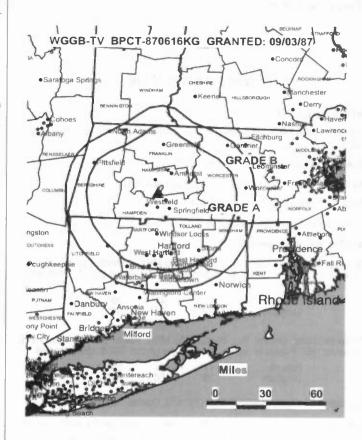
Patrick Berry, National Sales Manager.

Mark Bartos, Regional Sales Manager.

Kathy Tobin, News Director.

Linda Cross, Business Manager.

Carol Moran, Assistant to the General Manager & Program Director.



© 2005 Warren Communications News

Jason Brusa, Marketing & Creative Services Director.

Jim McKeever, Promotion Director.

Brian Pelletier, Production Manager.

Susan Moran, Traffic Manager.

Highest 30 Sec. Rate: \$1600.

City of License: Springfield. Station DMA: Springfield-Holyoke, MA. Rank: 106.

Circulation © 2004 Nielsen. Coverage based on Nielsen study.

GrandTotal	Cable TV Households	Non-cable TV Households	Total TV Households
Estimated Station Totals * Average Weekly Circulation (2004) Average Daily Circulation (2004)	484,550 156,118	79,790 22,986	564,340 179,104 78,501
Station DMA Total	Cable	Non-cable	Total

Station DMA Total	Cable	Non-cable	Total
	TV Households	TV Households	TV Households
Estimated Station Totals * Average Weekly Circulation (2004) Average Daily Circulation (2004)	224,950 140,802	35,930 18,331	260,880 159,133 75,079

Other OMA Total	Cable	Non-cable	Total
	TV Households	TV Households	TV Households
Estimated Station Totals * Average Weekly Circulation (2004) Average Dally Circulation (2004)	259,600 15,316	43,860 4,655	303,460 19,971 3,422

^{*}Estimated station totals are sums of the Nielsen TV and Cable TV household estimates for each county In which the station registers viewing of more than 5% as per the Nielsen Survey Methods.

WDPX

Ch. 58

(Satellite of WBPX, Boston)

Network Service: PAX.

Licensee: Paxton Boston-68 License Inc., 601 Clearwater Park Rd., West Palm Beach,

FL 33401

Studio: 1120 Soldiers Field Rd., Boston, MA 02134.

Mailing Address: 1120 Soldiers Field Rd., Boston, MA 02134.

Phone: 617-787-6868. Fax: 617-787-4114.

E-mail: robertgilbert@paxtv.com Web Site: http://www.paxtv.com

Technical Facilities: Channel No. 58 (734-740 MHz). Authorized power: 1665-kw max. visual. Antenna: 502-ft above av. terrain, 404-ft. above ground, 530-ft. above

sea level.

Latitude 41° 41' 20" Longitude 70° 20' 49"

Digital Facilities: Channel No. 40 (626-632 MHz). Power: 300-kw max. visual. Antenna: 502-ft above av. terrain, 404-ft. above ground, 530-ft. above sea level.

Latitude 41° 41' 20' Longitude 70° 20' 49'

FCC Digital File Number: BPCDT-19991101AFW. Granted: July 01, 2003.

Note: Latitude and longitude coordinates shown are based on the North American Datum of 1927 (NAD 27) as currently required by the Mass Media Bureau of the FCC.

Multichannel TV Sound: Stereo only.

Ownership: Paxson Communications Corp. (Group Owner).

Began Operation: July 19, 1985.

Represented (legal): Arter & Hadden LLP.

Personnel:

Robert Gilbert, Vice President, General Manager & Sales Manager.

Paul Strieby, Chief Engineer.

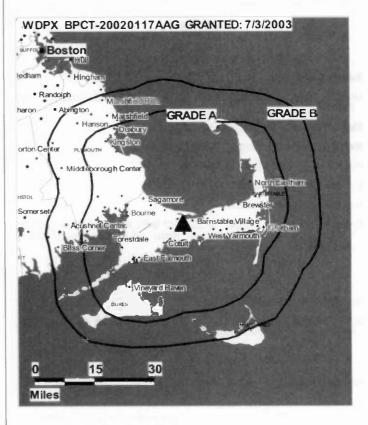
Bill Maraglia, Business Manager.

Jennie DiBartolomeo, Promotion Director.

April Killen, Production Manager & Public Affairs Director.

Diane McLaughlin, Traffic Manager.

Rates: On request.



© 2005 Warren Communications News

City of License: Vineyard Haven. Station DMA: Boston, MA-Manchester, NH.

Rank: 5.

Circulation © 2004 Nielsen. Coverage based on Nielsen study.

GrandTotal	Cable TV Households	Non-cable TV Households	TV Households	
Estimated Station Totals * Average Weekly Circulation (2004) Average Daily Circulation (2004)	95,990 11,212	31,110 2,647	127,100 13,859 4,197	
Station DMA Total	Cable TV Households	Non-cable	Total TV Households	

Station DMA Total	Cable TV Households	Non-cable TV Households	Total TV Households
Estimated Station Totals * Average Weekly Circulation (2004) Average Daily Circulation (2004)	95,990 11,212	31,110 2,647	127,100 13,859 4,197

^{*}Estimated station totals are sums of the Nielsen TV and Cable TV household estimates for each county in which the station registers viewing of more than 5% as per the Nielsen Survey Methods.

WDPX-DT

Ch. 40

Network Service: PAX.

Licensee: Paxson Boston-68 License Inc., 601 Clearwater Park Rd., West Palm Beach,

FL 33401.

Studio: 1120 Soldiers Field Rd., Boston, MA 02134.

Mailing Address: 1120 Soldiers Field Rd., Boston, MA 02134.

Phone: 617-787-6868. Fax: 617-787-4114.

E-mail: robertgilbert@paxtv.com Web Site: http://www.paxtv.com

Technical Facilities: Channel No. 40 (626-632 MHz). Authorized power: 300-kw max. visual. Antenna: 502-ft above av. terraln, 404-ft. above ground, 530-ft. above sea

level.

Latitude 41° 41' 20' Longitude 70° 20' 49'

Note: Latitude and longitude coordinates shown are based on the North American Datum of 1927 (NAD 27) as currently required by the Mass Media Bureau of the FCC.

Ownership: Paxson Communications Corp. (Group Owner).

Began Operation: r; no, On a.

Personnel:

Robert Gilbert, Vice President, General Manager & Sales Manager.

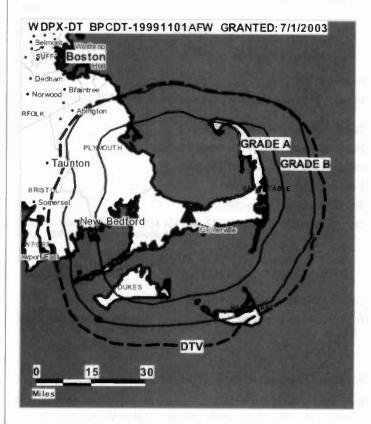
Paul Strieby, Chief Engineer.

Bill Maraglia, Business Manager.

Jennie DiBartolomeo, Promotion Director.

April Killen, Production Manager & Public Affairs Director.

Diane McLaughlin, Traffic Manager.



© 2005 Warren Communications News

City of License: Vineyard Haven. Station DMA: Boston, MA-Manchester, NH.

Rank: 5.

WUNI Ch. 27

Network Service: UNV.

Licensee: Entravision 27 LP, 2425 Olympic Blvd., Suite 6000 W, Santa Monica, CA 90404.

Studio: 33 4th Ave., Needham, MA 02494.

Mailing Address: 33 4th Ave., Needham, MA 02494.

Phone: 781-433-2727. Fax: 781-433-2750.

E-mail: mgodin@entravision.com Web Site: http://www.wunitv.com

Technical Facilities: Channel No. 27 (548-554 MHz). Authorized power: 1150-kw max. visual, 230-kw aural. Antenna: 1529-ft above av. terrain, 1316-ft, above ground, 2014-ft. above sea level.

Latitude 42° 20' 09' Longitude 71° 42' 57'

Transmitter: Stiles Hill, Cross St., Boylston.

Digital Facilities: Channel No. 29 (560-566 MHz). Power: 200-kw max. visual. Antenna: 1486-ft above av. terraln, 1263-ft. above ground, 1975-ft. above sea level.

Latitude 42° 20' 07" Longitude 71° 42' 54"

FCC Digital File Number: BMPDCT-20000428ABI. Granted: May 18, 2001

Note: Latitude and longitude coordinates shown are based on the North American Datum of 1927 (NAD 27) as currently required by the Mass Media Bureau of the FCC.

Satellite Earth Station: Transmitter Comark; Unimesh, 3.6-meter C-band; Scientific Atlanta receivers.

Ownership: Entravision Communications Corp. (Group Owner).

Began Operation: January 2, 1970. Sale to Corridor Broadcasting by Melvin & Fred Simon, Gerald & Irwin Katz approved by FCC October 18, 1983. Previous sale by America Group Management Corp. approved by FCC April 21, 1977. Began subscription TV operation September 8, 1980. Resumed independent operation January 1, 1986. Transfer of control to Jassa Corp. approved by FCC October 15, 1992. Sale to present owner by Jassa Corp. approved by FCC November 17, 2000.

Represented (sales): Univision.

Personnel:

Alexander Von Lichtenberg, General Manager.

Meg Godin, Sales Marketing & Promotions Manager.

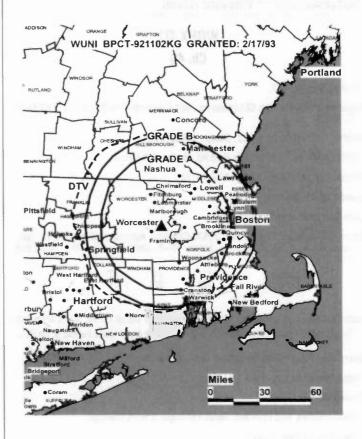
Francis Concepcion, Production Manager.

Fran Vaccari, Chief Engineer.

Heather Robertson, Traffic & Programming Manager.

Highest 30 Sec. Rate: \$400.

City of License: Needham. Station DMA: Boston, MA-Manchester, NH. Rank: 5.

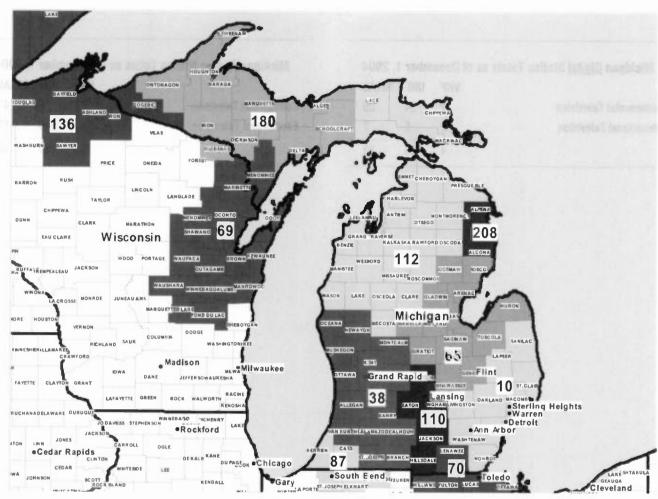


© 2005 Warren Communications News

Circulation © 2004 Nielsen. Coverage based on Nielsen study.

GrandTotal	Cable	Non-cable	Total
	TV Households	TV Households	TV Households
Estimated Station Totals * Average Weekly Circulation (2004) Average Daily Circulation (2004)	724,790 45,873	116,530 7,917	841,320 53,790 22,562
Station DMA Total	Cable	Non-cable	Total
	TV Households	TV Households	TV Households
Estimated Station Totals * Average Weekly Circulation (2004) Average Dally Circulation (2004)	522,800 34,562	116,530 7,917	639,330 42,479 15,694
Other DMA Total	Cable	Non-cable	Total
	TV Households	TV Households	TV Households
Estimated Station Totals * Average Weekly Circulation (2004) Average Daily Circulation (2004)	201,990 11,311	0	201,990 11,311 6,868

^{*}Estimated station totals are sums of the Nielsen TV and Cable TV household estimates for each county in which the station registers viewing of more than 5% as per the Nielsen Survey Methods.



© 2005 Warren Communications News

MARKET	NIELSEN DMA TV HOUSEHOLDS	RANK	MARKET AREA COMMERCIAL STATIONS
Detroit, MI.	1,943,930	10	WADL-DT (39); WADL (38); WDIV-DT (45); WDIV-TV (4); WDWB (20); WJBK-DT (58); WJBK (2); WKBD-DT (14); WKBD (50); WPXD (31); WWJ-DT (44); WWJ-TV (62); WXYZ-DT (41); WXYZ-TV (7)
Grand Rapids-Kalamazoo-Battle Creek, Ml	732,600	38	WLLA (64); WOOD-DT (7); WOOD-TV (8); WOTV-DT (20); WOTV (41); WTLJ-DT (24); WTLJ (54); WWMT-DT (2); WWMT (3); WXMI-DT (19); WXMI (17); WZPX-DT (44); WZPX (43); WZZM-DT (39); WZZM-TV (13)
Filnt-Saginaw-Bay City, MI	479,520	65	WAQP (49); WEYI-DT (30); WEYI-TV (25); WJRT-DT (36); WJRT-TV (12); WNEM-DT (22); WNEM-TV (5); WSMH (66)
Green Bay-Appleton, WI		69	WACY-DT (59); WACY (32); WBAY-DT (23); WBAY-TV (2); WFRV-DT (56); WFRV-TV (5); WGBA-DT (41); WGBA (26); WIWB-DT (21); WIWB (14); WLUK-DT (51); WLUK-TV (11); WWAZ (68); WWAZF-DT (44)
Toledo, OH	432,430	70	WLMB (40); WNWO-DT (49); WNWO-TV (24); WTOL-DT (17); WTOL (11); WTVG-DT (19); WTVG (13); WUPW-DT (46); WUPW (36)
South Bend-Elkhart, IN	332,860	87	WHME-DT (48); WHME-TV (46); WNDU-DT (42); WNDU-TV (16); WSBT-DT (30); WSBT-TV (22); WSJV-DT (58); WSJV (28)
Lansing, MI	259,240	110	WHTV (18); WILX-DT (57); WILX-TV (10); WLAJ-DT (51); WLAJ (53); WLNS-DT (59); WLNS-TV (6); WSYM-DT (38); WSYM-TV (47)
Traverse City-Cadillac, MI	249,450	112	WFQX-DT (47); WFQX-TV (33); WFUP (45); WGTQ (8); WGTU (29); WPBN-DT (50); WPBN-TV (7); WTOM-DT (35); WTOM-TV (4); WWTV-DT (40); WWTV (9); WWUP-DT (49); WWUP-TV (10)
Duluth, MN-Superior, WI	175,030	136	K8JR-DT (19); KBJR-TV (6); KDLH-DT (33); KDLH (3); KQDS-DT (17); KQDS-TV (21); KRII (11); WDIO-DT (43); WDIO-TV (10); WIRT-DT (36); WIRT (13)
Marquette, MI	91,100	180	WBKP (5); WBUP (10); WDHS (8); WJMN-TV (3); WLUC-DT (35); WLUC-TV (6); WMQF (19)
Alpena, MI.	17,930	208	WBKB-TV (11)

(Continued on next page)

Michigan Digital Station Tota	als as of Dece	mber	1, 2004
	VHF	UHF	TOTAL
Commercial Television	2	24	26
Educational Television	2	5	7
	4	29	33

Michigan Analog Station Total	als as of Dece	ember	1, 2004
	VHF	UHF	TOTAL
Commercial Television	21	20	41
Educational Television	2	10	12
	23	30	53

WBKB-TV Ch. 11

Network Service: CBS

Licensee: Thunder Bay Broadcasting Corp., 1390 Bagley St., Alpena, MI 49707.

Studio: 1390 Bagley St., Alpena, Mf 49707.

Mailing Address: 1390 Bagley St., Alpena, MI 49707.

Phone: 989-356-3434. Fax: 989-356-4188.

E-mail: wbkbtv@speednetllc.com

Web Site: http://www.wbkb.cbsnow.com

Technical Facilities: Channel No. 11 (198-204 MHz). Authorized power: 316-kw visual, 31.6-kw aural. Antenna: 669-ft above av. terrain, 477-ft. above ground,

1476-ft. above sea level.

Latitude 11" Longitude 26'

Transmitter: Hubbard Lake Rd., 3-mi. N of M-72.

Digital Facilities: Channel No. 13 (210-216 MHz), Power: 20-kw visual. Antenna: 662-ft above av. terrain, 468-ft. above ground.

Latitude Longitude

FCC Digital File Number: BPCDT-19991101AHA. (pending)

Note: Latitude and longitude coordinates shown are based on the North American Datum of 1927 (NAD 27) as currently required by the Mass Media Bureau of the FCC.

Satellite Earth Station: Transmitter NEC; RCA Americom, 4.5-meter Ku-band; Standard Communications, Scientific-Atlanta, Drake receivers.

News Services: CBS Newspath, AP.

Ownership: Thunder Bay Broadcasting Corp. (Group Owner).

Began Operation: September 22, 1975.

Represented (sales): Millennium Sales & Marketing.

Represented (legal): Leventhal, Senter & Lerman PLLC.

Represented (engineering): Cohen, Dippell & Everist PC.

Personnel:

Stephen A. Marks, President.

Curtis W. Smith, General Manager.

Bob Race, Operations & Production Manager.

Barb Bowen, General Sales Manager.

Cher Allen, Local Sales Manager.

Jillian Harvey, News Director.

Mark Nowak, Chief Engineer

Joanie Ames, Business Manager.

Jeri Foor, Traffic Manager.



© 2005 Warren Communications News

Rates: On request.

City of License: Alpena. Station DMA: Alpena, Ml. Rank: 208.

Circulation © 2004 Nielsen, Coverage based on Nielsen study

GrandTotal	Cable	Non-cable	Total
	TV Households	TV Households	TV Households
Estimated Station Totals * Average Weekly Circulation (2004) Average Daily Circulation (2004)	35,610 17,733	24,350 6,098	59,960 23,831 11,961
Station DMA Total	Cable	Non-cable	Total
	TV Households	TV Households	TV Households

Station DWA LOGAL	TV Households	TV Households	Total TV Households
Estimated Station Totals * Average Weekly Circulation (2004) Average Dally Circulation (2004)	12,320 9,508	5,900 3,292	18,220 12,800 7,468

Other DMA Total	Cable TV Households	Non-cable TV Households	Total TV Households
Estimated Station Totals * Average Weekly Circulation (2004) Average Daily Circulation (2004)	23,290 8,225	18,450 2,806	41,740 11,031 4,493

^{*}Estimated station totals are sums of the Nielsen TV and Cable TV household estimates for each county in which the station registers viewing of more than 5% as per the Nielsen Survey Methods.

WPXD Ch. 31

Network Service: PAX.

Licensee: Paxson Communications License Co. LLC, 601 Clearwater Park Rd., West Palm Beach, FL 33401

Studio: 3975 Varsity Dr., Ann Arbor, MI 48108.

Mailing Address: 20 Oak Hollow, Suite 205, Southfield, MI 48034.

Phone: 248-352-3131. Fax: 248-352-2111.

E-mail: katherinesimmonds@pax.net

Web Site: http://www.pax.tv

Technical Facilities: Channel No. 31 (572-578 MHz). Authorized power: 2880-kw max. visual. Antenna: 1079-ft above av. terrain, 1014-ft. above ground, 2018-ft. above sea level.

Latitude

22

25" 10"

Transmitter: 18200 M-52 N. Chelsea.

Longitude

Digital Facilities: Channel No. 33 (584-590 MHz). Power: 110-kw max. visual.

Antenna: 1076-ft above av. terrain, 1010-ft. above ground.

Latitude Longitude

84°

25"

FCC Digital File Number: BPCDT-19990812KH. (pending).

Note: Latitude and longitude coordinates shown are based on the North American Datum of 1927 (NAD 27) as currently required by the Mass Media Bureau of the FCC.

Satellite Earth Station: Transmitter Harris; Comsat, ; Microdyne receivers.

Ownership: Paxson Communications Corp. (Group Owner)

Began Operation: January 12, 1981.

Represented (legal): Verner, Liipfert, Bernhard, McPherson & Hand,.

Represented (engineering): Robert Thompson & Emma Allison.

Personnel:

Sandra Henry, Vice President & General Sales Manager.

Mike Berman, General Manager.

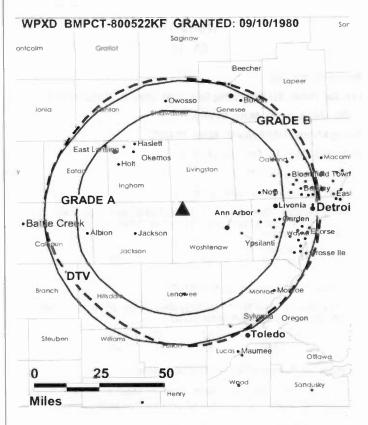
Robert Thompson, Chief Engineer.

Emma Allison, Master Control Supervisor.

Helen Skinner, Traffic Manager.

Highest 30 Sec. Rate: \$350.

City of License: Ann Arbor. Station DMA: Detroit, Ml. Rank: 10.



© 2005 Warren Communications News

Circulation © 2004 Nielsen. Coverage based on Nielsen study

GrandTotal	Cable TV Households	Non-cable TV Households	Total TV Households
Estimated Station Totals * Average Weekly Circulation (2004) Average Daily Circulation (2004)	1,382,960 138,072	546,080 38,366	1,929,040 176,438 43,850

Station DMA Total	Cable	Non-cable	Total
	TV Households	TV Households	TV Households
Estimated Station Totals * Average Weekly Circulation (2004) Average Daily Circulation (2004)	1,365,810 136,957	435,510 26,505	1,801,320 163,462 42,064

Other DMA Total	Cable	Non-cable	Total
	TV Households	TV Households	TV Households
Estimated Station Totals * Average Weekly Circulation (2004) Average Dally Circulation (2004)	17,150 1,115	110,570 11,861	127,720 12,976 1,786

[&]quot;Estimated station totals are sums of the Nielsen TV and Cable TV household estimates for each county in which the station registers viewing of more than 5% as per the Nielsen Survey Methods.

WZPX Ch. 43

Network Service: PAX.

Licensee: Paxson Battle Creek License Inc., 601 Clearwater Park Rd., West Palm Beach, FL 33401.

Studio: Suite E, 2610 Horizon Dr., Grand Rapids, MI 49546.

Mailing Address: 2610 Horizon Dr., Suite E, Grand Rapids, MI 49546.

Phone: 616-222-4343. Fax: 616-493-2677.

E-mail: annmarie.young@wzpxtv.com

Web Site: http://www.wzpxtv.com

Technical Facilities: Channel No. 43 (644-650 MHz). Authorized power: 5000-kw max. visual. Antenna: 1060-ft above av. terrain, 1030-ft. above ground, 1926-ft. above sea level.

Latitude 42° 40' 45 Longitude 85° 03' 57

Transmitter: S side of Coats Grove Rd., 0.5-mi. E of Coats Grove & Hager Rds. Intersection

Digital Facilities: Channel No. 44 (650-656 MHz). Power: 212-kw max. visual. Antenna: 1001-ft above av. terrain, 971-ft, above ground, 1867-ft. above sea level.

Latitude 42° 40' 45 Longitude 85° 03' 57

FCC Digital File Number: BPCDT-990513KE. Granted: February 22, 2001

Note: Latitude and longitude coordinates shown are based on the North American Datum of 1927 (NAD 27) as currently required by the Mass Media Bureau of the FCC.

Multichannel TV Sound: Stereo and separate audio program,

Satellite Earth Station: Transmitter Comark: Comtech. 3.8-meter.

Ownership: Paxson Communications Corp. (Group Owner).

Began Operation: October 11, 1996. Began operation as WJUE. Sale to Horizon Broadcasting Corp. by William Popies approved by FCC February 20, 1997. Sale to Paxson Communications Corp. by Horizon Broadcasting Corp. approved by FCC April 28, 1997. Sale to DP Media Inc. by Paxson Communications Corp. approved by FCC January 22, 1998. Sale back to Paxson by DP Media Inc. approved by FCC April 5, 2000 (Television Digest, Vol. 39:48; 40:24).

Represented (sales): Blair Television.

Represented (legal): Irwin, Campbell & Tannenwald PC.

Personnel:

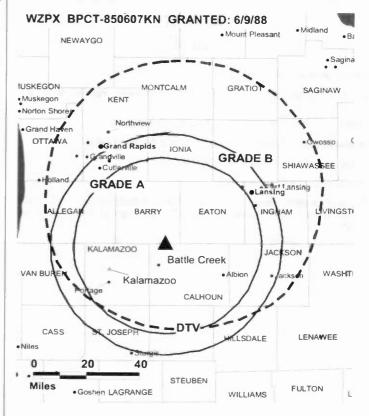
Diane Knlowski, General Manager.

James DeWindt, Program Director.

Highest 30 Sec. Rate: \$150.

City of License: Battle Creek

Station DMA: Grand Rapids-Kalamazoo-Battle Creek, Ml. Rank: 38.



© 2005 Warren Communications News

Circulation © 2004 Nielsen. Coverage based on Nielsen study

GrandTotal	Cable	Non-cable	Total
	TV Households	TV Households	TV Households
Estimated Station Totals * Average Weekly Circulation (2004) Average Daily Circulation (2004)	612,270 93,233	313,080 42,685	925,350 135,918 36,155

Station DMA Total	Cable	Non-cable	Total
	TV Households	TV Households	TV Households
Estimated Station Totals * Average Weekly Circulation (2004) Average Daily Circulation (2004)	436,990 70,458	224,390 31,282	661,380 101,740 27,619

Other DMA Total	Cable	Non-cable	Total
	TV Households	TV Households	TV Households
Estimated Station Totals * Average Weekly Circulation (2004) Average Daily Circulation (2004)	175,280 22,775	88,690 11,403	263,970 34,178 8,536

^{*}Estimated station totals are sums of the Nielsen TV and Cable TV household estimates for each county in which the station registers viewing of more than 5% as per the Nielsen Survey Methods.

WZPX-DT Ch. 44

Network Service: PAX.

Licensee: Paxson Battle Creek License Inc., 601 Clearwater Park Rd., West Palm Beach, FL 33401.

Studio: 2610 Horizon Dr. SE, Suite E, Grand Rapids, MI 49546.

Mailing Address: 2610 Horizon Dr., Suite E, Grand Rapids, MI 49546.

Phone: 616-222-4343. Fax: 616-493-2677.

Web Site: http://www.wzpxtv.com

Technical Facilities: Channel No. 44 (650-656 MHz). Authorized power: 212-kw max, visual. Antenna: 1001-ft above av. terrain, 971-ft. above ground, 1867-ft. above sea

level.

40' 03' Latitude Longitude

Transmitter: Approx. 0.59-mi. at 124 degrees T from Kelly Hwy. & Hager Rd.

Note: Latitude and longitude coordinates shown are based on the North American Datum of 1927 (NAD 27) as currently required by the Mass Media Bureau of the FCC.

Dwnership: Paxson Communications Corp. (Group Owner).

Began Operation: May 10, 2002. Standard Definition.

Represented (sales): Blair Television.

Personnel:

Diane Kniowski, General Sales Manager.

Richard Castanie, Chief Engineer.

City of License: Battle Creek.

Station DMA: Grand Rapids-Kalamazoo-Battle Creek, Ml. Rank: 38.

Michigan — Battle Creek-Grand Rapids

WOTV

Network Service: ABC.

Licensee: WOOD License Co. LLC, 4 Richmond Square, Providence, RI 02906.

Studio: 5200 W. Dickman Rd., Battle Creek, MI 49015.

Mailing Address: 120 College Ave, SE, Grand Rapids, MI 49503.

Phone: 269-968-9341; 616-456-8888. Fax: 269-660-1222.

E-mail: wotv@wotv.com
Web Site: http://www.wotv.com

Technical Facilities: Channel No. 41 (632-638 MHz). Authorized power: 5000-kw max. visual. Antenna: 1079-ft above av. terrain, 938-ft. above ground, 1926-ft.

above sea level.

Latitude 42° 34' 15" Longitude 85° 28' 07"

Transmitter: Comer of Muller & Norris Rds., Orangeville.

Digital Facilities: Channel No. 20 (506-512 MHz). Power: 270-kw max. visual. Antenna: 1020-ft above av. terrain, 879-ft, above ground.

20-it above av. terrain, 0/3-it. above ground.

Latitude 42° 34' 15 Longitude 85° 28' 07

FCC Digital File Number: BPCDT-19991022AAW. Granted: November 06, 2002

Note: Latitude and longitude coordinates shown are based on the North American Datum of 1927 (NAD 27) as currently required by the Mass Media Bureau of the FCC.

News Service: AP.

LMA: Local marketing agreement with WOOD-TV (N), Grand Rapids-Kalamazoo.

Ownership: LIN TV Corp. (Group Owner).

Began Operation: July 24, 1971

Represented (sales): Blair Television.

Represented (legal): Covington & Burling

Personnel:

Diane Kniowski, President & General Manager.

Marc Elliott, General Sales Manager.

Scott Campbell, Local Sales Manager.

Ann Marie Young, National Sales Manager.

Patty McGettigan, News Director.

Dave Morse, Chief Engineer.

Dan Caldwell, Business Manager.

Carole Doty, Program Administrator.

Eva Cooper, Marketing & Development Director

Molly Kelly, Promotion Director.

Gene VanTwert, Traffic Manager.



© 2005 Warren Communications News

Highest 30 Sec. Rate: \$600.

City of License: Battle Creek.

GrandTotal

Station DMA: Grand Rapids-Kalamazoo-Battle Creek, MI. Rank: 38.

Circulation © 2004 Nielsen. Coverage based on Nielsen study.

	TV Households	TV Households	TV Households
Estimated Station Totals * Average Weekly Circulation (2004) Average Daily Circulation (2004)	455,730 149,905	286,850 83,336	742,580 233,241 80,601
Station DMA Total	Cable TV Households	Non-cable TV Households	Total TV Households

Cable

Non-cable

Total

Other DMA Total	Cable	Non-cable	Total
	TV Households	TV Households	TV Households
Estimated Station Totals * Average Weekly Circulation (2004) Average Daily Circulation (2004)	72,800 9,504	34,810 3,659	107,610 13,163 3,326

^{*}Estimated station totals are sums of the Nielsen TV and Cable TV household estimates for each county In which the station registers viewing of more than 5% as per the Nielsen Survey Methods.

Michigan - Battle Creek-Grand Rapids

WOTV-DT Ch. 20

Network Service: ABC.

Licensee: WOOD License Co. LLC, 4 Richmond Square, Providence, RI 02906.

Studio: 5200 W. Dickman Rd., Battle Creek, MI 49015.

Mailing Address: 5200 W. Dickman Rd., Battle Creek, MI 49015. Phone: 269-968-9341; 616-456-8888. Fax: 269-660-1222.

E-mail: wotv@wotv.com

Web Site: http://www.wotv.com

Technical Facilities: Channel No. 20 (506-512 MHz). Authorized power: 270-kw max.

visual. Antenna: 1020-ft above av. terrain, 879-ft. above ground.

Latitude Longitude 42°

34'

15" 07"

Note: Latitude and longitude coordinates shown are based on the North American Datum of 1927 (NAD 27) as currently required by the Mass Media Bureau of the FCC.

Ownership: LIN TV Corp. (Group Owner).

Began Operation: December 2, 2002. High Definition.

Represented (sales): Blair Television.

Personnel:

Marc Elliot, General Sales Manager.

Diane Kniowski, President & General Manager.

Scott Campbell, Local Sales Manager.

Ann Marie Young, National Sales Manager.

Patty McGettigan, News Director.

Dave Morse, Chief Engineer.

Dan Caldwell, Business Manager.

Carole Doty, Program Administrator.

Eva Cooper, Marketing & Development Director.

Molly Kelly, Promotion Director.

Gene VanTwert, Traffic Manager.

City of License: Battle Creek.

Station DMA: Grand Rapids-Kalamazoo-Battle Creek, Ml. Rank: 38.

Michigan — Bay City-Saginaw-Flint

WNEM-DT Ch. 22

Network Service: CBS.

Grantee: Meredith Corp., 1716 Locust St., Des Moines, IA 50309-3023.

Studios: 107 N. Franklin St., Saganaw, MI 48607; 1205 S. Mission, Suite 1, Mount

Pleasant, MI 48858.

Mailing Address: P. O. Box 531, Saginaw, MI 48606.

Phone: 989-755-8191; 810-232-3900. Fax: 989-755-2112.

E-mail: jim.ameson@wnem.com Web Site: http://www.wnem.com

Technical Facilities: Channel No. 22 (518-524 MHz). Authorized power: 334-kw max.

visual. Antenna: 932-ft above av. terrain, 942-ft. above ground.

Latitude Longitude 43°

28'

13"

Requests modification of CP for change to 1000-kw max. visual, 903-ft above av. terrain, 913-ft. above ground, 1498-ft. above sea level; BMPCDT-20040721AMM.

Holds CP for change to 960-kw max. visual, 903-ft above av. terrain, 913-ft. above ground; BMPCDT-20011130AEN.

Note: Latitude and longitude coordinates shown are based on the North American Datum of 1927 (NAD 27) as currently required by the Mass Media Bureau of the FCC.

Began Operation: Station operating under Special Temporary Authority; no on-air date

Represented (sales): TeleRep Inc.

Personnel:

Al Blinke, Vice President and General Manager.

Jim Arneson, General Sales Manager.

Carol Liska, National Sales Manager.

Ian Rubin, News Director.

Kathy Leavitt, Business Manager.

Karen Frey, Program, Promotions and Creative Services Director.

Gregory Surma, Chief Engineer & Operations Director.

Marji Carmien, Traffic Manager.

City of License: Bay City. Station DMA: Flint-Saginaw-Bay City, Ml. Rank: 65.

WNEM-TV Ch. 5

Network Service: CBS

Licensee: Meredith Corp., Box 531, Saginaw, MI 48606.

Studios: 1205 S. Mission, Suite 1, Mount Pleasant, MI 48858; 107 N. Franklin St.,

Saginaw, MI 48607.

Mailing Address: Box 531, Saginaw, MI 48606.

Phone: 989-755-8191 (Sagninaw); 810-232-3900 (Flint). Fax: 989-758-2112.

E-mail: jim.ameson@wnem.com Web Site: http://www.wnem.com

Technical Facilities: Channel No. 5 (76-82 MHz). Authorized power: 100-kw visual, 20-kw aural. Antenna: 1036-ft above av. terrain, 1049-ft. above ground, 1635-ft.

above sea level.

Latitude 43° 28' 13" Longitude 83° 50' 35"

Transmitter: 5700 Becker Rd., Saginaw.

Digital Facilities: Channel No. 22 (518-524 MHz). Power: 334-kw max. visual. Antenna: 932-ft above av. terrain, 942-ft. above ground.

Latitude 43° 28' 13" Longitude 83° 50' 35"

Note: Latitude and longitude coordinates shown are based on the North American Datum of 1927 (NAD 27) as currently required by the Mass Media Bureau of the FCC.

Satellite Earth Station: Transmitter RCA; Harris, 6-meter; Harris, Drake receivers.

News Service: AP.

Ownership: Meredith Corp. (Group Owner).

Began Operation: February 16, 1954. Sale to present owner by James Gerity Jr. approved by FCC April 16, 1969 (Television Digest, Vol. 9:15).

Represented (sales): TeleRep Inc.

Represented (legal): Haley, Bader & Potts PLC.

Represented (engineering): du Treil, Lundin & Rackley Inc.

Personnel:

Al Blinke, Vice President & General Manager.

Jim Arneson, General Sales Manager.

Carol Liska, National Sales Manager.

lan Rubin, News Director.

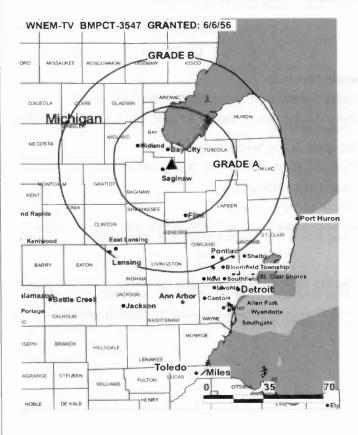
Greg Surma, Chief Engineer & Operations Director.

Kathy Leavitt, Business Manager.

Karen Frey, Program, Promotion and Creative Services Director.

Marji Carmlen, Traffic Manager.

Rates: On request



© 2005 Warren Communications News

City of License: Bay City. Station DMA: Flint-Saginaw-Bay City, Ml. Rank: 65.

Circulation © 2004 Nielsen. Coverage based on Nielsen study.

GrandTotal	Cable	Non-cable	Total
	TV Households	TV Households	TV Households
Estimated Station Totals * Average Weekly Circulation (2004) Average Daily Circulation (2004)	401,630 243,298	227,760 109,842	629,390 353,140 200,786

Station OMA Total	Cable	Non-cable	Total
	TV Households	TV Households	TV Households
Estimated Station Totals * Average Weekly Circulation (2004) Average Daily Circulation (2004)	313,610 221,754	160,300 94,136	473,910 315,890 182,883

Other OMA Total	Cable	Non-cable	Total
	TV Households	TV Households	TV Households
Estimated Station Totals * Average Weekly Circulation (2004) Average Daily Circulation (2004)	88,020 21,544	67,460 15,706	155,480 37,250 17,903

^{*}Estimated station totals are sums of the Nielsen TV and Cable TV household estimates for each county in which the station registers viewing of more than 5% as per the Nielsen Survey Methods.

WFQX-DT Ch. 47

Network Service: FOX.

Grantee: Rockfleet Broadcasting II LLC, 7669 S. 45 Mile Rd., Cadillac, MI 49601

Studio: 7669 S. 45 Mile Rd., Cadillac, MI 49601.

Malling Address: 7669 S. 45 Mile Rd., Cadillac, MI 49601.
Phone: 231-775-9813; 800-863-9099. Fax: 231-775-1898.

E-mail: bpfeiffer@fox33.com
Web Site: http://www.fox33.com

Technical Facilities: Channel No. 47 (668-674 MHz). Authorized power: 1000-kw

max. visual. Antenna: 971-ft above av. terrain, 591-ft. above ground.

Latitude 44° 08' 53" Longitude 85° 20' 45"

Requests modification of CP for change to 500-kw max. visual, 1289-ft above av. terrain, 1214-ft. above ground, 2441-ft. above sea level; lat. 44° 44' 53", long. 85° 04' 08", BMPCDT-20040507ABB.

Note: Latitude and longitude coordinates shown are based on the North American Datum of 1927 (NAD 27) as currently required by the Mass Media Bureau of the FCC.

Ownership: Rockfleet Broadcasting II Inc. (Group Owner).

Began Operation: Station operating under Special Temporary Authority; no on-air date

Represented (sales): Millennium Sales & Marketing.

Personnel:

Bruce Pfeiffer, General Manager.

Dean Bushor, Local Sales Manager.

Quentin Parker, News Director.

Greg Buzzell, Chief Englneer.

Susan Trinklein, Business Manager.

Julia Horchner, Program Director, Promotion Manager, & Traffic Manager.

City of License: Cadillac. Station DMA: Traverse City-Cadillac, MI. Rank: 112.

WFQX-TV

Ch. 33

(Operates satellite WFUP, Vanderbilt)

Network Service: UPN, FOX.

Licensee: Rockfleet Broadcasting II LLC, 885 3rd Ave., 34th Floor, New York, NY

10022

Studio: 7669 S. 45th Rd., Cadillac, MI 49601

Mailing Address: 7669 S. 45th Rd., Cadillac, MI 49601

Phone: 231-775-9813; 800-863-9090. Fax: 231-775-1898

E-mail: bpfelffer@fox33.com Web Site: http://www.fox33.com

Technical Facilities: Channel No. 33 (584-590 MHz). Authorized power: 776-kw max. visual, 6.15-kw aural. Antenna: 974-ft above av. terraln, 590-ft. above ground,

2289-ft. above sea level.

Latitude Longitude

53"

Transmitter: 6.5-mi. SSE of Cadillac, 1066 W. 23rd Rd.

Digital Facilities: Channel No. 47 (668-674 MHz), Power: 1000-kw max. visual. Antenna: 971-ft above av. terrain, 591-ft. above ground.

> Latitude Longitude

859

FCC Digital File Number: BPCDT-19991101AIV. Granted: April 23, 2002.

Note: Latitude and longitude coordinates shown are based on the North American Datum of 1927 (NAD 27) as currently required by the Mass Media Bureau of the FCC.

Multichannel TV Sound: Stereo only.

Ownership: Rockfleet Broadcasting II Inc. (Group Owner).

Began Operation: October 11, 1989. Sale to present owner by GRK Productions Joint Venture approved by FCC December 3, 1999.

Represented (sales): Millennium Sales & Marketing.

Represented (legal): Wiley, Reln & Fielding.

Personnel:

Bruce Pfeiffer, General Manager.

Dean Bushor, Local Sales Manager.

Quentin Parker, News Director.

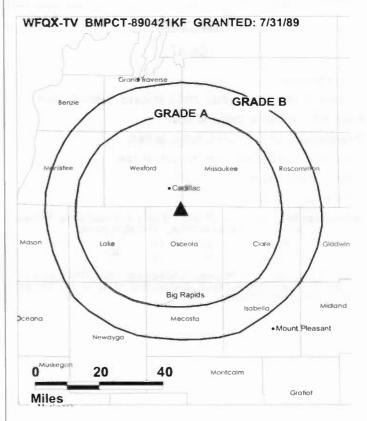
Greg Buzzell, Chief Engineer.

Susan Trinklein, Business Manager.

Julia Horchner, Program & Promotion Director & Traffic Manager.

Highest 30 Sec. Rate: \$450.

City of License: Cadillac. Station DMA: Traverse City-Cadillac, Ml. Rank: 112.



© 2005 Warren Communications News

GrandTotal	Cable TV Households	Non-cable TV Households	Total TV Households
Estimated Station Totals * Average Weekly Circulation (2004) Average Daily Circulation (2004)	213,350 59,090	80,430 13,784	293,780 72,874 19,490
Station DMA Total	Cable	Non-cable	Total

Station DMA Total	TV Households	TV Households	TV Households
Estimated Station Totals * Average Weekly Circulation (2004) Average Daily Circulation (2004)	104,860 39,316	69,680 12,634	174,540 51,950 15,371

Other DMA Total	Cable	Non-cable	Total
	TV Households	TV Households	TV Households
Estimated Station Totals * Average Weekly Circulation (2004) Average Daily Circulation (2004)	108,490 19,774	10,750 1,150	119,240 20,924 4,119

^{*}Estimated station totals are sums of the Nielsen TV and Cable TV household estimates for each county in which the station registers viewing of more than 5% as per the Nielsen Survey Methods

WWTV Ch. 9

(Operates satellite WWUP, Sault Ste. Marie)

Network Service: CBS.

Licensee: Heritage Broadcasting Co. of Michlgan, Box 627, Cadillac, MI 49601

Studios: 2640 Aero Park Dr., Traverse City, MI 49684-0627; 22320 130th Ave., Tustin,

MI 49688

Mailing Address: Box 627, Cadillac, MI 49601.

Phone: 231-775-3478: 800-782-7910. Fax: 231-775-3671

E-mail: info@9and10news.com

Web Site: http://www.9and10news.com

Technical Facilities: Channel No. 9 (186-192 MHz). Authorized power: 316-kw visual, 31.6-kw aural. Antenna: 1635-ft above av. terráin, 1295-ft. above ground, 2999-ft.

above sea level

Latitude 33" Longitude

Transmitter: 22320 130th Ave., Tustin.

Digital Facilities: Channel No. 40 (626-632 MHz), Power: 845.6-kw max. visual. Antenna: 1631-ft above av. terrain, 1232-ft. above ground.

Longitude

85°

FCC Digital File Number: BPCDT-19991021ACN. Granted: April 19, 2000

Note: Latitude and longitude coordinates shown are based on the North American Datum of 1927 (NAD 27) as currently required by the Mass Media Bureau of the FCC.

Multichannel TV Sound: Stereo only.

Satellite Earth Stations: Transmitter Harris; Scientific-Atlanta, 4.6-meter C-band; RCA, 4.6-meter Ku-band; Microwave General, 5-meter C-band; DH Satellite. 5-meter KC-band; Scientific-Atlanta, 6-meter C-band; Scientific-Atlanta, Prodelln, Pinzone, Chapparal receivers.

SNG Mobile Dish: Prodelin, 3.4-meter KC-band,

News Services: CBS Newspath, AP.

Ownership: Heritage Broadcasting Group (Group Owner).

Began Operation: December 11, 1953. Sale to present owner by Wilson Communications approved by FCC March 2, 1989. Sale to Wilson Communications by Fetzer Broadcasting Co. approved by FCC December 28, 1978 (Television Digest, Vol. 19:14). Sale to Fetzer by Spartan Corp. approved by FCC July 23, 1958 (Vol. 14:25, 27).

Represented (sales): Blair Television.

Represented (legal): Pepper & Corazzini LLP.

Personnel:

Mario lacobelli, General Manager.

William Kring, Station Manager.

Mark Featherston, General Sales Manager.

John DeMarsh, National Sales Manager

Shann Vanderleek, Local Sales Manager.

Matt Lamphere, Production Manager.

Lowell Shore, Chief Engineer.



© 2005 Warren Communications News

Kevin Dunaway, News Director.

Sherri Mazlere, Program Director.

Jennifer Readan, Promotion & Marketing Director.

Rates: On request.

City of License: Cadillac. Station DMA: Traverse City-Cadillac, Ml. Rank: 112.

Circulation © 2004 Nielsen, Coverage based on Nielsen study

GrandTotal	Cable TV Households	Non-cable TV Households	Total TV Households
Estimated Station Totals * Average Weekly Circulation (2004) Average Daily Circulation (2004)	184,570 117,448	169,370 82,571	353,940 200,019 122,722
Station DMA Total	Cable	Non-cable	Total

Station DMA Total	Cable	Non-cable	Total
	TV Households	TV Households	TV Households
Estimated Station Totals * Average Weekly Circulation (2004) Average Daily Circulation (2004)	112,640 87,257	92,980 57,656	205,620 144,913 94,029

Other DMA Total	Cable	Non-cable	Total
	TV Households	TV Households	TV Households
Estimated Station Totals * Average Weekly Circulation (2004) Average Daily Circulation (2004)	71,930 30,191	76,390 24,915	148,320 55,106 28,693

^{*}Estimated station totals are sums of the Nielsen TV and Cable TV household estimates for each county in which the station registers viewing of more than 5% as per the Nielsen Survey Methods.

Cadillac-Traverse City Michigan -

WWTV-DT

Ch. 40

Network Service: CBS.

Grantee: Heritage Broadcasting Co. of Michigan, Box 627, Cadillac, MI 49601.

Studio: 22320 130th Ave., Tustin, MI 49688.

Mailing Address: 22320 130th Ave., Tustin, MI 49688.

Phone: 231-775-3478; 800-782-7910. Fax: 231-775-3671

E-mail: info@9and10news.com

Web Site: http://www.9and10news.com

Technical Facilities: Channel No. 40 (626-632 MHz). Authorized power: 845.6-kw max. visual. Antenna: 1631-ft above av. terraln, 1232-ft. above ground.

12" 33"

Latitude Longitude 44° 85° 081 20'

Note: Latitude and longitude coordinates shown are based on the North American Datum of 1927 (NAD 27) as currently required by the Mass Media Bureau of the FCC. Ownership: Heritage Broadcasting Group (Group Owner).

Began Operation: November 1, 2001. High Definition. Station operating under Special Temporary Authority.

Represented (sales): Blair Television.

Personnel:

Mario lacobelli, General Manager.

Mark Featherston, General Sales Manager.

John DeMarsh, National Sales Manager.

Shann Vanderleek, Local Sales Manager.

Kevin Dunaway, News Director.

Jennifer Readan, Marketing & Promotion Director.

William Kring, Station Manager.

Lowell Shore, Chief Engineer.

Sherri Maziere, Programming Director.

City of License: Cadillac. Station DMA: Traverse City-Cadillac, Ml. Rank: 112.

WBKP Ch. 5

Network Service: ABC.

Licensee: Lake Superior Community Broadcasting Corp., 1390 Bagley St., Alpena, MI

49707

Studio: 2025 US 41 W, Marquette, MI 49855.

Mailing Address: 2025 US 41 W, Marquette, MI 49855.

Phone: 906-225-5700. Fax: 906-225-5998.

Longitude

E-mail: wbkp@wbpk.com
Web Site: http://www.wbkp.com

Technical Facilities: Channel No. 5 (76-82 MHz). Authorized power: 100-kw visual. Antenna: 968-ft above av. terrain, 469-ft. above ground, 1959-ft. above sea level.

Latitude 47° 02' 12"

Transmitter: 1.25-mi. SW of Palnesdale, 0.4-ml. NW of State Rd. 26.

Digital Facilities: Channel No. 11 (198-204 MHz), Power: 98.2-kw visual. Antenna: 1273-ft above av. terrain, 1280-ft. above ground, 2920-ft. above sea level.

Latitude 46° 26' 17' Longitude 88° 002' 58'

Note: Latitude and longitude coordinates shown are based on the North American Datum of 1927 (NAD 27) as currently required by the Mass Media Bureau of the FCC.

Multichannel TV Sound: Stereo and separate audio program.

Satellite Earth Stations: Transmitter Harris; ChannelMaster, 3-meter KC-band; Andrew, 5-meter C-band.

News Services: Newsone, AP.

Ownership: Lake Superior Community Broadcasting Corp. (Group Owner).

Began Operation: October 30, 1996. Sale to present owner by Scanlan Communications Inc. approved by FCC January 15, 2004.

Represented (sales): Continental Television Sales.

Represented (engineering): E. Harold Munn Jr. & Associates Inc.

Personnel:

Curt Smith, General Manager & Program Director.

Dean Laitinen, Operations & Station Manager.

Lucia Shyiak, Local Sales Manager.

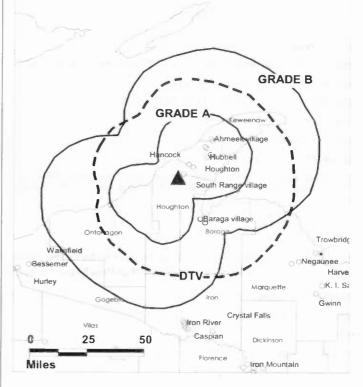
Bob McDonald, National Sales Manager.

Gary Langley, Chief Engineer.

Ken Baynard, Production & Promotion Manager.

Justine Marshall, Traffic Coordinator.

WBKP BPCT-950412KF GRANTED: 3/17/96



© 2005 Warren Communications News

Highest 30 Sec. Rate: \$500.

City of License: Calumet. Station DMA: Marquette, Ml. Rank: 180.

Circulation © 2004 Nielsen. Coverage based on Nielsen study.

GrandTotal	Cable TV Households	Non-cable TV Households	Total TV Households
Estimated Station Totals * Average Weekly Circulation (2004) Average Daily Circulation (2004)	62,900 32,958	6,540 2,557	69,440 35,515 12,093
Station OMA Total	Cable	Non-cable	Total

Station OMA Total	Cable	Non-cable	Total
	TV Households	TV Households	TV Households
Estimated Station Totals * Average Weekly Circulation (2004) Average Dally Circulation (2004)	62,900 32,958	6,540 2,557	69,440 35,515 12,093

^{*}Estimated station totals are sums of the Nielsen TV and Cable TV household estimates for each county in which the station registers viewing of more than 5% as per the Nielsen Survey Methods.

WTOM-DT Ch. 35

Network Service: NBC.

Licensee: WPBN/WTOM License Subsidiary Inc., Box 546, Traverse City, MI 49685.

Studio: 8518 M 72 W, Traverse City, MI 49684.

Mailing Address: Box 546, Traverse City, MI 49685-0546.

Phone: 231-947-7770. Fax: 231-947-1229.

E-mail: jllewellyn@tv7-4.com Web Site: http://www.tv7-4.com

Technical Facilities: Channel No. 35 (596-602 MHz). Authorized power: 78-kw max. visual. Antenna: 551-ft above av. terrain, 471-ft. above ground, 1171-ft. above sea

level.

Latitude 45° 39' 001" Longitude 84° 20' 37"

Note: Latitude and longitude coordinates shown are based on the North American Datum of 1927 (NAD 27) as currently required by the Mass Media Bureau of the FCC.

Ownership: Raycom Media Inc. (Group Owner).

Began Operation: April 14, 2004.

Personnel:

John M. Llewellyn, Vice President & General Manager.

Thom Pritz, General & Internet Sales Manager

Doug DeYoung, News Director.

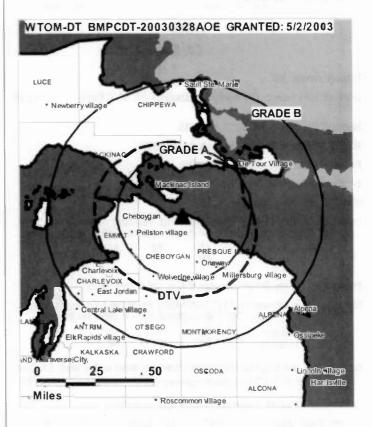
Rick Finnie, Chief Engineer.

Wendy Wakefield, Business Manager.

Mary Speck, Program Director.

Greg Johnson, Promotion Director.

Terry Madaras, Production Manager.



© 2005 Warren Communications News

Barb Morris, Traffic Manager.

City of License: Cheboygan. Station DMA: Traverse City-Cadillac, Ml. Rank: 112.

WTOM-TV

Ch. 4

(Satellite of WPBN, Traverse City-Cadillac)

Network Service: NBC

Licensee: WPBN/WTOM License Subsidiary Inc., Box 546, Traverse City, MI 49685-

0546

Studio: 8518 M 72 W, Traverse City, MI 49684.

Mailing Address: Box 546, Traverse City, MI 49685-0546.

Phone: 231-947-7770. Fax: 231-947-1229

E-mail: jllewellyn@tv7-4.com
Web Site: http://www.tv7-4.com

Technical Facilities: Channel No. 4 (66-72 MHz). Authorized power: 100-kw visual, 10-kw aural. Antenna: 620-ft above av. terrain, 590-ft. above ground, 1290-ft.

above sea level.

Latitude 45° 39' 01' Longitude 84° 20' 37'

Transmitter: U.S. Rte. 23, 6.7-ml. E of Cheboygan.

Digital Facilities: Channel No. 35 (596-602 MHz). Power: 78-kw max. visual. Antenna: 551-ft above av. terrain, 471-ft. above ground, 1171-ft. above sea level.

Latitude 45° 39' 001' Longltude 84° 20' 37'

FCC Digital File Number: BPCDT-19991025ADM. Granted: May 08, 2003.

Note: Latitude and longitude coordinates shown are based on the North American Datum of 1927 (NAD 27) as currently required by the Mass Media Bureau of the FCC.

Multichannel TV Sound: Stereo only

Satellite Earth Stations: Roscor, 2.4-meter Ku-band; Harris, 3-meter Ku-band; ADM, 4-meter C-band; Vertex, 4.6-meter Ku-band; Harris, 6.1-meter Ku-band; M/A-Com, Harris receivers.

News Services: SNS, CNN News, NBC News Channel, AP

Ownership: Raycom Media Inc. (Group Owner).

Began Operation: May 16, 1959.

Represented (sales):

Represented (legal):

Represented (engineering): Lohnes & Culver.

Personnel:

John M. Llewellyn, Vice President & General Manager.

Thom Pritz, General & Internet Sales Manager.

Doug DeYoung, News Director.

Rick Finnie, Chief Engineer.

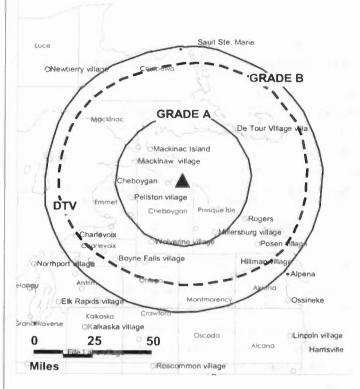
Wendy Wakefield, Business Manager.

Mary Speck, Program Director

Greg Johnson, Promotion Director.

Terry Madaras, Production Manager.

WTOM-TV BPCT-2717 GRANTED: 12/9/59



© 2005 Warren Communications News

Barb Morris, Traffic Manager

Rates: On request.

GrandTotal

City of License: Cheboygan. Station DMA: Traverse City-Cadillac, Ml. Rank: 112.

Cable

Non-cable

Total

	TV Households	TV Households	TV Households
Estimated Station Totals * Average Weekly Circulation (2004) Average Daily Circulation (2004)	41,020 18,490	41,610 17,021	82,630 35,511 19,824
Station DMA Total	Cable TV Households	Non-cable TV Households	Total TV Households
Estimated Station Totals * Average Weekly Circulation (2004) Average Daily Circulation (2004)	28,700 12,431	35,710 16,147	64,410 28,578 16,611
Other DMA Total	Cable TV Households	Non-cable TV Households	Total TV Households
Estimated Station Totals * Average Weekly Circulation (2004) Average Daily Circulation (2004)	12,320 6,059	5,900 874	18,220 6,933 3,213

^{*}Estimated station totals are sums of the Nielsen TV and Cable TV household estimates for each county In which the station registers viewing of more than 5% as per the Nielsen Survey Methods.

WDIV-DT Ch. 45

Network Service: NBC

Licensee: Post-Newsweek Stations, Michigan Inc., 550 W. Lafayette Blvd., Detroit, MI 48226-3140.

Studio: 550 W. Lafayette Blvd., Detroit, MI 48226.

Mailing Address: 550 W. Lafayette Blvd., Detroit, MI 48226. Phone: 313-222-0444; 313-962-9348. Fax: 313-222-0471.

THORC. 010 222 0444, 010 302 3040. Tax. 010 2

E-mail: teddy@wdiv.com

Web Site: http://www.clickondetroit.com

Technical Facilities: Channel No. 45 (656-662 MHz). Authorized power: 973-kw max. visual. Antenna: 922-ft above av. terrain, 938-ft. above ground, 1624-ft. above sea

level.

Latitude 42° 28' 58" Longitude 83° 12' 19"

Transmitter: 15700 Lincoln Dr., Southfield.

Note: Latitude and longitude coordinates shown are based on the North American Datum of 1927 (NAD 27) as currently required by the Mass Media Bureau of the FCC.

Ownership: Post-Newsweek Stations Inc. (Group Owner).

Began Operation: May 1, 1999. Standard and High Definition.

Represented (engineering): Moffet, Larson & Johnson Inc.

Personnel:

Joe Berwanger, Vice President & General Manager.

Denise Cunningham, Operations & Traffic Manager.

Ted Pearse, Director of Sales.

Matt Kell, General Sales Manager.

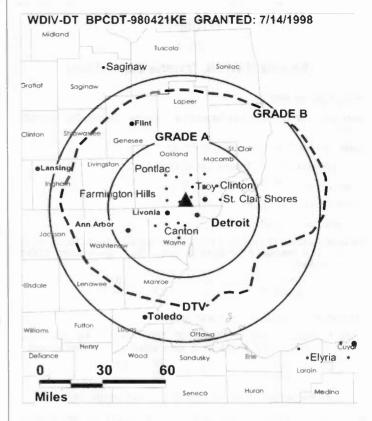
Janice Powers, Local Sales Manager.

Lynn Pellerito, National Sales Director.

Marcia Etlenne, Business & Administrative Affairs Director.

Deborah Collura, Vice President, News Director.

Marcus Williams, Chief Engineer.



© 2005 Warren Communications News

Laurle Oberman, Assistant Program Manager.

Terri Turpin-Amato, Promotion Manager.

Tom Gulda, Production Manager.

Amy Winkler, Research Director.

Rates: On request.

City of License: Detroit. Station DMA: Detroit, Ml. Rank: 10

WDIV-TV Ch. 4

Network Service: NBC.

Licensee: Post-Newsweek Stations, Michigan Inc., 550 W. Lafayette Blvd., Detroit, MI 48231.

Studio: 550 W. Lafayette Blvd., Detroit, MI 48226.

Mailing Address: 550 W. Lafayette Blvd., Detroit, MI 48226.

Phone: 313-222-0444; 313-962-9348. Fax: 313-222-0471.

E-mail: teddy@wdiv.com

Web Site: http://www.clickondetroit.com

Technical Facilities: Channel No. 4 (66-72 MHz). Authorized power: 100-kw visual, 10-kw aural. Antenna: 1004-ft above av. terrain, 1020-ft. above ground, 1706-ft. above sea level.

Latitude 42° 28' 59" Longitude 83° 12' 20"

Transmitter: 15700 Lincoln Dr., Southfield,

Digital Facilities: Channel No. 45 (656-662 MHz). Power: 973-kw max. visual. Antenna: 922-ft above av. terrain, 938-ft. above ground, 1624-ft. above sea level.

Latitude 42° 28' 58" Longitude 83° 12' 19"

FCC Digital File Number: BPCDT-980421KE, Granted: July 14, 1998.

Note: Latitude and longitude coordinates shown are based on the North American Datum of 1927 (NAD 27) as currently required by the Mass Media Bureau of the FCC.

Multichannel TV Sound: Stereo and separate audio program.

Satellite Earth Stations: Transmitter Harris; Harris, 4.5-meter Ku-band; Satcom Technologies, 5.5-meter C-band; Harris, 6.1-meter C-band; Satcom Technologies, 7-meter C-band; Scientific-Atlanta, Microdyne receivers.

News Services: UPI, NBC News Channel, CNN Newsource, AP.

Ownership: Post-Newsweek Stations Inc. (Group Owner)

Began Operation: June 3, 1947. Exchange by Evening News for WTOP-TV (now WUSA), Washington, DC approved by FCC May 18, 1978 (Television Digest, Vol. 17:50; 18:21).

Represented (sales): MMT Sales Inc.

Represented (legal): Covington & Burling.

Represented (engineering): Denny & Associates PC.

Personnel:

Joseph Berwanger, Vice President & General Manager.

Denise Cunningham, Operations & Traffic Manager.

Ted Pearse, Director of Sales.

Matt Kell, General Sales Manager.

Janice Powers, Local Sales Manager.

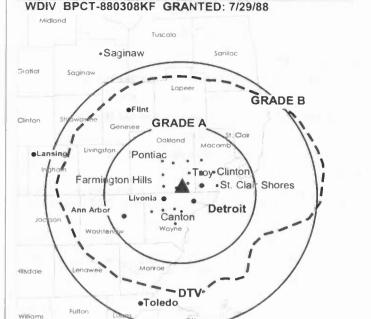
Lynn Pellerito, National Sales Director.

Deborah Collura, Vice President, News Director.

Marcus Williams, Chief Engineer.

Marcia Etienne, Business & Administrative Affairs Director.

Pam Manor, Business Administrator,



© 2005 Warren Communications News

Sandusk

60

Laurie Dberman, Assistant Program Manager.

Terri Turpin-Amato, Promotion Manager.

30

Tom Guida, Production Manager.

Amy Winkler, Research Director.

Rates: On request.

Defignor

0

Miles

City of License: Detroit. Station DMA: Detroit, Ml. Rank: 10.

Circulation © 2004 Nielsen. Coverage based on Nielsen study.

GrandTotal	Cable TV Households	Non-cable TV Households	Total TV Households
Estimated Station Totals * Average Weekly Circulation (2004) Average Daily Circulation (2004)	1,590,920 1,129,930	639,480 428,758	2,230,400 1,558,688 857,963
Station DMA Total	Cable	Non-cable	Total TV Househalds

Station DMA Total	Cable	Non-cable	Total
	TV Households	TV Households	TV Households
Estimated Station Totals * Average Weekly Circulation (2004) Average Dally Circulation (2004)	1,371,360 1,044,778	551,870 417,498	1,923,230 1,462,276 821,222

Other DMA Total	Cable	Non-cable	Total
	TV Households	TV Households	TV Households
Estimated Station Totals * Average Weekly Circulation (2004) Average Daily Circulation (2004)	219,560 85,152	87,610 11,260	307,170 96,412 36,741

^{*}Estimated station totals are sums of the Nielsen TV and Cable TV household estimates for each county in which the station registers viewing of more than 5% as per the Nielsen Survey Methods.

Cuyo

• Elyria

Medino

WDWB Ch. 20

Network Service: WBN

Licensee: WXON License Inc., 767 3rd Ave., 34th Floor, New York, NY 10017.

Studio: 27777 Franklin Rd., Suite 1220, Southfield, MI 48034.

Mailing Address: 27777 Franklin Rd., Suite 1220, Southfield, MI 48034.

Phone: 248-355-2020. Fax: 248-355-0368.

E-mail: wb20@wb20detroit.com; s.norat.phillips@wb20detroit

Web Site: http://www.wb20detroit.com

Technical Facilities: Channel No. 20 (506-512 MHz). Authorized power: 1200-kw max. & 1200-kw horizontal visual, 120-kw aural. Antenna: 960-ft above av. terrain, 1053-ft. above ground, 1722-ft. above sea level.

Latitude 01" 18 Longitude 839

Holds CP for change to 1500-kw max. visual, 1063-ft above av. terrain, 1055-ft. above ground, 1717-ft. above sea level; lat. 42° 26' 52.90", long. 83° 10' 23.30" BPCT-20030124AGQ.

Transmitter: 26935 W. 11 Mile Rd., Southfield.

Digital Facilities: Channel No. 21 (512-518 MHz). Power: 500-kw max. visual.

Antenna: 1063-ft above av. terrain, 1055-ft. above ground.

42° Latitude Longitude 83° 10" 23'

FCC Digital File Number: BPCDT-19991026ABF. Granted: May 14, 2002.

Note: Latitude and longitude coordinates shown are based on the North American Datum of 1927 (NAD 27) as currently required by the Mass Media Bureau of the FCC.

Multichannel TV Sound: Stereo only

Satellite Earth Stations: Transmitter RCA; Scientific-Atlanta, 4.5-meter KC-band; Andrew, 5-meter KC-band.

News Service: UPI

Ownership: Granite Broadcasting Corp. (Group Owner).

Began Operation: September 15, 1968. Started on Ch. 62. Ch. 20 (as WJMY) began operation October 1962, left air June 10, 1963. Station was then sold to United Broadcasting Co. by Triangle Broadcasting Co. Sale to WXON Inc. by United Broadcasting Co. approved by FCC June 1972. Resumed operation December 9, 1972. Sale to present owner by WXON Inc. approved by FCC January 30, 1997.

Represented (sales): Harrington, Righter & Parsons Inc.

Represented (legal): Akin, Gump, Strauss, Hauer & Feld LLP.

Represented (engineering): E. Harold Munn Jr. & Associates Inc.

Personnel:

Sarah Norat-Phillips, President & General Manager.

Ken Murphy, Vice President, Sales & Station Manager.

Denny Zinchook, Local Sales Manager.

Ken Frierson, National Sales Manager.

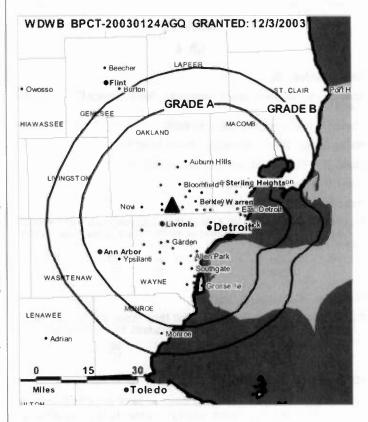
Carolyn Worlord, Programming & News Director.

Dan Riley, Chief Engineer.

Sherri Paolucci, Business Manager

Shelley Mabel, Marketing Director.

Tom Bader, Production Manager.



© 2005 Warren Communications News

Carolyn Burnahm, Research Director.

Paula Bohamed, Creative Services Director.

Margaret Torre-Jennette, Traffic Manager.

Sharon McClendon, Community Affairs Director.

Rates: On request.

City of License: Detroit. Station DMA: Detroit, Ml. Rank: 10.

GrandTotal	Cable TV Households	Non-cable TV Households	Total TV Households
Estimated Station Totals * Average Weekly Circulation (2004) Average Dally Circulation (2004)	1,526,750 349,146	644,730 206,371	2,171,480 555,517 169,146
Station DMA Total	Cable	Non-cable	Total

Station DMA Total	Cable	Non-cable	Total
	TV Households	TV Households	TV Households
Estimated Station Totals * Average Weekly Circulation (2004) Average Daily Circulation (2004)	1,365,810 338,094	551,870 199,518	1,917,680 537,612 164,849

Other DMA Total	Cable	Non-cable	Total
	TV Households	TV Households	TV Households
Estimated Station Totals * Average Weekly Circulation (2004) Average Daily Circulation (2004)	160,940 11,052	92,860 6,853	253,800 17,905 4,297

^{*}Estimated station totals are sums of the Nielsen TV and Cable TV household estimates for each county in which the station registers viewing of more than 5% as per the Nielsen Survey Methods

WJBK Ch. 2

Network Service: FOX.

Licensee: Fox Television Stations Inc., 1999 S. Bundy Dr., Los Angeles, CA 90025-

5235

Studio: 16550 W. Nine Mile Rd., Southfield, MI 48075. Mailing Address: Box 2000, Southfield, MI 48037-2000.

Phone: 248-557-2000. Fax: 248-557-1199.

Web Site: http://www.fox2detroit.com

Technical Facilities: Channel No. 2 (54-60 MHz). Authorized power: 100-kw visual, 10-kw aural. Antenna: 1001-ft above av. terrain, 1007-ft. above ground, 1680-ft.

above sea level.

Latitude 38" Longitude 839 50

Transmitter: 16550 W. 9 Mile Rd., Southfield.

Digital Facilities: Channel No. 58 (734-740 MHz). Power: 1000-kw max. visual. Antenna: 899-ft above av. terrain, 899-ft. above ground, 1575-ft. above sea level.

> Latitude 38" Longitude 83°

FCC Digital File Number: BPCDT-971107KF. Granted: July 10, 1998.

Note: Latitude and longitude coordinates shown are based on the North American Datum of 1927 (NAD 27) as currently required by the Mass Media Bureau of the FCC.

Multichannel TV Sound: Stereo and separate audio program

Satellite Earth Stations: Transmitter Larcan; Vertex, 6-meter C-band; Satcom

Technologies, 7-meter C-band; Scientific-Atlanta receivers.

News Services: Reuters TV, CNN Newsource, Bloomberg TV, AP.

Ownership: Fox Television Stations Inc. (Group Owner)

Began Operation: October 24, 1948.

Represented (sales): Fox Television Sales

Personnel:

Jeff Murri, Vice President & General Manager

Sheila Bruce, Vice President, Sales.

Jeff Brackrog, Local Sales Manager.

Rich Renko, National Sales Manager.

Dana McDaniel, Vice President, News.

Tim Redmond, Vice President, Engineering & Operations.

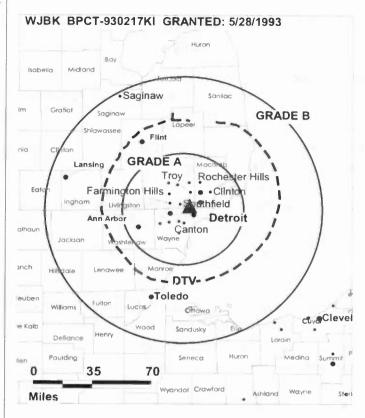
Jon Best, Vice President, Finance,

Terry D-Esposito, Marketing Manager.

Jill Rice, Production Manager.

Kelth Stironek, Vice President, Creative Services.

Sue Ayala, Traffic Manager.



© 2005 Warren Communications News

Katie Sehr, Community Service Director.

Rates: On request

City of License: Detroit, Station DMA: Detroit, Ml. Rank: 10

Circulation © 2004 Nielsen. Coverage based on Nielsen study

Average Daily Circulation (2004)

GrandTotal	Cable	Non-cable	Total
	TV Households	TV Households	TV Households
Estimated Station Totals * Average Weekly Circulation (2004) Average Daily Circulation (2004)	1,714,960 913,073	644,470 377,521	2,359,430 1,290,594 583,609
Station OMA Total	Cable	Non-cable	Total
	TV Households	TV Households	TV Households
Estimated Station Totals * Average Weekly Circulation (2004) Average Daily Circulation (2004)	1,371,360 857,132	551,870 368,752	1,923,230 1,225,884 564,079
Other DMA Total	Cable	Non-cable	Total
	TV Households	TV Households	TV Households
Estimated Station Totals * Average Weekly Circulation (2004)	343,600	92,600	436,200
	55,941	8,769	64,710

19.530

^{*}Estimated station totals are sums of the Nielsen TV and Cable TV household estimates for each county in which the station registers viewing of more than 5% as per the Nielsen Survey Methods.

WJBK-DT Ch. 58

Network Service: FOX.

Licensee: Fox Television Stations Inc., 5151 Wisconsin Ave. NW, Washington, DC

20016.

Studio: 16550 W. Nine Mile Rd., Southfield, MI 48075.

Mailing Address: Box 2000, Southfield, MI 48037-2000.

Phone: 248-557-2000. Fax: 248-557-1199.

Web Site: http://www.fox2detroit.com

Technical Facilities: Channel No. 58 (734-740 MHz). Authorized power: 1000-kw max, visual. Antenna: 899-ft above av. terrain, 899-ft. above ground, 1575-ft. above

sea level.

Latitude 42° 27' 38' Longitude 83° 12' 50'

Transmitter: 16550 W. Nine Mile Rd., Southfield.

Note: Latitude and longitude coordinates shown are based on the North American Datum of 1927 (NAD 27) as currently required by the Mass Media Bureau of the FCC.

Ownership: Fox Television Stations Inc. (Group Owner).

Began Operation: November 1, 1998. High Definition.

Personnel:

Jeff Murri, Vice President & General Manager.

Sheila Bruce, Vice President, Sales.

Jeff Brackrog, Local Sales Manager.

Rich Renko, National Sales Manager.


Dana McDaniel, Vice President, News.

Tim Redmond, Vice President, Engineering & Operations.

Jon Best, Vice President, Finance.

Terry D-Esposito, Marketing Manager.

Jill Rice, Production Manager.



© 2005 Warren Communications News

Keith Stironek, Vice President, Creative Services.

Sue Ayala, Traffic Manager.

Katie Sehr, Community Services Director.

Rates: On request.

City of License: Detroit. Station DMA: Detroit, Ml. Rank: 10.

WKBD Ch. 50

Network Service: UPN.

Licensee: Viacom Stations Group of Detroit Inc., 2000 K St. NW, Suite 725, Washington, DC 20006.

washington, DC 20000.

Studio: 26905 W. 11 Mlle Rd., Southfield, MI 48034.

Malling Address: Box 50, Southfield, MI 48037-0050

Phone: 248-350-5050. Fax: 248-355-2692.

E-mail: sales@wkbdtv.com; Imdanna@cbs.com

Web Site: http://www.upn50.com

Technical Facilities: Channel No. 50 (686-692 MHz). Authorized power: 2340-kw max. & 2090-kw horizontal visual, 234-kw & 209-kw horizontal aural. Antenna: 960-ft above av. terrain, 1053-ft. above ground, 1751-ft. above sea level.

Latitude	42°	29'	01"
Longitude	83°	18'	44"

Holds CP for change to 5010-kw max. visual, 961-ft above av. terrain, 1024-ft above ground, 1722-ft. above sea level; BPCT-970106KE.

Transmitter: 26955 W. 11 Mile Rd., Southfield.

Digital Facilities: Channel No. 14 (470-476 MHz). Power: 58.7-kw max. visual. Antenna: 883-ft above av. terrain, 942-ft. above ground, 1640-ft. above sea level.

Latitude	42°	29'	001
Longitude	83°	181	44

FCC Digital File Number: BPCDT-990528KF. Granted: July 23, 2004.

Note: Latitude and longitude coordinates shown are based on the North American Datum of 1927 (NAD 27) as currently required by the Mass Media Bureau of the FCC.

Satellite Earth Stations: Transmitter Comark; Scientific-Atlanta, 4.5-meter; Vertex, 5-meter; Radiation Systems Inc., 5-meter; AFC, 5-meter; Standard Communications receivers.

News Services: CNN Newsource, AP. Ownership: Viacom Inc. (Group Owner).

Began Operation: January 10, 1965. Sale of Kaiser Industries Corp.'s 77.5% interest approved by FCC June 22, 1977 (Television Digest, Vol. 16:51; 17:26). Sale to Cox by Field Enterprises Holdings Ltd. approved by FCC January 30, 1984 (Vol. 23:21, 40). Sale to Paramount Stations Group by Cox approved by FCC August 27, 1993 (Vol. 32:46; 33:25). Sale to present owner by Paramount approved by FCC March 8, 1994

Represented (sales): TeleRep Inc.

Represented (legal): Wiley, Rein & Fielding.

Personnel:

Linda Danna, Senior Vice President & General Manager.

Michael J Michell, Vice President & Station Manager.

David Bangura, Sales Director.

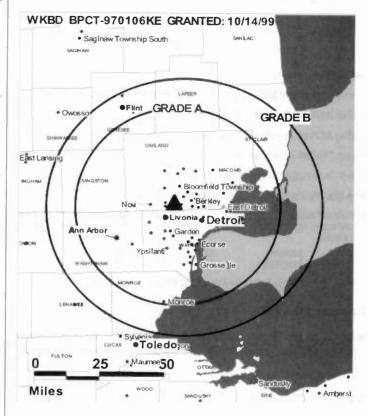
Maureen Watts, Local Sales Manager.

Libby Irby, National Sales Manager

Chuck Davis, Chlef Engineer.

Ron Damron, Business Manager.

Paul A. Prange, Program Director.



© 2005 Warren Communications News

Judy Paluso, Promotions Manager & Creative Services Director.

Toby Cunningham, Local Production Manager.

Pat Wilson, Traffic Manager.

Matt Malyn, Communications Director.

Rates: On request.

City of License: Detroit. Station DMA: Detroit, Ml. Rank: 10.

GrandTotal	Cable	Non-cable	Total
	TV Households	TV Households	TV Households
Estimated Station Totals * Average Weekly Circulation (2004) Average Daily Circulation (2004)	2,192,740 773,759	629,700 267,282	2,822,440 1,041,041 346,706

Station DMA Total	Cable	Non-cable	Total
	TV Households	TV Households	TV Households
Estimated Statlon Totals * Average Weekly Circulation (2004) Average Daily Circulation (2004)	1,371,360 580,51 3	551,870 259,998	1,923,230 840,511 301,330

Other DMA Total	Cable	Non-cable	Total
	TV Households	TV Households	TV Households
Estimated Station Totals * Average Weekly Circulation (2004) Average Daily Circulation (2004)	821,380 193,246	77,830 7,284	899,210 200,530 45,376

^{*}Estimated station totals are sums of the Nielsen TV and Cable TV household estimates for each county in which the station registers viewing of more than 5% as per the Nielsen Survey Methods.

WKBD-DT Ch. 14

Network Service: UPN.

Licensee: Paramount Stations Group Inc., 5202 River Rd., Bethesda, MD 20816.

Studio: 26905 W. Eleven Mile Rd., Southfield, MI 48034. Mailing Address: Box 50, Southfield, MI 48037-0050.

Phone: 248-350-5050. Fax: 248-355-2692. E-mail: Imdanna@cbs.com; sales@wkbdtv.com

Web Site: http://www.upn50@paramount.com

Technical Facilities: Channel No. 14 (470-476 MHz). Authorized power: 58.7-kw max. visual. Antenna: 883-ft above av. terrain, 942-ft. above ground, 1640-ft. above sea level.

> Latitude Longitude

42° 83°

18

001" 44'

Holds CP for change to 200-kw max. visual; BPCDT-20000428ABC.

Transmitter: 26955 W. Eleven Mile Rd., Southfield.

Note: Latitude and longitude coordinates shown are based on the North American Datum of 1927 (NAD 27) as currently required by the Mass Media Bureau of the FCC.

Ownership: Viacom Inc. (Group Owner).

Began Dperation: December 4, 2000. High Definition.

Represented (sales): TeleRep Inc.

Represented (legal): Wiley, Rein & Fielding.

Represented (engineering): Hammett & Edison Inc.

Personnel:

Linda Danna, Senior Vice President & General Manager.

Michael J Michell, Vice President & Station Manager.

David Bangura, General Sales Manager.

Maureen Watts, Local Sales Manager.

Libby Irby, National Sales Manager.

Chuck Davis, Chief Engineer.

Ron Damron, Business Manager.

Paul A. Prange, Program Director.

Judy Paluso, Promotions Manager & Creative Services Director.

Toby Cunningham, Local Production Manager.

Pat Wilson, Traffic Manager.

Matt Malyn, Communications Director.

Rates: On request.

City of License: Detroit. Station DMA: Detroit, Ml. Rank: 10.

WWJ-DT Ch. 44

Network Service: CBS.

Licensee: CBS Broadcasting Inc., 2000 K St. NW, Suite 725, Washington, DC 20006.

Studio: 36905 W. Eleven Mile Rd., Southfield, MI 48034.

Mailing Address: 36905 W. Eleven Mile Rd., Southfield, MI 48034.

Phone: 248-350-5050.

E-mail: sales@wwjtv.cbs.com

Web Site: http://www.wwjtv.com

Technical Facilities: Channel No. 44 (650-656 MHz). Authorized power: 200-kw max. visual. Antenna: 1060-ft above av. terraln, 1053-ft. above ground, 1716-ft. above

sea level.

Latitude

Longitude 83° Requests CP for change to 345-kw max, visual; BPCDT-20040803AAX.

Transmitter: 20931 Meyers Rd., Oak Park.

Note: Latitude and longitude coordinates shown are based on the North American Datum of 1927 (NAD 27) as currently required by the Mass Media Bureau of the FCC.

Ownership: Viacom Inc. (Group Owner).

Began Operation: July 1, 1999.

Personnel:

Jim Balistreri, Marketing Director.

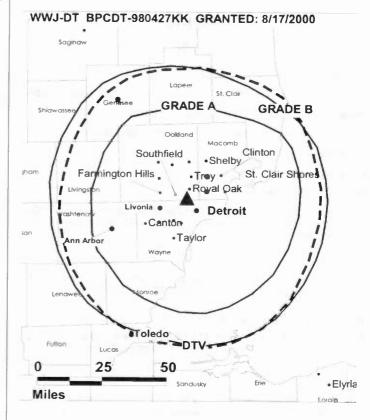
Michael J. Mitchell, Vice President & Station Manager

Labron Harris, Retail Sales Account Executive.

Edward Foxworth III, Public Affairs Director.

James Hanning, General Sales Manager.

Darren Pieh, National Sales Manager.



© 2005 Warren Communications News

Jim Worman, Chief Engineer.

Rates: On request.

Clty of License: Detroit. Station DMA: Detroit, Ml. Rank: 10.

WWJ-TV Ch. 62

Network Service: CBS.

Licensee: CBS Broadcasting Inc., 2000 K St. NW, Suite 725, Washington, DC 20006.

Studio: 36905 W. Eleven Mile Rd., Southfield, MI 48034.

Mailing Address: 36905 W. Eleven Mlle Rd., Southfield, MI 48034.

Phone: 248-350-5050.

E-mail: sales@wwitv.cbs.com Web Site: http://:www.wwjtv.com

Technical Facilities: Channel No. 62 (758-764 MHz). Authorized power: 5000-kw max, visual, Antenna: 1073-ft above av. terrain, 1060-ft, above ground, 1722-ft.

above sea level

Latitude

83° 10 23"

Requests CP for change to 1069-ft above av. terrain, 1061-ft. above ground, 1723-ft. above sea level; lat. 42° 26' 52.90", long. 83° 10' 23.30", BPCT-20040803ACA.

Transmitter: 20931 Myers Rd., Oak Park.

Digital Facilities: Channel No. 44 (650-656 MHz). Power: 200-kw max. visual Antenna: 1060-ft above av. terrain, 1053-ft. above ground, 1716-ft. above sea level.

> Latitude Longitude

42° 26'

10'

Note: Latitude and longitude coordinates shown are based on the North American Datum of 1927 (NAD 27) as currently required by the Mass Media Bureau of the FCC.

Satellite Earth Stations: M/A-Com, 3.3-meter; Harris, 4.6-meter; Harris, 5-meter; Pinzone, M/A-Com, Harris receivers

Ownership: Viacom Inc. (Group Owner).

Began Operation: September 29, 1975. Began broadcasting as WGPR-TV. Sale to CBS Inc. by WGPR Inc. approved by FCC July 27, 1995. Sale of CBS Inc. to Westinghouse Broadcasting (Group W) approved by FCC November 22, 1995. Merger of CBS Inc. into present owner approved by FCC May 3, 2000.

Represented (legal): Hogan & Hartson LLP

Personnel:

Linda Danna, Vice President & General Manager.

Michael J. Mitchell, Vice President & Station Manager.

Lenora Robinson, Promotion Director.

Edward Foxworth III, Public Affairs Director.

Labron Harris, Retail Sales Account Executive.

Richard Bonsignore, Planning & Administration Director.

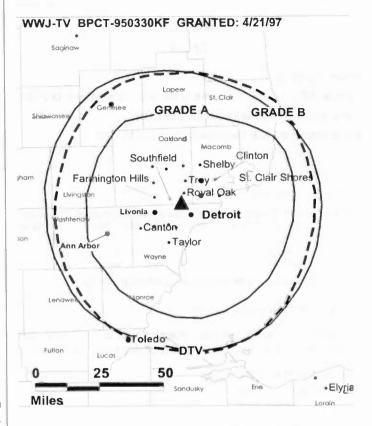
Michelle DeSouza, Broadcast Operations Director.

James Hanning, General Sales Manager.

Darren Pieh, National Sales Manager

Lucia Harvin, News Director.

Jim Balistreri, Chlef Engineer.



© 2005 Warren Communications News

Roger Williams, Business Manager.

Joe Spencer, Program Director

Rates: On request.

City of License: Detroit. Station DMA: Detroit, Ml. Rank: 10.

GrandTotal	Cable	Non-cable	Total
	TV Households	TV Households	TV Households
Estimated Station Totals * Average Weekly Circulation (2004) Average Daily Circulation (2004)	1,402,060 789,059	569,270 310,601	1,971,330 1,099,660 463,541
Station OMA Total	Cable	Non-cable	Total
	TV Households	TV Households	TV Households
Estimated Station Totals * Average Weekly Circulation (2004) Average Daily Circulation (2004)	1,371,360 787,155	551,870 309,209	1,923,230 1,096,364 462,684
Other DMA Total	Cable	Non-cable	Total
	TV Households	TV Households	TV Households
Estimated Station Totals * Average Weekly Circulation (2004) Average Daily Circulation (2004)	30,700 1,904	17,400 1,392	48,100 3,296 857

^{*}Estimated station totals are sums of the Nielsen TV and Cable TV household estimates for each county In which the station registers viewing of more than 5% as per the Nielsen Survey Methods.

WXYZ-DT Ch. 41

Network Service: ABC.

Licensee: Channel 7 of Detroit, 20777 W. Ten Mile Rd., Southfield, MI 48037.

Studio: 20777 W. Ten Mile Rd., Southfield, MI 48037.

Mailing Address: 20777 W. Ten Mile Rd., Southfield, MI 48037. Phone: 248-827-7777; 800-825-0770. Fax: 248-827-4454.

E-mail: talkback@wxyztv.com

Web Site: http://www.detnow.com

Technical Facilitles: Channel No. 41 (632-638 MHz), Authorized power: 465-kw max. vlsual. Antenna: 935-ft above av. terrain, 968-ft. above ground, 1632-ft. above sea

level.

Latitude 42° 28' 14" Longitude 83° 15' 01"

Holds CP for change to 770-kw max. visual; BPCDT-20000426AAV.

Transmitter: 20777 W. Ten Mile Rd., Southfield.

Note: Latitude and longitude coordinates shown are based on the North American Datum of 1927 (NAD 27) as currently required by the Mass Media Bureau of the FCC.

Ownership: E. W. Scripps Co. (Group Owner).

Began Operation: November 1, 1998.

Represented (sales): Eagle Television Sales.

Represented (legal): Baker & Hostetler.

Personnel:

Grace Gilchrest, Vice President & General Manager,

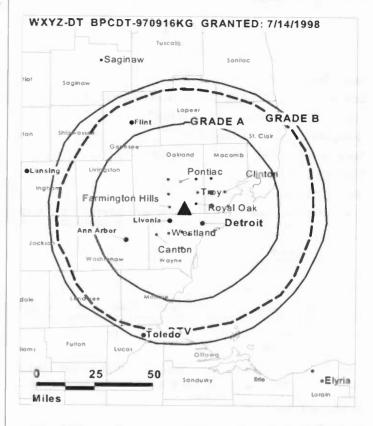
Robert Silva, General Sales Manager.

Bill Carey, News Director.

Marla Drutz, Program Director.

Patricla Mills, Public Affairs.

Ann Gain, Business Manager



© 2005 Warren Communications News

Damon Bryant, Promotion Manager.

Ray Thurber, Chief Engineer.

Rates: On request.

City of License: Detroit. Statlon DMA: Detroit, MI, Rank: 10.

WXYZ-TV Ch. 7

Network Service: ABC.

Licensee: Channel 7 of Detroit, 20777 W. Ten Mile Rd., Southfield, MI 48037.

Studio: 20777 W. Ten Mile Rd., Southfield, MI 48037.

Mailing Address: Box 789, Southfield, MI 48037.

Phone: 248-827-7777; 800-825-0770. Fax: 248-827-9444.

E-mail: talkback@wxyztv.com Web Site: http://www.detnow.com

Technical Facilities: Channel No. 7 (174-180 MHz). Authorized power: 316-kw visual, 31.6-kw aural. Antenna: 1000-ft above av. terrain, 1073-ft. above ground, 1737-ft.

above sea level

Latitude 42° 28' 15" Longitude 83° 15' 00"

Transmitter: Broadcast House, 20777 W. 10 Mile Rd.

Digital Facilities: Channel No. 41 (632-638 MHz). Power: 465-kw max. visual. Antenna: 935-ft above av. terrain, 968-ft. above ground, 1632-ft. above sea level.

Latitude 42° 28' 14' Longitude 83° 15' 01

Note: Latitude and longitude coordinates shown are based on the North American Datum of 1927 (NAD 27) as currently required by the Mass Media Bureau of the FCC.

Multichannel TV Sound: Stereo only.

Satellite Earth Stations: Vertex, 4.6-meter Ku-band; Andrew, 7.3-meter C-band; Standard Communications, Avantek receivers.

News Services: AP, ABC NewsOne

Ownership: E. W. Scripps Co. (Group Owner).

Began Operation: October 9, 1948. Sale to present owner by American Broadcasting Cos. approved by FCC November 14, 1985.

Represented (sales): Eagle Television Sales.

Represented (legal): Baker & Hostetler.

Personnel:

Grace Gilchrist, Vice President & General Manager.

Robert Sliva, General Sales Manager.

Bill Carey, News Director.

Marla Drutz, Program Director.

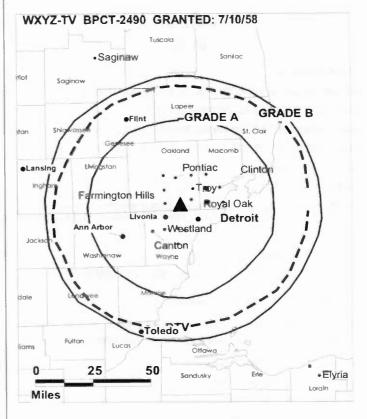
Patricia Mills, Public Relations Manager.

Ann Gain, Business Manager.

Damon Bryant, Promotion Director.

David Baumann, Creatives Service Director.

Rates: On request



© 2005 Warren Communications News

City of License: Detroit. Station DMA: Detroit, MI. Rank: 10.

GrandTotal	Cable TV Households	Non-cable	Total TV Households
Estimated Station Totals * Average Weekly Circulation (2004) Average Daily Circulation (2004)	1,751,380 1,061,838	657,830 414,519	2,409,210 1,476,357 774,566

Station DMA Total	Cable TV Households	Non-cable TV Households	Total TV Households
Estimated Station Totals * Average Weekly Circulation (2004) Average Daily Circulation (2004)	1,371,360 981,944	551,870 401,438	1,923,230 1,383,382 739,708

Other DMA Total	Cable	Non-cable	Total
	TV Households	TV Households	TV Households
Estimated Station Totals * Average Weekly Circulation (2004) Average Daily Circulation (2004)	380,020 79,894	105,960 13,081	485,980 92,975 34,858

^{*}Estimated station totals are sums of the Nielsen TV and Cable TV household estimates for each county in which the station registers viewing of more than 5% as per the Nielsen Survey Methods.

WJMN-TV Ch. 3 (Satellite of WFRV, Green Bay)

Network Service: CBS.

Licensee: CBS Broadcasting Inc., 2000 K St. NW, Suite 725, Washington, DC 20006.

Studio: 1181 E. Mason St., Green Bay, Wi 54301.

Mailing Address: Box 19055, Green Bay, WI 54307-9055.

Phone: 920-437-5411. Fax: 920-437-4576.

E-mall: wfrv@wfrv.cbs.com
Web Site: http://www.wfrv.com

Technical Facilities: Channel No. 3 (60-66 MHz). Authorized power: 100-kw visual,

20-kw aural. Antenna: 1191-ft above av. terrain, 1201-ft. above ground.

Latitude Longitude 46°

08' 56'

Transmitter: 4.3-mi. S of Trenary.

Digital Facilities: Channel No. 48 (674-680 MHz). Power: 989-kw max. visual.

Antenna: 1073-ft above av. terrain, 1098-ft. above ground

Latitude Longitude 46° 86°

08' 56' 05" 55"

55

FCC Digital File Number: BPCDT-19991025ACN, Granted: April 28, 2000.

Note: Latitude and longitude coordinates shown are based on the North American Datum of 1927 (NAD 27) as currently required by the Mass Media Bureau of the FCC.

News Services: UPI, AP.

Ownership: Viacom Inc. (Group Owner).

Began Operation: October 7, 1969.

Represented (sales): TeleRep Inc.

Personnel:

R. Perry Kidder, General Manager & Station Manager.

Jackie Stewart, General Sales Manager.

Kit Overlock, Local Sales Manager.

H. Lee Hitter, News Director.

Dale Mitchell, Director of Operations, Marketing & Engineering

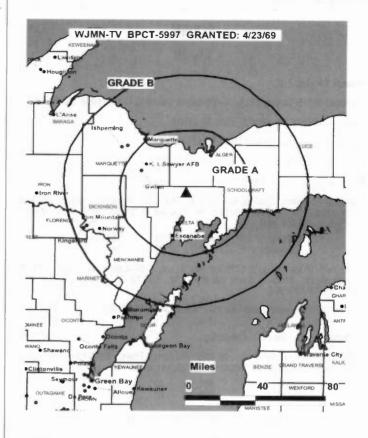
David Stewart, Business Manager.

Joy Schabow, Program Director.

Gretchen Mattingly, Production Manager.

Jill Harkoff, Traffic Manager.

Rates: On request.



© 2005 Warren Communications News

City of License: Escanaba. Station DMA: Marquette, Ml. Rank: 180.

Cable TV Households	Non-cable TV Households	Total TV Households
70,030 46,329	27,850 6,471	97,880 52,800 25,139
Cable TV Households	Non-cable TV Households	Total TV Households
62,900 43,138	22,260 6,007	85,160 49,145 24,003
Cable TV Households	Non-cable TV Households	Total TV Households
7,130 3,191	5,590 464	12,720 3,655 1,136
	TV Households 70,030 46,329 Cable TV Households 62,900 43,138 Cable TV Households 7,130	TV Households TV Households 70,030 27,850 46,329 6,471 Cable TV Households TV Households 62,900 22,260 43,138 6,007 Cable TV Households TV Households 7,130 5,590

^{*}Estimated station totals are sums of the Nielsen TV and Cable TV household estimates for each county in which the station registers viewing of more than 5% as per the Nielsen Survey Methods.

WSMH Ch. 66

Network Service: FOX.

Licensee: WSMH Licensee LLC, 10706 Beaver Dam Rd., Cockeysville, MD 21030.

Studio: G-3463 W. Pierson Rd., Flint, MI 48504. Mailing Address: Box 310669, Flint, MI 48531. Phone: 810-785-8866. Fax: 810-785-8963.

Web Site: http://www.wsmh.com

Technical Facilities: Channel No. 66 (782-788 MHz). Authorized power: 1170-kw max. visual, 117-kw aural. Antenna: 943-ft above av. terrain, 967-ft. above ground, 1577-ft. above sea level.

Latitude 43° 13' 18" Longitude 84° 03' 14"

Requests CP for change to 1750-kw max. visual, 1187-ft above av. terrain, 1207-ft. above ground, 1815-ft. above sea level; lat. 43° 13' 31", long. 84° 004' 33", BPCT-20040312AAM.

Holds CP for change to 5000-kw max. visual; BPCT-950629KJ.

Transmitter: 7114 Gary Rd., Chesaning

Digital Facilitles: Channel No. 16 (482-488 MHz). Power: 1000-kw max. vlsual. Antenna: 942-ft above av. terrain, 968-ft, above ground.

Latitude 43° 13' 18' Longitude 84° 03' 14'

FCC Digital File Number: BPCDT-19991028ACK. (pending)

Note: Latitude and longitude coordinates shown are based on the North American Datum of 1927 (NAD 27) as currently required by the Mass Media Bureau of the FCC.

Satellite Earth Stations: Transmitter Harris; Scientific-Atlanta, 4.6-meter; DH Satellite, 5-meter; Agile Omni receivers.

Ownership: Sinclair Broadcast Group Inc. (Group Owner).

Began Operation: April 8, 1985. Sale to Gerald J. Robinson by Flint Family TV Inc., et al., approved by FCC April 21, 1986. Sale to present owner by Gerald J. Robinson approved by FCC November 9, 1995.

Represented (sales): Millennium Sales & Marketing.

Represented (legal): Shaw Pittman.

Represented (engineering): Sterling Communications Inc.

Personnel:

Paul Donohue, General Manager.

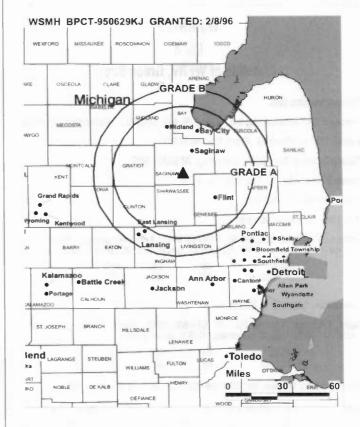
Preston Hards, Local Sales Manager.

Jeanette Reynolds, Program Manager.

Jennifer Gurrin, Promotions Manager.

Gregg Hall, Production Manager.

John D. Grover, Chief Engineer.



© 2005 Warren Communications News

Cable

Total

Non-cable

Highest 30 Sec. Rate: \$8000.

GrandTotal

City of License: Flint. Station DMA: Flint-Saginaw-Bay City, MI. Rank: 65.

Grangrotal	TV Households	TV Households	TV Households
Estimated Station Totals * Average Weekly Circulation (2004) Average Daily Circulation (2004)	340,880 162,886	187,360 61,957	528,240 224,843 81,077
Station DMA Total	Cable TV Households	Non-cable TV Households	Total TV Households
Estimated Station Totals * Average Weekly Circulation (2004) Average Daily Circulation (2004)	313,610 154,615	155,200 58,204	468,810 212,819 78,077
Other DMA Total	Cable TV Households	Non-cable TV Households	Total TV Households
Estimated Station Totals * Average Weekly Circulation (2004) Average Daily Circulation (2004)	27,270 8,271	32,160 3,753	59,430 12,024 3,000

^{*}Estimated station totals are sums of the Nielsen TV and Cable TV household estimates for each county in which the station registers viewing of more than 5% as per the Nielsen Survey Methods.

Michigan — Flint-Saginaw-Bay City

Ch. 36

Network Service: ABC.

Licensee: Filnt License Subsidiary Corp., 2302 Lapeer Rd., Flint, MI 48503.

Studio: 2302 Lapeer Rd., Flint, MI 48503.

Mailing Address: 2302 Lapeer Rd., Flint, MI 48503. Phone: 810-233-3130. Fax: 810-257-2812.

E-mail: brysont@abc.com; abc12news@abc.com

Web Site: http://www.abc12.com

Technical Facilities: Channel No. 36 (602-608 MHz). Authorized power: 1000-kw max. visual. Antenna: 866-ft above av. terrain, 892-ft. above ground.

Latitude Longitude 430 84° 13' 03'

32"

Note: Latitude and longitude coordinates shown are based on the North American Datum of 1927 (NAD 27) as currently required by the Mass Media Bureau of the FCC.

Ownership: Disney Enterprises Inc. (Group Owner).

Began Operation: Station operating; no on-air date

Personnel:

Thomas Bryson, President & General Manager.

Dan Aube, Vice President & General Sales Manager.

Cheri Foss, Local Sales Manager.

Ray Scott, National Sales Manager.

Jim Bleicher, News Director.

Skip Orvis, Engineering Director.

Diane Parker, Business Manager.

Sara Jo Gallock, Program Director.

Nicole Hendrlx, Marketing Directing.

Richard Roffman, Production Manager.

Shirley Sillman, Traffic Manager.

City of License: Flint. Station DMA: Flint-Saginaw-Bay City, MI. Rank: 65.

WJRT-TV Ch. 12

Network Service: ABC.

Licensee: Flint License Subsidiary, 77 W. 66th St., 16th Floor, New York, NY 10023.

Studio: 2302 Lapeer Rd., Flint, MI 48503.

Mailing Address: 2302 Lapeer Rd., Flint, MI 48503.

Phone: 810-233-3130. Fax: 810-257-2812.

E-mail: brysont@abc.com

Web Site: http://www.abc12.com

Technical Facilities: Channel No. 12 (204-210 MHz). Authorized power: 316-kw visual, 34.76-kw aural. Antenna: 940-ft above av. terrain, 999-ft. above ground, 1571-ft. above sea level.

1 -4'4 4

Latitude 43° 13' 49' Longitude 84° 03' 32'

Transmitter: 7401 W. Burt Rd., Chesaning.

Digital Facilities: Channel No. 36 (602-608 MHz). Power: 1000-kw max. visual.

Antenna: 866-ft above av. terrain, 892-ft. above ground.

Latitude 43° 13' Longitude 84° 03'

FCC Digital File Number: BPCDT-19991101ACO. Granted: August 10, 2001

Note: Latitude and longitude coordinates shown are based on the North American Datum of 1927 (NAD 27) as currently required by the Mass Media Bureau of the FCC.

Multichannel TV Sound: Stereo only.

Satellite Earth Stations: Transmitter Harris; Vertex, 4.6-meter Ku-band; Vertex, 6.1-meter C-band; Andrew, 7.3-meter KC-band; Standard Communications receivers.

SNG Mobile Dish: Vertex, 2.4-meter Ku-band

News Service: AP

Ownership: Disney Enterprises Inc. (Group Owner).

Began Operation: October 12, 1958. Sale to present owner by Capital Cities/ABC Inc. approved by FCC February 8, 1996. Sale to Capital Cities/ABC Inc. by Media/Communications Partners, et al., approved by FCC July 26, 1995 (Television Digest, Vol. 34:41). Sale to Media/Communications Partners, et al., by SJL Broadcast Management approved by FCC April 30, 1992. Sale to SJL Broadcast Management by Knight-Ridder Broadcasting approved by FCC June 8, 1989 (Vol. 29:13). Sale to Knight-Ridder Broadcasting by Poole Broadcasting approved by FCC December 12, 1978 (Vol. 17:26). Poole acquired station when Goodwill Stations Inc. sold all its other properties to Capital Cities Broadcasting Corp.; approved by FCC July 29, 1964 (Vol. 4:18, 19, 31).

Represented (sales): ABC Television Spot Sales Inc

Personnel:

Thomas Bryson, President & General Manager.

Dan Aube, Vice President & General Sales Manager

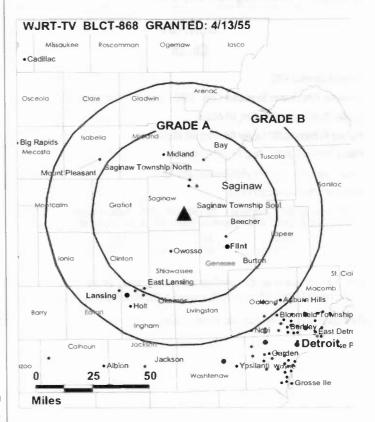
Ray Scott, National Sales Manager.

James Bleicher, News Director.

Skip Orvis, Engineering Director.

Cheri Foss, Local Sales Manager.

Diane Parker, Business Manager.



© 2005 Warren Communications News

Sara Jo Gallock, Program Director.

Nicole Hendrix, Marketing Director.

Richard Roffman, Production Manager.

Shirley Sillman, Traffic Manager.

Highest 30 Sec. Rate: \$1200.

City of License: Flint. Station DMA: Flint-Saginaw-Bay City, Ml. Rank: 65.

GrandTotal	Cable	Non-cable	Total
	TV Households	TV Households	TV Households
Estimated Station Totals * Average Weekly Circulation (2004) Average Daily Circulation (2004)	420,330 241,458	312,040 135,248	732,370 376,706 203,459
Station DMA Total	Cable	Non-cable	Total
	TV Households	TV Households	TV Households
Estimated Station Totals * Average Weekly Circulation (2004) Average Daily Circulation (2004)	313,610 215,875	160,300 107,260	473,910 323,135 180,636
Other DMA Total	Cable	Non-cable	Total
	TV Households	TV Households	TV Households
Estimated Station Totals * Average Weekly Circulation (2004) Average Daily Circulation (2004)	106,720 25,583	151,740 27,988	258,460 53,571 22,823

^{*}Estimated station totals are sums of the Nielsen TV and Cable TV household estimates for each county in which the station registers viewing of more than 5% as per the Nielsen Survey Methods.

WXMI Ch. 17

Network Service: FOX.

Licensee: Tribune Television Holdings Inc., 435 N. Michigan Ave., Suite 1800, Chicago, IL 60611.

Studio: 3117 Plaza Dr. NE, Grand Rapids, Mt 49525.

Mailing Address: 3117 Plaza Dr. NE, Grand Rapids, MI 49525.

Phone: 616-364-8722. Fax: 616-364-8506.

E-mail: feedback@wxmi.com
Web Site: http://www.wxmi.com

Technical Facilities: Channel No. 17 (488-494 MHz). Authorized power: 1700-kw max. visual. Antenna: 1096-ft above av. terrain, 1043-ft. above ground, 1883-ft.

above sea level.

Latitude 42° 41' 15 Longitude 85° 31' 57'

Digital Facilitles: Channel No. 19 (500-506 MHz). Power: 725-kw visual. Antenna: 1004-ft above av. terrain, 952-ft. above ground, 840-ft. above sea level.

Latitude 42° 41' 15' Longitude 85° 31' 57'

FCC Digital File Number: BPCDT-990825LD. Granted: November 06, 2002.

Note: Latitude and longitude coordinates shown are based on the North American Datum of 1927 (NAD 27) as currently required by the Mass Media Bureau of the FCC.

Satellite Earth Stations: Transmitter Harris; Harris, 4-meter KC-band; Harris, 6.1-meter C-band; Harris receivers.

SNG Mobile Dish: 2.2-meter Ku-band.

Ownership: Tribune Broadcasting Co. (Group Owner).

Began Operation: March 18, 1982.

Represented (sales): Harrington, Righter & Parsons Inc.

Represented (legal): Sidley & Austin.

Personnel:

Patricia Hamilton, Vice President & General Manager.

Pennie Westers, Advertising, Promotion & Creative Services Director.

Mark Miller, Production Services Director.

Ann Ball, Research Coordinator.

Bonnie Hunter, Administrative Operations Director.

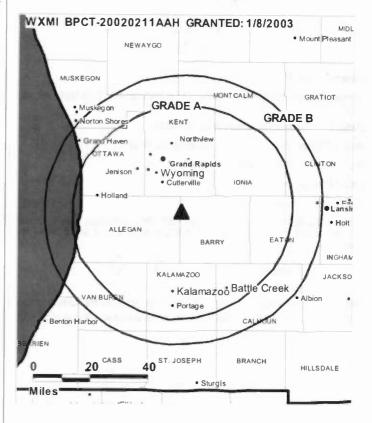
Jeff Cartwright, Sales Director.

Shelly Bohr, Local Sales Manager.

Tim Dye, News Director.

Dale Scholten, Engineering Director.

Highest 30 Sec. Rate: \$5000.



© 2005 Warren Communications News

Cable

Non-cable

7,435

Total

13.161

3.811

City of License: Grand Rapids.

Average Weekly Circulation (2004)

Average Daily Circulation (2004)

GrandTotal

Station DMA: Grand Rapids-Kalamazoo-Battle Creek, Ml. Rank: 38.

Circulation © 2004 Nielsen. Coverage based on Nielsen study.

	TV Households	TV Households	TV Households
Estimated Station Totals * Average Weekly Circulation (2004) Average Daily Circulation (2004)	516,080 256,566	344,680 155,609	860,760 412,175 168,435
Station OMA Total	Cable TV Households	Non-cable TV Households	Total TV Households
Estimated Station Totals * Average Weekly Circulation (2004) Average Daily Circulation (2004)	436,990 250,840	287,300 148,174	724,290 399,014 164,624
Other OMA Total	Cable TV Households	Non-cable TV Households	Total TV Households
Estimated Station Totals *	79,090	57,380	136,470

^{*}Estimated station totals are sums of the Nielsen TV and Cable TV household estimates for each county in which the station registers viewing of more than 5% as per the Nielsen Survey Methods.

5,726

Michigan — Grand Rapids

WXMI-DT Ch. 19

Network Service: FOX.

Licensee: Tribune Television Holdings Inc., 435 N. Michigan Ave., Suite 1800, Chicago,

IL 60611

Studio: 3117 Plaza Dr. NE, Grand Rapids, MI 49525.

Mailing Address: 3117 Plaza Dr. NE, Grand Rapids, MI 49525.

Phone: 616-364-8722. Fax: 616-364-8506.

E-mail: feedback@wxmi.com Web Site: http://www.wxmi.com

Technical Facilities: Channel No. 19 (500-506 MHz). Authorized power: 725-kw visual. Antenna: 1004-ft above av. terrain, 952-ft. above ground, 840-ft. above sea

level.

Latitude 42° 41' 15 Longitude 85° 31' 57

Note: Latitude and longitude coordinates shown are based on the North American Datum of 1927 (NAD 27) as currently required by the Mass Media Bureau of the FCC. Ownership: Tribune Broadcasting Co. (Group Owner).

Began Operation: August 20, 2002. Standard Definition. Operating under Special Temporary Authority at 70-kw max. visual.

Personnel:

Patricia Hamilton, Vice President & General Manager.

Pennie Westers, Advertising, Promotion & Creative Services Director.

Ann Ball, Research Coordinator.

Bonnie Hunter, Administrative Operations Director.

Jeff Cartwright, Sales Director.

Shelly Bohr, Local Sales Manager.

Tim Dye, News Director.

Dale Scholten, Engineering Director.

City of License: Grand Rapids.

Station DMA: Grand Rapids-Kalamazoo-Battle Creek, Ml. Rank: 38.

Michigan — Grand Rapids

WZZM-DT

Ch. 39

Network Service: ABC.

Grantee: Combined Communications Corp. of Oklahoma Inc., 645 Three Mile Rd. NW,

Grand Rapids, MI 49544.

Studio: 645 Three Mile Rd. NW, Grand Rapids, MI 49544.

Mailing Address: Box Z, Grand Rapids, MI 49544.

Phone: 616-785-1313. Fax: 616-785-1301.

E-mail: comments@wzzm13.com
Web Site: http://www.wzzm13.com

Technical Facilities: Channel No. 39 (320-626 MHz). Authorized power: 1000-kw max. visual. Antenna: 1002-ft above av. terrain, 963-ft. above ground, 1748-ft.

above sea level.

Latitude 43° 18' 35" Longitude 85° 54' 45" Note: Latitude and longitude coordinates shown are based on the North American Datum of 1927 (NAD 27) as currently required by the Mass Media Bureau of the FCC.

Ownership: Gannett Broadcasting Group (Group Owner).

Began Operation: June 12, 2002. Standard Definition. Operating under Special Temporary Authority at 500-kw max. visual.

Represented (sales): Blair Television.

Personnel:

Janet Mason, President & General Manager.

Chuck Mikowski, Chief Engineer.

Tim Slegel, National Sales Manager.

Cheryl Grant, News Director.

City of License: Grand Rapids.

Station DMA: Grand Rapids-Kalamazoo-Battle Creek, Ml. Rank: 38.

WZZM-TV Ch. 13

Network Service: ABC.

Licensee: Combined Communications Corp. of Oklahoma Inc., 1100 Wilson Blvd.,

Arlington, VA 22234.

Studio: 645 3 Mile Rd. NW, Grand Rapids, MI 49544 Mailing Address: Box Z, Grand Rapids, MI 49501.

Phone: 616-785-1313. Fax: 616-785-1301.

E-mail: management@wzzm13.com Web Site: http://www.wzzm13.com

Technical Facilities: Channel No. 13 (210-216 MHz). Authorized power: 257-kw visual. Antenna: 1064-ft above av. terrain, 1025-ft. above ground, 1810-ft. above

sea level.

Latitude 43° 18' 35" Longitude 85° 54' 45"

Digital Facilities: Channel No. 39 (320-626 MHz), Power; 1000-kw max. visual. Antenna: 1002-ft above av. terrain, 963-ft. above ground, 1748-ft. above sea level.

Latitude 43° 18' 35' Longitude 85° 54' 45'

Note: Latitude and longitude coordinates shown are based on the North American Datum of 1927 (NAD 27) as currently required by the Mass Media Bureau of the FCC.

Satellite Earth Stations: Transmitter Harris; RCA, 4.5-meter Ku-band; Harris, 6.1-meter C-band; Andrew, 7.3-meter C-band; M/A-Com, Harris, Avantek receivers.

News Services: CNN Newsource, AP, ABC NewsOne.

Ownership: Gannett Broadcasting Group (Group Owner).

Began Operation: November 1, 1962. Started on interim basis with all four applicants operating on a cooperative basis. Began operation as West Michigan Telecasters Inc. on January 25, 1965. Transfer of control to Synercom Communications Corp. approved by FCC September 17, 1969. Split-off to Lewis V. Chamberlin, et al., approved by FCC December 31, 1973. Sale to Wometco Enterprises Inc. approved by FCC December 8, 1977 (Television Digest, Vol. 16:36, 17:50). Sale to KKR approved by FCC April 11, 1984 (Vol. 23:39, 52, 24:14, 16). Sale to Price Communications approved by FCC December 19, 1985. Sale to Northstar Television Group approved by FCC September 11, 1989. Sale to Argyle TelevisionHoldings II Inc. approved by FCC November 7, 1994 (Vol. 34:37, 35:2). Sale to present owner by Argyle Television approved by FCC January 27, 1997 (Vol. 36:49, 37:5, 6).

Represented (sales): Blair Television.

Represented (legal): Wiley, Rein & Fielding.

Represented (engineering): A. D. Ring PA.

Personnel:

Janet Mason, President & General Manager.

Tim Siegel, National Sales Manager.

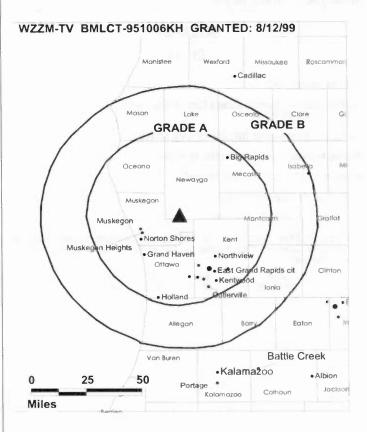
Cheryl Grant, News Director.

Chuck Mlkowski, Vice President & Director of Technology.

Jay Lowe, Production Manager.

Karen Kriscunas, Business Manager.

Chuck Mikowski, Chief Engineer



© 2005 Warren Communications News

Rates: On request.

City of License: Grand Rapids.

Station DMA: Grand Rapids-Kalamazoo-Battle Creek, MI. Rank: 38.

GrandTotal	Cable	Non-cable	Total
	TV Households	TV Households	TV Households
Estimated Station Totals * Average Weekly Circulation (2004) Average Daily Circulation (2004)	415,470 239,607	312,300 127,811	727,770 367,418 188,673
Station DMA Total	Cable	Non-cable	Total
	TV Households	TV Households	TV Households
Estimated Station Totals * Average Weekly Circulation (2004) Average Daily Circulation (2004)	380,030 227,692	279,520 119,046	659,550 346,738 178,875
Other DMA Total	Cable	Non-cable	Total
	TV Households	TV Households	TV Households
Estimated Station Totals * Average Weekly Circulation (2004) Average Daily Circulation (2004)	35,440 11,915	32,780 8,765	68,220 20,680 9,798

^{*}Estimated station totals are sums of the Nielsen TV and Cable TV household estimates for each county in which the station registers viewing of more than 5% as per the Nielsen Survey Methods.

WOOD-DT

Ch. 7

Network Service: NBC.

Licensee: WOOD Television License Co. LLC, 200 Crescent Court, Suite 1600, Dallas,

TX 75201

Studio: 120 College Ave. SE, Grand Rapids, MI 49503.

Mailing Address: Box B, Grand Rapids, MI 49501.

Phone: 616-456-8888. Fax: 616-456-9169.

E-mail: mlaemers@woodtv.com Web Site: http://www.woodtv.com

Technical Facilities: Channel No. 7 (174-180 MHz). Authorized power: 30-kw visual.

Antenna: 945-ft above av. terrain, 915-ft. above ground, 1739-ft. above sea level.

Latitude Longitude

42° 85° 41' 30' 14" 34"

Note: Latitude and longitude coordinates shown are based on the North American Datum of 1927 (NAD 27) as currently required by the Mass Media Bureau of the FCC.

Ownership: LIN TV Corp. (Group Owner).

Began Operation: August 1, 1999. Sale to present owner by LCH Communications Inc. approved by FCC June 23, 1999.

Represented (sales): Blair Television.

Represented (engineering): du Treil, Lundin & Rackley Inc.

Personnel:

Diane Kniowski, President & General Manager.

Craig Cole, Operations & Program Director.

Marc Elliott, General & Local Sales Manager.

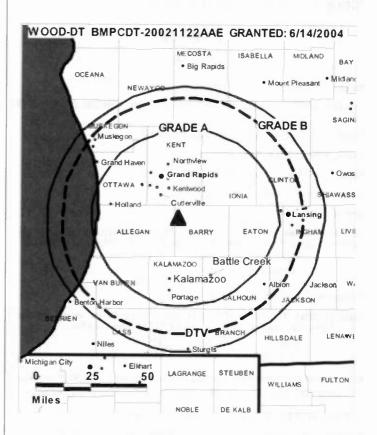
Ann Marie Young, National Sales Manager.

Patti McGettigan, News Director.

Mike Laemers, Chief Engineer.

Dan Caldwell, Business Manager.

Eva Cooper, Marketing & Development Director.



© 2005 Warren Communications News

Ethan Buete, Promotion Manager.

Gene VanTwert, Traffic Manager.

Rates: On request.

City of License: Grand Rapids.

Station DMA: Grand Rapids-Kalamazoo-Battle Creek, MI. Rank: 38.

WOOD-TV Ch. 8

Network Service: NBC.

Licensee: WOOD License Co. LLC, 4 Richmond Square, Suite 200, Providence, RI

02906

Studio: 120 College Ave. SE, Grand Rapids, MI 49503.

Mailing Address: Box B, Grand Rapids, MI 49501.

Phone: 616-456-8888. Fax: 616-456-9169.

E-mail: mlaemers@woodtv.com
Web Site: http://www.woodtv.com

Technical Facilities: Channel No. 8 (180-186 MHz). Authorized power: 316-kw visual. Antenna: 991-ft above av. terrain, 971-ft. above ground, 1791-ft. above sea level.

Latitude 42° 41' 13 Longitude 85° 30' 35

Transmitter: 2.5-mi. SW of Middleville.

Digital Facilities: Channel No. 7 (174-180 MHz). Power: 30-kw visual. Antenna: 945-ft above av. terrain, 915-ft. above ground, 1739-ft. above sea level.

Latitude 42° 41' 14 Longitude 85° 30' 34

Note: Latitude and longitude coordinates shown are based on the North American Datum of 1927 (NAD 27) as currently required by the Mass Media Bureau of the FCC.

Multichannel TV Sound: Stereo and separate audio program.

Satellite Earth Stations: Transmitter Harris; Harris, 3-meter Ku-band; Harris, 6-meter Ku-band; Harris, 6-meter C-band; Harris receivers.

News Services: NBC News Channel, Michigan News Exchange, Conus, AP.

LMA: Local marketing agreement with WOTV (A), Battle Creek-Grand Rapids.

Ownership: LIN TV Corp. (Group Owner).

Began Operation: August 15, 1949. Sale to present owner by LCH Communications Inc. approved by FCC June 23, 1999 (Television Digest, 37:33; 38:2). Follow-up sale of LIN to Chancellor Media Corp. cancelled (Vol. 38:28; 39:12). Sale to LCH Communications Inc. by Time Inc. approved by FCC February 10, 1983 (Vol. 22:46). Sale to Time-Life by H. M. Bitner interests approved by FCC April 17, 1957 (Vol. 12:50, 51; 13:16). Bitner group's purchase of station, then called WLAV-TV, from Leonard A. Versluis approved by FCC September 1951 (Vol. 7:19, 38).

Represented (sales): Blair Television.

Represented (legal): Covington & Burling.

Represented (engineering): Jansky & Bailey.

Personnel:

Diane Kniowski, President & General Manager.

Craig Cole, Operations & Program Director.

Marc Elliott, General & Local Sales Manager.

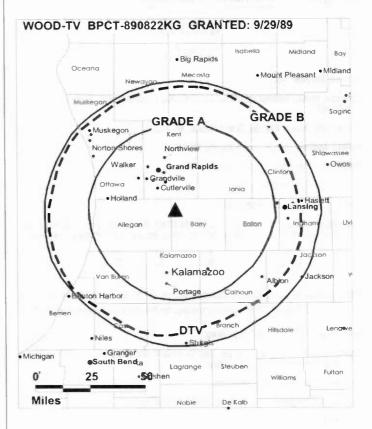
Ann Marie Young, National Sales Manager.

Patti McGettigan, News Director.

Mike Laemers, Engineering Director.

Dan Caldwell, Business Manager.

Eva Cooper, Marketing & Development Director.



© 2005 Warren Communications News

Ethan Buete, Promotion Manager.

Gene Vantwert, Traffic Manager.

Highest 30 Sec. Rate: \$6000 City of License: Grand Rapids.

Average Weekly Circulation (2004)

Average Daily Circulation (2004)

Station DMA: Grand Rapids-Kalamazoo-Battle Creek, Ml. Rank: 38.

Circulation © 2004 Nielsen. Coverage based on Nielsen study.

GrandTotal	Cable	Non-cable	Total
	TV Households	TV Households	TV Households
Estimated Station Totals * Average Weekly Circulation (2004) Average Dally Circulation (2004)	617,630 357,289	381,840 206,389	999,470 563,678 301,378
Station DMA Total	Cable	Non-cable	Total
	TV Households	TV Households	TV Households
Estimated Station Totals * Average Weekly Circulation (2004) Average Daily Circulation (2004)	436,990 329,465	287,300 194,082	724,290 523,547 287,413
Other DMA Total	Cable	Non-cable	Total
	TV Households	TV Households	TV Households
Estimated Station Totals *	180.640	94.540	275.180

^{*}Estimated station totals are sums of the Nielsen TV and Cable TV household estimates for each county in which the station registers viewing of more than 5% as per the Nielsen Survey Methods.

27,824

12,307

40,131

13.965

WWMT Ch. 3

Network Service: CBS.

Licensee: Freedom Broadcasting of Michigan Licensee LLC, 590 W. Maple St.,

Kalamazoo, MI 49008

Studio: 590 W. Maple St., Kalamazoo, MI 49008.

Mailing Address: 590 W. Maple St., Kalamazoo, MI 49008

Phone: 269-388-3333; 800-875-3333. Fax: 269-388-8228.

Web Site: http://www.wwmt.com/

Technical Facilities: Channel No. 3 (60-66 MHz). Authorized power: 100-kw visual, 20-kw aural. Antenna: 1000-ft above av. terrain, 1130-ft. above ground, 1900-ft. above sea level.

42° 37' 56" 85° 32' 16" Latitude Longitude

Transmitter: 0.25-mi. E of Bradley & Patterson Rds., Yankee Springs area.

Digital Facilities: Channel No. 2 (54-60 MHz), Power: 10-kw visual, Antenna: 1001-ft above av. terrain, 1043-ft. above ground, 770-ft. above sea level

Latitude Longitude

FCC Digital File Number: BPCDT-990729KE. Granted: May 09, 2001

Note: Latitude and longitude coordinates shown are based on the North American Datum of 1927 (NAD 27) as currently required by the Mass Media Bureau of the FCC.

News Services: CBS Newspath, AP

Ownership: Freedom Communications Holdings Inc. (Group Owner).

Began Operation: June 1, 1950. Sale to Gillett Broadcasting by Fetzer TV Corp. approved by FCC October 29, 1985. Transfer to Busse Broadcasting Corp. approved by FCC July 31, 1987. Sale to Grante Broadcasting Corp. by Busse Broadcasting Copy. Broadcasting Copy. Busse Broadca Corp. approved by FCC April 6, 1995 (Television Digest, Vol. 35:2, 18, 23). Sale to Freedom Broadcasting Inc. by Granite Broadcasting Corp. approved by FCC June 22, 1998 (Vol. 38:30). Sale to present owner by Freedom Broadcasting Inc. approved by FCC April 1,2004

Represented (sales): TeleRep Inc.

Represented (legal): Latham & Watkins.

Personnel:

Tom Long, Vice President & General Manager.

James Y. Wagner, General Sales Manager.

Shawn Ferenc, National Sales Manager.

Margie Pandela, Human Resources Manager.

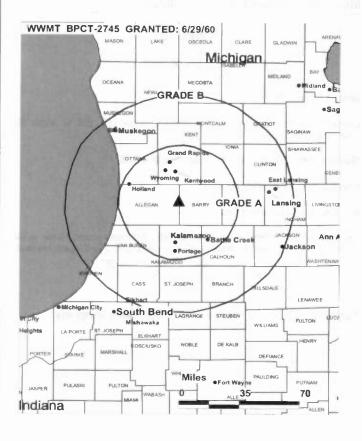
Nancy Kern, Program Manager.

James Steffey, Chief Engineer.

Jeannene Evans, Controller.

Jeff Watts, Broadcast Services Manager.

Rates: On request.



© 2005 Warren Communications News

City of License: Kalamazoo.

Station DMA: Grand Rapids-Kalamazoo-Battle Creek, Ml. Rank: 38.

GrandTotal	Cable	Non-cable	Total
	TV Households	TV Households	TV Households
EstImated Station Totals * Average Weekly Circulation (2004) Average Daily Circulation (2004)	654,560 350,266	340,340 166,959	994,900 517,225 269,908
Station DMA Total	Cable	Non-cable	Total
	TV Households	TV Households	TV Households
Estimated Station Totals * Average Weekly Circulation (2004) Average Daily Circulation (2004)	436,990 323,721	287,300 162,210	724,290 485,931 259,472
Other DMA Total	Cable	Non-cable	Total
	TV Households	TV Households	TV Households
Estimated Station Totals * Average Weekly Circulation (2004) Average Daily Circulation (2004)	217,570 26,545	53,040 4,749	270,610 31,294 10,436

^{*}Estimated station totals are sums of the Nielsen TV and Cable TV household estimates for each county in which the station registers viewing of more than 5% as per the Nielsen Survey Methods

Michigan — Grand Rapids-Kalamazoo

WWMT-DT

Ch. 2

Network Service: CBS.

Licensee: Freedom Broadcasting of Michigan Licensee LLC, 590 W. Maple St., Kalamazoo, MI 49008.

Mailing Address: 590 W. Maple St., Kalamazoo, MI 49008.

Phone: 616-637-2200; 616-385-3333.

Web Site: http://www.wmmt.com

Technical Facilities: Channel No. 2 (54-60 MHz). Authorized power: 10-kw visual. Antenna: 1001-ft above av. terrain, 1043-ft. above ground, 770-ft. above sea level.

Latitude Longitude

37' 32'

56" 16"

Transmitter: 0.25-ml. E. of Bradley & Patterson Rds., Yankee Springs area.

Note: Latitude and longitude coordinates shown are based on the North American Datum of 1927 (NAD 27) as currently required by the Mass Media Bureau of the FCC.

News Services: CNN Newsource, CBS Newspath.

Ownership: Freedom Communications Holdings Inc. (Group Owner).

Began Operation: May 1, 2002. Station operating.

Represented (legal): Latham & Watkins.

Represented (sales): TeleRep Inc.

Personnel:

Tom Long, Vice President & General Manager.

Jim Steffey, Chief Engineer.

James Y. Wagner, General Sales Manager.

Shawn Ferenc, National Sales Manager.

City of License: Kalamazoo.

Station DMA: Grand Rapids-Kalamazoo-Battle Creek, Ml. Rank: 38.

Michigan — Iron Mountain-Marquette

WDHS

Ch. 8

Network Service: IND.

Licensee: W. Russell Withers Jr., 1500 E. B St., Iron Mountain, MI 49801

Studio: 1500 E. B St., Iron Mountain, MI 49801.

Mailing Address: Box 1508, Mount Vemon, IL 62864.

Phone: 906-776-8888; 618-242-3500. Fax: 906-776-8888.

Technical Facilities: Channel No. 8 (180-186 MHz). Authorized power: 29.6-kw visual. Antenna: 623-ft above av. terrain, 160-ft. above ground, 1686-ft. above sea level.

Latitude 45° 49' 10" Longitude 88° 02' 35"

Holds CP for change to 316-kw visual, 561-ft above av. terrain, 161-ft. above ground, 1686-ft. above sea level; transmitter to 1500 E. B St., Millie Hill. BPCT-960711KL.

Transmitter: Millie Hill, Iron Mountain.

Digital Facilities: Channel No. 22 (518-524 MHz), Power: 37-kw max. visual. Antenna: 561-ft above av. terrain, 161-ft. above ground.

Latitude 45° 49' 10 Longitude 88° 02' 35

FCC Digital File Number: BPCDT-19991029AGA. Granted: June 15, 2000.


Note: Latitude and longitude coordinates shown are based on the North American Datum of 1927 (NAD 27) as currently required by the Mass Media Bureau of the FCC.

Ownership: W. Russell Withers Jr. (Group Owner).

Began Operation: October 19, 1994. Sale to Fant Broadcasting by Danny Hood Evangelistic Assn. approved by FCC November 13, 1995 but not consummated. Sale to present owner by Danny Hood Evangelistic Assn. approved by FCC October 30, 1996. Sale to MICI Inc. (Mario Iacobelli) approved by FCC April 25, 1997 but never consummated.

Represented (legal): Dennis J. Kelly.

Personnel:



© 2005 Warren Communications News

Sue Quadrani, Station Manager.

Rates: On request,

City of License: Iron Mountain. Station DMA: Marquette, Ml. Rank: 180.

WBUP Ch. 10

Network Service: ABC.

Licensee: Lake Superior Community Broadcasting Corp., 1390 Bagley St., Alpena, MI 49707.

Studio: 2025 U.S. 41 W, Marquette, MI 49855.

Mailing Address: 2025 U.S. 41 W, Marquette, MI 49855.

Phone: 906-225-5700. Fax: 906-225-5998.

E-mail: wbkp@wbkp.com

Web Site: http://www.abcnews10.com

Technical Facilities: Channel No. 10 (192-198 MHz). Authorized power: 133-kw visual. Antenna: 344-ft above av. terrain, 310-ft. above ground, 1810-ft. above sea level.

> 46° Latitude Longitude

Transmitter: 18.6-mi. SSW of Ishpeming.

Note: Latitude and longitude coordinates shown are based on the North American Datum of 1927 (NAD 27) as currently required by the Mass Media Bureau of the FCC.

News Services: ABC NewsOne, AP

Ownership: Lake Superior Community Broadcasting Corp. (Group Owner)

Began Operation: January 15, 2003. Sale to present owner by Scanlan Television Corp. approved by FCC January 15, 2004.

Represented (engineering): du Treil, Lundin & Rackley Inc.

Personnel:

Curt Smith, General Manager & Program Director.

Dean Laitinen, Station & Operations Manager

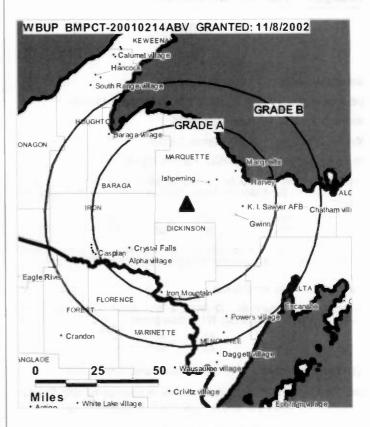
Lucia Shylak, Local Sales Manager.

Gary Langley, Chief Engineer.

Ken Baynard, Promotion & Production Manager.

Justine Marshall, Traffic Manager.

City of License: Ishpeming. Station DMA: Marquette, Ml. Rank: 180.



© 2005 Warren Communications News

Circulation © 2004 Nielsen. Coverage based on Nielsen study

Estimated Station Totals *

Average Weekly Circulation (2004)

Average Daily Circulation (2004)

GrandTotal	Cable	Non-cable	Total
	TV Households	TV Households	TV Households
Estimated Station Totals * Average Weekly Circulation (2004) Average Daily Circulation (2004)	12,830 1,506	18,160 1,973	30,990 3,479 839
Station OMA Total	Cable	Non-cable	Total
	TV Households	TV Households	TV Households

12,830

1,506

18,160

1,973

30,990

3,479

839

^{*}Estimated station totals are sums of the Nielsen TV and Cable TV household estimates for each county in which the station registers viewing of more than 5% as per the Nielsen Survey Methods.

WHTV

Ch. 18

Network Service: UPN.

Licensee: Spartan TV LLC, 5815 S. Pennsylvania Ave., Lansing, MI 48911.

Studio: 5815 S. Pennsylvania Ave., Lansing, MI 48911 false.

Mailing Address: 5815 S. Pennsylvania Ave., Lansing, MI 48911.

Phone: 517-393-9488. Fax: 517-393-9499.

E-mail: lori@upn18.com

Web Site: http://www.upn18.com

Technical Facilities: Channel No. 18 (494-500 MHz). Authorized power: 200-kw max. vlsual. Antenna: 899-ft above av. terrain, 903-ft. above ground, 1842-ft. above sea level.

Latitude 42° 25' 13" Longitude 84° 31' 25"

Transmitter: 120 W. Michigan Ave

Digital Facilities: Channel No. 34 (590-596 MHz). Power: 130-kw max. visual. Antenna: 174-ft above av. terrain, 208-ft. above ground, 1147-ft. above sea level.

Latitude 42° 14' 52' Longitude 84° 24' 24'

FCC Digital File Number: BMPCDT-20000501AEL. (pending).

Note: Latitude and longitude coordinates shown are based on the North American Datum of 1927 (NAD 27) as currently required by the Mass Media Bureau of the FCC.

Ownership: Donald Wilson (Group Owner); Venture Technologies Group LLC (Group Owner); Frank Washington (Group Owner).

Began Operation: July 1, 1999.

Personnel:

Lori Harper, Station Manager & Program Director.


Susan Angel, Local Sales Manager.

Shanna Machosek, National Sales Manager.

Mike Winsky, Chief Engineer.

Rates: On request.

City of License: Jackson. Station DMA: Lansing, Ml. Rank: 110.



© 2005 Warren Communications News

GrandTotal	Cable	Non-cable	Total
	TV Households	TV Households	TV Households
Estimated Statlon Totals * Average Weekly Circulation (2004) Average Dally Circulation (2004)	155,460 32,592	90,390 13,771	245,850 46,363 12,957

Station DMA Total	Cable	Non-cable	Total
	TV Households	TV Households	TV Households
Estimated Station Totals * Average Weekly Circulation (2004) Average Daily Circulation (2004)	155,460 32,592	76,220 12,836	231,680 45,428 12,688

Other DMA Total	Cable TV Households	Non-cable TV Households	Total TV Households
Estimated Station Totals *	0	14,170	14,170
Average Weekly Circulation (2004) Average Daily Circulation (2004)	Ó	935	935 269

^{*}Estimated station totals are sums of the Nielsen TV and Cable TV household estimates for each county in which the station registers viewing of more than 5% as per the Nielsen Survey Methods.

WLLA Ch. 64

Network Service: WBN.

Licensee: Christian Faith Broadcast Inc., 3809 Maple Ave., Box 247, Castalia, OH

44824.

Studio: 7048 Kilgore Rd., Kalamazoo, MI 49001.

Malling Address: Box 3157, Kalamazoo, MI 49003.

Phone: 269-345-6421. Fax: 269-345-5665.

E-mail: wggn@lrbcg.com Web Site: http://www.wlla.com

Technical Facilities: Channel No. 64 (770-776 MHz). Authorized power: 5000-kw max. visual. Antenna: 1086-ft above av. terraln, 1066-ft. above ground, 1939-ft.

above sea level.

Latitude 42° 33' 52" Longitude 85° 27' 31"

Transmitter: 1870-ft. N of Keller Rd. & 1804-ft. W of Norris Rd.

Digital Facilities: Channel No. 45 (656-662 MHz). Power: 51.3-kw max. visual.

Antenna: 984-ft above av. terrain, 965-ft. above ground.

Latitude 42° 33' 52 Longitude 85° 27' 31

FCC Digital File Number: BPCDT-19991108AAD. (pending).

Note: Latitude and longitude coordinates shown are based on the North American Datum of 1927 (NAD 27) as currently required by the Mass Media Bureau of the FCC.

Ownership: Christian Faith Broadcast Inc. (Group Owner).

Began Operation: June 30, 1987.

Represented (engineering): Smith Electronics.

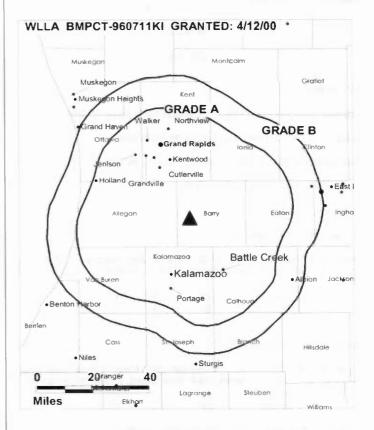
Personnel:

Richard Hawkins, General Manager & Business Manager.

Kelly Popplewell, Local Sales Manager & Promotion Director.

Rusty Yost, Chief Engineer.

Barbara Hawkins, Program Director.



© 2005 Warren Communications News

Deloris Watts, Traffic Manager.

Highest 30 Sec. Rate: \$65. City of License: Kalamazoo.

Station DMA: Grand Rapids-Kalarnazoo-Battle Creek, Ml. Rank: 38.

WLAJ Ch. 53

Network Service: ABC.

Licensee: Freedom Broadcasting of Michigan Licensee LLC, 590 W. Maple St., Kalamazoo, MI 49008.

Studio: 5815 S. Pennsylvania Ave., Lansing, MI 48911.

Mailing Address: 5815 S. Pennsylvania Ave., Lansing, MI 48911

Phone: 517-394-5300. Fax: 517-887-0077.

E-mail: susana@wlaj.com

Web Site: http://www.abc53.com

Technical Facilities: Authorized power: 1410-kw max. visual. Antenna: 984-ft above av. terrain, 991-ft. above ground, 1932-ft. above sea level.

Latitude 42° 25' 13' Longitude 84° 31' 25'

Digital Facilities: Channel No. 51 (692-698 MHz). Power: 900-kw max. visual, aural. Antenna: 984-ft above av. terrain, 991-ft, above ground, 1932-ft. above sea level.

Latitude 42° 25' 13" Longitude 84° 31' 25"

FCC Digital File Number: BPCDT-19991029ABU. Granted: April 25, 2002.

Note: Latitude and longitude coordinates shown are based on the North American Datum of 1927 (NAD 27) as currently required by the Mass Media Bureau of the FCC.

Multichannel TV Sound: Stereo and separate audio program.

Satellite Earth Stations: Transmitter Harris; DH Satellite, 3.8-meter; Andrew, 4.5-meter C-band; Andrew, 7.3-meter KC-band; Andrew, 7.3-meter C-band; Standard Communications, Andrew receivers.

Ownership: Freedom Communications Holdings Inc., (Group Owner).

Began Operation: October 13, 1990. Sale to present owner by Freedom Broadcasting Inc. approved by FCC April 1, 2004.

Represented (sales): TeleRep Inc.

Represented (legal): Latham & Watkins.

Personnel:

James Wareham, Vice President & General Manager.

Susan Angel, Local Sales Manager.

Shanna Machosek, Traffic Manager & National Sales Manager.

Jim Fordyce, News & Program Director

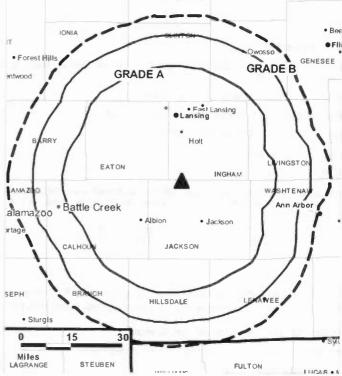
Michael Winsky, Chief Engineer

Jeannene Evans, Business Manager

Chuck Toner, Promotion & Production Manager,

Highest 30 Sec. Rate: \$2000.

WLAJ BMPCT-20030423AAX GRANTED: 7/18/2003



© 2005 Warren Communications News

City of License: Lansing. Station DMA: Lansing, Ml. Rank: 110.

GrandTotal	Cable	Non-cable	Total
	TV Households	TV Households	TV Households
Estimated Station Totals * Average Weekly Circulation (2004) Average Dally Circulation (2004)	221,530 93,360	148,150 37,490	369,680 130,850 45,087

Station DMA Total	Cable	Non-cable	Total
	TV Households	TV Households	TV Households
Estimated Station Totals * Average Weekly Circulation (2004) Average Dally Circulation (2004)	163,910 88,241	88,130 32,612	252,040 120,853 42,550

Other DMA Total	Cable	Non-cable	Total
	TV Households	TV Households	TV Households
Estimated Statlon Totals * Average Weekly Circulation (2004) Average Daily Circulation (2004)	57,620 5,119	60,020 4,878	117,640 9,997 2,537

^{*}Estimated station totals are sums of the Nielsen TV and Cable TV household estimates for each county in which the station registers viewing of more than 5% as per the Nielsen Survey Methods.

WLAJ-DT Ch. 51

Network Service: ABC

Licensee: Freedom Broadcasting of Michigan Licensee LLC, 590 W. Maple St., Kalamazoo, MI 49008.

Studio: 5815 S. Pennsylvania Ave., Lansing, MI 48911.

Malling Address: 5815 S. Pennsylvania Ave., Lansing, MI 48911.

Phone: 517-394-5300. Fax: 517-887-0077.

E-mail: susana@wlaj.com

Web Site: http://www.abc53.com

Technical Facilities: Channel No. 51 (692-698 MHz), Authorized power; 900-kw max. visual, aural. Antenna: 984-ft above av. terrain, 991-ft. above ground, 1932-ft.

above sea level.

25' 31' 13" 25" 42° Latitude 84° Longitude

Note: Latitude and longitude coordinates shown are based on the North American Datum of 1927 (NAD 27) as currently required by the Mass Media Bureau of the FCC.

News Services: CNN Newsource, AP, ABC NewsOne.

Ownership: Freedom Communications Holdings Inc. (Group Owner).

Began Operation: April 1, 2002. Represented (sales): TeleRep Inc.

Latham & Watkins.

Personnel:

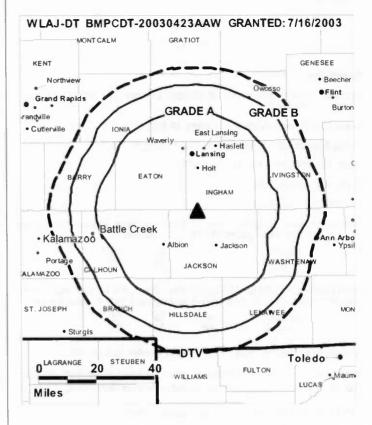
James Wareham, Vice Manager & General Manager.

Susan Angel, Local Sales Manager.

Shanna Machosek, Traffic Manager & National Sales Manager.

Jim Fordyce, News & Program Director.

Michael Winsky, Chief Englneer.



© 2005 Warren Communications News

Jeannene Evans, Business Manager.

Chuck Toner, Promotion & Production Manager.

Highest 30 Sec. Rate: \$1000.

City of License: Lansing. Station DMA: Lansing, Ml. Rank: 110.

WLNS-DT Ch. 59

Network Service: CBS.

Licensee: Young Broadcasting of Lansing Inc., 2820 E. Saginaw St., Lansing, MI 48912.

Studio: 2820 E. Saginaw St., Lansing, MI 48912.

Mailing Address: 2820 E. Saginaw St., Lansing, MI 48912.

Phone: 517-372-8282. Fax: 517-372-1507.

E-mail: gm@wlns.com

Web Site: http://www.wins.com

Technical Facilities: Channel No. 59 (740-746 MHz). Authorized power: 1000-kw max. visual. Antenna: 945-ft above av. terrain, 942-ft, above ground.

> Latitude Longitude

42° 840

19"

35

Note: Latitude and longitude coordinates shown are based on the North American Datum of 1927 (NAD 27) as currently required by the Mass Media Bureau of the FCC.

Ownership: Young Broadcasting Inc. (Group Owner).

Personnel:

Debra McDermitt, President.

Mark Arminlo, Vice President & General Manager.

Doug Powers, Station & Traffic Manager.

Tony Finelli, General Sales Manager.

Bob Serre, Local Sales Manager.

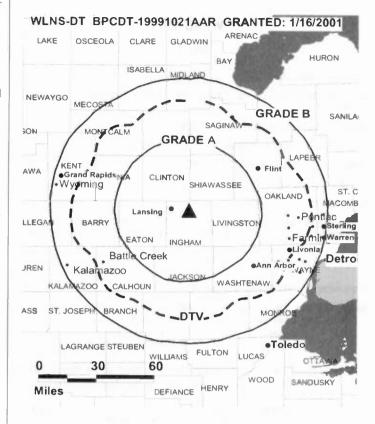
Phil Hendrix, News Director.

Cory Cummings, Chief Engineer.

Dawn Thompson, Business Manager.

Teresa Morton, Program Director.

Dan Clark, Promotion Director.



© 2005 Warren Communications News

Gene Shanahan, Operations & Production Manager.

Rates: On request.

City of License: Lansing, Station DMA: Lansing, MI, Rank: 110.

WLNS-TV Ch. 6

Network Service: CBS

Licensee: Young Broadcasting of Lanslng Inc., 2820 E. Saginaw St., Lansing, MI

48912

Studio: 2820 E. Saginaw St., Lansing, MI 48912.

Mailing Address: 2820 E. Saginaw St., Lansing, MI 48912.

Phone: 517-372-8282. Fax: 517-372-1507.

E-mail: gm@wlns.com

Web Site: http://www.wlns.com

Technical Facilities: Channel No. 6 (82-88 MHz). Authorized power: 100-kw visual Antenna: 1001-ft above av. terrain, 997-ft. above ground, 1893-ft. above sea level.

> 19" Longitude

Transmitter: E of Van Atta Rd. N of Jolly Rd.

Digital Facilities: Channel No. 59 (740-746 MHz). Power: 1000-kw max. visual Antenna: 945-ft above av. terrain, 942-ft. above ground.

> Latitude Longitude

Note: Latitude and longitude coordinates shown are based on the North American Datum of 1927 (NAD 27) as currently required by the Mass Media Bureau of the FCC.

Satellite Earth Stations: Transmitter RCA; Scientific-Atlanta, 4.6-meter C-band; Scientific-Atlanta, 7-meter C-band; Scientific-Atlanta receivers.

News Services: Sports News Satellite, CNN Newsource, AP.

Ownership: Young Broadcasting Inc. (Group Owner).

Began Operation: May 1, 1950. Sale to present owner by Backe Communications approved by FCC May 14, 1986 (Television Digest, Vol. 26:15). Sale to Backe Communications by Gross Telecasting approved by FCC April 26, 1984 (Vol. 24:12,

Represented (sales): Adam Young Inc.

Represented (legal): Wiley, Rein & Fielding

Personnel:

Debra McDermitt, President.

Mark Arminio, Vice President & General Manager.

Doug Powers, Station & Traffic Manager.

Tony Finelli, General Sales Manager.

Bob Serre, Local Sales Manager

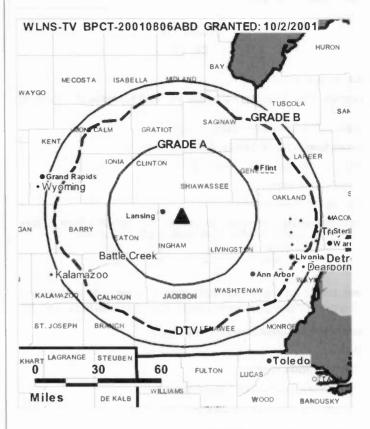
Phil Hendrix, News Director.

Cory Cummings, Chief Engineer.

Dawn Thompson, Business Manager.

Teresa Morton, Program Director.

Dan Clark, Promotion Manager.



© 2005 Warren Communications News

Gene Shanahan, Operations & Production Manager.

Highest 30 Sec. Rate: \$1000.

City of License: Lansing, Station DMA: Lansing, MI. Rank: 110.

GrandTotal	Cable TV Households	Non-cable TV Households	Total TV Households
Estimated Station Totals * Average Weekly Circulation (2004) Average Daily Circulation (2004)	290,630 147,624	261,380 89,732	552,010 237,356 120,906
Station DMA Total	Cable	Non-cable	Total

Station DMA Total	Cable	Non-cable	Total
	TV Households	TV Households	TV Households
Estimated Station Totals * Average Weekly Circulation (2004) Average Daily Circulation (2004)	163,910 118,911	88,130 53,920	252,040 172,831 93,676

Other DMA Total	Cable TV Households	Non-cable TV Households	Total TV Households
Estimated Station Totals * Average Weekly Circulation (2004) Average Daily Circulation (2004)	126,720 28,713	173,250 35,812	299,970 64,525 27,230

^{*}Estimated station totals are sums of the Nielsen TV and Cable TV household estimates for each county in which the station registers viewing of more than 5% as per the Nielsen Survey Methods

WSYM-DT Ch. 38

Network Service: FOX.

Licensee: Journal Broadcast Corp., 3355 S. Valley View Blvd., Las Vegas, NV 89102.

Mailing Address: 600 W. St. Joseph St., Suite 47, Lansing, MI 48933.

Phone: 702-876-1313.

E-mail: fox47news@fox47news.com Web Site: http://www.fox47news.com

Technical Facilities: Channel No. 38 (614-620 MHz). Authorized power: 1000-kw

max. visual. Antenna: 922-ft above av. terrain, 932-ft. above ground.

Latitude Longitude 42° 84° 28' 39' 03" 06" Note: Latitude and longitude coordinates shown are based on the North American Datum of 1927 (NAD 27) as currently required by the Mass Media Bureau of the FCC.

Ownership: Journal Communications Inc. (Group Owner).

Began Operation: Station operating under Special Temporary Authority; no on-air date

Personnel:

Judy D. Kenney, Vice President & General Manager.

Gary Baxter, General Sales Manager.

Bill B. Shipley, Operations & Program Director.

City of License: Lansing. Station DMA: Lansing, Mi. Rank: 110.

WSYM-TV Ch. 47

Network Service: FOX.

Licensee: Journal Broadcast Corp., 3355 S. Valley View Blvd., Las Vegas, NV 89102.

Studio: 600 W. St. Joseph St., Suite 47, Lansing, MI 48933.

Mailing Address: 600 W. St. Joseph St., Suite 47, Lansing, MI 48933.

Phone: 517-484-8841. Fax: 517-484-7673.

E-mail: fox47news@fox47news.com
Web Site: http://www.fox47news.com

Technical Facilities: Channel No. 47 (668-674 MHz). Authorized power: 1350-kw max. & 813-kw horizontal visual, 135-kw & 81.3-kw horizontal aural. Antenna: 1000-ft above av. terrain, 1036-ft. above ground, 1956-ft. above sea level.

Latitude Longitude 42° 84° 28' 39'

03" 06"

Transmitter: 9447 Holmes Hwy., Eaton Rapids.

Digital Facilities: Channel No. 38 (614-620 MHz). Power: 1000-kw max. visual. Antenna: 922-ft above av. terrain, 932-ft. above ground.

Latitude Longitude

42° 84° 28' 39'

03" 06"

FCC Digital File Number: BPCDT-19991101AIA. Granted: September 18, 2001.

Note: Latitude and longitude coordinates shown are based on the North American Datum of 1927 (NAD 27) as currently required by the Mass Media Bureau of the FCC.

Satellite Earth Stations: Transmitter RCA; M/A-Com, 3.2-meter C-band; Vertex, 4.6-meter Ku-band; Microdyne, 7-meter C-band; Microdyne, M/A-Com, Drake receivers.

Ownership: Journal Communications Inc. (Group Owner).

Began Operation: December 1, 1982. Sale to WTMJ Inc. by F & S Development Group approved by FCC November 9, 1984 (Television Digest, Vol. 24:34, 39). Sale to present owner by WTMJ Inc. approved by FCC December 23, 1997.

Represented (sales): Petry Television inc.

Represented (legal): Crowell & Moring LLP.

Represented (engineering): Carl E. Smith Consulting Engineers.

Personnel:

Judy D. Kenney, Vice President & General Manager.

Gary Baxter, General Sales Manager.

Bill B. Shipley, Operations & Program Director.

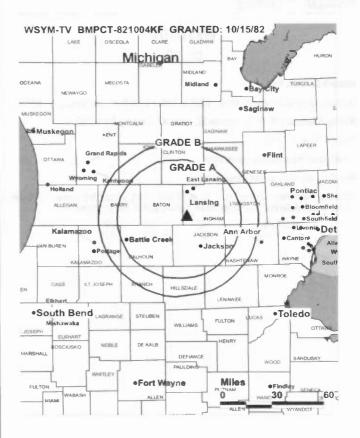
Steve Wilcox, News Director.

Kip Bohne, Promotion Director.

Bill Tessman, Chief Engineer.

Jami Anderson, Controller.

Highest 30 Sec. Rate: \$5000.



© 2005 Warren Communications News

City of License: Lansing. Station DMA: Lansing, Ml. Rank: 110.

GrandTotal	Cable	Non-cable	Total
	TV Households	TV Households	TV Households
Estimated Station Totals * Average Weekly Circulation (2004) Average Daily Circulation (2004)	244,740 98,017	178,980 52,766	423,720 150,783 55,176

Station DMA Total	Cable	Non-cable	Total
	TV Households	TV Households	TV Households
Estimated Station Totals * Average Weekly Circulation (2004) Average Daily Circulation (2004)	163,910 83,589	88,130 40,075	252,040 123,664 45,718

Other DMA Total	Cable	Non-cable	Total
	TV Households	TV Households	TV Households
Estimated Station Totals * Average Weekly Circulation (2004) Average Daily Circulation (2004)	80,830 14,428	90,850 12,691	171,680 27,119 9,458

^{*}Estimated station totals are sums of the Nielsen TV and Cable TV household estimates for each county in which the station registers viewing of more than 5% as per the Nielsen Survey Methods.

WLUC-DT Ch. 35

Network Service: NBC.

Licensee: WLUC License Subsidiary Inc., 177 U.S. 41 E, Negaunee, MI 49866.

Studio: 177 U.S. 41 E., Negaunee, MI 49866.

Branch Office: 606 Ludington, Escanaba, MI 49829.

Mailing Address: 177 U.S. 41 E, Negaunee, MI 49866.

Phone: 906-475-4161. Fax: 906-475-4824.

E-mail: tv6@wluctv6.com

Web Site: http://www.wluctv6.com

Technical Facilities: Channel No. 35 (596-602 MHz). Authorized power: 63-kw max. visual. Antenna: 843-ft above av. terrain, 820-ft. above ground, 2296-ft. above sea level.

Latitude 46° 20' 11" Longitude 87° 50' 55"

Requests CP for change to 83-kw max, visual, 860-ft above av. terrain, 840-ft. above ground, 2316-ft. above sea level; lat. 46° 20' 11", long. 87° 50' 56", BPCDT-20041021ADR.

Note: Latitude and longitude coordinates shown are based on the North American Datum of 1927 (NAD 27) as currently required by the Mass Media Bureau of the FCC.

Ownership: Raycom Media Inc. (Group Owner)

Began Operation: April 1, 2004.

Represented (legal): Covington & Burling.

Personnel:

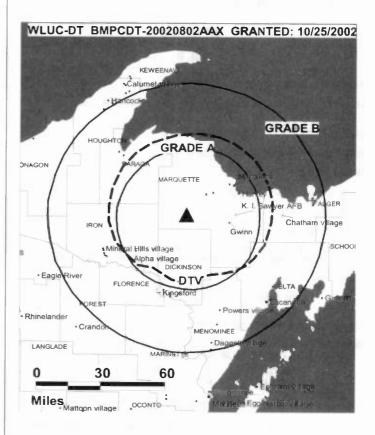
Brad Van Sluyters, Vice President & General Manager.

Rob Jamros, Local Sales Manager.

Dan Diloreto, National Sales Manager.

Brian Cabell, News Director.

Sonny Reschka, Chief Englneer & Operations Manager.



© 2005 Warren Communications News

Judy Richer, Business Manager.

Kim Parker, Program, Marketing & Promotion Director.

Jeff Collins, Production Manager.

City of License: Marquette. Station DMA: Marquette, Ml. Rank: 180.

WLUC-TV Ch. 6

Network Service: NBC

Licensee: WLUC/Raycom Media Inc., 201 Monroe St., RSA Tower, 20th Floor,

Montgomery, AL 36104.

Studio: 177 U.S. Hwy. 41 E, Negaunee, MI 49866. Branch Office: 606 Ludington, Escanaba, MI 49829

Mailing Address: 177 U.S. Hwy. 41 E. Negaunee, MI 49866.

Phone: 906-475-4161. Fax: 906-475-4824.

E-mail: tv6@wluctv6.com

Web Site: http://www.wluctv6.com

Technical Facilities: Channel No. 6 (82-88 MHz). Authorized power: 100-kw visual, 20-kw aural, Antenna: 978-ft above av. terrain, 1018-ft. above ground, 2495-ft. above sea level

> 20 Latitude 11" Longitude

Transmitter: 3-mi. W of Rte. 581, 14-mi. SW of Ishpeming.

Digital Facilities: Channel No. 35 (596-602 MHz). Power: 63-kw max. visual Antenna: 843-ft above av. terrain, 820-ft. above ground, 2296-ft. above sea level.

> Latitude Longitude

FCC Digital File Number: BPCDT-19991025AEP. Granted: October 25, 2002.

Note: Latitude and longitude coordinates shown are based on the North American Datum of 1927 (NAD 27) as currently required by the Mass Media Bureau of the FCC.

Satellite Earth Stations: Transmitter RCA; Scientific-Atlanta, 4.6-meter Kuband; Scientific-Atlanta, 4.6-meter C-band; Scientific-Atlanta, 5-meter C-band; Scientific-Atlanta, 7-meter C-band; Scientific-Atlanta receivers.

News Service: AP

Ownership: Raycom Media Inc. (Group Owner).

Began Operation: March 23, 1956. Sale to present owner by Federal Broadcasting approved by FCC September 24, 1996. Sale to Federal Broadcasting by Gillett Group approved by FCC July 17, 1987 (Television Digest, Vol. 27:20). Sale to Gillett Group by Post Corp. approved by FCC June 19, 1984. Sale to Post Corp. with WLUK-TV, Green Bay, WI by M & M Broadcasting Co. approved by FCC January 6, 1965 (Vol. 4:41; 5:2). In 1960 Lake Superior Broadcasting sold 48% interest to M & M Broadcasting for \$40,000. Sale of 52% control to M & M Broadcasting by original licensee, Lake Superior Broadcasting, approved by FCC July 8, 1959 (Vol. 15:24,

Represented (sales): Harrington, Righter & Parsons Inc.

Represented (legal): Covington & Burling.

Personnel:

Brad Van Sluyters, Vice President & General Manager

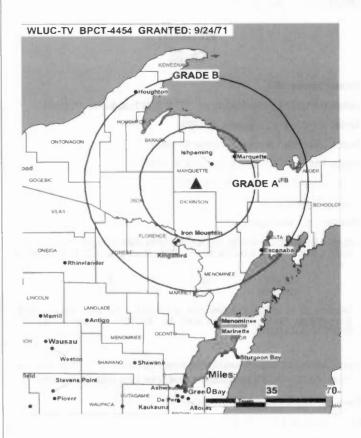
Rob Jamros, Local Sales Manager

Dan Diloreto, National Sales Manager.

Brian Cabell, News Director

Sonny Reschka, Chief Englneer & Operations Manager.

Judy Richer, Business Manager & Traffic Manager.



© 2005 Warren Communications News

Kim Parker, Promotion, Program & Marketing Director.

Jeff Collins, Production Manager.

Rates: On request.

City of License: Negaunee. Station DMA: Marquette, Ml. Rank: 180.

GrandTotal	Cable TV Households	Non-cable TV Households	Total TV Households
Estimated Station Totals * Average Weekly Circulation (2004) Average Daily Circulation (2004)	87,350 61,386	36,190 13,461	123,540 74,847 47,080
Station DMA Total	Cable	Non-cable	Total

Estimated Station Totals * 62,900 23,470 86,370 Average Weekly Circulation (2004) 53,624 11,493 65,117 Average Dally Circulation (2004) 43,772	Station DMA Total	Cable TV Households	Non-cable TV Households	Total TV Households
	Average Weekly Circulation (2004)			65,117

Other DMA Total	Cable	Non-cable	Total
	TV Households	TV Households	TV Households
Estimated Station Totals * Average Weekly Circulation (2004) Average Dally Circulation (2004)	24,450 7,762	12,720 1,968	37,170 9,730 3,308

^{*}Estimated station totals are sums of the Nielsen TV and Cable TV household estimates for each county in which the station registers viewing of more than 5% as per the Nielsen Survey Method

WMQF Ch. 19

Network Service: FOX.

Licensee: Marquette Broadcasting Inc., One Shackleford Dr., Suite 400, Little Rock, AR 72211.

Mailing Address: One Shackleford Dr., Suite 400, Little Rock, AR 72211.

Phone: 501-219-2400. Fax: 501-604-0322.

Web Site: http://www.wmqf.com

Technical Facilities: Channel No. 19 (500-506 MHz). Authorized power: 500-kw max. visual. Antenna: 814-ft above av. terrain, 499-ft. above ground, 2080-ft. above sea

level.

Latitude 46° 36' 14" Longitude 87° 37' 15"

Transmitter: 2-mi. S of Rte. 28/U.S. 41 & 3.2-ml. SW of intersection with Washington St.

Note: Latitude and longitude coordinates shown are based on the North American Datum of 1927 (NAD 27) as currently regulred by the Mass Media Bureau of the FCC.

Ownership: Equity Broadcasting Corp. (Group Owner).

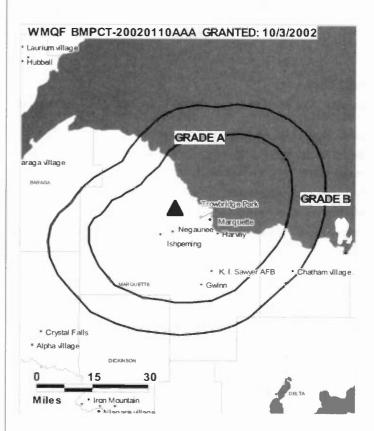
Began Operation: May 1, 2003.

Represented (engineering): du Treil, Lundin & Rackley Inc.

Personnel:

Steven SolderInger, Vice President of Operations (Little Rock office).

City of License: Marquette. Station DMA: Marquette, Ml. Rank: 180.



© 2005 Warren Communications News

Michigan — Mount Clemens-Detroit

WADL Ch. 38

Network Service: IND.

Licensee: Adell Broadcasting Corp., 22590 15 Mile Rd., Clinton Township, MI 48035-2814

Studio: 22590 15 Mlle Rd., Clinton Township, MI 48035.

Mailing Address: 22950 15 Mlle Rd., Clinton Twp., MI 48035.

Phone: 586-790-3838. Fax: 586-790-3841

E-mail: tom@thewordnetwork.org

Web Site: http://www.thewordnetwork.org

Technical Facilities: Channel No. 38 (614-620 MHz). Authorized power: 5000-kw max. visual. Antenna: 630-ft above av. terrain, 623-ft. above ground, 1214-ft. above

sea level.

Latitude Longitude

Transmitter: 22590 15 Mlle Rd., 1.6-mi. S of Mount Clemens

Digital Facilities: Channel No. 39 (320-626 MHz). Power: 1000-kw max. vlsual. Antenna: 558-ft above av. terrain, 561-ft. above ground, 1152-ft. above sea level.

> Latitude 42° 331 82 15" 53 Longitude

Note: Latitude and longitude coordinates shown are based on the North American Datum of 1927 (NAD 27) as currently required by the Mass Media Bureau of the FCC.

Ownership: Adell Broadcasting Corp. (Group Owner).

Began Operation: May 20, 1989. Represented (legal): William D. Silva. Represented (sales): Apex Media Sales.

Represented (engineering): E. Harold Munn Jr. & Associates Inc.

Personnel:

Frank Adell, President & General Manager.

Lewis Gibbs, Vice President of Operations.

Kevin Adell, Vice President & General Sales Manager.

Thomas Ponsart, Director of Engineering.



© 2005 Warren Communications News

John Grover, Chief Engineer.

Jamie Harrington, Program Director & Traffic Manager.

Rich Mazzari, Director of Marketting

Nicole Harris, Programming Director & Traffic Director.

Rates: On request.

City of License: Mount Clemens. Station DMA: Detroit, Ml. Rank: 10.

Michigan — Mount Clemens-Detroit

WADL-DT Ch. 39

Network Service: IND.

Licensee: Adell Broadcasting Inc., 35000 Adell Dr., Clinton Twp., MI 48035-2814.

Studio: 22590 15 Mile, Clinton Twp., MI 48035.

Mailing Address: 22590 15 Mile, Clinton Twp., MI 48035.

Phone: 586-790-3838. Fax: 586-790-3841.

E-mail: lewisg@thewordnetwork.org

Web Site: http://www.thewordnetwork.org

Technical Facilities: Channel No. 39 (320-626 MHz). Authorized power: 1000-kw max. visual. Antenna: 558-ft above av. terrain, 561-ft. above ground, 1152-ft. above

sea level.

Latitude 42° 33' 15 Longitude 82° 53' 15

Note: Latitude and longitude coordinates shown are based on the North American Datum of 1927 (NAD 27) as currently required by the Mass Media Bureau of the FCC.

Ownership: Adell Broadcasting Corp. (Group Owner).

Began Operation: April 30, 2002. Standard Definition.

Represented (legal): William D. Silva.

Personnel:

Frank Adell, President & General Manager.

Lewis Gibbs, Vice President of Operations.

Kevin Adell, Vice President & General Sales Manager.

Tom Ponsart, Engineering Director.

John Grover, Chief Engineer.

Jamie Harrington, Programming Director & Traffic Manager.

Rich Mazzari, Director of Marketing.

Nicole Harris, Programming Director & Traffic Manager.

City of License: Mount Clemens. Station DMA: Detroit, MI. Rank: 10,

Michigan — Muskegon

WTLJ Ch. 54

Network Service: TBN.

Licensee: TCT of Michigan Inc., Box 1010, Marion, IL 62959.

Studio: 10290 48th Ave., Allendale, MI 49401.

Mailing Address: 10290 48th Ave., Allendale, MI 49401.

Phone: 616-895-4154. Fax: 616-892-4401.

E-mail: wtli@tct.tv

Web Site: http://www.tct.tv

Technical Facilities: Channel No. 54 (710-716 MHz). Authorized power: 4395-kw max. visual, 440-kw aural. Antenna: 966-ft above av. terrain, 962-ft. above ground, 1642-ft. above sea level.

Latitude 42° 57' 25 Longitude 85° 54' 07

Transmitter: 3-ml. ESE at SE comer of 48th & Pierce Sts., Allendale.

Digital Facilities: Channel No. 24 (530-536 MHz). Power: 280-kw max. visual Antenna: 922-ft above av. terraln, 919-ft. above ground, 1598-ft. above sea level.

Latitude 42° 57' 25 Longitude 85° 54' 07

FCC Digital File Number: BPCDT-990803LG. Granted: April 02, 2003.

Note: Latitude and longitude coordinates shown are based on the North American Datum of 1927 (NAD 27) as currently required by the Mass Media Bureau of the FCC.

Satellite Earth Station: Comtech, 5-meter C-band; Harris receivers.

Ownership: TCT of Michigan Inc. (Group Owner).

Began Operation: November 3, 1986.

Personnel:

Garth W. Coonce, President.

Vic Van Deventer, Station Manager.

Frank Ayre, Chief Engineer.

Rates: On request.

City of License: Muskegon. Station DMA: Grand Rapids-Kalamazoo-Battle Creek, MI.

Rank: 38.



© 2005 Warren Communications News

Circulation © 2004 Nielsen. Coverage based on Nielsen study

GrandTotal	Cable TV Households	Non-cable TV Households	Total TV Households
Estimated Station Totals * Average Weekly Circulation (2004) Average Daily Circulation (2004)	129,460 9,575	98,850 4,997	228,310 14,572 3,717
Station DMA Total	Cable	Non-cable	Total

Station DMA Total	Cable	Non-cable	Total
	TV Households	TV Households	TV Households
Estimated Station Totals * Average Weekly Circulation (2004) Average Daily Circulation (2004)	129,460 9,575	98,850 4,997	228,310 14,572 3,717

^{*}Estimated station totals are sums of the Nielsen TV and Cable TV household estimates for each county in which the station registers viewing of more than 5% as per the Nielsen Survey Methods.

Michigan — Muskegon

WTLJ-DT Ch. 24

Network Service: TBN.

Licensee: TCT of Michigan Inc., Box 1010, Marion, IL 62959.

Studio: 10290 48th St., Allendale, MI 49401.

Mailing Address: 10290 48th Ave., Allendale, MI 49401.

Phone: 616-895-4154. Fax: 616-892-4401.

E-mail: wtlj@tct.tv

Web Site: http://www.tct.tv

Technical Facilities: Channel No. 24 (530-536 MHz). Authorized power: 280-kw max. visual. Antenna: 922-ft above av. terrain, 919-ft. above ground, 1598-ft. above sea

lave

Latitude 42° 57' 25 Longitude 85° 54' 07 Transmitter: Side of existing tower at 10290 48th Ave., Allendale..

Note: Latitude and longitude coordinates shown are based on the North American Datum of 1927 (NAD 27) as currently required by the Mass Media Bureau of the FCC.

Ownership: TCT of Michigan Inc. (Group Owner).

Began Operation: on op, Stat.

Personnel:

Garth W. Coonce, President.

Vic Van Deventer, Station Manager.

Frank Ayre, Chief Engineer.

City of License: Muskegon. Station DMA: Grand Rapids-Kalamazoo-Battle Creek, MI.

Rank: 38.

Michigan — Onondaga-Lansing

WILX-DT Ch. 57

Network Service: NBC.

Grantee: Gray Television Licensee Inc., 500 American Rd., Lansing, MI 48911-5978.

Studio: 500 American Road, Lansing, MI 48911.

Mailing Address: 500 American Rd., Lansing, MI 48911-5978.

Phone: 517-393-0110. Fax: 517-393-8555.

E-mail: engineering@wilx.com **Web Site:** http://www.wilx.com

Technical Facilities: Channel No. 57 (728-734 MHz). Authorized power: 946.7-kw

max. visual. Antenna: 981-ft above av. terrain, 958-ft. above ground.

Latitude 42° Longitude 84°

26' 3' 34' 2'

Note: Latitude and longitude coordinates shown are based on the North American Datum of 1927 (NAD 27) as currently required by the Mass Media Bureau of the FCC.

Ownership: Gray Television Inc. (Group Owner).

Began Operation: Station operating under Special Temporary Authority; no on-air date.

Represented (legal): Wiley, Rein & Fielding.

Represented (sales): Continental Television Sales.

Personnel:

Mike King, General Manager.

Tom Dolata, Opeartions, Program & Production Manager.

John O'Brien, General Sales Manager.

Paul Crockett, Local Sales Manager.

Kevin Ragan, News Director.

Gary King, Chief Englneer.

Jim Beck, Business Manager.

Kevin VanDerkolk, Promotion Director.

Lisa Dyck, Traffic Manager.

City of License: Onondaga. Station DMA: Lansing, Ml. Rank: 110.

WILX-TV Ch. 10

Network Service: NBC.

Licensee: Gray Television Licensee Inc., 500 American Rd., Lansing, MI 48911-5978.

Studio: 500 American Rd., Lansing, MI 48911-5978.

Mailing Address: 500 American Rd., Lansing, MI 48911-5978.

Phone: 517-393-0110. Fax: 517-393-8555.

E-mail: engineering@wilx.com Web Site: http://www.wilx.com

Technical Facilities: Channel No. 10 (192-198 MHz). Authorized power: 309-kw visual, 61.7-kw aural. Antenna: 980-lt above av. terrain, 993-ft. above ground,

1957-ft. above sea level.

Latitude 42° 26' 33" Longitude 84° 34' 21"

Transmitter: Rossman Rd., Onondaga.

Digital Facilities: Channel No. 57 (728-734 MHz). Power: 946.7-kw max. visual. Antenna: 981-ft above av. terraln, 958-ft. above ground.

Latitude 42° 26'

Latitude 42° 26' 33° Longitude 84° 34' 21"

FCC Digital File Number: BPCDT-19991028ACS. Granted: May 12, 2000

Note: Latitude and longitude coordinates shown are based on the North American Datum of 1927 (NAD 27) as currently required by the Mass Media Bureau of the FCC.

Multichannel TV Sound: Stereo only.

Satellite Earth Stations: ChannelMaster, 3.3-meter C-band; Vertex, 4.6-meter Ku-band; Harris, 4.6-meter Ku-band; Comtech, 5-meter C-band; Harris, 6-meter Ku-band; Pinzone, M/A-Com, Harris, ChannelMaster receivers.

News Services: NBC News Channel, CNN Newsource, AP.

Ownership: Gray Television Inc. (Group Owner).

Began Operation: March 15, 1959. Sale to present owner by Benedek Broadcasting Co. LLC approved by FCC August 29, 2002 (Television Digest, Vol. 42:14). Sale to Benedek Broadcasting Co. LLC by Brissette Broadcasting Corp. approved by FCC May 22, 1996 (Vol. 35:37, 52). Sale to Brissette Broadcasting Corp. by Adams Communications approved by FCC December 24, 1991. Sale to Adams Communications by Figgie International Inc. approved by FCC April 8, 1983. Sale to Figgie by Edward E. Wilson & Lansing Broadcasting Co. approved by FCC September 6, 1978 (Vol. 18:23).

Represented (legal): Wiley, Rein & Fielding.

Represented (sales): Continental Television Sales.

Personnel:

Mike King, General Manager.

Tom Dolata, Operations, Program & Production Manager.

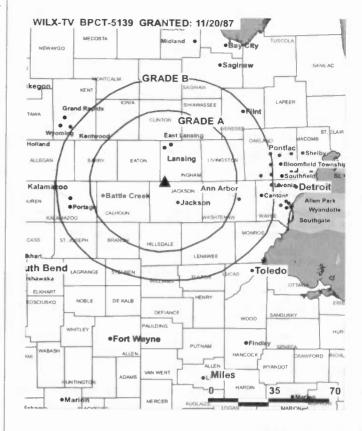
John O'Brien, General Sales Manager

Paul Crockett, Local Sales Manager.

Kevin Ragan, News Director.

Gary King, Chief Engineer.

Jim Beck, Business Manager.



© 2005 Warren Communications News

Kevin VanDerkolk, Promotion Director.

Lisa Dyck, Traffic Manager.

Highest 30 Sec. Rate: \$2000.

GrandTotal

City of License: Onondaga. Station DMA: Lansing, MI. Rank: 110.

Circulation © 2004 Nielsen. Coverage based on Nielsen study

	TV Households	TV Households	TV Households
Estimated Station Totals * Average Weekly Circulation (2004) Average Daily Circulation (2004)	303,960 134,871	259,280 86,937	563,240 221,808 117,001
Station DMA Total	Cable	Non-cable	Total
	TV Households	TV Households	TV Households
Estimated Station Totals * Average Weekly Circulation (2004)	163,910	88,130	252,040
	117,770	59,378	177,148

Cable

Non-cable

Total

Average Daily Circulation (2004)		00,070	97,642
Other DMA Total	Cable TV Households	Non-cable TV Households	Total TV Households
Estimated Station Totals * Average Weekly Circulation (2004) Average Dally Circulation (2004)	140,050 17,101	171,150 27,559	311,200 44,660 19,359

^{*}Estimated station totals are sums of the Nielsen TV and Cable TV household estimates for each county in which the station registers viewing of more than 5% as per the Nielsen Survey Methods.

WAQP Ch. 49

Network Service: IND.

Licensee: TCT of Michigan Inc., Box 1010, Marion, IL 62959.

Studio: 2865 Trautner Dr., Saginaw, MI 48604.

Mailing Address: 2865 Trautner Dr., Saginaw, MI 48604.

Phone: 989-249-5969. Fax: 989-249-1220.

E-mail: waqp@tct.tv

Web Site: http://www.tct-net.org

Technical Facilities: Channel No. 49 (680-686 MHz). Authorized power: 1000-kw max. & 833.68-kw horizontal visual, 100-kw & 83.37-kw horizontal aural. Antenna: 940-ft above av. terrain, 964-ft. above ground, 1574-ft. above sea level.

Latitude 43° 13' 18' Longitude 84° 03' 14'

Transmitter: 7114 W. Gary Rd., Chesaning

Digital Facilities: Channel No. 48 (674-680 MHz). Power: 500-kw max. vlsual. Antenna: 942-ft above av. terrain, 965-ft. above ground, 1575-ft. above sea level.

Latitude 43° 13' 18" Longitude 84° 03' 14"

FCC Digital File Number: BPCDT-990803LI. (pending)

Note: Latitude and longitude coordinates shown are based on the North American Datum of 1927 (NAD 27) as currently required by the Mass Medla Bureau of the FCC.

Satellite Earth Stations: Transmitter Townsend; Winegard, 3-meter C-band; Scientific-Atlanta, 4.5-meter Ku-band; Scientific-Atlanta, 4.6-meter C-band; Scientific-Atlanta, SatCom, Drake receivers.

Dwnership: TCT of Michigan Inc. (Group Owner).

Began Operation: March 26, 1985.

Personnel:

Garth W. Coonce, President.

Michael Socier, General Manager & Business Manager.

Ronald L. Booth, Chief Engineer.

Terry Thrams, Program Director.

Diana Milburn, Traffic Manager.

Rates: On request.

City of License: Saginaw. Station DMA: Flint-Saginaw-Bay City, Ml. Rank: 65.



© 2005 Warren Communications News

Circulation © 2004 Nielsen. Coverage based on Nielsen study

GrandTotal	Cable	Non-cable	Total
	TV Households	TV Households	TV Households
Estimated Station Totals * Average Weekly Circulation (2004) Average Dally Circulation (2004)	202,540 11,374	34,780 2,208	237,320 13,582 3,623

Station DMA Total	Cable	Non-cable	Total
	TV Households	TV Households	TV Households
Estimated Station Totals * Average Weekly Circulation (2004) Average Daily Circulation (2004)	202,540 11,374	34,780 2,208	237,320 13,582 3,623

^{*}Estimated station totals are sums of the Nielsen TV and Cable TV household estimates for each county in which the station registers viewing of more than 5% as per the Nielsen Survey Methods.

WEYI-DT Ch. 30

Network Service: NBC.

Licensee: Barrington Broadcasting Flint Corp., 625 Madison Ave., 3rd Floor, New York, NY 10022.

WEYI: 2225 W. Willard Rd., Clio, MI 48420.

Mailing Address: 2225 W. Willard Dr., Clio, MI 48420.

Phone: 810-687-1000. Fax: 810-687-4925. E-mail: mail@nbc25.net; jquilbert@nbc25.net

Web Site: http://www.nbc25.net

Technical Facilities: Channel No. 30 (566-572 MHz). Authorized power; 193-kw max. visual, aural. Antenna: 1168-ft above av. terrain, 1165-ft. above ground, 1855-ft. above sea level.

Longitude

Note: Latitude and longitude coordinates shown are based on the North American Datum of 1927 (NAD 27) as currently required by the Mass Media Bureau of the FCC.

Ownership: Pilot Group LP (Group Owner).

Began Operation: May 5, 2003.

Represented (legal): Paul, Hastings, Janofsky & Walker LLP.

Represented (sales): Petry Television Inc.

Personnel:

Jeff Guilbert, General Manager.

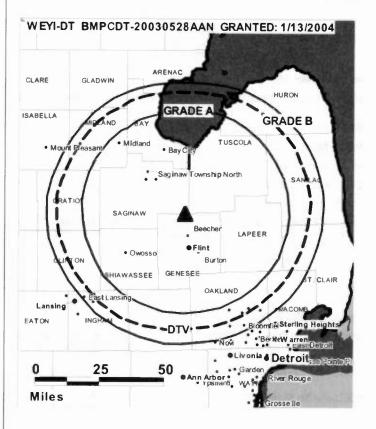
Jon Bengtson, Operations Manager.

Jim Hanning, General & National Sales Manager.

Becky Butcher, Local Sales Manager.

Steve Johnson, News Director.

Laurence Richesin, Chief Engineer.



© 2005 Warren Communications News

Mike Cunningham, Business Manager.

Kyle Pierson, Promotion & Community Services Director.

Sue Thompson, Traffic Manager.

Stephanie LeChance, Assistant to General Manager.

City of License: Saginaw. Station DMA: Flint-Saginaw-Bay City, Ml. Rank: 65.

WEYI-TV Ch. 25

Network Service: NBC.

Licensee: Barrington Broadcasting Flint Corp., 625 Madison Ave., 3rd Floor, New York,

NY 10022

Studio: 2225 W. Willard Rd., Clio, MI 48420.

Mailing Address: 2225 W. Willard Rd., Clio, MI 48420

Phone: 810-687-1000. Fax: 810-687-4925. E-mail: mail@nbc25.net; jguilbert@nbc25.net

Web Site: http://www.nbc25.net

Technical Facilitles: Channel No. 25 (536-542 MHz). Authorized power: 2040-kw max. visual, aural. Antenna: 1296-ft above av. terraln, 1293-ft. above ground,

1982-ft. above sea level.

Latitude 43° 13' 001" Longitude 83° 43' 17"

Transmitter: 2225 W Willard Rd.

Digital Facilities: Channel No. 30 (566-572 MHz), Power: 193-kw max. visual, aural. Antenna: 1168-ft above av. terrain, 1165-ft, above ground, 1855-ft, above sea level.

Latitude 43° 13' 001' Longitude 83° 43' 17'

FCC Digital File Number: BPCDT-19991022AAU. Granted: April 28, 2000.

Note: Latitude and longitude coordinates shown are based on the North American Datum of 1927 (NAD 27) as currently required by the Mass Media Bureau of the FCC.

Satellite Earth Stations: Transmitter Harris; Vertex, 3.1-meter Ku-band; Sclentific-Atlanta, 4.5-meter C-band; Sclentific-Atlanta, 7-meter C-band; Harris, 9-meter C-band; Harris receivers.

News Service: AP

Ownership: Pilot Group LP (Group Owner)

Began Operation: April 5, 1953. Initially broadcast on Ch. 57; shifted to Ch. 25 September 14, 1965. Sale of 33.33% to William J. Edwards & Howard H. Wolfe by estate of Alvin Bentley, increasing their holdings to 50% each, approved by FCC March 6, 1970. Sale to Rust Craft approved by FCC February 16, 1972 (Television Digest, Vol. 11:43; 12:8). Sale to Ziff Corp. by Rust Craft approved by FCC May 10, 1978 (Vol. 17:26, 27, 36, 38, 18:20, 31). Sale to Television Partners by Ziff Corp. approved by FCC January 18, 1983. Sale to Smith Broadcasting Partners LP by Television Station Partners approved by FCC September 29, 1995 (Vol. 35:17, 41). Sale to Sunrise Television Corp. by Smith Broadcasting Partners LP approved by FCC February 26, 1997 (Vol 36:46). Transfer of control back to Smith Broadcasting Partners LP approved by FCC July 12, 2000; ownership retained by Sunrise Television Corp. Transfer to LIN TV Corp. by Smith Broadcasting Partners LP & Sunrise Television Corp. approved by FCC April 17, 2002. Sale to present owner by LIN TV Corp. approved by FCC March 11, 2004.

Represented (sales): Petry Television Inc.

Represented (legal): Paul, Hastings, Janofsky & Walker LLP.

Personnel:

Jeff Guilbert, General Manager

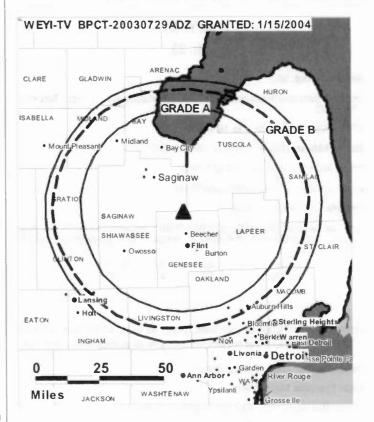
Jon Bengtson, Program & Operations Manager.

Jim Hanning, General & National Sales Manager.

Becky Butcher, Local Sales Manager.

Steve Johnson, News Director.

Laurence Richesin, Chief Engineer.



© 2005 Warren Communications News

Mike Cunningham, Business Manager

Kyle Pierson, Promotion & Community Services Director

Sue Thompson, Traffic Manager.

Stephanie LeChance, Assistant to General Manager

Highest 30 Sec. Rate: \$3500.

City of License: Saginaw. Station DMA: Flint-Saginaw-Bay City, Ml. Rank: 65.

GrandTotal	Cable	Non-cable	Total
	TV Households	TV Households	TV Households
Estimated Station Totals * Average Weekly Circulation (2004) Average Daily Circulation (2004)	362,390 197,207	232,260 102,833	594,650 300,040 137,574
Station DMA Total	Cable	Non-cable	Total
	TV Households	TV Households	TV Households
Estimated Station Totals * Average Weekly Circulation (2004) Average Daily Circulation (2004)	313,610 185,566	160,300 88, 02 8	473,910 273,594 127,299
Other DMA Total	Cable	Non-cable	Total
	TV Households	TV Households	TV Households
Estimated Station Totals * Average Weekly Circulation (2004) Average Daily Circulation (2004)	48,780 11,641	71,960 14,805	120,740 26,446 10,275

^{*}Estimated station totals are sums of the Nielsen TV and Cable TV household estimates for each county in which the station registers viewing of more than 5% as per the Nielsen Survey Methods.

WGTO

Ch. 8

(Satellite of WGTU, Traverse City)

Network Service: ABC

Licensee: MTC License LLC, 900 Laskin Rd., Virginia Beach, VA 23451.

Studio: 201 E. Front St., Traverse City, MI 49684.

Mailing Address: 201 E. Front St., Traverse City, MI 49684

Phone: 231-946-2900. Fax: 231-946-1600.

E-mall: Lorip@wgtu.com

Web Site: http://www.wgtu.com

Technical Facilities: Channel No. 8 (180-186 MHz). Authorized power: 316-kw visual, 63.2-kw aural. Antenna: 978-ft above av. terrain, 864-ft, above ground, 1654-ft,

Latitude 03 09 Longitude 06 28"

Transmitter: 0.9-mi. W of Goetzville, Chippewa County.

Digital Facilities: Channel No. 56 (722-728 MHz), Power: 70-kw max. visual. Antenna: 902-ft above av. terrain, 775-ft. above ground.

Latitude 469 031 08 Longitude 38

FCC Digital File Number: BPCDT-19991027ABT, Granted; November 25, 2003.

Note: Latitude and longitude coordinates shown are based on the North American Datum of 1927 (NAD 27) as currently required by the Mass Media Bureau of the FCC.

Satellite Earth Station: Transmitter Larcan; Scientific-Atlanta, 7-meter C-band; Scientific-Atlanta receivers.

Ownership: Max Media LLC (Group Owner).

Began Operation: October 29, 1976. Sale to present owner by Scanlan Communications Inc. approved by FCC August 13, 2003.

Represented (sales): Katz American Television.

Represented (legal): Smithwlck & Belendiuk PC

Personnel:

Jeff Cash, President, General Manager & Program Director.

Chris Webb, General Sales Manager.

Jay Zaccharias, Chief Engineer.

Lori Puckett, Promotion & Production Director.

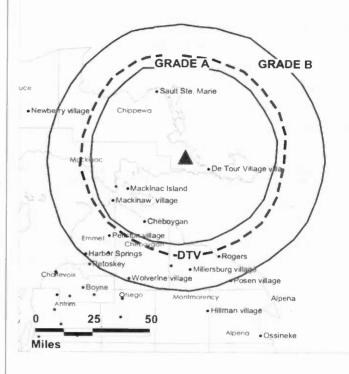
Lynne Bennett, Traffic Manager.

Rates: On request.

City of License: Sault Ste. Marie. Station DMA: Traverse City-Cadillac, MI.

Rank: 112.

WGTQ BPCT-4685 GRANTED: 12/2/75



© 2005 Warren Communications News

Circulation © 2004 Nielsen. Coverage based on Nielsen study

GrandTotal	Cable TV Households	Non-cable TV Households	Total TV Households
Estimated Station Totals * Average Weekly Circulation (2004) Average Daily Circulation (2004)	27,540 8,040	44,460 12,715	72,000 20,755 9,249
Station Dass Total	0-61-	No. o . o 6.10	

Station DMA Total	Cable	Non-cable	Total
	TV Households	TV Households	TV Households
Estimated Station Totals * Average Weekly Circulation (2004) Average Daily Circulation (2004)	27,540 8,040	41,400 12,345	68,940 20,385 9,215

Other DMA Total	Cable TV Households	Non-cable TV Households	Total TV Households	
Estimated Station Totals * Average Weekly Circulation (2004)	0	3,060 370	3,060 370	
Average Daily Circulation (2004)			34	

^{*}Estimated station totals are sums of the Nielsen TV and Cable TV household estimates for each county in which the station registers viewing of more than 5% as per the Nielsen Survey Methods

WWUP-DT

Ch. 49

Network Service: CBS.

Grantee: Heritage Broadcasting Co. of Michigan, Box 627, Cadillac, MI 49601.

Studio: 22320 130th Ave., Tustin, MI 49688.

Mailing Address: 22320 130th Ave., Tustin, MI 49688.

Phone: 231-775-3478; 800-782-7910. Fax: 231-775-3671.

E-mail: info@9and10news.com

Web Site: http://www.9and10news.com

Technical Facilities: Channel No. 49 (680-686 MHz). Authorized power: 950.4-kw max. visual. Antenna: 1214-ft above av. terrain, 1090-ft. above ground.

Latitude Longitude 46° 84° 03'

3'

Note: Latitude and longitude coordinates shown are based on the North American Datum of 1927 (NAD 27) as currently required by the Mass Media Bureau of the FCC.

Ownership: Heritage Broadcasting Group (Group Owner).

Began Operation: November 1, 2001. High Definition.

Personnel:

Mario lacobell, General Manager.

Mark Featherston, General Sales Manager.

William Kring, Station Manager.

John DeMarsh, National Sales Manager.

Shann Vanderleek, Local Sales Manager.

Kevin Dunaway, News Director.

Jennifer Readan, Marketing & Promotion Director.

Lowell Shore, Chief Engineer.

Sherri Maziere, Programming Director.

City of License: Sault Ste. Marie. Station DMA: Traverse City-Cadillac, MI.

Rank: 112.

WWUP-TV

Ch. 10

(Satellite of WWTV, Cadillac-Traverse City)

Network Service: CBS.

Licensee: Heritage Broadcasting Co. of Michigan, Box 627, Cadillac, MI 49601.

Studio: 22320 130th Ave., Tustin, MI 49688. Mailing Address: Box 627, Cadillac, MI 49601.

Phone: 231-775-3478; 800-782-7910. Fax: 231-775-3671.

E-mail: info@9and10news.com

Web Site: http://www.9and10news.com

Technical Facilities: Channel No. 10 (192-198 MHz), Authorized power: 316-kw visual, 3.16-kw aural. Antenna: 1214-ft above av. terraln, 1126-ft. above ground, 1844-ft. above sea level.

Latitude 46° 84°

Longitude

051

Transmitter: Traynor Rd., Goetzville.

Digital Facilities: Channel No. 49 (680-686 MHz). Power: 950.4-kw max. visual, Antenna: 1214-ft above av. terrain, 1090-ft. abové ground.

Latitude Longitude 469

FCC Digital File Number: BPCDT-19991021ACO, Granted: March 09, 2001.

Note: Latitude and longitude coordinates shown are based on the North American Datum of 1927 (NAD 27) as currently required by the Mass Media Bureau of the FCC.

Multichannel TV Sound: Stereo only.

Satellite Earth Station: Transmitter Harris; Vertex, 4.6-meter Ku-band.

Ownership: Heritage Broadcasting Group (Group Owner).

Began Operation: June 15, 1962.

Represented (sales): Blair Television.

Represented (legal): Pepper & Corazzini LLP.

Personnel:

Mario lacobell, General Manager,

Mark Featherston, General Sales Manager.

William Kring, Station Manager.

John DeMarsh, National Sales Manager.

Shann Vanderleek, Local Sales Manager.

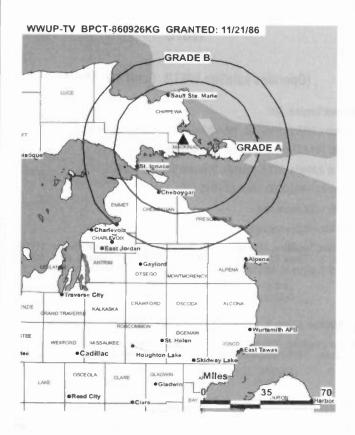
Kevin Dunaway, News Director.

Jennifer Readan, Promotion & Marketing Director.

Lowell Shore, Chief Engineer,

Sherri Maziere, Programming Director.

Rates: On request.



© 2005 Warren Communications News

City of License: Sault Ste. Marie. Station DMA: Traverse City-Cadillac, Ml.

Rank: 112.

GrandTotal	Cable TV Households	Non-cable TV Households	72,000 31,930 21,339	
Estimated Station Totals * Average Weekly Circulation (2004) Average Daily Circulation (2004)	27,540 13,886	44,460 18,044		
Station DMA Total	Cable TV Households	Non-cable TV Households		
Estimated Station Totals * Average Weekly Circulation (2004) Average Daily Circulation (2004)	27,540 13,886	41,400 17,634	68,940 31,520 21,2 8 4	
Other DMA Total	Cable TV Households	Non-cable TV Households	Total TV Households	
Estimated Station Totals * Average Weekly Circulation (2004) Average Daily Circulation (2004)	0	3,060 410	3,060 410 55	

^{*}Estimated station totals are sums of the Nielsen TV and Cable TV household estimates for each county in which the station registers viewing of more than 5% as per the Nielsen Survey Methods

WGTU Ch. 29

(Operates satellite WGTQ, Sault Ste. Marie)

Network Service: ABC.

Licensee: MTC License LLC, 900 Laskin Rd., Virginia Beach, VA 23451.

Studio: 201 E. Front St., Traverse City, MI 49684.

Mailing Address: 201 E. Front St., Traverse City, MI 49684.

Phone: 231-946-2900. Fax: 231-946-1600.

E-mail: lorip@wgtu.com

Web Site: http://www.wgtu.com/

Technical Facilities: Channel No. 29 (560-566 MHz). Authorized power: 1175-kw max. & 776-kw horizontal visual, 200-kw & 74.1-kw horizontal aural. Antenna: 1306-ft above av. terraln, 1224-ft. above ground, 2451-ft. above sea level.

Latitude 44° 44' 54' Longitude 85° 04' 08'

Transmitter: 5.3-mi. N, 0.078-mi. E of Kalkaska on Hagni Rd., Excelsior Twp.

Digital Facilities: Channel No. 31 (572-578 MHz). Power: 78-kw visual, aural Antenna: 1240-ft above av. terraln, 1160-ft. above ground, 2387-ft. above sea level.

Latitude 44° 44' 53 Longitude 85° 004' 008

FCC Digital File Number: BPCDT-19991027ABX. Granted: December 18, 2003.

Note: Latitude and longitude coordinates shown are based on the North American Datum of 1927 (NAD 27) as currently required by the Mass Media Bureau of the FCC.

Satellite Earth Stations: Transmitter Comark; Andrew, 4.5-meter C-band; Scientific Atlanta, 4.6-meter C-band; Scientific-Atlanta, Avantek receivers.

Ownership: Max Media LLC (Group Owner).

Began Operation: August 23, 1971. Sale to present owner by Scanlan Communications Inc. approved by FCC August 13, 2003. Sale to Scanlan Communications Inc. by Thomas Scanlan approved by FCC November 8, 1993. Sale to Thomas Scanlan by Michigan Center Broadcasting approved by FCC September 11, 1989. Sale to Center Group Broadcasting by Michigan TV Network Inc. approved by FCC 1982.

Represented (sales): Continental Television Sales.

Represented (legal): Smithwick & Belendiuk PC.

Personnel:

Jeff Cash, President, General Manager & Program Director.

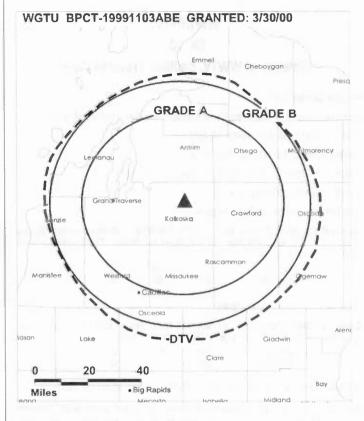
Chris Webb, General Sales Manager.

Jay Zacharias, Chief Engineer.

Lorl Puckett, Promotion & Production Director.

Lynne Bennett, Traffic Manager.

Rates: On request.



© 2005 Warren Communications News

City of License: Traverse City. Station DMA: Traverse City-Cadillac, Ml. Rank: 112.

Circulation © 2004 Nielsen. Coverage based on Nielsen study.

Average Weekly Circulation (2004)

Average Daily Circulation (2004)

GrandTotal	Cable TV Households	Non-cable TV Households	Total TV Households 191,870 80,298 31,650	
Estimated Station Totals * Average Weekly Circulation (2004) Average Daily Circulation (2004)	115,070 58,746	76,800 21,552		
Station DMA Total	Cable TV Households	Non-cable TV Households	Total TV Households	
Estimated Station Totals *	105,610	71,700	177,310	

Other DMA Total	Cable TV Households	Non-cable TV Households	Total TV Households
Estimated Station Totals *	9,460	5,100	14,560
Average Weekly Circulation (2004) Average Daily Circulation (2004)	880	347	1,227 498

57,866

21,205

79,071

31,152

*Estimated station totals are sums of the Nielsen TV and Cable TV household estimates for each county in which the station registers viewing of more than 5% as per the Nielsen Survey Methods.

WPBN-DT Ch. 50

Network Service: NBC

Licensee: WPBN/WTOM License Subsidiary Inc., Box 546, Traverse City, MI 49685.

Studio: 8518 M-72 West, Traverse City, MI 49686. Mailing Address: Box 546, Traverse City, MI 49685.

Phone: 231-947-7770. Fax: 231-947-1229.

E-mail: jllewellyn@tv7-4.com Web Site: http://www.tv7-4.com

Technical Facilities: Channel No. 50 (686-692 MHz). Authorized power: 78-kw max. visual. Antenna: 755-ft above av. terrain, 440-ft. above ground, 1506-ft. above sea

level.

Latitude 36 Longitude

Note: Latitude and longitude coordinates shown are based on the North American Datum of 1927 (NAD 27) as currently required by the Mass Media Bureau of the FCC.

Ownership: Raycom Media Inc. (Group Owner).

Began Operation: July 23, 2003.

Represented (sales): Harrington, Righter & Parsons Inc.

Personnel:

John M. Llewellyn, Vice President & General Manager.

Terry Madaras, Production Manager.

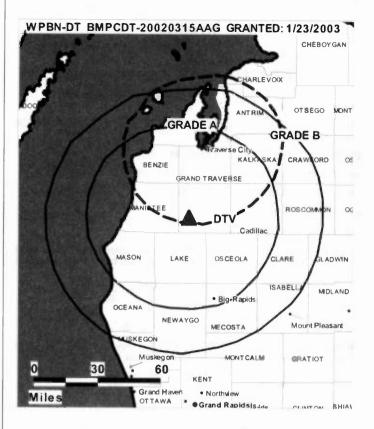
Wendy Wakefield, Business Manager.

Greg Johnson, Promotion Director.

Thom Pritz, General & Internet Sales Manager.

Doug DeYoung, News Director.

Mary Speck, Program Manager.



© 2005 Warren Communications News

Rick Finnie, Chief Engineer.

Barb Morris, Traffic Manager.

City of License: Traverse City. Station DMA: Traverse City-Cadillac, Ml. Rank; 112.

WPBN-TV

Ch. 7

(Operates satellite WTOM, Cheboygan)

Network Service: NBC.

Licensee: WPBN/WTOM License Subsidiary Inc., 201 Monroe St., RSA Tower, 20th

Floor, Montgomery, AL 36104.

Studio: 8518 M 72 W, Traverse City, MI 49684.

Mailing Address: Box 546, Traverse City, MI 49685-0546.

Phone: 231-947-7770. Fax: 231-947-1229

E-mail: jllewellyn@tv7-4.com Web Site: http://www.tv7-4.com

Technical Facilities: Channel No. 7 (174-180 MHz). Authorized power: 316-kw visual, 31.6-kw aural. Antenna: 1350-ft above av. terrain, 1125-ft, above ground, 2549-ft.

above sea level

Latitude Longitude

Transmitter: 2-mi. S of Harrietta, 33-ml. S of Traverse City.

Digital Facilities: Channel No. 50 (686-692 MHz). Power: 78-kw max. visual. Antenna: 755-ft above av. terrain, 440-ft. above ground, 1506-ft. above sea level.

> Latitude 85° 002 Longitude

FCC Digital File Number: BPCDT-19991025ADJ, Granted: January 23, 2003.

Note: Latitude and longitude coordinates shown are based on the North American Datum of 1927 (NAD 27) as currently required by the Mass Media Bureau of the FCC.

Multichannel TV Sound: Stereo only

Satellite Earth Stations: Harris, 3-meter Ku-band; ADM, 4-meter C-band; Vertex, 4.6-meter Ku-band; Harris, 6.1-meter Ku-band; Standard Communications, M/ A-Com, Harris, DX Antenna receivers.

SNG Mobile Dish: Radiation Systems, 2.4-meter Ku-band.

News Services: Associated Press, SNS, NBC News Channel, CNN Newsource.

Ownership: Raycom Media Inc. (Group Owner)

Began Operation: September 13, 1954. Sale to present owner by Federal Broadcasting approved by FCC September 24, 1996. Sale to Federal Broadcasting by Beam Communications approved by FCC August 2, 1990. Sale to Beam Communications by U.S. Tobacco Co. approved by FCC September 18, 1985 (Television Digest, Vol. 25:33). Sale to U.S. Tobacco Co. by Les Blederman, et al., approved by FCC September 12, 1979

Represented (sales): Harrington, Righter & Parsons Inc.

Represented (engineering): Lohnes & Culver

Personnel:

John M. Llewellyn, Vice President & General Manager.


Terry Madaras, Production Manager.

Wendy Wakefield, Business Manager.

Greg Johnson, Promotion Director.

Thom Pritz, General & Internet Sales Manager.

Barb Morris, Traffic Manager



© 2005 Warren Communications News

Doug DeYoung, News Director.

Mary Speck, Program Manager

Rick Finnie, Chief Engineer.

Highest 30 Sec. Rate: \$900.

City of License: Traverse City. Station DMA: Traverse City-Cadillac, Ml. Rank: 112.

GrandTotal	Cable TV Households	Non-cable TV Households	Total TV Households 244,230 128,000 72,128	
Estimated Station Totals * Average Weekly Circulation (2004) Average Daily Circulation (2004)	131,970 80,575	112,260 47,425		
Station OMA Total	Cable	Non-cable	Total	

Station OMA Total	Cable	Non-cable	Total	
	TV Households	TV Households	TV Households	
Estimated Statlon Totals * Average Weekly Circulation (2004) Average Daily Circulation (2004)	112,640 76,869	77,870 43,483	190,510 120,352 68,723	

Other OMA Total	Cable	Non-cable	Total	
	TV Households	TV Households	TV Households	
Estimated Station Totals * Average Weekly Circulation (2004) Average Daily Circulation (2004)	19,330 3,706	34,390 3,942	53,720 7,648 3,405	

^{*}Estimated station totals are sums of the Nielsen TV and Cable TV household estimates for each county in which the station registers viewing of more than 5% as per the Nielsen Survey Methods.

WFIIP Ch. 45 (Satellite of WFQX, Cadillac)

Network Service: UPN, FOX,

Licensee: Rockfleet Broadcasting II LLC, 885 3rd Ave., 34th Floor, New York, NY

Studio: 7669 S. 45 Rd., Cadillac, MI 49601.

Mailing Address: 7669 S. 45 Rd., Cadillac, MI 49601

Phone: 231-775-9813; 800-863-9090. Fax: 231-775-1898.

E-mail: bpfeiffer@fox.com Web Site: http://www.fox33.com

Technical Facilities: Channel No. 45 (656-662 MHz), Authorized power: 155-kw visual. Antenna: 1063-ft above av. terrain, 600-ft. above ground, 2136-ft. above sea

level.

Latitude 10 04" Longitude 45

Transmitter: 2132 Tower Rd.

Digital Facilities: Channel No. 59 (740-746 MHz), Power: 1000-kw max, visual, Antenna: 896-ft above av. terrain, 433-ft. above ground.

Latitude Longitude 84° 45 04"

FCC Digital File Number: BPCDT-19991101AJL. (pending)

Note: Latitude and longitude coordinates shown are based on the North American Datum of 1927 (NAD 27) as currently required by the Mass Media Bureau of the FCC.

Multichannel TV Sound: Stereo only.

Ownership: Rockfleet Broadcasting II Inc. (Group Owner).

Began Operation: September 24, 1992.

Represented (sales): Millennium Sales & Marketing

Represented (legal): Wiley, Rein & Fielding.

Personnel:

Bruce Pfeiffer, Vice President & General Manager.

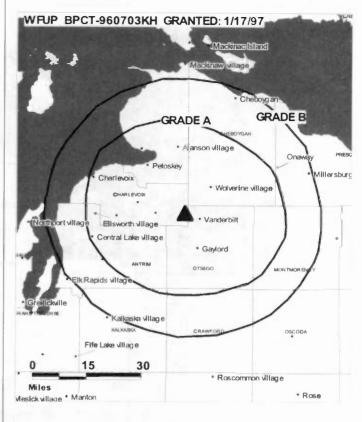
Dean Bushor, Local Sales Manager.

Quentin Parker, News Director

Greg Buzzell, Chief Engineer.

Susan Trinklein, Business Manager

Julia Horchner, Program, Promotion & Traffic Manager.



© 2005 Warren Communications News

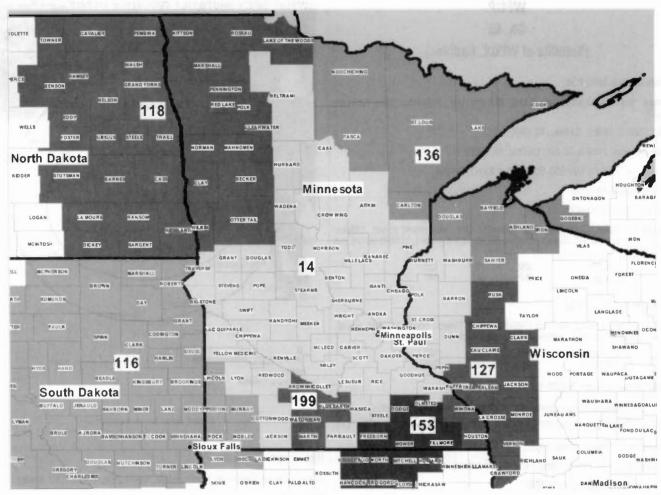
Highest 30 Sec. Rate: \$450.

City of License: Vanderbilt. Station DMA: Traverse City-Cadillac, Ml. Rank: 112.

GrandTotal	Cable	Non-cable	Total
	TV Households	TV Households	TV Households
Estimated Statlon Totals * Average Weekly Circulation (2004) Average Daily Circulation (2004)	33,290 8,860	32,040 5,687	65,330 14,547 4,215

Station OMA Total	Cable	Non-cable	Total	
	TV Households	TV Households	TV Households	
Estimated Station Totals * Average Weekly Circulation (2004) Average Daily Circulation (2004)	33,290 8,860	32,040 5,687	65,330 14,547 4,215	

^{*}Estimated station totals are sums of the Nielsen TV and Cable TV household estimates for each county in which the station registers viewing of more than 5% as per the Nielsen Survey Methods,



© 2005 Warren Communications News

MARKET TV	NIELSEN DMA HOUSEHOLDS	RANK	MARKET AREA COMMERCIAL STATIONS
Minneapolis-St. Paul, MN	1,665,540	14	KARE-DT (35); KARE (11); KCCO-DT (24); KCCO-TV (7); KCCW-DT (20); KCCW-TV (12); KFTC (26); KMSP-DT (26); KMSP-TV (9); KMWB-DT (22); KMWB (23); KPXM-DT (40); KPXM (41); KRWF-DT (27); KRWF (43); KSAX-DT (36); KSAX (42); KSTC-DT (44); KSTC-TV (45); KSTP-DT (50); KSTP-TV (5); WCCO-DT (32); WCCO-TV (4); WFTC-DT (21); WFTC (29)
Sioux Falls (Mitchell), SD.	242,930	116	KABY-DT (28); KABY-TV (9); KAUN (36); KDLO-DT (2); KDLO-TV (3); KDLT-DT (47); KDLT-TV (46); KDLV-DT (26); KDLV-TV (5); KELO-DT (32); KELO-TV (11); KPLO-DT (14); KPLO-TV (6); KPRY-DT (19); KPRY-TV (4); KSFY-DT (29); KSFY-TV (13); KTTM-DT (22); KTTM (12); KTTW-DT (7); KTTW (17)
Fargo-Valley City, ND	235,490	118	KBRR (10); KJRR (7); KNRR-DT (15); KNRR (12); KVLY-TV (11); KVRR-DT (19); KVRR (15); KXJB-TV (4); WOAY-TV (6); WDAZ-DT (59); WOAZ-TV (8)
La Crosse-Eau Claire, WI	206,490	127	WEAU-DT (39); WEAU-TV (13); WEUX (48); WKBT-DT (41); WKBT (8); WLAX (25); WQOW-DT (15); WQOW (18); WXOW-DT (14); WXOW-TV (19)
Duluth, MN-Superior, WI	175,030	136	KBJR-DT (19); KBJR-TV (6); KDLH-DT (33); KDLH (3); KQDS-DT (17); KQDS-TV (21); KRII (11); WDIO-DT (43); WDIO-TV (10); WIRT-DT (36); WIRT (13)
Rochester, MN-Mason City, IA-Austin, MN	142,570	153	KAAL-DT (33); KAAL (6); KIMT-DT (42); KIMT (3); KTTC-DT (36); KTTC (10); KXLT-DT (46); KXLT-TV (47)
Mankato, MN	51,390	199	KEYC-DT (38); KEYC-TV (12)

Minnesota <i>Digital</i> Station Totals as of December 1, 2004					
	VHF	UHF	TOTAL		
Commercial Television	0	20	20		
Educational Television	0	7	7		
	0	27	27		

Minnesota Analog Station Totals as of December 1, 2004					
	VHF	UHF	TOTAL		
Commercial Television	14	9	23		
Educational Television	4	4	8		
	18	13	31		

KCCO-DT

Ch. 24

Network Service: CBS.

Grantee: CBS Broadcasting Inc., 600 New Hampshire Ave. NW, Suite 1200,

Washington, DC 20037.

Studio: 525 Broadway, Alexandria, MN 56308.

Malling Address: Box 294, Alexandria, MN 56308.

Phone: 320-763-5166. Fax: 320-763-4991.

E-mail: wccotelevision@wcco.cbs.com

Web Site: http://www.wcco.com

Technical Facilities: Channel No. 24 (530-536 MHz). Authorized power: 674.9-kw max. visual. Antenna: 1001-ft above av. terrain, 954-ft. above ground.

Latitude Longitude

10"

03°

Note: Latitude and longitude coordinates shown are based on the North American Datum of 1927 (NAD 27) as currently required by the Mass Media Bureau of the FCC.

Ownership: Viacom Inc. (Group Owner).

Began Operation: Station operating under Special Temporary Authority; no on-air date

Ed Piette, Vice President, General Manager.

Melissa Martin, Program Coordinator.

Casey Kespohl, Creative Services.

Trey Fabacher, Station Manager.

Paul Wilkenson, Engineering & Operations Director.

Tom Bourassa, General Sales Manager.

Mary Jo Mathewson, National Sales Manager.

Jeff Kiernon, News Director.

Gary Kroger, Chief Engineer.

Ann Oeullette, Controller.

Jeanine Socha, Program & Research Director.

City of License: Alexandria. Station DMA: Minneapolis-St. Paul, MN. Rank: 14.

KCCO-TV

Ch. 7

(Satellite of WCCO-TV, Minneapolis-St. Paul)

Network Service: CBS.

Licensee: CBS Broadcasting Inc., 2000 K St. NW, Suite 725, Washington, DC 20006.

Studio: 525 Broadway, Alexandria, MN 56308.

Mailing Address: Box 294, Alexandria, MN 56308.

Phone: 320-763-5166. Fax: 320-763-4991 E-mail: wccotelevision@wcco.cbs.com

Web Site: http://www.wcco.com

Technical Facilities: Channel No. 7 (174-180 MHz). Authorized power: 316-kw visual, 63.2-kw aural. Antenna: 1165-ft above av. terrain, 1119-ft. above ground, 2510-ft. above sea level.

Latitude Longitude

45° 95° 41' 08' 10" 03"

10

03'

Transmitter: 2.5-mi. SE of Westport.

Digital Facilities: Channel No. 24 (530-536 MHz). Power: 674.9-kw max. visual Antenna: 1001-ft above av. terraln, 954-ft. above ground.

I - Na - I-

Latitude Longitude 45° 95° 41' 08'

FCC Digital File Number: BPCDT-19991025ACO. Granted: April 28, 2000.

Note: Latitude and longitude coordinates shown are based on the North American Datum of 1927 (NAD 27) as currently required by the Mass Media Bureau of the FCC.

Satellite Earth Stations: Transmitter RCA; Vertex, 4.7-meter Ku-band; Harris, 6-meter; M/A-Com, Harris receivers.

News Service: AP.

Ownership: Viacom Inc. (Group Owner).

Began Operation: October 8, 1958.

Personnel:

Ed Piette, Vice President & General Manager.

Melissa Martin, Program Coordinator.

Casey Kespohl, Creative Services.

Trey Fabacher, Station Manager.

Tom Bourassa, General Sales Manager.

Paul Wilkenson, Engineering & Operations Director.

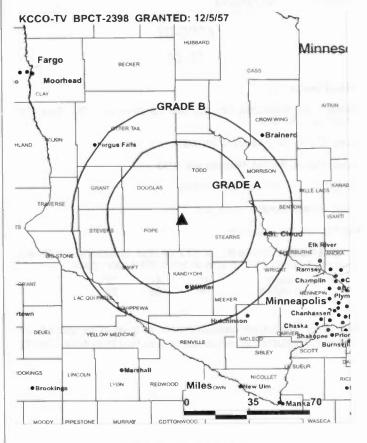
Mary Jo Mathewson, National Sales Manager.

Jeff Kiernan, News Director.

Gary Kroger, Chief Engineer.

Ann Oeullette, Controller.

Jeanine Socha, Programming & Research Director.



© 2005 Warren Communications News

Rates: On request.

City of License: Alexandria. Station DMA: Minneapolls-St. Paul, MN. Rank: 14.

GrandTotal	Cable TV Households	Non-cable TV Households	Total TV Households
Estimated Station Totals * Average Weekly Circulation (2004) Average Daily Circulation (2004)	77,050 27,706	75,030 18,788	152,080 46,494 23,406
	2.11		T-4-1

Station OMA Total	Cable	Non-cable	Total
	TV Households	TV Households	TV Households
Estimated Station Totals * Average Weekly Circulation (2004) Average Daily Circulation (2004)	48,730 15,065	61,850 15,195	110,580 30,260 16,072

Other OMA Total	Cable	Non-cable	Total
	TV Households	TV Households	TV Households
Estimated Station Totals * Average Weekly Circulation (2004) Average Daily Circulation (2004)	28,320 12,641	13,180 3,593	41,500 16,234 7,334

^{*}Estimated station totals are sums of the Nielsen TV and Cable TV household estimates for each county in which the station registers viewing of more than 5% as per the Nielsen Survey Methods.

KSAX

Ch. 42

(Satellite of KSTP-TV, St. Paul-Minneapolis)

Network Service: ABC.

Licensee: KSAX-TV LLC, 3415 University Ave., St. Paul, MN 55114.

Studio: 415 Fillmore St., Alexandria, MN 56308.

Mailing Address: Box 189, Alexandria, MN 56308.

Phone: 320-763-5729; 800-584-9803. Fax: 320-763-4627.

E-mail: epiette@kstp.com
Web Site: http://www.ksax.com

Technical Facilities: Channel No. 42 (638-644 MHz). Authorized power: 2770-kw max. visual, 277-kw aural. Antenna: 1176-ft above av. terrain, 1164-ft. above

ground, 2523-ft. above sea level.

Latitude 45° 41' 59 Longitude 95° 10' 36

Transmitter: E side of Rte. 33, approx. 0.6-mi. S of Intersection with Rte. 28, near Westport.

Digital Facilities: Power: 1000-kw max. visual. Antenna: 1115-ft above av. terrain, 1109-ft. above ground, 2466-ft. above sea level.

Latitude 45° 41' 59' Longitude 95° 10° 35'

Note: Latitude and longitude coordinates shown are based on the North American Datum of 1927 (NAD 27) as currently required by the Mass Media Bureau of the FCC.

Ownership: Hubbard Broadcasting Inc. (Group Owner).

Began Operation: September 15, 1987.

Represented (sales): Petry Television Inc.

Represented (legal): Fletcher, Heald & Hildreth PLC.

Represented (engineering): du Trell, Lundin & Rackley Inc.

Personnel:

Corliss Stark, Promotion Director.

Kristi Neller, Traffic Manager.

Ed Smith, Station Manager.

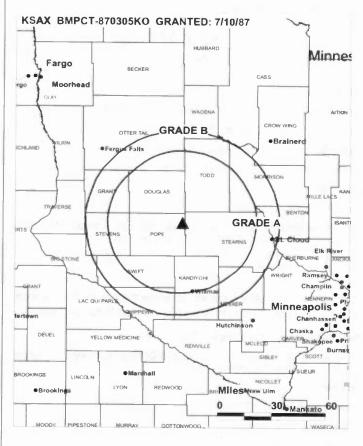
Terri Shatek, Sales Coordinator.

Nathan Leding, News Director.

Larry Eckblad, Chief Engineer.

Rates: On request.

City of License: Alexandria. Station DMA: Minneapolis-St. Paul, MN. Rank: 14.



© 2005 Warren Communications News

GrandTotal	Cable TV Households	Non-cable TV Households	Total TV Households
Estimated Station Totals * Average Weekly Circulation (2004) Average Daily Circulation (2004)	95,370 35,014	64,240 16,661	159,610 51,675 27,191
0			

Station DMA Total	Cable	Non-cable	Total
	TV Households	TV Households	TV Households
Estimated Station Totals * Average Weekly Circulation (2004) Average Daily Circulation (2004)	82,140 32,275	44,440 14,151	126,580 46,426 24,564

Other DMA Total	Cable	Non-cable	Total
	TV Households	TV Households	TV Households
Estimated Station Totals * Average Weekly Circulation (2004) Average Daily Circulation (2004)	13,230 2,739	19,800 2,510	33,030 5,249 2,627

^{*}Estimated station totals are sums of the Nielsen TV and Cable TV household estimates for each county in which the station registers viewing of more than 5% as per the Nielsen Survey Methods.

KSAX-DT Ch. 36

Network Service: ABC

Grantee: KSAX-TV Inc., 415 Fillmore St., Alexandria, MN 56308.

Studio: 405 Fillmore St., Alexandria, MN 56308.

Mailing Address: Box 189, Alexandria, MN 56308.

Phone: 320-763-5729; 800-584-9803. Fax: 320-763-4627.

E-mail: eplette@kstp.com

Web Site: http://www.ksax.com

Technical Facilities: Authorized power: 1000-kw max, visual. Antenna: 1115-ft above av. terrain, 1109-ft. above ground, 2466-ft. above sea level.

Latitude 45° 41' 59' Longitude 95° 10' 35'

Note: Latitude and longitude coordinates shown are based on the North American Datum of 1927 (NAD 27) as currently required by the Mass Media Bureau of the FCC.

Ownership: Hubbard Broadcasting Inc. (Group Owner)

Began Operation: December 1, 2002. Standard Definition. Operating under Special Temporary Authority at 84-kw max. visual.

Personnel:

Corliss Stark, Promotion Director.


Kristi Neller, Traffic Manager.

Ed Smith, Station Manger.

Terry Shatek, Sales Coordinator.

Nathan Leding, News Director.

Larry Eckblad, Chief Engineer.



© 2005 Warren Communications News

City of License: Alexandria. Station DMA: Minneapolis-St. Paul, MN. Rank: 14. Nielsen Data: Not available.

KAAL

Ch. 6

Network Service: ABC

Licensee: Hubbard Broadcasting Inc., 3415 University Ave., St. Paul, MN 55114-2099

Studio: 1701 10th Place NE, Austin, MN 55912. Mailing Address: Box 577, Austin, MN 55912.

Phone: 507-437-6666. Fax: 507-433-9560.

E-mail: pstgeorge@kaaltv.com Web Site: http://www.kaaltv.com

Technical Facilities: Channel No. 6 (82-88 MHz). Authorized power: 100-kw visual, 10-kw aural. Antenna: 1050-ft above av. terrain, 1026-ft. above ground, 2321-ft. above sea level.

Latitude Longitude

Transmitter: 4.4-ml. N of Myrtle.

Digital Facilities: Channel No. 33 (584-590 MHz). Power: 1000-kw max. visual, Antenna: 968-ft above av. terrain, 904-ft. above ground.

> Latitude Longitude

FCC Digital File Number: BPCDT-19991022ABU. Granted: January 28, 2000.

Note: Latitude and longitude coordinates shown are based on the North American Datum of 1927 (NAD 27) as currently required by the Mass Media Bureau of the FCC.

Multichannel TV Sound: Stereo only.

Satellite Earth Stations: Transmitter RCA; RCA, 3-meter Ku-band; Miralite, 3.7meter C-band; Andrew, 4.5-meter C-band; Andrew, 7.3-meter C-band; Pinzone, M/A-Com. Avantek receivers

News Services: AP, ABC NewsOne

Ownership: Hubbard Broadcasting Inc. (Group Owner).

Began Operation: July 27, 1953. Sale to present owner by GOCOM Holdings LLC approved by FCC December 28, 2000. Grapevine Communications Inc. merger with GOCOM Communications LLC, forming GOCOM Holdings LLC, approved by FCC November 1, 1999. Sale to Grapevine Communications Inc. by Eastern Broadcasting Corp. approved by FCC July 3, 1997 (Television Digest, Vol. 37:12). Sale to Eastern Broadcasting Corp. approved by FCC August 16, 1994 (Vol. 34:26; 35:8). Sale to Wooster Republican Printing Co. by News-Press & Gazette Co. approved by FCC December 13, 1985 (Vol. 25:44). Sale to News Press & Gazette Co. by Black Hawk Broadcasting approved by FCC September 17, 1980. Previous sale by Chester A. Weseman & associates approved by FCC October 29, 1958 (Vol. 13:6)

Represented (sales): Millennium Sales & Marketing

Represented (legal): Shaw Pittman,

Personnel:

Pat St. George, General Manager.

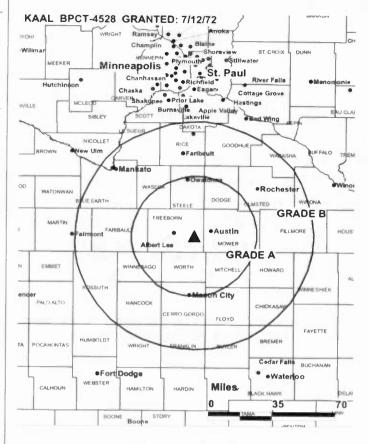
Jeff Bowers, General Sales Manager,

Sue Westphal, Business Manager

Gary Peterson, News Director.

Wendell Nelson, Chief Engineer,

Dan Collado, Promotion Director & Production Manager.



© 2005 Warren Communications News

Lora Lee Bauer, Traffic Manager.

Leo Coyle, Programming Director.

Rates: On request.

City of License: Austin. Station DMA: Rochester, MN-Mason City, IA-Austin, MN.

Rank: 153

GrandTotal

Circulation © 2004 Nielsen. Coverage based on Nielsen study.

Average Daily Circulation (2004)

	I V Households	I V Households	IV Households
Estimated Station Totals * Average Weekly Circulation (2004) Average Daily Circulation (2004)	173,270 73,641	82,970 32,377	256,240 106,018 49,622
Station OMA Total	Cable	Non-cable	Total
	TV Households	TV Households	TV Households
Estimated Station Totals * Average Weekly Circulation (2004) Average Daily Circulation (2004)	92,300 60,429	49,000 26,788	141,300 87,217 43,382
Other OMA Total	Cable	Non-cable	Total
	TV Households	TV Households	TV Households
Estimated Station Totals * Average Weekly Circulation (2004)	80,970	33,970	114,940
	13,212	5.589	18,801

Cable

Non-cable

Total

6,240

^{*}Estimated station totals are sums of the Nielsen TV and Cable TV household estimates for each county in which the station registers viewing of more than 5% as per the Nielsen Survey Methods.

KAAL-DT

Ch. 33

Network Service: ABC.

Grantee: Hubbard Broadcasting Inc., 3415 University Ave., St. Paul, MN 55114-2099.

Studio: 1701 10th Place NE, Austin, MN 55912. Mailing Address: Box 577, Austin, MN 55912.

Phone: 507-437-6666. Fax: 507-433-9560.

E-mail: pstgeorge@kaaltv.com Web Site: http://www.kaaltv.com

Technical Facilities: Channel No. 33 (584-590 MHz). Authorized power: 1000-kw max. visual. Antenna: 968-ft above av. terrain, 904-ft. above ground.

42" 12"

Datum of 1927 (NAD 27) as currently required by the Mass Media Bureau of the FCC.

Longitude

93°

09

Note: Latitude and longitude coordinates shown are based on the North American

Ownership: Hubbard Broadcasting Inc. (Group Owner).

Began Operation: February 20, 2002. Standard Definition. Operating under under Special Temporary Authority at 4.9-kw max. visual.

Represented (sales): Millennium Sales & Marketing.

Personnel:

Pat St. George, General Manager.

Jeff Bowers, General Sales Manager

Sue Westphal, Business Manager.

Gary Peterson, News Director.

Wendell Nelson, Chief Engineer.

Dan Collado, Promotion Director & Production Manager.

Lora Lee Bauer, Traffic Manager.

Lee Coyle, Programming Director.

City of License: Austin. Statlon DMA: Rochester, MN-Mason City, IA-Austin, MN.

Rank: 153.

KFTC

(Satellite of WFTC, Minneapolis-St. Paul)

Ch. 26

Network Service: FOX.

Licensee: Fox Television Stations Inc., 5151 Wisconsin Ave. NW, Washington, DC

20016.

Studio: 11358 Viking Dr., Eden Pralrie, MN 55344.

Mailing Address: 11358 Viking Dr., Eden Prairie, MN 55344.

Phone: 612-379-2929. Fax: 612-379-2900.

E-mail: crueppel@mnfox.com

Technical Facilities: Channel No. 26 (542-548 MHz). Authorized power: 13.8-kw max. visual. Antenna: 512-ft above av. terrain, 476-ft. above ground, 1887-ft. above

sea level.

47° 94° Latitude 21.17" Longitude 48' 04.03"

Transmitter: CR 405 & Summac.

Note: Latitude and longitude coordinates shown are based on the North American Datum of 1927 (NAD 27) as currently required by the Mass Media Bureau of the FCC.

Ownership: Fox Television Stations Inc. (Group Owner).

Began Operation: October 1, 1999. Swapped with WFTC Minneapolis-St. Paul, MN for Fox Television's KMOL-TV San Antonio, TX & KTVX Salt Lake City, UT. FCC approved deal September 21, 2001. Sale to Clear Channel Broadcasting Inc. by Media Properties LP approved by FCC May 27, 1999.

Represented (legal): Hogan & Hartson LLP.

Personnel:

Carol Rueppel, Vice President & General Manager.

Scott Brady, Promotions, Marketing & Creative Services Director.

David Pascua, Research & New Media Director.

Bob Burzillo, National Sales Manager.


Ted Canova, News Director.

Marc Majerus, Chief Engineer,

Mark Cross, Business Manager.

Leslie Keane, Program Director.

City of License: Bernidji. Station DMA: Minneapolis-St. Paul, MN. Rank: 14.



© 2005 Warren Communications News

GrandTotal	Cable	Non-cable	Total
	TV Households	TV Households	TV Households
Estimated Station Totals * Average Weekly Circulation (2004) Average Daily Circulation (2004)	5,510 2,623	9,420 848	14,930 3,471 836

Station DMA Total	Cable	Non-cable	Total
	TV Households	TV Households	TV Households
Estimated Station Totals * Average Weekly Circulation (2004) Average Daily Circulation (2004)	5,510 2,623	9,420 848	14,930 3,471 836

^{*}Estimated station totals are sums of the Nielsen TV and Cable TV household estimates for each county in which the station registers viewing of more than 5% as per the Nielsen Survey Methods.

KQDS-DT Ch. 17

Network Service: IND

Grantee: KQDS Acquisition Corp., Box 9115, Fargo, ND 58106.

Studio: 2001 London Rd., Duluth, MN 55812.

Mailing Address: 2001 London Rd., Duluth, MN 55812.

Phone: 218-728-1622. Fax: 218-728-1557.

E-mail: dhileman@kqdsfox21.tv Web Site: http://www.breshanlink.net

Technical Facilities: Channel No. 17 (488-494 MHz). Authorized power: 1000-kw max. vlsual. Antenna: 981-ft above av. terrain, 763-ft. above ground.

Longitude

46° 92°

47' 07'

37" 03"

Note: Latitude and longitude coordinates shown are based on the North American Datum of 1927 (NAD 27) as currently required by the Mass Media Bureau of the FCC.

Ownership: KQDS Acquisition Corp. (Group Owner).

Began Operation: Station operating under Special Temporary Authority; no on-air date

Represented (sales): Millennium Sales & Marketing.

Personnel:

Dave Hileman, General Manager.

Steve Schuyler, Chief Engineer.

Chuck Schaub, Program Manager.

City of License: Duluth. Station DMA: Duluth, MN-Superior, WI. Rank: 136.

KQDS-TV Ch. 21

Network Service: FOX.

Licensee: KQDS Acquisition Corp., 4015 9th Ave. SW, Fargo, ND 58103.

Studio: 2001 London Rd., Duluth, MN 55812.

Mailing Address: 2001 London Rd., Duluth, MN 55812.

Phone: 218-728-1622. Fax: 218-728-1557.

E-mail: dhileman@kqdsfox21.tv

Web Site: http://www.breshanlink.net

Technical Facilities: Channel No. 21 (512-518 MHz). Authorized power: 550-kw max. visual. Antenna: 932-ft above av. terraln, 716-ft. above ground, 1953-ft. above sea level

Latitude 46° 47' 39' Longitude 92° 07' 03'

Transmitter: 1603 N. First Ave. W.

Digital Facilities: Channel No. 17 (488-494 MHz). Power: 1000-kw max. visual. Antenna: 981-ft above av. terrain, 763-ft. above ground.

Latitude 46° 47' 37" Longitude 92° 07' 03"

FCC Digital File Number: BPCDT-19991028ABI, Granted: June 06, 2001.

Note: Latitude and longitude coordinates shown are based on the North American Datum of 1927 (NAD 27) as currently required by the Mass Media Bureau of the FCC.

Ownership: KQDS Acquisition Corp. (Group Owner).

Began Operation: January 1, 1997. Sale to present owner by Fant Broadcasting Co. LLC approved by FCC September 28, 1998 (Television Digest, Vol. 38:3).

Represented (sales): Millennium Sales & Marketing.

Personnel:

Dave Hileman, General Manager.

Steve Schuyler, Chief Engineer.

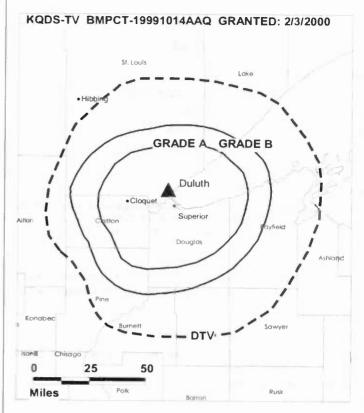
Chuck Schaub, Program Manager.

Rates: On request.

City of License: Duluth. Station DMA: Duluth, MN-Superior, WI. Rank: 136.

Television & Cable Factbook: ONLINE

For information, call 800-771-9202 www.factbookonline.com



© 2005 Warren Communications News

GrandTotal	Cable	Non-cable	Total
	TV Households	TV Households	TV Households
Estimated Station Totals * Average Weekly Circulation (2004) Average Daily Circulation (2004)	85,830 36,083	101,880 32,137	187,710 68,220 23,369

Station DMA Total	Cable	Non-cable	Total
	TV Households	TV Households	TV Households
Estimated Station Totals * Average Weekly Circulation (2004) Average Daily Circulation (2004)	80,030 34,513	90,010 30,813	170,040 65,326 22,835

Other DMA Total	Cable	Non-cable	Total
	TV Households	TV Households	TV Households
Estimated Station Totals * Average Weekly Circulation (2004) Average Daily Circulation (2004)	5,800 1,570	11,870 1,324	17,670 2,894 534

^{*}Estimated station totals are sums of the Nielsen TV and Cable TV household estimates for each county in which the station registers viewing of more than 5% as per the Nielsen Survey Methods.

WDIO-DT Ch. 43

Network Service: ABC

Grantee: WDIO-TV LLC, 10 Observation Rd., Duluth, MN 55811.

Studio: 10 Observation Rd., Duluth, MN 55811. Mailing Address: Box 16897, Duluth, MN 55816.

Phone: 218-727-6864; 800-477-1013. Fax: 218-727-4415.

E-mail: rspellerberg@wdio.com Web Site: http://www.wdio.com

Technical Facilities: Channel No. 43 (644-650 MHz). Authorized power: 1000-kw max. visual. Antenna: 879-ft above av. terrain, 696-ft. above ground.

15"

Latitude Longitude 46°

21

Note: Latitude and longitude coordinates shown are based on the North American Datum of 1927 (NAD 27) as currently required by the Mass Media Bureau of the FCC.

News Services: AP, Conus.

Dwnership: Hubbard Broadcasting Inc. (Group Owner).

Began Dperation: September 18, 2002. HIgh Definition. Operating under Special Temporary Authority at 54-kw max. visual.

Represented (sales): Petry Television Inc.

Personnel:

George Couture, Vice President & General Manager.

Ray Spellerberg, Director of Sales.

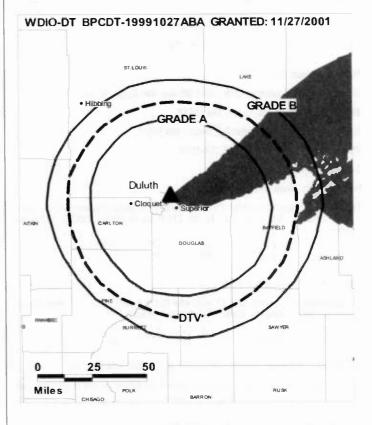
Steve Goodspeed, News Director.

Mike Hatelstad, Chlef Engineer.

Peggy Scandin, Business Manager.

David Poirier, Program Director.

Jeff Laundergan, Promotion Director.



© 2005 Warren Communications News

Jesse Porter, Production Director.

Diane Sargent, Traffic Manager.

City of License: Duluth. Station DMA: Duluth, MN-Superior, Wl. Rank: 136.

WDIO-TV Ch. 10 (Operates satellite WIRT, Hibbing)

Network Service: ABC.

Licensee: WDIO-TV LLC, 3415 University Ave., St. Paul, MN 55114.

Studio: 10 Observation Rd., Duluth, MN 55811 Mailing Address: Box 16897, Duluth, MN 55816.

Phone: 218-727-6864; 800-477-1013. Fax: 218-727-4415.

E-mail: rspellerberg@wdlo.com Web Site: http://www.wdio.com

Technical Facilities: Channel No. 10 (192-198 MHz). Authorized power: 316-kw visual, 31.6-kw aural. Antenna: 987-ft above av. terrain, 789-ft. above ground,

2000-ft, above sea level.

Latitude Longitude

Transmitter: 10 Observation Rd., Duluth,

Digital Facilities: Channel No. 43 (644-650 MHz). Power: 1000-kw max. visual.

Antenna: 879-ft above av. terrain, 696-ft. above ground.

Latitude Longitude

92°

FCC Digital File Number: BPCDT-19991027ABA. Granted: November 27, 2001.

Note: Latitude and longitude coordinates shown are based on the North American Datum of 1927 (NAD 27) as currently required by the Mass Media Bureau of the FCC.

Satellite Earth Stations: Transmitter RCA; Scientific-Atlanta, 5-meter Ku-band; Andrew, 7.3-meter C-band; Avantek receivers.

News Services: SNN, Conus, AP, ABC NewsOne

Ownership: Hubbard Broadcasting Inc. (Group Owner).

Began Operation: January 24, 1966. Sale to Harcourt Brace Jovanovich Inc. by Frank P. Befera, et al., approved by FCC March 23, 1978 (Television Digest, Vol. 17:28). Sale to Hubbard Broadcasting approved by FCC November 27, 1987 (Vol. 27:33).

Represented (sales): Petry Television Inc.

Represented (legal): Holland & Knight

Represented (engineering): du Trell, Lundin & Rackley Inc.

Personnel:

George Couture, Vice President & General Manager.

Ray Spellerberg, Director of Sales.

Steve Goodspeed, News Director.

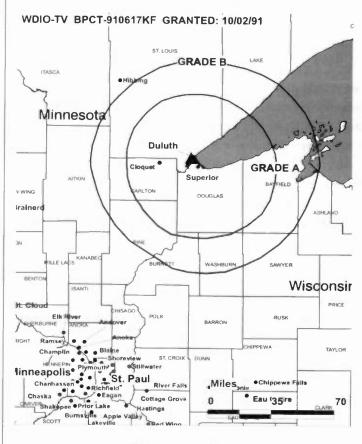
Mike Hatlestad, Chief Engineer

Peggy Scandin, Business Manager.

David Poirier, Program Director.

Jeff Laundergan, Promotion Director.

Jesse Porter, Production Manager,



© 2005 Warren Communications News

Diane Sargent, Traffic Manager.

Rates: On request.

City of License: Duluth. Station DMA: Duluth, MN-Superior, Wl. Rank: 136.

GrandTotal	Cable TV Households	Non-cable TV Households	Total TV Households
Estimated Statlon Totals * Average Weekly Circulation (2004) Average Daily Circulation (2004)	83,710 42,342	107,670 51,404	191,380 93,746 47,094
Station OMA Total	Cable	Non-cable	Total

Station OMA Total	Cable	Non-cable	Total
	TV Households	TV Households	TV Households
Estimated Station Totals * Average Weekly Circulation (2004) Average Daily Circulation (2004)	80,030 41,115	88,900 48,389	168,930 89,504 45,630

Other OMA Total	Cable	Non-cable	Total
	TV Households	TV Households	TV Households
Estimated Station Totals * Average Weekly Circulation (2004) Average Daily Circulation (2004)	3,680 1,227	18,770 3,015	22,450 4,242 1,464

^{*}Estimated station totals are sums of the Nielsen TV and Cable TV household estimates for each county in which the station registers viewing of more than 5% as per the Nielsen Survey Methods

Minnesota — Duluth-Superior, Wisconsin

KDLH Ch. 3

Network Service: CBS.

Licensee: NVG-Duluth II LLC, 3500 Lenox Rd., Suite 640, Atlanta, GA 30326.

Studio: 425 W. Superior St., Duluth, MN 55802.

Mailing Address: 425 W. Superior St., Duluth, MN 55802.

Phone: 218-733-0303. Fax: 218-727-2332.

E-mail: dmesser@kdlh.com

Web Site: http://www.kdlh.com/

Technical Facilities: Channel No. 3 (60-66 MHz). Authorized power: 100-kw visual, 10-kw aural. Antenna: 990-ft above av. terrain, 816-ft. above ground, 2049-ft.

above sea level.

Latitude Longitude 46°

47'

07" 15"

Transmitter: 3 Observation Rd. & 11th St.

Digital Facilities: Channel No. 33 (584-590 MHz). Power: 505.5-kw max. visual. Antenna: 991-ft above av. terrain, 761-ft. above ground.

Latitude

46°

7' 15

FCC Digital File Number: BPCDT-19991028ADK. Granted: May 12, 2000.

Note: Latitude and longitude coordinates shown are based on the North American Datum of 1927 (NAD 27) as currently required by the Mass Media Bureau of the FCC.

Satellite Earth Stations: Transmitter RCA; Harris, 3.8-meter Ku-band; Scientific-Atlanta, 4.6-meter C-band; M/A-Com, 5-meter C-band; Scientific-Atlanta, 7-meter C-band; Scientific-Atlanta, Microdyne receivers.

News Services: Fox NewsEdge, CNN Newsource, CBS Newspath, AP.

Ownership: New Vision Group LLC (Group Owner).

Began Operation: March 14, 1954. Sale to WGN Inc. by Red River BroadcastIng (Dalton LeMasurier family) approved by FCC December 7, 1960 (Televislon Digest, Vol. 16:34, 50). Sale to Palmer Broadcasting by WGN Inc. approved by FCC January 10, 1979 (Vol. 18:30). Sale to Benedek Broadcasting Co. LLC by Palmer Broadcasting approved by FCC May 23, 1985 (Vol. 25:24). Sale to Chelsey Broadcasting Co. LLC by Benedek Broadcasting Co. LLC approved by FCC August 29, 2002 (Vol. 42:14). Sale to present owner by Chelsey Broadcasting Co. LLC approved by FCC February 6, 2004. Sale to Malara Broadcast Group of Duluth Licensee LLC pends.

Represented (sales): Blair Television.

Represented (legal): Drinker Biddle & Reath LLP.

Personnel:

Debra Messer, Vice President & General & Station Manager.

Christi Corbitt, Promotion Director.

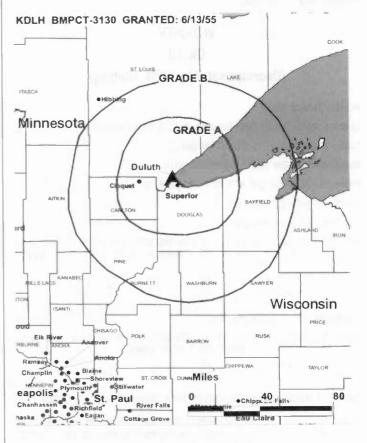
Jeff Reinarz, Production Manager & Creative Services Director.

Mary Gordon, Traffic Manager.

Merry Wallen, General Sales Manager.

Wendy Gustofson, National Sales Manager.

Jim Wiznlewski, News Director



© 2005 Warren Communications News

Terry A. Van Dell, Engineering Director.

Michelle Immersall, Business Manager.

Highest 30 Sec. Rate: \$700.

City of License: Duluth. Station DMA: Duluth, MN-Superior, Wl. Rank: 136.

GrandTotal	Cable	Non-cable	Total
	TV Households	TV Households	TV Households
Estimated Station Totals * Average Weekly Circulation (2004) Average Daily Circulation (2004)	84,060 58,080	98,790 55,854	182,850 113,934 60,754

Station DMA Total	Cable	Non-cable	Total
	TV Households	TV Households	TV Households
Estimated Station Totals * Average Weekly Circulation (2004) Average Daily Circulation (2004)	80,030 56,637	88,900 54,003	168,930 110,640 59,027

Other DMA Total	Cable	Non-cable	Total
	TV Households	TV Households	TV Households
Estimated Station Totals * Average Weekly Circulation (2004) Average Daily Circulation (2004)	4,030 1,443	9,890 1,851	13,920 3,294 1,727

^{*}Estimated statlon totals are sums of the Nielsen TV and Cable TV household estimates for each county in which the station registers viewing of more than 5% as per the Nielsen Survey Methods.

Minnesota — Duluth-Superior, Wisconsin

KDLH-DT Ch. 33

Network Service: CBS.

Grantee: NVG-Duluth II LLC, 3500 Lenox Rd., Suite 640, Atlanta, GA 30326.

Studio: 425 W. Superior St., Duluth, MN 55802.

Mailing Address: 425 W. Superior St., Duluth, MN 55802.

Phone: 218-733-0303. Fax: 218-727-2332.

E-mail: dmesser@kdlr.com Web Site: http://www.kdlh.com

Technical Facilities: Channel No. 33 (584-590 MHz). Authorized power: 505.5-kw

max. visual. Antenna: 991-ft above av. terrain, 761-ft. above ground.

Latitude Longitude 46° 92° 47' 07' 07" 15"

Note: Latitude and longitude coordinates shown are based on the North American Datum of 1927 (NAD 27) as currently required by the Mass Media Bureau of the FCC.

Ownership: New Vision Group LLC (Group Owner)

Began Operation: Station operating under Special Temporary Authority; no on-air date.

Represented (legal): Drinker Biddle & Reath LLP.

Represented (sales): Blair Television.

Personnel:

Debra Messer, Vice President & General & Station Manager.

Christi Corbett, Promotion Director.

Jeff Rinarz, Production Manager & Creative Services Director.

Mary Gordon, Traffic Manager.

Merry Wallin, General Sales Manager.

Wendy Gustofson, National Sales Manager.

Jim Wizniewski, News Director.

Terry Van Dell, Chief Engineer.

Michelle Immersal, Business Manager.

City of License: Duluth. Station DMA: Duluth, MN-Superior, Wl. Rank: 136.

WIRT Ch. 13 (Satellite of WDIO, Duluth)

Network Service: ABC.

Licensee: WDIO-TV LLC, 3415 University Ave., St. Paul, MN 55114.

Studio: 10 Observation Rd., Duluth, MN 55811 Mailing Address: Box 16897, Duluth, MN 55816

Phone: 218-727-6864; 800-477-1013. Fax: 218-727-4415.

E-mail: rspellerberg@wdio.com Web Site: http://www.wdio.com

Technical Facilities: Channel No. 13 (210-216 MHz). Authorized power: 125-kw visual, 12.5-kw aural. Antenna: 666-ft above av. terrain, 517-ft. above ground,

2123-ft. above sea level.

Latitude 18" Longitude

Transmitter: Maple Hill, Hibbing

Digital Facilities: Channel No. 36 (602-608 MHz). Power: 524-kw max. visual. Antenna: 692-ft above av. terrain, 495-ft. above ground.

Latitude 92° Longitude

FCC Digital File Number: BPCDT-19991027ABC. Granted: June 01, 2001.

Note: Latitude and longitude coordinates shown are based on the North American Datum of 1927 (NAD 27) as currently required by the Mass Media Bureau of the FCC.

News Services: Conus, AP.

Ownership: Hubbard Broadcasting Inc. (Group Owner).

Began Operation: August 31, 1967.

Represented (sales): Petry Television Inc.

Represented (legal): Holland & Knight.

Personnel:

George Couture, Vice President & General Manager.

Ray Spellerberg, Director of Sales.

Steve Goodspeed, News Director.

Mike Hatelstad, Chief Englneer

Peggy Scandin, Business Manager.

David Poirier, Program Director.

Jeff Laundergan, Promotion Director.

Jesse Porter, Production Manager

Diane Sargent, Traffic Manager.

Rates: On request.



© 2005 Warren Communications News

City of License: Hibbing. Station DMA: Duluth, MN-Superior, WI. Rank: 136.

GrandTotal	Cable	Non-cable	Total
	TV Households	TV Households	TV Households
Estimated Station Totals * Average Weekly Circulation (2004) Average Dally Circulation (2004)	54,030 16,451	67,420 10,162	121,450 26,613 14,732

Station DMA Total	Cable	Non-cable	Total
	TV Households	TV Households	TV Households
Estimated Station Totals * Average Weekly Circulation (2004) Average Daily Circulation (2004)	48,520 14,704	53,070 9,247	101,590 23,951 13,907

Other DMA Total	Cable	Non-cable	Total
	TV Households	TV Households	TV Households
Estimated Station Totals * Average Weekly Circulation (2004) Average Daily Circulation (2004)	5,510 1,747	14,350 915	19,860 2,662 825

^{*}Estimated station totals are sums of the Nielsen TV and Cable TV household estimates for each county in which the station registers viewing of more than 5% as per the Nielsen Survey Methods.

Minnesota — Hibbing

Ch. 36

Network Service: ABC

Grantee: WDIO-TV LLC, 10 Observation Rd., Duluth, MN 55811.

Studio: 10 Observation Rd., Duluth, MN 55811.

Mailing Address: 10 Observation Rd., Duluth, MN 55811.

Phone: 218-727-6864; 800-477-1013. Fax: 218-727-4415.

E-mail: rspellerberg@wdio.com Web Site: http://www.wdio.com

Technical Facilities: Channel No. 36 (602-608 MHz). Authorized power: 524-kw max. visual. Antenna: 692-ft above av. terraln, 495-ft. above ground.

Latitude Longitude

15"

Note: Latitude and longitude coordinates shown are based on the North American Datum of 1927 (NAD 27) as currently required by the Mass Media Bureau of the FCC.

Ownership: Hubbard Broadcasting Inc. (Group Owner).

Began Operation: September 18, 2002. High Definition. Operating under Special Temporary Authority at 143-kw max. visual.

Personnel:

George Couture, Vice President & General Manager.

Ray Spellerberg, Director of Sales.

Steve Goodspeed, News Director.

Mike Hatlestad, Chief Engineer.

Peggy Scandin, Business Manager.

David Polrier, Program Director.

Jeff Laundergan, Promotion Director.

Jesse Porter, Production Manager.

Diane Sargent, Traffic Manager.

City of License: Hibbing. Station DMA: Duluth, MN-Superior, Wl. Rank: 136.

KRII

Ch. 11

Network Service: NBC.

Licensee: Channel 11 License Inc., 28th Floor, 767 3rd Ave., c/o Granite Broadcasting Corp., New York, NY 10017.

Studio: 246 S. Lake Avenue, Duluth, MN 55802.

Mailing Address: 246 S. Lake Ave., Duluth, MN 55802.

Phone: 218-720-9600; 212-826-2530. Fax: 218-720-9660.

Technical Facilities: Channel No. 11 (198-204 MHz). Authorized power: 316-kw visual, 31.6-kw aural. Antenna: 657-ft above av. terrain, 607-ft. above ground, 1970-ft. above sea level.

uve sea level.

Latitude Longitude 47°

51' 39.30" 56' 46.00"

Transmitter: S of State Rte. 217, 3.7-mi. E of Little Fork.

Note: Latitude and longitude coordinates shown are based on the North American Datum of 1927 (NAD 27) as currently required by the Mass Media Bureau of the FCC.

Ownership: Anthony J. Fant (Group Owner); Granite Broadcasting Corp. (Group Owner).

Began Operation: November 30, 2002.

Represented (legal): Akin, Gump, Strauss, Hauer & Feld LLP.

Personnel:

Robert J. Wilmers, President & General Manager.

Kelly Mallory, Traffic Manager.

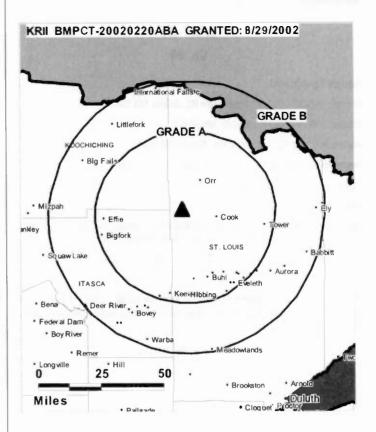
Carl Keller, General Sales Manager.

Todd Wentworth, Local Sales Manager.

Derrick Hinds, News Director.

Rita Johnsen, Business Manager.

Barbara Wentworth, Program Manager.



© 2005 Warren Communications News

City of License: International Falls. Station DMA: Duluth, MN-Superior, WI.

Rank: 136.

KEYC-DT Ch. 38

Network Service: CBS.

Grantee: United Communications Corp., 715 58th St., Kenosha, WI 53140.

Studio: 1570 Lookout Dr., North Mankato, MN 56002.

Mailing Address: Box 128, North Mankato, MN 56002.

Phone: 507-625-7905. Fax: 507-625-5745.

E-mail: keyc@keyc.com

Web Site: http://www.keyc.com

Technical Facilities: Channel No. 38 (614-620 MHz), Authorized power: 1000-kw max. visual. Antenna: 954-ft above av. terrain, 972-ft. above ground, 2023-ft. above

sea level

Latitude 43° 56' 13" Longitude 94° 24' 38"

Note: Latitude and longitude coordinates shown are based on the North American Datum of 1927 (NAD 27) as currently required by the Mass Media Bureau of the FCC.

News Service: AP.

Ownership: United Communications Corp. (Group Owner).

Began Operation: Station operating under Special Temporary Authority; no on-air date

Represented (sales): Continental Television Sales.

Represented (legal): Wood, Maines & Brown Chartered.

Represented (engineering): Cavell, Mertz & Davis Inc.

Personnel:

Dennis Wahlstrom, Vice President, General Manager & National Sales Manager.

Jeff Poole, Production Manager.

Sue Briggs, Traffic Manager.

Merv Steffen, Chief Engineer.

Jan Ellanson, Operations Manager.

John Ginther, Local Sales Manager.

Dan Ruiter, News Director.

Sharon Freitag, Business Manager.

Highest 30 Sec. Rate: \$650.

City of License: Mankato. Station DMA: Mankato, MN. Rank: 199.

KEYC-TV Ch. 12

Network Service: CBS.

Licensee: United Communications Corp., Box 128, Mankato, MN 56002.

Studio: 1570 Lookout Dr., North Mankato, MN 56002.

Mailing Address: Box 128, North Mankato, MN 56002

Phone: 507-625-7905. Fax: 507-625-5745.

E-mail: keyc@keyc.com

Web Site: http://www.keyc.com

Technical Facilities: Channel No. 12 (204-210 MHz). Authorized power: 316-kw visual, 47.4-kw aural. Antenna: 1040-ft above av. terraln, 1116-ft. above ground, 2163-ft. above sea level.

Latitude 43° 56' 14" Longitude 94° 24' 41"

Transmitter: 1.6-mi. NE of LewIsville.

Digital Facilities: Channel No. 38 (614-620 MHz). Power: 1000-kw max. visual. Antenna: 954-ft above av. terrain, 972-ft. above ground, 2023-ft. above sea level.

Latitude 43° 56' 13" Longitude 94° 24' 38"

FCC Digital File Number: BMPCDT-20000321AAO. Granted: October 25, 2001.

Note: Latitude and longitude coordinates shown are based on the North American Datum of 1927 (NAD 27) as currently required by the Mass Media Bureau of the FCC.

Satellite Earth Stations: Transmitter RCA; Scientific-Atlanta, 7-meter C-band; DH Satellite, 4.2-meter KC-band; Vertex, 4.6-meter Ku-band; Scientific-Atlanta, 4.6-meter C-band; M/A-Com, Scientific-Atlanta, Standard Communications receivers.

News Services: CBS Newspath, AP.

Ownership: United Communications Corp. (Group Owner).

Began Operation: October 5, 1960. Sale to present owner by Lee Enterprises approved by FCC August 26, 1977 (Television Digest, Vol. 17:25).

Represented (sales): Continental Television Sales.

Represented (legal): Wood, Maines & Brown Chartered.

Personnel:

Dennis Wahlstrom, Vice President, General Manager & National Sales Manager.

Jeff Poole, Production Manager.

Sue Briggs, Traffic Manager.

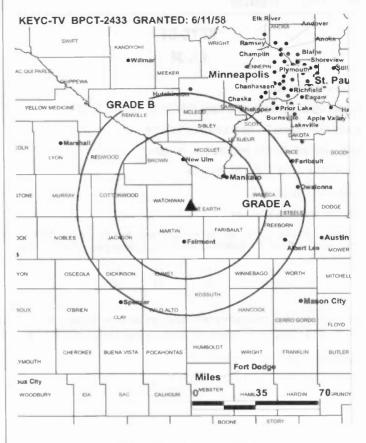
Jan Ellanson, Operations Manager.

John Ginther, Local Sales Manager.

Dan Ruiter, News Director.

Merv Steffen, Chief Engineer.

Sharon Freitag, Business Manager.



© 2005 Warren Communications News

Highest 30 Sec. Rate: \$600.

City of License: Mankato. Station DMA: Mankato, MN. Rank: 199.

GrandTotal	Cable	Non-cable	Total
	TV Households	TV Households	TV Households
Estimated Station Totals * Average Weekly Circulation (2004) Average Daily Circulation (2004)	102,270 51,914	72,940 26,066	175,210 77,980 41,856
Station DMA Total	Cable	Non-cable	Total
	TV Households	TV Households	TV Households
Estimated Station Totals * Average Weekly Circulation (2004) Average Daily Circulation (2004)	36,040 25,420	15,420 11,413	51,460 36,833 21,570
Other DMA Total	Cable	Non-cable	Total
	TV Households	TV Households	TV Households
Estimated Station Totals * Average Weekly Circulation (2004) Average Daily Circulation (2004)	66,230 26,494	57,520 14,653	123,750 41,147 20,286

^{*}Estimated station totals are sums of the Nielsen TV and Cable TV household estimates for each county in which the station registers viewing of more than 5% as per the Nielsen Survey Methods.

Minnesota — Minneapolis

KSTC-DT

Ch. 44

Network Service: IND.

Grantee: KSTC-TV LLC, 3415 University Ave., St. Paul, MN 55114-2099.

Studio: 3415 University Ave. SE, St. Paul, MN 55114-2099.

Mailing Address: 3415 University Ave. SE, St. Paul, MN 55114-2099.

Phone: 651-645-4500. Fax: 651-642-4172.

E-mail: Sanderson@hbi.com

Web Site: http://www.kstc45.com

Technical Facilities: Channel No. 44 (650-656 MHz). Authorized power: 1000-kw

max. visual. Antenna: 1411-ft above av. terrain, 1316-ft. above ground.

Latitude Longitude 45° 93° 03'

45"

Note: Latitude and longitude coordinates shown are based on the North American Datum of 1927 (NAD 27) as currently required by the Mass Media Bureau of the FCC.

Ownership: Hubbard Broadcasting Inc. (Group Owner).

Began Operation: Station operating under Special Temporary Authority; no on-air date

Represented (sales): Petry Television Inc.

Personnel:

Joe Johnson, Promotion Director.

Dan Miller, Traffic Manager.

Susan Anderson, Station Manager.

Fran Perpich-Hedtke, General Sales Manager.

Dick Rice, Chief Engineer.

Glenna Sorensen, Business Manager.

Mike Smith, Program Director & Production Manager.

City of License: Minneapolis. Station DMA: Minneapolis-St. Paul, MN. Rank: 14.

KSTC-TV Ch. 45

Network Service: IND.

Licensee: KSTC-TV LLC, 3415 University Ave., St. Paul, MN 55114-2099.

Studio: 3415 University Ave. SE, St. Paul, MN 55114-2099

Mailing Address: 3415 University Ave. SE, St. Paul, MN 55114-2099.

Phone: 651-645-4500. Fax: 651-642-4172.

E-mail: sanderson@hbi.com

Web Site: http://www.kstc45.com

Technical Facilities: Channel No. 45 (656-662 MHz). Authorized power: 5000-kw visual. Antenna: 1411-ft above av. terrain, 1316-ft. above ground, 2316-ft. above

sea level.

Latitude 45° 03' 45' Longitude 93° 08' 21'

Digital Facilities: Channel No. 44 (650-656 MHz). Power: 1000-kw max. visual.

Antenna: 1411-ft above av. terrain, 1316-ft. above ground.

Latitude 45° 03' 45' Longitude 93° 08' 21'

Note: Latitude and longitude coordinates shown are based on the North American Datum of 1927 (NAD 27) as currently required by the Mass Media Bureau of the FCC.

Satellite Earth Station: Transmitter PYE; United Satellite Systems, 4.5-meter C-band.

Ownership: Hubbard Broadcasting Inc. (Group Owner).

Began Operation: June 18, 1994. Sale to present owner by KVBM Television Inc. approved by FCC February 18, 2000 (Television Digest, Vol. 39:42).

Represented (sales): Petry Television Inc.

Represented (legal): Holland & Knight LLP

Represented (engineering): du Treil, Lundin & Rackley Inc.

Personnel:

Joe Johnson, Promotion Director.

Dan Miller, Traffic Manager.

Susan Anderson, Station Manager.

Fran Perpich-Hedtke, General Sales Manager.

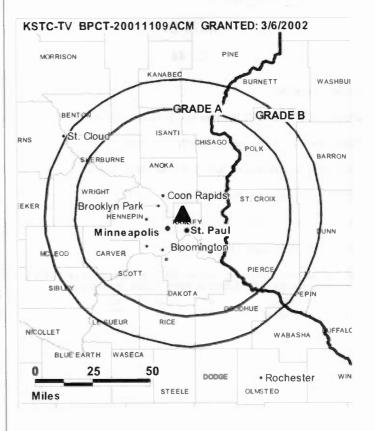
Dick Rice, Chief Engineer.

Glenna Sorensen, Business Manager.

Mike Smith, Program Director & Production Manager.

Rates: On request

City of License: Minneapolis. Station DMA: Minneapolis-St. Paul, MN. Rank: 14.



© 2005 Warren Communications News

Circulation © 2004 Nielsen. Coverage based on Nielsen study.

GrandTotal	Cable TV Households	Non-cable TV Households	Total TV Households
Estimated Station Totals * Average Weekly Circulation (2004) Average Daily Circulation (2004)	811,880 127,441	649,660 133,251	1,461,540 260,692 66,656
	2 11		

Station DMA Total	Cable	Non-cable	Total
	TV Households	TV Households	TV Households
Estimated Station Totals * Average Weekly Circulation (2004) Average Daily Circulation (2004)	801,690 125,570	635,740 132,064	1,437,430 257,634 65,960

Other DMA Total	Cable	Non-cable	Total
	TV Households	TV Households	TV Households
Estimated Station Totals * Average Weekly Circulation (2004) Average Daily Circulation (2004)	10,190 1,871	13,920 1,187	24,110 3,058 696

^{*}Estimated station totals are sums of the Nielsen TV and Cable TV household estimates for each county in which the station registers viewing of more than 5% as per the Nielsen Survey Methods.

KARE Ch. 11

Network Service: NBC.

Licensee: Multimedia Holdings Corp., 1101 N. Central Ave., Phoenix, AZ 85004

Studio: 8811 Olson Memorial Hwy., Minneapolis, MN 55427.

Mailing Address: 8811 Olson Memorial Hwy., Minneapolis, MN 55427.

Phone: 763-546-1111. Fax: 763-797-7371.

E-mail: nbeardsley@kare11.com Web Site: http://www.kare11.com

Technical Facilities: Channel No. 11 (198-204 MHz). Authorized power: 316-kw visual, 31.6-kw aural. Antenna: 1530-ft above av. terrain, 1438-ft. above ground,

2435-ft. above sea level.

Latitude 45° 03' 44" Longitude 93° 08' 21.3"

Transmitter: 960 W. County Rd. F, Shoreview.

Digital Facilities: Channel No. 35 (596-602 MHz), Power; 1000-kw max. visual Antenna: 1427-ft above av. terrain, 1339-ft. above ground, 2333-ft. above sea level.

Latitude 45° 03' 44" Longitude 93° 08' 21"

FCC Digital File Number: BMPCDT-20000501ADL. Granted: August 30, 2001.

Note: Latitude and longitude coordinates shown are based on the North American Datum of 1927 (NAD 27) as currently required by the Mass Media Bureau of the FCC.

Multichannel TV Sound: Stereo only.

Satellite Earth Stations: Transmitter RCA; Harris, 3-meter; Vertex, 6-meter; Harris, 6-meter; Sclentific-Atlanta, 10-meter; Sclentific-Atlanta, Harris, DX Engineering receivers.

SNG Mobile Dish: RSI, 2.4-meter Ku-band.

News Services: UPI, Nexus, AP.

Ownership: Gannett Broadcasting Group (Group Owner).

Began Operation: September 1, 1953. Sale to present owner by Metromedia Inc. approved by FCC February 17, 1983 (Television Digest, Vol. 22:35). Sale to Metromedia by Chris-Craft Industries approved by FCC June 14, 1972 (Vol. 11:31; 12:26). Sale to Chris-Craft by Time-Life Broadcasting Inc. approved by FCC August 24, 1964 (Vol. 4:35). Sale to Time-Life by H. M. Bitner Interests approved by FCC April 17, 1957 (Vol. 12:50, 51; 13:16). Bitner group acquired time-sharing WTCN-TV & WMIN-TV, with radio WTCN, and made WTCN-TV into full-time outlet after FCC approved sale April 6, 1955 (Vol. 11:5, 15).

Represented (sales): Blair Television.

Represented (legal): Reed, Smith, Shaw & McClay

Personnel:

Laurie Boyce, Program Coordinator.

Sue Reimer, Community Affairs & Human Resources Manager.

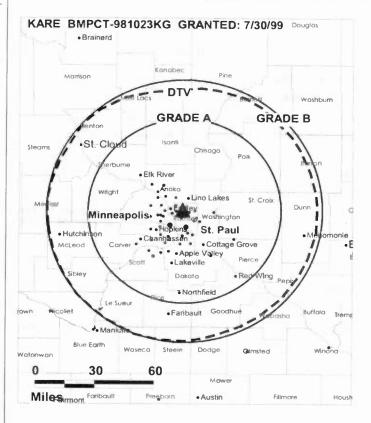
Tim Stanko, Marketing & Promotion Manager.

Amanda Sween, Research Analyst

Joyce Wade, Traffic Manager.

John Remes, President & General Manager.

Paula Flom, Business Manager



© 2005 Warren Communications News

Jeff Phillips, Technology & Operations Director

Jill Altmeyer, Accounting Manager.

Rates: On request.

GrandTotal

City of License: Minneapolis. Station DMA: Minneapolis-St. Paul, MN. Rank: 14.

Non-cable

Total

19.305

Circulation © 2004 Nielsen, Coverage based on Nielsen study.

Average Daily Circulation (2004)

	TV Households	TV Households	TV Households
Estimated Station Totals * Average Weekly Circulation (2004) Average Daily Circulation (2004)	933,870 667,507	724,150 536,859	1,658,020 1,204,366 662,408
Station DMA Total	Cable	Non-cable	Total
	TV Households	TV Households	TV Households
Estimated Station Totals * Average Weekly Circulation (2004) Average Daily Circulation (2004)	866,170 637,702	683,960 524,993	1,550,130 1,162,695 643,103
Other DMA Total	Cable	Non-cable	Total
	TV Households	TV Households	TV Households
Estimated Station Totals * Average Weekly Circulation (2004)	67,700	40,190	107,890
	29,805	11,866	41,671

^{*}Estimated station totals are sums of the Nielsen TV and Cable TV household estimates for each county in which the station registers viewing of more than 5% as per the Nielsen Survey Methods.

Minnesota — Minneapolis-St. Paul

KARE-DT Ch. 35

Network Service: NBC.

Licensee: Multimedia Holdings Corp., 1101 N. Central Ave., Phoenix, AZ 85004.

Studio: 8811 Olson Memorial Hwy., Minneapolls, MN 55427.

Mailing Address: 8811 Olson Memorial Hwy., Minneapolis, MN 55427.

Phone: 763-546-1111. Fax: 763-797-7371.

E-mail: nbeardsley@kare11.com Web Site: http://www.kare11.com

Technical Facilities: Channel No. 35 (596-602 MHz). Authorized power: 1000-kw max. visual. Antenna: 1427-ft above av. terrain, 1339-ft. above ground, 2333-ft.

above sea level.

Latitude Longitude 45°

03'

44" 21"

Transmitter: 960 County Rd. F, Shoreview.

Note: Latitude and longitude coordinates shown are based on the North American Datum of 1927 (NAD 27) as currently required by the Mass Media Bureau of the FCC.

Ownership: Gannett Broadcasting Group (Group Owner).

Began Operation: August 29, 2001. High Definition.

Represented (sales): Blair Television.

Represented (engineering): Cavell, Mertz & Davis Inc.

Personnel:

Laurie Boyce, Program Coordinator.

Sue Reimer, Community Affairs & Human Resources Manager.

Tim Stanko, Marketing & Promotion Manager.

Amanda Sween, Research Analyst.

Joyce Wade, Traffic Manager.

John Remes, President & General Manager.

Jeff Phillips, Technology & Operations Director.

Jill Altmeyer, Accounting Manager.

City of License: Minneapolis. Station DMA: Minneapolis-St. Paul, MN. Rank: 14.

KMSP-DT Ch. 26

Network Service: FOX.

Licensee: Fox Television Stations Inc., 5151 Wisconsin Ave. NW, Washington, DC 20016.

Studio: 11358 Viking Dr., Eden Prairie, MN 55344-7258.

Mailing Address: 11358 Viking Dr., Eden Prairie, MN 55344-7258.

Phone: 952-944-9999. Fax: 952-942-0286.

E-mail: upn9@kmsp.com

Web Site: http://www.kmsp.com

Technical Facilities: Channel No. 26 (542-548 MHz). Authorized power: 691-kw max. visual. Antenna: 1362-ft above av. terrain, 1365-ft. above ground.

Latitude Longitude 45°

03'

30" 27"

Note: Latitude and longitude coordinates shown are based on the North American Datum of 1927 (NAD 27) as currently required by the Mass Media Bureau of the FCC.

Ownership: Fox Television Stations Inc. (Group Owner).

Began Operation: June 19, 2000. Standard Definition.

Personnel:

Carol Rueppel, Vice President & General Manager.

Scott Brady, Promotion Director.

John Dunn, Assistant Creative Services Director.

Jayne Beauchaine, Traffic Manager.

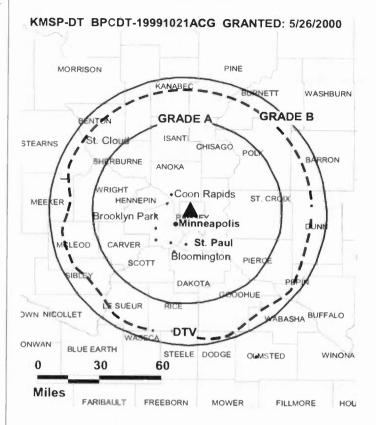
Gretchen Mattson, Local Sales Manager.

Tricia Garzin, Local Sales Manager.

Bob Burzillo, National Sales Manager.

Brett Burke, National Sales Manager.

Ted Canova, News Director.



© 2005 Warren Communications News

Marc Majerus, Engineering Director.

Leslie Keane, Program & Research Director.

Rates: On request.

City of License: Minneapolis. Station DMA: Minneapolis-St. Paul, MN. Rank: 14.

KMSP-TV Ch. 9

Network Service: FOX

Licensee: Fox Television Stations Inc., 5151 Wisconsin Ave. NW, Washington, DC 20016.

Studio: 11358 Viking Dr., Eden Prairie, MN 55344-7258

Mailing Address: 11358 Viking Dr., Eden Prairie, MN 55344-7258.

Phone: 952-944-9999. Fax: 952-942-0286

E-mail: upn9@kmsp.com

Web Site: http://www.kmsp.com/

Technical Facilities: Channel No. 9 (186-192 MHz). Authorized power: 316-kw visual, 38-kw aural. Antenna: 1427-ft above av. terrain, 1430-ft. above ground, 2339-ft. above sea level.

> Latitude Longitude 939

Transmitter: 550 Gramsie Rd., Shoreview

Digital Facilities: Channel No. 26 (542-548 MHz). Power: 691-kw max. visual. Antenna: 1362-ft above av. terrain, 1365-ft. above ground

> Latitude Longitude 939 07

FCC Digital File Number: BPCDT-19991021ACG. Granted: May 15, 2000

Note: Latitude and longitude coordinates shown are based on the North American Datum of 1927 (NAD 27) as currently required by the Mass Media Bureau of the FCC.

Satellite Earth Stations: Transmitter RCA; Scientific-Atlanta, 4.5-meter Ku-band; Andrew, 4.5-meter KC-band; Scientific-Atlanta, 5-meter C-band; Scientific-Atlanta, Microdyne, Harris receivers.

News Service: CNN Newsource.

Ownership: Fox Television Stations Inc. (Group Owner).

Began Operation: January 9, 1955. Sale to United TV Inc. by Minneapolis Tower Co. (Morris T. Baker) approved by FCC May 23, 1956 (Television Digest, Vol. 12:14, 16, 21). Sale of 75% to National Telefilm Assoc. Inc. approved by FCC November 20, 1957 (Vol. 13:34, 47). Sale to NTA of additional 25% held by Loew's Inc. (MGM) approved by FCC February 1958 (Vol. 14:7). Sale to 20th Century-Fox TV Inc. by NTA approved by FCC October 29, 1959 (Vol. 15:34, 44). United Television Inc. acquired 100% of stock from 20th Century-Fox June 8, 1981. Sale to present owner by United Television Inc. approved by FCC July 23, 2001 (Television Digest, Vol. 43:44). 40:34; 41:31)

Represented (sales): Fox Station Sales.

Represented (legal): Wilmer, Cutler & Pickering

Represented (engineering): Lohnes & Culver.

Personnel:

Carol Rueppel, Vice President & General Manager

Scott Brady, Promotion Director.


John Dunn, Assistant Creative Services Director.

Jayne Beauchaine, Traffic Manager

Gretchen Mattson, Local Sales Manager.

Tricia Garzin, Local Sales Manager

Brett Burke, National Sales Manager



© 2005 Warren Communications News

Bob Burzillo, National Sales Manager,

Ted Canova, News Director.

Marc Majerus, Engineering Director.

Leslie Keane, Program & Research Director.

Rates: On request.

City of License: Minneapolis. Station DMA: Minneapolis-St. Paul, MN. Rank: 14.

GrandTotal	Cable	Non-cable	Total
	TV Households	TV Households	TV Households
Estimated Station Totals * Average Weekly Circulation (2004) Average Daily Circulation (2004)	990,310 550,204	749,060 447,448	1,739,370 997,652 375,414
Station DMA Total	Cable	Non-cable	Total
	TV Households	TV Households	TV Households

Other DMA Total	Cable	Non-cable	Total
	TV Households	TV Households	TV Households
EstImated Station Totals * Average Weekly Circulation (2004) Average Daily Circulation (2004)	126,050 34,016	65,100 11,264	191,150 45,280 13,804

^{*}Estimated station totals are sums of the Nielsen TV and Cable TV household estimates for each county in which the station registers viewing of more than 5% as per the Nielsen Survey Methods.

KMWB

Ch. 23

Network Service: WBN.

Licensee: KLGT Licensee LLC, 10706 Beaver Dam Rd., Cockeysville, MD 21030.

Studio: 1640 Como Ave., St. Paul, MN 55108.

Mailing Address: 1640 Como Ave., St. Paul, MN 55108

Phone: 651-646-2300. Fax: 651-646-1220.

E-mail: comments@kmwb23.com Web Site: http://www.kmwb23.com

Technical Facilities: Channel No. 23 (524-530 MHz). Authorized power: 3325-kw max. visual. Antenna: 1345-ft above av. terrain, 1253-ft. above ground, 2251-ft.

above sea level.

031 44" Latitude Longitude 93° 081 21"

Digital Facilities: Channel No. 22 (518-524 MHz). Power: 1000-kw max. visual. Antenna: 1345-ft above av. terrain, 1253-ft. abové ground.

21"

Latitude 45° 031 939 Longitude N8

FCC Digital File Number: BPCDT-19991027ADG. Granted: June 08, 2001.

Note: Latitude and longitude coordinates shown are based on the North American Datum of 1927 (NAD 27) as currently required by the Mass Media Bureau of the FCC.

Ownership: Sinclair Broadcast Group Inc. (Group Owner).

Began Operation: September 22, 1982.

Represented (sales): Millennium Sales & Marketing.

Represented (legal): Shaw Pittman.

Represented (engineering): Denny & Associates PC.

Personnel:

Art Lanham, General Manager.

Barb Zelenny, Traffic Manager.

Bob Weinstein, General Sales Manager.

Camille Scheel, Local Sales Manager.

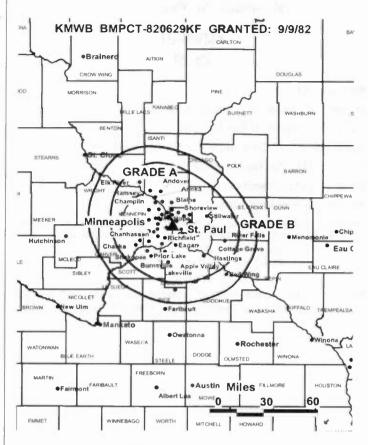
Steven Lundy, Operations Manager & Chief Engineer.

Miles Kennedy, Business Manager.

Kepper, Tupper & Company

We brokered the sale of KMWB-TV

112 High Ridge Avenue, Ridgefield, CT (203)431-3366



© 2005 Warren Communications News

Jeff Ongsted, Program, Promotion & Production Director.

Rates: On request.

City of License: Minneapolis. Station DMA: Minneapolis-St. Paul, MN. Rank: 14.

GrandTotal	Cable	Non-cable	Total
	TV Households	TV Households	TV Households
Estimated Station Totals * Average Weekly Circulation (2004) Average Daily Circulation (2004)	871,530 209,329	696,340 214,3 3 7	1,567,870 423,666 123,8 8 6
Station DMA Total	Cable	Non-cable	Total
	TV Households	TV Households	TV Households

Station DMA Total	Cable	Non-cable	Total
	TV Households	TV Households	TV Households
Estimated Station Totals * Average Weekly Circulation (2004) Average Daily Circulation (2004)	848,340 205,869	666,120 209,932	1,514,460 415,801 122,020

Other OMA Total	Cable	Non-cable	Total
	TV Households	TV Households	TV Households
Estimated Station Totals * Average Weekly Circulation (2004) Average Daily Circulation (2004)	23,190 3,460	30,220 4,405	53,410 7,865 1,866

^{*}Estimated station totals are sums of the Nielsen TV and Cable TV household estimates for each county in which the station registers viewing of more than 5% as per the Nielsen Survey Methods.

KMWB-DT

Ch. 22

Network Service: WBN.

Grantee: KLGT Licensee LLC, 10706 Beaver Dam Rd., Cockeysville, MD 21030.

Studio: 1640 Como Ave., St. Paul, MN 55108.

Malling Address: 1640 Como Ave., St. Paul, MN 55108.

Phone: 651-646-2300. Fax: 651-646-1220.

E-mail: comments@kmwb23.com Web Site: http://www.kmub23.com

Technical Facilities: Channel No. 22 (518-524 MHz). Authorized power: 1000-kw max. visual. Antenna: 1345-ft above av. terrain, 1253-ft. above ground.

Latitude Longitude 45° 93° 031 08

21"

Note: Latitude and longitude coordinates shown are based on the North American Datum of 1927 (NAD 27) as currently required by the Mass Media Bureau of the FCC.

Ownership: Sinclair Broadcast Group Inc. (Group Owner).

Began Operation: April 30, 2002. Standard and High Definition. under Special Temporary Authority at 20-kw max. visual.

Represented (sales): Millennium Sales & Marketing.

Personnel:

Art Lanham, General Manager.

Barb Zelenny, Traffic Manager.

Bob Weinstein, General Sales Manager.

Camille Scheel, Local Sales Manager.

Steven Lundy, Operations Manager & Chief Engineer.

Miles Kennedy, Business Manager.

Jeff Ongsted, Program, Promotion & Production Director.

City of License: Minneapolis. Station DMA: Minneapolis-St. Paul, MN. Rank: 14.

Minnesota — Minneapolis-St. Paul

WCCO-DT Ch. 32

Network Service: CBS.

Licensee: CBS Broadcasting Inc., 2000 K St. NW, Suite 725, WashIngton, DC 20006.

Studio: 90 S. 11th St., Minneapolls, MN 55403.

Mailing Address: 90 S. 11th St., Minneapolis, MN 55403.

Phone: 612-339-4444. Fax: 612-330-2767. E-mail: wccotelevision@wcco.cbs.com

Web Site: http://www.wcco.com

Technical Facilities: Channel No. 32 (578-584 MHz), Authorized power: 1000-kw max. vlsual. Antenna: 1421-ft above av. terrain, 1339-ft. above ground, 2336-ft. above sea level.

Latitude Longitude

Transmitter: 960 County Rd. F, Shoreview.

Note: Latitude and longitude coordinates shown are based on the North American Datum of 1927 (NAD 27) as currently required by the Mass Media Bureau of the FCC.

Ownership: Viacom Inc. (Group Owner).

Began Operation: August 23, 2001. High Definition. Station operating.

Personnel:

Ed Piette, Vice President & General Manager.

Trey Fabacher, Station Manager.

Paul Wilkenson, Engineering & Operations Director.

Tom Bourassa, General Sales Manager.

Mary Jo Mathewson, National Sales Manager.

Jeff Kiernan, News Director.

Gary Kroger, Chief Engineer.

Ann Oeullette, Controller.

Jeanine Socha, Programming & Research Director.

Melissa Martin, Program Coordinator.

Wendy McMahon, Promotion Director.

Ann Heuer, Traffic Manager.

City of License: Minneapolis. Station DMA: Minneapolis-St. Paul, MN. Rank: 14.

WCCO-TV

Ch. 4

(Operates satellites KCCO, Alexandria; KCCW, Walker)

Network Service: CBS.

Licensee: CBS Broadcasting Inc., 2000 K St. NW, Suite 725, Washington, DC 20006.

Studio: 90 S. 11th St., Minneapolis, MN 55403

Mailing Address: 90 S. 11th St., Minneapolis, MN 55403.

Phone: 612-339-4444. Fax: 612-330-9035

E-mail: wccotelevlsion@wcco.cbs.com

Web Site: http://www.wcco.com/

Technical Facilities: Channel No. 4 (66-72 MHz). Authorized power: 100-kw visual. Antenna: 1483-ft above av. terrain, 1394-ft. above ground, 2395-ft. above sea level.

> Latitude 45° 03' 45" Longitude 93° 08' 21.3"

Digital Facilities: Channel No. 32 (578-584 MHz). Power: 1000-kw max. visual. Antenna: 1421-ft above av. terrain, 1339-ft. above ground, 2336-ft. above sea level.

Latitude 45° 03' 44' Longitude 93° 08' 21'

FCC Digital File Number: BPCDT-980730KN. Granted: May 21, 1999

Note: Latitude and longitude coordinates shown are based on the North American Datum of 1927 (NAD 27) as currently required by the Mass Media Bureau of the FCC.

Multichannel TV Sound: Stereo only.

Satellite Earth Stations: Transmitter RCA; Dalsat, 4.3-meter Ku-band; Scientific-Atlanta, 4.6-meter C-band; Andrew, 4.6-meter KC-band; Microdyne, 5-meter C-band; Scientific-Atlanta, 7-meter C-band; Scientific-Atlanta, Microdyne, Harris, DX Engineering receivers.

AM Affiliate: WCCO, 50-kw, 830 kHz, KSGS, 1-kw, 950 kHz.

FM Affiliate: WLTE, 100-kw, 102.9 MHz (No. 275), 1150-ft., KMJZ, 89-kw, 104.1 mHz (No. 281), 1033-ft.

News Service: AP

Ownership: Viacom Inc. (Group Owner).

Began Operation: July 1, 1949. First broadcast as WTCN-TV. Sale to Midwest Communications approved by FCC August 1952 (Television Digest, Vol. 8:10, 33). CBS sold 47% Interest to Minneapolis Star & Tribune Co. in November 1954 (Vol. 10:45). Transfer of control of Mid-Continent Radio-Television Inc. (equally owned by MTC Properties & Northwest Publications Inc.) to MTC Properties approved by FCC June 30, 1976 following merger of Ridder Publications with Knight Newspapers & spin-off of Ridder broadcast properties (Vol. 14:28, 30). Acquisition of Minneapolis Star-Tribune interest by MTC Properties was accomplished August 16, 1976. Sale to CBS Inc. approved by FCC December 19, 1991 (Vol. 31:25, 30, 45, 51). Sale to present owner by CBS Inc. approved by FCC May 3, 2000.

Represented (sales): TeleRep Inc.

Personnel:

Ed Piette, Vice President & General Manager.

Trey Fabacher, Station Manager.

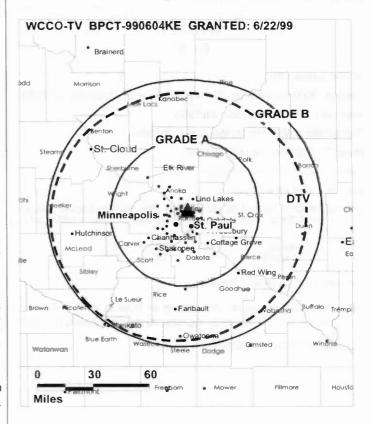
Tom Bourassa, General Sales Manager

Mary Jo Mathewson, National Sales Manager.

Jeff Kiernan, News Director.

Paul Wilkenson, Engineering & Operations Director.

Ann Oeullette, Controller.



© 2005 Warren Communications News

Gary Kroger, Chief Engineer.

Jeanine Socha, Program & Research Director.

Melissa Martin, Program Coordinator.

Wendy McMahon, Promotion Director.

Ann Heuer, Traffic Manager.

Rates: On request.

City of License: Minneapolis. Station DMA: Minneapolis-St. Paul, MN. Rank: 14.

GrandTotal	Cable	Non-cable	Total
	TV Households	TV Households	TV Households
Estimated Station Totals * Average Weekly Circulation (2004) Average Dally Circulation (2004)	980,530 661,106	742,580 510,213	1,723,110 1,171,319 620,244
Station OMA Total	Cable	Non-cable	Total
	TV Households	TV Households	TV Households

Other OMA Total	Cable	Non-cable	Total
	TV Households	TV Households	TV Households
Estimated Station Totals * Average Weekly Circulation (2004) Average Dally Circulation (2004)	146,980 46,772	58,620 11,316	205,600 58,088 24,383

^{*}Estimated station totals are sums of the Nielsen TV and Cable TV household estimates for each county in which the station registers viewing of more than 5% as per the Nielsen Survey Methods.

WFTC

Ch. 29

(Operates satellite KFTC, Bemidji)

Network Service: UPN.

Licensee: Fox Television Stations Inc., 5151 Wisconsin Ave. NW, Washington, DC 20016.

Studio: 11358 Viking Dr., Eden Prairie, MN 55344-7258.

Mailing Address: 11358 Viking Dr., Eden Prairie, MN 55344-7258

Phone: 952-944-9999. Fax: 952-995-9999.

E-mail: crueppel@mnfox.com

Web Site: http://www.upn29.com

Technical Facilities: Channel No. 29 (560-566 MHz). Authorized power: 5000-kw max. visual. Antenna: 1224-ft above av. terrain, 1227-ft. above ground, 2136-ft. above sea level.

Latitude 45° 03' 30" Longitude 93° 07' 27"

Transmitter: Gramsie Rd., 0.4-ml. E of Victoria, Shoreview.

Digital Facilities: Channel No. 21 (512-518 MHz). Power: 1000-kw max. visual. Antenna: 1155-ft above av. terrain, 1155-ft. above ground.

Latitude 45° 04' 05' Longitude 93° 10' 29'

FCC Digital File Number: BPCDT-981201KF. Granted: October 05, 2000.

Note: Latitude and longitude coordinates shown are based on the North American Datum of 1927 (NAD 27) as currently required by the Mass Media Bureau of the FCC.

Multichannel TV Sound: Stereo only.

Satellite Earth Stations: Transmitter Harris; Prodelin, 3.6-meter KC-band; Vertex, 3.7-meter Ku-band; DH Satellite, 5-meter KC-band; AFC, 5-meter C-band; Standard Communications receivers.

News Service: Fox NewsEdge.

Ownership: Fox Television Stations Inc. (Group Owner).

Began Operation: October 6, 1982. Swapped with KFTC Bemidji, MN for Fox Television's KMOL-TV San Antonio, TX & KTVX Salt Lake City, UT. FCC approved deal September 21, 2001 (Television Digest, Vol. 41:41). Sale to Clear Channel Broadcasting Inc. approved by FCC September 30, 1993 (Vol. 33:32). Sale to Nationwide Communications by Beverly Hills Hotel Corp. approved by FCC July 30, 1985. Sale to Beverly Hills Hotel Corp. by Jonathan E. Byrd, et al., approved by FCC March 20, 1984.

Represented (sales): Millennium Sales & Marketing.

Represented (sales): Canadian Communications Co.

Represented (legal): Hogan & Hartson LLP.

Personnel:

Carol Rueppel, Vice President & General Manager.


Gretchen Mattson, Local Sales Manager.

Bob Burzillo, National Sales Manager.

Ted Canova, News Director.

Mark Majerus, Chief Engineer.

Mark Cross, Business Manager.



© 2005 Warren Communications News

Leslie Keane, Program Director.

Scott Brady, Promotion, Marketing & Creative Services Director.

David Pascua, Research & News Media Director.

Jayne Beauchaine, Traffic Manager.

Rates: On request.

GrandTotal

City of License: Minneapolis, Station DMA: Minneapolis-St. Paul, MN. Rank: 14.

Cable

Non-cable

Circulation © 2004 Nielsen. Coverage based on Nielsen study.

	TV Households	TV Households	TV Households
Estimated Station Totals * Average Weekly Circulation (2004) Average Daily Circulation (2004)	1,015,670 321,405	712,770 265,709	1,728,440 587,114 198,820
Station DMA Total	Cable TV Households	Non-cable TV Households	Total TV Households
EstImated Station Totals * Average Weekly Circulation (2004) Average Daily Circulation (2004)	858,890 295,460	677,730 259,407	1,536,620 554,867 190,008
Other DMA Total	Cable TV Households	Non-cable TV Households	Total TV Households
Estimated Station Totals * Average Weekly Circulation (2004) Average Daily Circulation (2004)	156,780 25,945	35,040 6,302	191,820 32,247 8,812

^{*}Estimated station totals are sums of the Nielsen TV and Cable TV household estimates for each county In which the station registers viewing of more than 5% as per the Nielsen Survey Methods.

Total

Minnesota — Minneapolis-St. Paul

WFTC-DT Ch. 21

Network Service: UPN.

Grantee: Fox Television Stations Inc., 5151 WisconsIn Ave. NW, Washington, DC

20016.

Studio: 11358 Viking Dr., Eden Prairie, MN 55344.

Mailing Address: 11358 Viking Dr., Eden Prairie, MN 55344.

Phone: 952-944-9999. Fax: 952-995-9999.

E-mail: crueppel@mnfox.com
Web Site: http://www.upn29.com

Technical Facilities: Channel No. 21 (512-518 MHz). Authorized power: 1000-kw

max. visual. Antenna: 1155-ft above av. terrain, 1155-ft. above ground.

Latitude Longitude

45° 93° 04'

05"

Transmitter: 0.3-mi. NW of Intersection of Old State Hwy. 10 & I-694.

Note: Latitude and longitude coordinates shown are based on the North American Datum of 1927 (NAD 27) as currently required by the Mass Media Bureau of the FCC.

Ownership: Fox Television Stations Inc. (Group Owner).

Began Operation: October 15, 2001. High Definition.

Represented (sales): Millennium Sales & Marketing.

Represented (legal): Hogan & Hartson LLP.

Personnel:

Carol Rueppel, Vice President & General Manager.

Gretchen Mattson, Local Sales Manager.

Bob Burzillo, National Sales Manager.

Ted Canova, News Director.

Mark Majerus, Chief Engineer.

Mark Cross, Business Manager.

Leslie Keane, Program Director.

Scott Brady, Promotions, Marketing, & Creative Services Director.

David Pascua, Research & News Media Director.

Jayne Beauchaine, Traffic Manager.

City of License: Minneapolis. Station DMA: Minneapolis-St. Paul, MN. Rank: 14.

KRWF

Ch. 43

(Satellite of KSTP-TV, St. Paul-Minneapolis)

Network Service: ABC

Licensee: KSAX-TV LLC, 3415 University Ave., St. Paul, MN 55114.

Studio: 415 Fillmore St., Alexandria, MN.

Malling Address: Box 189, Alexandria, MN 56308.

Phone: 320-763-5729; 800-584-9803. Fax: 320-763-4627

E-mail: epiette@kstp.com

Web Site: http://www.ksax.com

Technical Facilities: Channel No. 43 (644-650 MHz). Authorized power: 1220-kw max. visual, 122-kw aural. Antenna: 547-ft above av. terrain, 535-ft. above ground, 1619-ft. above sea level.

Latitude 03" Longitude

Transmitter: 3.6-mi. ENE of intersection of Hwys. 68 & 19.

Digital Facilities: Channel No. 27 (548-554 MHz). Power: 58-kw max. visual. Antenna: 495-ft above av. terrain, 495-ft. above ground.

Latitude Longitude

Note: Latitude and longitude coordinates shown are based on the North American Datum of 1927 (NAD 27) as currently required by the Mass Media Bureau of the FCC.

Dwnership: Hubbard Broadcasting Inc. (Group Owner).

Began Operation: April 14, 1987.

Represented (sales): Petry Television Inc.

Represented (legal): Fletcher, Heald & Hildreth PLC

Represented (engineering): du Trell, Lundin & Rackley Inc.

Personnel:

Ed Smith, Station Manager.

Corliss Stark, Promotion Director.

Kristi Neller, Traffic Manager.

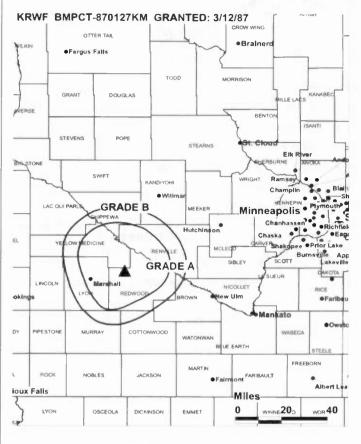
Terri Shatek, Sales Coordinator

Nathan Leding, News Director.

Larry Eckblad, Chief Engineer.

Rates: On request.

City of License: Redwood Falls. Station DMA: Minneapolis-St. Paul, MN. Rank: 14.



© 2005 Warren Communications News

GrandTotal	Cable	Non-cable	Total
	TV Households	TV Households	TV Households
Estimated Station Totals * Average Weekly Circulation (2004) Average Dally Circulation (2004)	10,090 1,376	9,770 688	19,860 2,064 499

Station OMA Total	Cable	Non-cable	Total
	TV Households	TV Households	TV Households
Estimated Station Totals * Average Weekly Circulation (2004) Average Daily Circulation (2004)	5,870 1,049	4,270 287	10,140 1,336 290

Other OMA Total	Cable	Non-cable	Total
	TV Households	TV Households	TV Households
Estimated Station Totals * Average Weekly Circulation (2004) Average Daily Circulation (2004)	4,220 327	5,500 401	9,720 728 209

^{*}Estimated station totals are sums of the Nielsen TV and Cable TV household estimates for each county in which the station registers viewing of more than 5% as per the Nielsen Survey Methods

Minnesota — Redwood Falls

KRWF-DT Ch. 27

Network Service: ABC.

Grantee: KSAX-TV Inc., 3415 University Ave., St. Paul, MN 55114.

Studio: 415 Fillmore St., Alexandria, MN 56308.

Mailing Address: Box 189, Alexandria, MN 56308.

Phone: 320-763-5729; 800-584-9803. Fax: 320-763-4627.

E-mail: epiette@kstp.com

Web Site: http://www.ksax.com

Technical Facilities: Channel No. 27 (548-554 MHz). Authorized power: 58-kw max. visual. Antenna: 495-ft above av. terrain, 495-ft. above ground.

Latitude Longitude 44° 95° 29°

03" 27"

Holds CP for change to 1000-kw max. visual; BMPCDT-20010518AAO.

Note: Latitude and longitude coordinates shown are based on the North American Datum of 1927 (NAD 27) as currently required by the Mass Media Bureau of the FCC.

Ownership: Hubbard Broadcasting Inc. (Group Owner).

Began Operation: July 1, 2002. Standard Definition.

Personnel:

Ed Smith, Station Manager.

Corliss Stark, Promotion Director.

Kristi Neller, Traffic Manager.

Terri Shatek, Sales Coordinator.

Nathan Leding, News Director.

Larry Eckblad, Chief Engineer.

City of License: Redwood Falls. Station DMA: Minneapolis-St. Paul, MN. Rank: 14.

KTTC Ch. 10

Network Service: NBC

Licensee: KTTC Television Inc., 601 First Ave. SW, Röchester, MN 55902

Studio: 6301 Bandel Rd. NW. Rochester, MN 55901.

Mailing Address: 6301 Bandel Rd. NW, Rochester, MN 55901

Phone: 507-288-4444. Fax: 507-288-6324

E-mail: jwatson@kttc.com Web Site: http://www.kttc.com/

Technical Facilities: Channel No. 10 (192-198 MHz). Authorized power: 316-kw visual, 46.8-kw aural. Antenna: 1250-ft above av. terrain, 1314-ft. above ground.

2646-ft. above sea level.

Latitude 34 15.31 Longitude 36.9

Transmitter: 3.2-mi. S of Ostrander

Digital Facilities: Channel No. 36 (602-608 MHz). Power: 1000-kw max. visual Antenna: 1076-ft above av. terrain, 1076-ft. abové ground.

Latitude Longitude

FCC Digital File Number: BPCDT-19991101IF, Granted: January 04, 2001

Note: Latitude and longitude coordinates shown are based on the North American Datum of 1927 (NAD 27) as currently required by the Mass Media Bureau of the FCC

Multichannel TV Sound: Stereo only

Satellite Earth Station: Transmitter Harris; Comtech, 3.8-meter KC-band; Standard Communications receivers.

News Services: NBC News Channel, AP

Ownership: Quincy Broadcasting Co. (Group Owner)

Began Operation: July 14, 1953. Sale to present owner by G. Davld Gentling approved by FCC May 6, 1976 (Television Digest, Vol. 16:6). Transfer of control to Gentling by Agnes P. Gentling, Marvin O. Foss, Philip H. & Allan A. Gentling approved by FCC April 2, 1963

Represented (sales): Blair Television.

Represented (legal): Wilkinson, Barker, Knauer LLP.

Represented (engineering): Lohnes & Culver,

Personnel:

Jerry Watson, Vice President & General Manager.

Rita Duda, Promotions Manager.

Brendan Ford, Production Manager.

Dave Osborn, Creative Services Director.

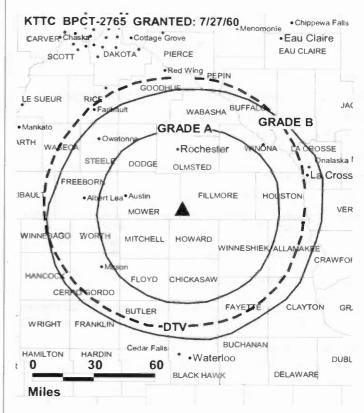
Bonnle Bickel, Community Affairs & Public Service Manager.

Liz Dahlen, Sales & Marketing Director

Jim Schmeichel, Local Sales Manager

Dave Ferber, National Sales & New Media Manager

Dennis Grant, News Director



© 2005 Warren Communications News

Tim Morgan, Chief Engineer.

Vickie Broughton, Traffic & Programming Manager.

Highest 30 Sec. Rate: \$2500.

City of License: Rochester, Station DMA: Rochester, MN-Mason City, IA-Austin, MN,

Rank: 153.

GrandTotal	Cable	Non-cable	Total
	TV Households	TV Households	TV Households
Estimated Station Totals * Average Weekly Circulation (2004) Average Daily Circulation (2004)	165,580 95,422	123,100 48,177	288,680 143,599 75,464

Station DMA Total	Cable TV Households	Non-cable TV Households	Total TV Households
Estimated Station Totals * Average Weekly Circulation (2004) Average Daily Circulation (2004)	92,300 70,954	49,000 32,960	141,300 103,914 57,977

Other DMA Total	Cable	Non-cable	Total
	TV Households	TV Households	TV Households
Estimated Station Totals * Average Weekly Circulation (2004) Average Daily Circulation (2004)	73,280 24,468	74,100 15,217	147,380 39,685 17,487

^{*}Estimated station totals are sums of the Nielsen TV and Cable TV household estimates for each county in which the station registers viewing of more than 5% as per the Nielsen Survey Methods.

KTTC-DT Ch. 36

Network Service: NBC.

Grantee: KTTC Television Inc., 6301 Bandel Rd. NW, Rochester, MN 55901.

Studio: 6301 Bandel Rd. NW, Rochester, MN 55901.

Mailing Address: 6301 Bandel Rd. NW, Rochester, MN 55901.

Phone: 507-288-4444. Fax: 207-288-6324.

E-mail: jwatson@kttc.com Web Site: http://www.kttc.com

Technical Facilities: Channel No. 36 (602-608 MHz). Authorized power: 1000-kw max. vlsual. Antenna: 1076-ft above av. terrain, 1076-ft. above ground.

Latitude Longitude 920

34" 35"

Transmitter: 19824 760th Ave., Ostrander.

Note: Latitude and longitude coordinates shown are based on the North American Datum of 1927 (NAD 27) as currently required by the Mass Media Bureau of the FCC.

Multichannel TV Sound: Stereo only.

Ownership: Quincy Broadcasting Co. (Group Owner).

Began Operation: August 10, 2002. Standard Definition. Operating under Special Temporary Authority at 386-kw max. visual.

Represented (sales): Blair Television.

Personnel:

Jerry Watson, Vice President & General Manager.

Rita Duda, Promotions Manager.

Brendan Ford, Production Manager.

Dave Osborn, Creative Services Manager.

Bonnie Bickel, Community Affairs & Public Service Manager.

Llz Dahlen, Sales & Marketing Director.

Jim Schmeichel, Local Sales Manager.

Dave Ferber, National Sales & New Media Manager.

Dennis Grant, News Director.

Tim Morgan, Chief Engineer.

Vickie Broughton, Traffic & Programming Manager.

City of License: Rochester. Station DMA: Rochester, MN-Mason City, IA-Austin, MN.

Rank: 153.

KXLT-DT Ch. 46

Network Service: FOX.

Grantee: Shockley Communications Acquisition LLC, 1050 17th St. NW, Suite 1200, Washington, DC 20036.

Studio: 6301 Bandel Rd. NW, Rochester, MN 55901.

Mailing Address: 6301 Bandel Rd. NW, Rochester, MN 55901.

Phone: 507-252-4747. Fax: 507-252-5050.

E-mail: repstein@fox47kxlt.com Web Site: http://www.fox47kxlt.com

Technical Facilities: Channel No. 46 (662-668 MHz). Authorized power: 1000-kw max. visual: Antenna: 1125-ft above av. terrain, 1132-ft. above ground.

Latitude Longitude

43° 92°

31

35

Note: Latitude and longitude coordinates shown are based on the North American Datum of 1927 (NAD 27) as currently required by the Mass Media Bureau of the FCC

News Services: Fox NewsEdge, AP.

Ownership: Shockley Communications Corp. (Group Owner).

Began Operation: January 10, 2003. Operating under Special Temporary Authority at reduced power.

Represented (sales): Millennium Sales & Marketing.

Represented (legal): Rosenman & Colin LLP.

Represented (engineering): John F. X. Browne & Associates PC.

Personnel:

Robert Epstein, General Manager

Rita Duda, Promotion Director.

Samantha Johnson, Traffic Manager.

Kris Lake, National Sales Manager

Dennis Grant, News Director.

Tim Morgan, Chief Engineer.

Rochelle LaFortune, Program Director.

Highest 30 Sec. Rate: \$2500.

City of License: Rochester. Station DMA: Rochester, MN-Mason City, IA-Austin, MN.

Rank: 153.

Ch. 47

Network Service: FOX.

Licensee: Snockley Broadcasting LLC, 401 Charmony Dr., Suite 200, Madison, WI 53719.

Studio: 6301 Bandel Rd. NW, Rochester, MN 55901-8798.

Mailing Address: 6301 Bandel Rd. NW, Rochester, MN 55901-8798.

Phone: 507-252-4747. Fax: 507-252-5050.

E-mall: repstein@fox47kxlt.com

Web Site: http://www.fox47kxlt.com

Technical Facilities: Channel No. 47 (668-674 MHz). Authorized power: 1510-kw visual. Antenna: 1125-ft above av. terrain, 1135-ft. above ground, 2484-ft. above sea level.

l atil

Latitude Longitude 43° 92° 38' 34' 31' 35'

Transmitter: 5-mi. SSE of Grand Meadow.

Digital Facilities: Channel No. 46 (662-668 MHz). Power: 1000-kw max. visual Antenna: 1125-ft above av. terrain, 1132-ft. above ground.

Latitude Longitude

43° 92° 38' 31'

34" 35"

FCC Digital File Number: BPCDT-19991026ABN. Granted: October 31, 2000.

Note: Latitude and longitude coordinates shown are based on the North American Datum of 1927 (NAD 27) as currently required by the Mass Media Bureau of the FCC.

Satellite Earth Stations: Transmitter Comark; United Satellite Systems, 5-meter KC-band; United Satellite Systems, 5-meter C-band; Standard Agile Omni receivers.

Ownership: Shockley Communications Corp. (Group Owner).

Began Operation: August 10, 1987. Sale to SagamoreHill of Minnesota LLC pends.

Represented (sales): Millennium Sales & Marketing.

Personnel:

Robert Epstein, General Manager.

Rita Ouda, Promotion Manager.

Samantha Johnson, Traffic Manager.

Kris Lake, National Sales Manager.

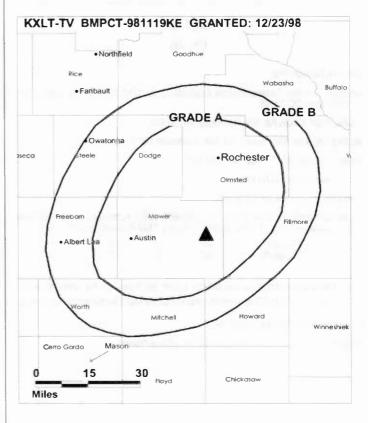
Dennis Grant, News Director.

Tim Morgan, Chief Engineer.

Kepper, Tupper & Company

We brokered the sale of KXLT-TV

112 High Ridge Avenue, Ridgefield, CT (203)431-3366



© 2005 Warren Communications News

Rochelle LaFortune, Program Director.

Highest 30 Sec. Rate: \$800.

City of License: Rochester. Station DMA: Rochester, MN-Mason City, IA-Austin, MN.

Rank: 153.

GrandTotal	Cable	Non-cable	Total
	TV Households	TV Households	TV Households
Estimated Station Totals * Average Weekly Circulation (2004) Average Daily Circulation (2004)	122,720 44,818	89,840 17,199	212,560 62,017 19,134

	Station OMA Total	Cable TV Households	Non-cable TV Households	Total TV Households
	Estimated Station Totals * Average Weekly Circulation (2004) Average Daily Circulation (2004)	92,300 40,301	43,240 12,946	135,540 53,247 17,249

Other DMA Total	Cable	Non-cable	Total
	TV Households	TV Households	TV Households
Estimated Station Totals * Average Weekly Circulation (2004) Average Daily Circulation (2004)	30,420 4,517	46,600 4,253	77,020 8,770 1,885

^{*}Estimated station totals are sums of the Nielsen TV and Cable TV household estimates for each county in which the station registers viewing of more than 5% as per the Nielsen Survey Methods.

KPXM

Ch. 41

Network Service: PAX.

Licensee: Paxson Minneapolis License Inc., 601 Clearwater Park Rd., West Palm

Beach, FL 33401

Studio: 10700 Old County Rd.15, Suite 285, Plymouth, MN 55441.

Mailing Address: 10700 Old County Rd., Suite 285, Plymouth, MN 55441

Phone: 763-417-0041. Fax: 763-417-0841.

E-mall: sherryblack@pax.net Web Site: http://www.pax.net

Technical Facilities: Channel No. 41 (632-638 MHz). Authorized power: 2770-kw max. visual, 277-kw aural, Antenna: 1470-ft above av. terrain, 1503-ft. above

ground, 2449-ft. above sea level.

Latitude 45° 23' 00" Longitude 93° 42' 30"

Transmitter: 3.7-mi. NE of Big Lake.

Digital Facilities: Channel No. 40 (626-632 MHz). Power: 1000-kw max, visual. Antenna: 1411-ft above av. terrain, 1421-ft. above ground, 2366-ft. above sea level.

Latitude 45° 23' 00' Longitude 93° 42' 30'

FCC Digital File Number: BPCDT-990309KE. Granted: February 22, 2001

Note: Latitude and longitude coordinates shown are based on the North American Datum of 1927 (NAD 27) as currently required by the Mass Media Bureau of the FCC.

Satellite Earth Stations: Transmitter Townsend; United Satellite Systems, 5-meter KC-band; United Satellite Systems, 5-meter C-band; Standard Aglle Omni receivers.

Ownership: Paxson Communications Corp. (Group Owner).

Began Operation: November 24, 1982.

Personnel:

Jerry Bodine, General Manager & General Sales Manager.

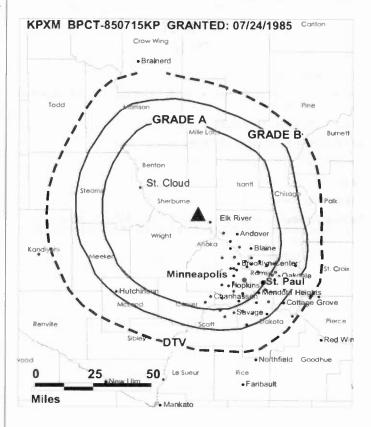
Corey Ziegler, Traffic Manager.

Bill Canning, Chief Engineer.

Sherry Black, Business Manager.

Rates: On request.

City of License: St. Cloud. Station DMA: Minneapolis-St. Paul, MN. Rank: 14.



© 2005 Warren Communications News

GrandTotal	Cable TV Households	Non-cable TV Households	Total TV Households
Estimated Station Totals * Average Weekly Circulation (2004) Average Daily Circulation (2004)	785,800 77,873	551,260 51,271	1,337,060 129,144 31,684
Station OMA Total	Cable	Non-cable	Total

Station OMA Total	Cable	Non-cable	Total	
	TV Households	TV Households	TV Households	
Estimated Station Totals * Average Weekly Circulation (2004) Average Daily Circulation (2004)	783,640 77,737	551,260 51,271	1,334,900 129,008 31,669	

Other OMA Total	Cable	Non-cable	Total	
	TV Households	TV Households	TV Households	
Estimated Station Totals * Average Weekly Circulation (2004) Average Daily Circulation (2004)	2,160 136	0	2,160 136 15	

^{*}Estimated station totals are sums of the Nielsen TV and Cable TV household estimates for each county in which the station registers viewing of more than 5% as per the Nielsen Survey Methods.

KPXM-DT Ch. 40

Network Service: PAX.

Licensee: Paxson Minneapolis License Inc., 601 Clearwater Park Rd., West Palm Beach, FL 33401.

Studio: 10700 Old County Rd., Suite 285, Plymouth, MN 55441. Mailing Address: 10700 Old County Rd., Plymouth, MN 55441.

Phone: 763-417-0041. Fax: 763-417-0841.

E-mail: sherryblack@pax.net Web Site: http://www.pax.net

Technical Facilities: Channel No. 40 (626-632 MHz). Authorized power: 1000-kw max. visual. Antenna: 1411-ft above av. terrain, 1421-ft. above ground, 2366-ft.

above sea level.

23' 42' 45° 00" Latitude 93° 30" Longitude

Transmitter: 22727 176th St., Big Lake.

Note: Latitude and longitude coordinates shown are based on the North American Datum of 1927 (NAD 27) as currently required by the Mass Media Bureau of the FCC.

Ownership: Paxson Communications Corp. (Group Owner).

Began Operation: Station operating; no on-air date.

Personnel:

Jerry Bodine, General Manager & General Sales Manager.

Corey Ziegler, Traffic Manager.

Bill Canning, Chief Engineer.

Sherry Black, Business Manager.

City of License: St. Cloud. Station DMA: Minneapolis-St. Paul, MN. Rank: 14.

KSTP-DT Ch. 50

Network Service: ABC.

Licensee: KSTP-TV LLC, 3415 University Ave. SE, St. Paul, MN 55114-2099

Studio: 3415 University Ave. SE, St. Paul, MN 55114-2099.

Mailing Address: 3415 University Ave. SE, St. Paul, MN 55114-2099.

Phone: 651-642-4209; 651-646-5555. Fax: 651-642-4409.

E-mail: dhansen@kstp.com

Web Site: http://www.kstp.com

Technical Facilities: Channel No. 50 (686-692 MHz). Authorized power: 1000-kw max. visual Antenna: 1421-ft above av. terrain, 1335-ft. above ground, 2333-ft.

above sea level.

Latitude Longitude 45°

03'

44"

Transmitter: 960 County Rd. F, 4-mi. E of LexIngton Ave., Shoreview.

Note: Latitude and longitude coordinates shown are based on the North American Datum of 1927 (NAD 27) as currently required by the Mass Media Bureau of the FCC.

Multichannel TV Sound: Stereo only.

Ownership: Hubbard Broadcasting Inc. (Group Owner).

Began Operation: November 1, 1999. High Definition.

Represented (sales): Petry Television Inc.

Represented (engineering): du Treil, Lundin & Rackley Inc.

Personnel:


Andrea Creech, Marketing Director.

Donna Corle, Traffic Manager.

Wendy Sedlacek, Local Sales Manager.

Deborah Kerr, National Sales Manager.

Chris Berg, News Director.



© 2005 Warren Communications News

Dick Rice, Engineering Director.

Dixle Hansen, Vice President & Business Manager.

Mike Smith, Program Director & Production Manager.

City of License: St. Paul. Station DMA: Minneapolis-St. Paul, MN. Rank: 14.

KSTP-TV

Ch. 5

(Operates satellites KSAX, Alexandria; KRWF, Redwood Falls)

Network Service: ABC

Licensee: KSTP-TV LLC, 3415 University Ave., St. Paul, MN 55114.

Studio: 3415 University Ave. SE, St. Paul, MN 55114.

Mailing Address: 3415 University Ave. SE, St. Paul, MN 55114.

Phone: 651-646-5555. Fax: 651-642-4409.

E-mail: dhansen@kstp.com

Web Site: http://www.kstp.com

Technical Facilities: Channel No. 5 (76-82 MHz). Authorized power: 100-kw visual, 15.1-kw aural. Antenna: 1480-ft above av. terrain, 1394-ft. above ground, 2392-ft. above sea level.

Latitude 45° 03' 45" Longitude 93° 08' 21"

Digital Facilities: Channel No. 50 (686-692 MHz). Power: 1000-kw max. visual. Antenna: 1421-ft above av. terrain, 1335-ft. above ground, 2333-ft. above sea level.

Latitude 45° 03' 44' Longitude 93° 08' 21'

FCC Digital File Number: BPCDT-980731KG. Granted: May 21, 1999.

Note: Latitude and longitude coordinates shown are based on the North American Datum of 1927 (NAD 27) as currently required by the Mass Media Bureau of the FCC.

Multichannel TV Sound: Stereo only.

Satellite Earth Stations: Transmitter Harris; Scientific-Atlanta, 3.7-meter; Vertex, 4.5-meter KC-band; Scientific-Atlanta, 4.5-meter; Scientific-Atlanta, 5.5-meter; Scientific-Atlanta, 11-meter; Scientific-Atlanta, Andrew receivers.

AM Affiliate: KSTP, 50-kw, 1500 kHz.

FM Affiliate: KSTP-FM, 100-kw, 94.5 MHz (No. 233), 1220-ft.

News Services: Conus, AP, ABC NewsOne.

Ownership: Hubbard Broadcasting Inc. (Group Owner).

Began Operation: April 23, 1948

Represented (sales): Petry Television Inc.

Represented (legal): Holland & Knight

Represented (engineering): du Treil, Lundin & Rackley Inc.

Personnel:

Andrea Creech, Marketing Director.

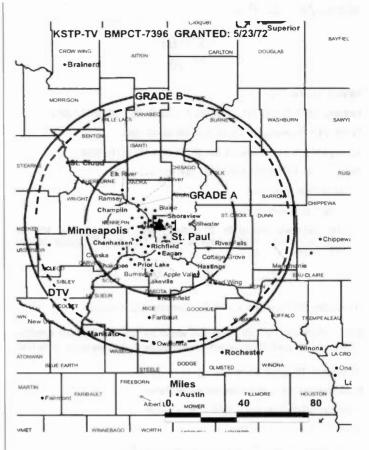
Donna Corle, Traffic Manager.

Wendy Sedlacek, Local Sales Manager.

Deborah Kerr, National Sales Manager.

Chris Berg, News Director.

Dick Rice, Engineering Director.



© 2005 Warren Communications News

Dixie Hansen, Vice President & Business Manager.

Mike Smith, Programming & Production Director.

Highest 30 Sec. Rate: \$4500.

City of License: St. Paul. Station DMA: Minneapolis-St. Paul, MN. Rank: 14.

GrandTotal	Cable	Non-cable	Total
	TV Households	TV Households	TV Households
Estimated Station Totals * Average Weekly Circulation (2004) Average Daily Circulation (2004)	933,130 597,441	731,430 478,796	1,664,560 1,076,237 487,798

Station DMA Total	Cable	Non-cable	Total
	TV Households	TV Households	TV Households
Estimated Station Totals * Average Weekly Circulation (2004) Average Daily Circulation (2004)	821,720 557,502	682,420 467,330	1,504,140 1,024,832 467,679

Other DMA Total	Cable	Non-cable	Total
	TV Households	TV Households	TV Households
Estimated Station Totals * Average Weekly Circulation (2004) Average Daily Circulation (2004)	111,410 39,939	49,010 11,466	160,420 51,405 20,119

^{*}Estimated station totals are sums of the Nielsen TV and Cable TV household estimates for each county in which the station registers viewing of more than 5% as per the Nielsen Survey Methods.

KBRR

Ch. 10

(Satellite of KVRR, Fargo, ND-Moorhead, MN)

Network Service: FOX.

Licensee: Red River Broadcast LLC, Box 9115, Fargo, ND 58106.

Mailing Address: Box 9115, Fargo, ND 58106.

Phone: 701-277-1515. Fax: 701-277-1830.

E-mail: news@kvrr.com

Web Site: http://www.kvrr.com

Technical Facilities: Channel No. 10 (192-198 MHz). Authorized power: 123-kw visual, 12.3-kw aural. Antenna: 596-ft above av. terrain, 499-ft. above ground, 1640-ft. above sea level.

Latitude Longitude

Transmitter: 227-ft. NE of intersection of Hwys. 3 & 12, W of St. Hilaire.

Digital Facilities: Channel No. 57 (728-734 MHz). Power: 20-kw max. visual. Antenna: 371-ft above av. terrain, 362-ft. above ground.

> Latitude Longitude

96°

22

12"

FCC Digital File Number: BPCDT-20000501ABR. (pending).

Note: Latitude and longitude coordinates shown are based on the North American Datum of 1927 (NAD 27) as currently required by the Mass Media Bureau of the FCC.

Multichannel TV Sound: Stereo only.

News Service: Fox NewsEdge.

Ownership: Red River Broadcast Corp. (Group Owner).

Began Operation: October 25, 1985.

Represented (sales): Petry Television Inc.

Represented (legal): Crowell & Moring LLP.

Represented (engineering): du Treil, Lundin & Rackley Inc.

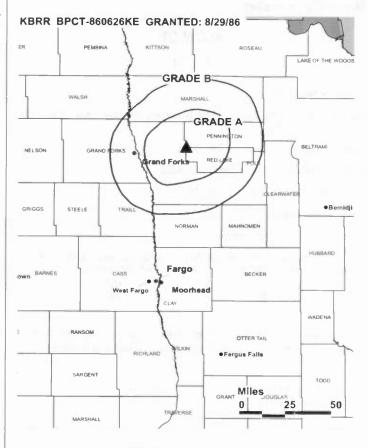
Personnel:

Ro Grignon, President.

Myron Kunin, Chief Executive Officer.

Kathy Lan, Vice President & General Manager.

Rates: On request.



© 2005 Warren Communications News

City of License: Thief River Falls. Station DMA: Fargo-Valley City, ND. Rank: 118.

GrandTotal	Cable	Non-cable	Total
	TV Households	TV Households	TV Households
Estimated Station Totals * Average Weekly Circulation (2004) Average Daily Circulation (2004)	40,640 20,675	20,660 6,599	61,300 27,274 10,186

Station OMA Total	Cable	Non-cable	Total
	TV Households	TV Households	TV Households
Estimated Station Totals * Average Weekly Circulation (2004) Average Daily Circulation (2004)	40,640 20,675	20,660 6,599	61,300 27,274 10,186

^{*}Estimated station totals are sums of the Nielsen TV and Cable TV household estimates for each county in which the station registers viewing of more than 5% as per the Nielsen Survey Methods.

KCCW-DT

Ch. 20

Network Service: CBS.

Grantee: CBS Broadcasting Inc., 600 New Hampshire Ave. NW, Suite 1200,

Washington, DC 20037.

Studio: 525 Broadway, Alexandria, MN 56308.

Mailing Address: Box 294, Alexandria, MN 56308.

Phone: 320-763-5166. Fax: 320-763-4991.

E-mail: wccotelevision@wcco.cbs.com

Web Site: http://www.wcco.com

Technical Facilities: Channel No. 20 (506-512 MHz). Authorized power: 718.7-kw

max. visual. Antenna: 853-ft above av. terrain, 850-ft. above ground.

Latitude Longitude 46°

56'

05"

Note: Latitude and longitude coordinates shown are based on the North American Datum of 1927 (NAD 27) as currently required by the Mass Media Bureau of the FCC. Ownership: Viacom Inc. (Group Owner).

Began Operation: Station operating under Special Temporary Authority; no on-air date

Personnel:

Ed Piette, Vice President, General Manager.

Melissa Martin, Program Coordinator.

Casey Kespohl, Creative Services.

Trey Fabacher, Station Manager.

Paul Wilkenson, Engineering & Operations Director.

Tom Bourassa, General Sales Manager.

Mary Jo Mathewson, National Sales Manager.

Jeff Klernan, News Director.

Gary Kroger, Chief Engineer.

Ann Oeullette, Controller.

Jeanine Socha, Program & Research Director.

City of License: Walker. Station DMA: Minneapolis-St. Paul, MN. Rank: 14.

KCCW-TV

Ch. 12

(Satellite of WCCO-TV, Minneapolis-St. Paul)

Network Service: CBS.

Licensee: CBS Broadcasting Inc., 2000 K St. NW, Suite 725, Washington, DC 20006.

Studio: 525 Broadway, Alexandria, MN 56308. Mailing Address: Box 294, Alexandria, MN 56308.

Phone: 320-763-5166. Fax: 320-763-4991 E-mail: wccotelevision@wcco.cbs.com

Web Site: http://www.wcco.com

Technical Facilities: Channel No. 12 (204-210 MHz). Authorized power: 316-kw visual, 63-kw aural. Antenna: 932-ft above av. terrain, 932-ft. above ground, 2320-ft. above sea level.

Latitude 46° 05" Longitude

Transmitter: 3-ml. E of Hackensack.

Digital Facilities: Channel No. 20 (506-512 MHz). Power: 718.7-kw max. visual. Antenna: 853-ft above av. terrain, 850-ft. above ground.

> 46° 56' 05" Longitude

FCC Digital File Number: BPCDT-19991025ACM. Granted: April 28, 2000.

Note: Latitude and longitude coordinates shown are based on the North American Datum of 1927 (NAD 27) as currently required by the Mass Media Bureau of the FCC.

Satellite Earth Station: Transmitter RCA; Satellite Video Systems, 4.5-meter C-band; Scientific-Atlanta receivers.

Ownership: Viacom Inc. (Group Owner).

Began Operation: January 1, 1964.

Personnel:

Ed Plette, Vice President & General Manager.

Melissa Martin, Program Coordinator.

Casey Kespohl, Creative Services.

Trey Fabacher, Station Manager.

Tom Bourassa, General Sales Manager.

Paul Wilkenson, Engineering & Operations Director.

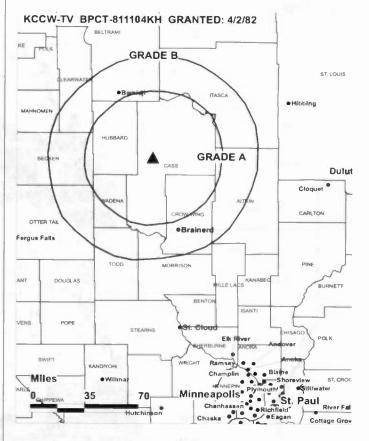
Mary Jo Mathewson, National Sales Manager.

Jeff Kiernan, News Director.

Gary Kroger, Chief Engineer.

Ann Oeulette, Controller.

Jeanine Socha, Program & Research Director.



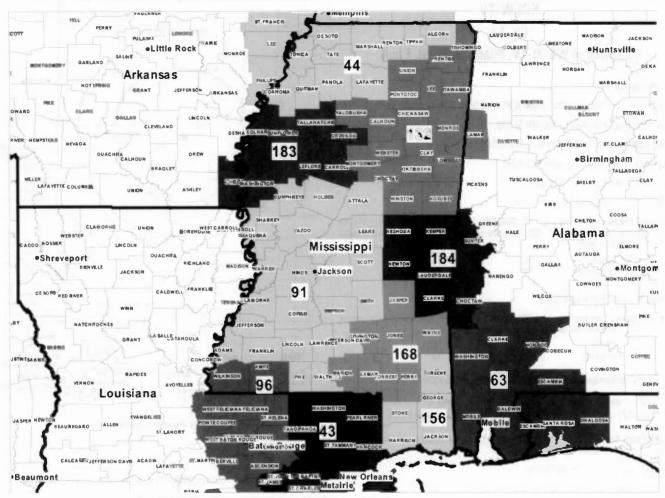
© 2005 Warren Communications News

Rates: On request

City of License: Walker. Station DMA: Minneapolis-St. Paul, MN. Rank: 14.

GrandTotal	Cable TV Households	Non-cable TV Households	Total TV Households
Estimated Station Totals * Average Weekly Circulation (2004) Average Dally Circulation (2004)	32,100 21,373	25,120 5,446	57,220 26,819 13,818
Station DMA Total	Cable TV Households	Non-cable TV Households	Total TV Households
Estimated Station Totals * Average Weekly Circulation (2004) Average Daily Circulation (2004)	23,770 17,075	15,510 3,438	39,280 20,513 10,158
Other DMA Total	Cable TV Households	Non-cable TV Households	Total TV Households
Estimated Station Totals * Average Weekly Circulation (2004) Average Daily Circulation (2004)	8,330 4,298	9,610 2,008	17,940 6,306 3,660

^{*}Estimated station totals are sums of the Nielsen TV and Cable TV household estimates for each county in which the station registers viewing of more than 5% as per the Nielsen Survey Methods.



© 21	005 Wa	rren Comi	nunications	News
------	--------	-----------	-------------	------

MARKET	NIELSEN DMA	RANK	MARKET AREA COMMERCIAL STATIONS
	TV HOUSEHOLDS		
New Orleans, LA	675,760	43	WDSU-DT (43); WDSU (6); WGNO-DT (15); WGNO (26); WHNO-DT (21); WHNO (20); WNOL-DT (40); WNOL-TV (38); WPXL-DT (50); WPXL (49); WUPL-DT (24); WUPL (54); WVUE (8); WWL-DT (36); WWL-TV (4)
Memphis, TN ⁻	658,250	44	WBUY-DT (41); WBUY-TV (40); WHBQ-DT (53); WHBQ-TV (13); WLMT-DT (31); WLMT (30); WMC-DT (52); WMC-TV (5); WPTY-DT (25); WPTY-TV (24); WPXX-DT (51); WPXX-TV (50); WREG-DT (28); WREG-TV (3)
Mobile, AL-Pensacola (Fort Walton Beach), FL	492,070	63	WALA-DT (9); WALA-TV (10); WAWD (58); WBPG (55); WEAR-DT (17); WEAR-TV (3); WFGX (35); WHBR-DT (34); WHBR (33); WJTC-DT (45); WJTC (44); WKRG-DT (27); WKRG-TV (5); WMPV-TV (21); WPAN (53); WPMI-DT (47); WPMI-TV (15)
Jackson, MS	327,670	91	WAPT (16); WDBD-DT (41); WDBD (40); WJTV-DT (52); WJTV (12); WLBT (3); WUFX (35)
Baton Rouge, LA	306,910	96	WAFB-DT (46); WAFB (9); WBRZ-DT (13); WBRZ-TV (2); WGMB (44); WVLA (33)
Columbus-Tupelo-West Point, MS	187,650	132	WCBI-DT (35); WCBI-TV (4); WKDH (45); WLOV-DT (16); WLOV-TV (27); WTVA (9)
Biloxi-Gulfport, MS	137,590	156	WLOX-DT (39); WLOX (13); WXXV-DT (48); WXXV-TV (25)
Hattiesburg-Laurel, MS		168	WDAM-DT (28); WDAM-TV (7); WHLT-DT (58); WHLT (22)
Greenwood-Greenville, MS	78,160	183	WABG-TV (6); WXVT-DT (17); WXVT (15)
Meridian, MS	72,280	184	WGBC-DT (31); WGBC (30); WMDN (24); WTOK-DT (49); WTOK-TV (11)

Mississippi <u>Digital</u> Station Totals as	of Dec	ember	1, 2004
	VHF	UHF	TOTAL
Commercial Television	0	12	12
Educational Television	0	6	6
	0	18	18

Mississippi Analog Station Totals as of December 1, 200					
	VHF	UHF	TOTAL		
Commercial Television	8	12	20		
Educational Television	2	6	8		
	10	18	28		

WLOX Ch. 13

Network Service: ABC

Licensee: LibCo Inc., 639 Isbell Rd., Suite 390, Reno, NV 89509

Studio: 208 Debuys Rd., Biloxi, MS 39531.

Mailing Address: Box 4596, Biloxi, MS 39535-4596.

Phone: 228-896-1313. Fax: 228-896-0749

E-mail: wlox@wlox.com

Web Site: http://www.wlox.com

Technical Facilities: Channel No. 13 (210-216 MHz). Authorized power: 316-kw vlsual, 31.6-kw aural. Antenna: 1340-ft above av. terrain, 1319-ft. above ground, 1549-ft. above sea level.

43' 25" Latitude Longitude 29

Transmitter: 3-mi. NE of McHenry.

Digital Facilities: Channel No. 39 (320-626 MHz). Power: 1000-kw max. visual. Antenna: 1240-ft above av. terrain, 1161-ft. above ground.

Latitude 30° Longitude 89°

FCC Digital File Number: BPCDT-19991101ACA. Granted: January 22, 2001.

Note: Latitude and longitude coordinates shown are based on the North American Datum of 1927 (NAD 27) as currently required by the Mass Media Bureau of the FCC.

Multichannel TV Sound: Stereo only.

Satellite Earth Stations: RCA, 4.5-meter Ku-band; Andrew, 4.5-meter C-band; Microdyne, 5-meter KC-band; Andrew, 7-meter C-band; Microdyne, M/A-Com, Avantek receivers.

SNG Mobile Dish: RSI, 2.4-meter Ku-band.

News Services: NIWS, AP, ABC NewsOne,

Ownership: Cosmos Broadcasting Corp. (Group Owner).

Began Operation: September 15, 1962.

Represented (sales): Continental Television Sales. Represented (legal): Dow, Lohnes & Albertson PLLC.

Personnel:

Leon D. Long, Vice President & General Manager.

David Vincent, Station Manager & News Director.

Linda Sherman, General Sales Manager.

Don F. Moore, Local Sales Manager.

Ralph Caudill, National Sales Manager.

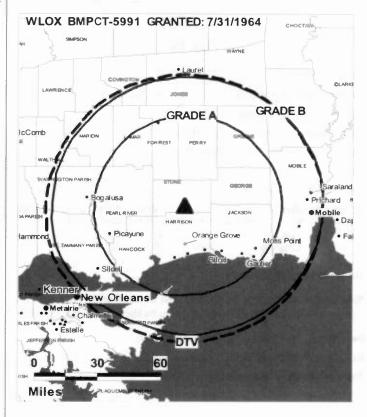
John Armstrong, Engineer Supervisor.

Frank Carlisle, Business Manager.

Darlene Duffano, Program Director.

Todd Durbin, Promotion Director.

Pat Fagan, Research Director.



© 2005 Warren Communications News

Tim Biesel, Creative Services Manager

Glennis Crowell, Traffic Manager.

Rates: On request.

City of License: Biloxi. Statlon DMA: Biloxi-Gulfport, MS. Rank: 156.

GrandTotal	Cable TV Households	Non-cable TV Households	Total TV Households
Estimated Station Totals * Average Weekly Circulation (2004) Average Daily Circulation (2004)	169,400 117,456	145,390 47,196	314,790 164,652 94,165
Station OMA Total	Cable	Non-cable	Total

Station OMA Total	Cable	Non-cable	Total
	TV Households	TV Households	TV Households
Estimated Station Totals * Average Weekly Circulation (2004) Average Daily Circulation (2004)	96,750 81,082	36,780 24,805	133,530 105,887 69,272

Other OMA Total	Cable	Non-cable	Total
	TV Households	TV Households	TV Households
Estimated Station Totals * Average Weekly Circulation (2004) Average Dally Circulation (2004)	72,650 36,374	108,610 22,391	181,260 58,765 24,893

^{*}Estimated station totals are sums of the Nielsen TV and Cable TV household estimates for each county in which the station registers viewing of more than 5% as per the Nielsen Survey Methods.

WLOX-DT Ch. 39

Network Service: ABC

Licensee: LibCo Inc., 639 Isbell Rd., Suite 390, Reno, NV 89509.

Studio: 208 DeBuys Rd., Biloxi, MS 39531. Mailing Address: Box 4596, Biloxi, MS 39535. Phone: 228-896-1313. Fax: 228-896-0749

E-mail: wlox@wlox.com

Web Site: http://www.wlox.com

Technical Facilities: Channel No. 39 (320-626 MHz). Authorized power: 1000-kw

max. visual. Antenna: 1240-ft above av. terrain, 1161-ft. above ground.

Latitude Longitude

899

43' 05

28'

Transmitter: 3 mi. NE of McHenry.

Note: Latitude and longitude coordinates shown are based on the North American Datum of 1927 (NAD 27) as currently required by the Mass Media Bureau of the FCC.

Ownership: Cosmos Broadcasting Corp. (Group Owner).

Began Operation: January 26, 2003.

Represented (sales): Continental Television Sales.

Represented (legal): Dow, Lohnes & Albertson PLLC.

Represented (engineering): du Treil, Lundin & Rackley Inc.

Personnel:

Leon Long, Vice President & General Manager.

David Vincent, Station Manager & News Director.

Linda Sherman, General Sales Manager.

Don F. Moore, Local Sales Manager.

Ralph Caudill, National Sales Manager.

John Armstrong, Engineer Supervisor.

Frank Carlisle, Business Manager.

Darlene Duffano, Program Director.

Todd Durbin, Promotion Director.

Pat Fagan, Research Director.

Tim Biesel, Creative Services Manager.

Glennis Crowell, Traffic Manager.

Highest 30 Sec. Rate: \$1400.

City of License: Biloxi. Station DMA: Biloxi-Gulfport, MS. Rank: 156.

Mississippi — Columbus

WCBI-DT Ch. 35

Network Service: CBS.

Licensee: WCBI-TV LLC, 27 Albercom St., Savannah, GA 31412.

Studio: 201 5th St., Columbus, MS 39703.

Mailing Address: Box 271, Columbus, MS 39703.

Phone: 601-327-4444. Fax: 662-329-1004.

E-mall: cbruce@wcbi.com
Web Site: http://www.wcbi.com

Technical Facilities: Channel No. 35 (596-602 MHz). Authorized power: 708-kw max.

visual. Antenna: 1916-ft above av. terrain, 1680-ft. above ground.

Latitude Longitude 33° 88° 45' 52' 06" 40"

Note: Latitude and longitude coordinates shown are based on the North American Datum of 1927 (NAD 27) as currently required by the Mass Media Bureau of the FCC.

Ownership: Morris Network Inc. (Group Owner).

Began Operation: Station operating; no on-air date.

Represented (legal): Fletcher, Heald & Hildreth PLC.

Represented (sales): Blair Television.

Persennel:

Carl Bruce, General Manager.

Bobby Berry, General & Local Sales Manager.

Charles Hill-Morris, National Sales Manager.

Dutch Terry, News Director.

Gary Savage, Engineering Director.

Andy Coleman, Business Manager.

T. J. Tate, Production Manager.

Domna Hitchcock, Traffic Manager.

City of License: Columbus. Station DMA: Columbus-Tupelo-West Point, MS.

Rank: 132.

WCBI-TV Ch. 4

Network Service: CBS.

Licensee: WCBI-TV LLC, 27 Albercom St., Savannah, GA 31412.

Studio: 201 5th St. S. Columbus, MS 39701.

Malling Address: Box 271, Columbus, MS 39703

Phone: 662-327-4444. Fax: 602-329-1004

E-mail: cbruce@wcbi.com

Web Site: http://www.wcbi.com

Technical Facilities: Channel No. 4 (66-72 MHz). Authorized power: 100-kw visual, 10-kw aural, Antenna: 1800-ft above av. terrain, 535-ft. above ground, 2335-ft.

above sea level.

Longitude

889

07' 52 44'

Transmitter: Hwy. 47, 4-mi. NE of Montpeller.

Digital Facilities: Channel No. 35 (596-602 MHz). Power: 708-kw max. visual. Antenna: 1916-ft above av. terrain, 1680-ft, above ground.

Latitude Longitude

88°

52

40'

FCC Digital File Number: BPCDT-19991029AES. Granted: March 30, 2000.

Note: Latitude and longitude coordinates shown are based on the North American Datum of 1927 (NAD 27) as currently required by the Mass Media Bureau of the FCC.

Multichannel TV Sound: Stereo only.

Satellite Earth Stations: Transmitter Larcan; M/A-Com, 4-meter; DH Satellite, 4.5-meter; Scientific-Atlanta, 4.6-meter; Andrew, 4.6-meter Ku-band; Scientific-Atlanta, 7-meter; Scientific-Atlanta, M/A-Com, DX Communications receivers.

SNG Mobile Dish: Radiator Systems, 2.8-meter Ku-band.

News Services: CNN Newsource, CBS Newspath, AP.

Ownership: Morris Network Inc. (Group Owner)

Began Operation: July 13, 1956. Sale to present owner by Imes Communications approved by FCC December 31, 2003.

Represented (sales): Blair Television,

Represented (legal): Fletcher, Heald & Hildreth PLC.

Personnel:

Carl Bruce, General Manager.

Bobby Berry, General & Local Sales Manager.

Charles Hill-Morris, National Sales Manager.

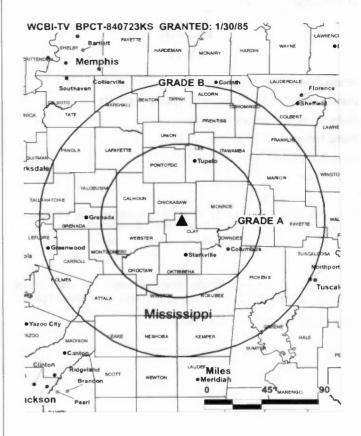
Gary Savage, Engineering Director.

Dutch Terrry, News Director.

Andy Coleman, Business Manager.

T. J. Tate, Production Manager.

Donna Hitchcock, Traffic Manager.



© 2005 Warren Communications News

Rates: On request.

City of License: Columbus. Station DMA: Columbus-Tupelo-West Point, MS.

Rank: 132

GrandTotal

Circulation © 2004 Nielsen. Coverage based on Nielsen study

	I V Households	I v Households	I v Households
Estimated Station Totals * Average Weekly Circulation (2004) Average Daily Circulation (2004)	120,130 65,706	143,040 52,187	263,170 117,893 61,189
Station DMA Total	Cable TV Households	Non-cable TV Households	Total TV Households
Estimated Station Totals * Average Weekly Circulation (2004) Average Daily Circulation (2004)	95,550 58,775	82,560 43,179	178,110 101,954 54,419
Other DMA Total	Cable TV Households	Non-cable TV Households	Total TV Households
Estimated Station Totals * Average Weekly Circulation (2004) Average Daily Circulation (2004)	24,580 6,931	60,480 9,008	85,060 15,939 6,770

Cable

Non-cable

Total

^{*}Estimated station totals are sums of the Nielsen TV and Cable TV household estimates for each county in which the station registers viewing of more than 5% as per the Nielsen Survey Methods,

WXVT Ch. 15

Network Service: UPN, CBS

Licensee: Saga Broadcasting LLC, 73 Kercheval Ave., Grosse Pointe Farms, MI 48236

Studio: 3015 E. Reed Rd., Greenville, MS 38703.

Mailing Address: 3015 E. Reed Rd., Greenville, MS 38703.

Phone: 662-334-1500. Fax: 662-378-8122.

E-mail: dcavileer@tecinfo.com Web Site: http://www.wxvt.com

Technical Facilities: Channel No. 15 (476-482 MHz). Authorized power: 2750-kw max. & 891-kw horizontal visual, & 178-kw horizontal aural. Antenna: 890-ft above av. terrain, 919-ft. above ground, 1049-ft. above sea level.

Latitude Longitude

42'

Transmitter: 4.9-mi. SSE of Cleveland.

Digital Facilities: Channel No. 17 (488-494 MHz). Power: 98.9-kw max, visual. Antenna: 889-ft above av. terrain, 820-ft. above ground.

Latitude Longitude

33° 909 391 42

26" 18"

17.5

FCC Digital File Number: BPCDT-19991019ABP. Granted: May 03, 2001

Note: Latitude and longitude coordinates shown are based on the North American Datum of 1927 (NAD 27) as currently required by the Mass Media Bureau of the FCC.

Satellite Earth Stations: RCA, 3-meter; Harrls, 3-meter; DH Satellite, 5-meter; ADM, 5.5-meter.

News Services: CNN Newsource, CBS Newspath, AP. Ownership: Saga Communications Inc. (Group Owner).

Began Operation: November 7, 1980. Sale to Lamco Communications by Big River Broadcasting Co. approved by FCC March 5, 1984. Sale to Greenville Television Inc. approved by FCC August 28, 1991. Sale to present owner by Greenville Television Inc. approved by FCC April 22, 1999.

Represented (sales): Blair Television.

Represented (legal): Smithwick & Belendiuk PC.

Personnel:

David Cavileer, Vice President & General Manager.

Earl Phelps, News Director.

Carolyn Byars, Program Director.

Leigh McDowell, Business Manager.

Paul Serio, Chief Engineer.

Highest 30 Sec. Rate: \$550.

City of License: Greenville. Station DMA: Greenwood-Greenville, MS. Rank: 183.



© 2005 Warren Communications News

Circulation @ 2004 Nielsen. Coverage based on Nielsen study

GrandTotal	Cable TV Households	Non-cable TV Households	Total TV Households
Estimated Station Totals * Average Weekly Circulation (2004) Average Daily Circulation (2004)	74,230 45,587	30,690 8,431	104,920 54,018 29,766
Station DMA Total	Cable TV Households	Non-cable TV Households	Total TV Households
Estimated Station Totals * Average Weekly Circulation (2004) Average Daily Circulation (2004)	52,710 38,270	22,160 7,191	74,870 45,461 26,752
Other DMA Total	Cable TV Households	Non-cable TV Households	Total TV Households
Estimated Station Totals * Average Weekly Circulation (2004) Average Daily Circulation (2004)	21,520 7,317	8,530 1,240	30,050 8,557 3,014

^{*}Estimated station totals are sums of the Nielsen TV and Cable TV household estimates for each county in which the station registers viewing of more than 5% as per the Nielsen Survey Methods.

Mississippi — Greenville

WXVT-DT Ch. 17

Network Service: CBS.

Grantee: Saga Broadcasting LLC, 73 Kercheval Ave., Grosse Pointe Farms, MI 48236.

Studio: 3015 E. Reed Rd., Greenville, MS 38703.

Mailing Address: 3015 E. Reed Rd., Greenville, MS 38703.

Phone: 662-334-1500. Fax: 662-378-8122.

E-mail: dcavileer@tecinfo.com Web Site: http://www.wxvt.com

Technical Facilities: Channel No. 17 (488-494 MHz). Authorized power: 98.9-kw

max. visual. Antenna: 889-ft above av. terrain, 820-ft. above ground.

Latitude Longitude 33° 90° 39' 42' 26" 18"

Note: Latitude and longitude coordinates shown are based on the North American Datum of 1927 (NAD 27) as currently required by the Mass Media Bureau of the FCC.

News Service: CNN Newsource.

Ownership: Saga Communications Inc. (Group Owner).

Began Operation: May 1, 2002. Operating under Special Temporary Authority at 10-kw max. visual.

Represented (sales): Blair Television.

Represented (legal):

Personnel:

David Cavileer, Vice President & General Manager.

Earl Phelps, News Director.

Carolyn Byars, Program Director.

Leigh McDowell, Business Manager.

Paul Serio, Chief Engineer.

City of License: Greenville. Station DMA: Greenwood-Greenville, MS. Rank: 183.

WABG-TV

Ch. 6

Network Service: ABC

Licensee: Mississippl Broadcasting Partners, Box 1243, Greenville, MS 38701

Studios: 2001 Garrard Ave., Greenwood, MS 38930; 849 Washington Ave., Greenville,

Mailing Address: Box 1243, Greenville, MS 38701

Phone: 662-332-0949; 662-378-3055. Fax: 662-334-6420

E-mail: snelson@wabg.com

Web Site: http://www.wabg.com

Technical Facilities: Channel No. 6 (82-88 MHz). Authorized power: 100-kw visual, 10.5-kw aural. Antenna: 1960-ft above av. terrain, 2000-ft. above ground, 2115-ft. above sea level

Latitude

339 90° Longitude

Holds CP for change to 1959-ft above av. terrain, 1959-ft. above ground, 2073-ft above sea level; lat. 33 $^\circ$ 22'23", long. 90 $^\circ$ 32'25", BPCT-20030701BNS.

Transmitter: 2.3-mi. NE of city Ilmits, near Inverness.

Digital Facilities: Channel No. 54 (710-716 MHz), Power: 1000-kw max, visual, Antenna: 1877-ft above av. terrain, 1877-ft. above ground.

Latitude Longitude

90

32

23'

FCC Digital File Number: BPCDT-19991013ABI. Granted: December 07, 1999.

Note: Latitude and longitude coordinates shown are based on the North American Datum of 1927 (NAD 27) as currently required by the Mass Media Bureau of the FCC.

AM Affiliate: WABG, 1-kw (0.5-kw night), 960 kHz News Services: CNN Newsource, AP, ABC NewsOne Ownership: Bahakel Communications Ltd. (Group Owner).

Began Operation: October 20, 1959

Represented (sales): Continental Television Sales.

Personnel:

Cy N. Bahakel, President.

Sherry Nelson, General Manager & Local Sales Manager

Mandy Lester Reid, Sales Associate.

Jonas Oswalt, Sales Associate

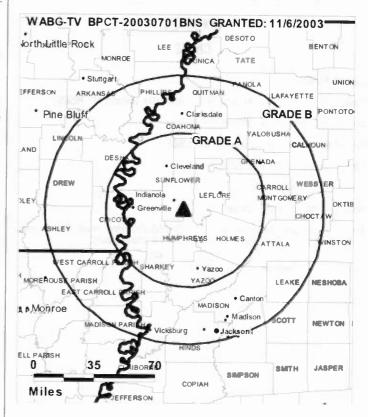
Pam Chatman, News Director.

Larry Nixon, Engineering Director.

Betty Thunderburk, Business Manager.

Donnie Reid, Production & Program Director.

Trey Clark, Traffic Manager.



© 2005 Warren Communications News

Highest 30 Sec. Rate: \$650.

Average Daily Circulation (2004)

City of License: Greenwood. Station DMA: Greenwood-Greenville, MS. Rank: 183.

Circulation © 2004 Nielsen. Coverage based on Nielsen study

GrandTotal	Cable	Non-cable	Total
	TV Households	TV Households	TV Households
Estimated Station Totals * Average Weekly Circulation (2004) Average Daily Circulation (2004)	92,030 53,922	68,960 19,221	160,990 73,143 39,535
Station DMA Total	Cable	Non-cable	Total
	TV Households	TV Households	TV Households
Estimated Station Totals * Average Weekly Circulation (2004)	52,710	22,160	74,870
	42,130	10,738	52,868

Other DMA Total	Cable	Non-cable	Total
	TV Households	TV Households	TV Households
Estimated Station Totals * Average Weekly Circulation (2004) Average Daily Circulation (2004)	39,320 11,792	46,800 8,483	86,120 20,275 8,506

^{*}Estimated station totals are sums of the Nielsen TV and Cable TV household estimates for each county in which the station registers viewing of more than 5% as per the Nielsen Survey Methods.

31,029

Mississippi — Gulfport

WXXV-DT Ch. 48

Network Service: FOX.

Grantee: Morris Network of Mississippi Inc., Box 2500, Gulfport, MS 39505.

Studio: 14351 Hwy. 49 N., Gulfport, MS 39503. Mailing Address: Box 2500, Gulfport, MS 39505.

Phone: 228-832-2525. Fax: 228-832-4442.

E-mail: Info@wxxv25.com

Web Site: http://www.wxxv25.com

Technical Facilities: Channel No. 48 (674-680 MHz). Authorized power: 300-kw max. visual. Antenna: 1496-ft above av. terraln, 1414-ft. above ground.

Longitude

30° 89° 441 03'

48" 30"

News Services: AP, Fox NewsEdge.

Ownership: Morris Network Inc. (Group Owner).

Began Operation: Station operating under Special Temporary Authority; no on-air date

Note: Latitude and longitude coordinates shown are based on the North American

Datum of 1927 (NAD 27) as currently required by the Mass Media Bureau of the FCC.

Represented (sales): Millennium Sales & Marketing.

Personnel:

Phillip D. Cox, General Manager.

Mike Travis, Sales Manager

Ray Luke, Chief Engineer.

Donna Ingram, Business Manager.

City of License: Gulfport. Station DMA: Biloxi-Gulfport, MS. Rank: 156.

WXXV-TV Ch. 25

Network Service: FOX.

Licensee: Morris Network of Mississippi Inc., 27 Abercom St., Savannah, GA 31412.

Studio: 14351 Hwy. 49 N, Gulfport, MS 39503.

Mailing Address: Box 2500, Gulfport, MS 39505.

Phone: 228-832-2525. Fax: 228-832-4442

E-mail: info@wxxv25.com

Web Site: http://www.wxxv25.com

Technical Facilities: Channel No. 25 (536-542 MHz). Authorized power: 2240-kw max. visual, 224-kw aural. Antenna: 1600-ft above av. terrain, 1540-ft. above ground, 1780-ft. above sea level.

Latitude 30° 44' 48' Longitude 89° 03' 30'

Transmitter: 4.7-mi. NE of McHenry.

Digital Facilities: Channel No. 48 (674-680 MHz). Power: 300-kw max. visual Antenna: 1496-ft above av. terrain, 1414-ft. above ground.

Latitude 30° 44' 48' Longitude 89° 03' 30"

FCC Digital File Number: BPCDT-19991014ABJ. Granted: January 11, 2001

Note: Latitude and longitude coordinates shown are based on the North American Datum of 1927 (NAD 27) as currently required by the Mass Media Bureau of the FCC.

Multichannel TV Sound: Stereo only.

Satellite Earth Station: Transmitter Harris; Comtech, 5-meter C-band; Pinzone receivers.

Ownership: Morris Network Inc. (Group Owner).

Began Operation: February 14, 1987. Sale to present owner by Prime Cities Broad-casting Corp. approved by FCC June 12, 1997. Sale to Prime Cities Broadcasting Corp. by AmSouth Realty Inc. approved by FCC May 1, 1991. Sale to AmSouth Realty Inc. by Gulf Coast TV Ltd. approved by FCC December 8, 1989.

Represented (sales): Millennium Sales & Marketing.

Represented (legal): Fletcher, Heald & Hildreth PLC.

Represented (engineering): Denny & Associates PC.

Personnel:

Phillip D. Cox, General Manager.

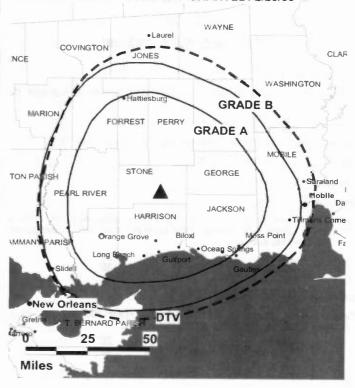
Mike Travis, Sales Manager.

Kepper, Tupper & Company

We brokered the sale of WXXV-TV

112 High Ridge Avenue, Ridgefield, CT (203)431-3366

WXXV-TV BMPCT-840824KJ GRANTED: 2/28/85



© 2005 Warren Communications News

Ray Luke, Operations Manger & Chief Engineer.

Donna Ingram, Business Manager.

Highest 30 Sec. Rate: \$500.

City of License: Gulfport. Station DMA: Biloxi-Gulfport, MS. Rank: 156.

GrandTotal	Cable	Non-cable	Total
	TV Households	TV Households	TV Households
Estimated Station Totals * Average Weekly Circulation (2004) Average Daily Circulation (2004)	170,220 63,150	100,940 20,789	271,160 83,939 28,015

Station DMA Total	Cable TV Households	Non-cable TV Households	Total TV Households
Estimated Station Totals * Average Weekly Circulation (2004) Average Daily Circulation (2004)	96,130 36,378	36,780 10,289	132,910 46,667 15,230

Other DMA Total	Cable	Non-cable	Total
	TV Households	TV Households	TV Households
Estimated Station Totals * Average Weekly Circulation (2004) Average Daily Circulation (2004)	74,090 26,772	64,160 10,500	138,250 37,2 7 2 12,785

^{*}Estimated station totals are sums of the Nielsen TV and Cable TV household estimates for each county in which the station registers viewing of more than 5% as per the Nielsen Survey Methods.

WHLT Ch. 22 (Satellite of WJTV, Jackson)

Network Service: CBS

Licensee: Media General Communications, Inc., 333 E. Franklin St., Richmond, VA

23219.

Studio: Cloverleaf Mall, 5912 Hwy, 49, Hattiesburg, MS 39401.

Mailing Address: 5912 Hwy. 49, Cloverleaf Mall, Hattiesburg, MS 39401.

Phone: 601-545-2077. Fax: 601-545-3589.

E-mail: sschrader@witv.com

Web Site: http://www.whit.com

Technical Facilities: Channel No. 22 (518-524 MHz). Authorized power: 1200-kw max. visual, 120-kw aural. Antenna: 800-ft above av. terrain, 707-ft. above ground, 1017-ft. above sea level.

Latitude Longitude

Transmitter: 4-mi. NE of Petal on Lynn Ray Rd.

Digital Facilities: Channel No. 58 (734-740 MHz). Power: 1000-kw max. visual. Antenna: 699-ft above av. terrain, 607-ft. above ground.

> Latitude Longitude

FCC Digital File Number: BPCDT-19991025ADY. Granted: October 25, 2000.

Note: Latitude and longitude coordinates shown are based on the North American Datum of 1927 (NAD 27) as currently required by the Mass Media Bureau of the FCC.

Multichannel TV Sound: Stereo only.

Satellite Earth Station: Transmitter Harris; Scientific-Atlanta, 5-meter C-band

News Service: AP

Ownership: Media General Inc. (Group Owner).

Began Operation: January 12, 1987.

Represented (sales): Blair Television.

Personnel:

Bob Romine, General Manager.

Fred Howard, Station Manager & Sales Manager.

Rick Russell, News Director.

Steve Schrader, Chief Engineer.


Billy Tinsley, Business Manager.

Jackie McOonald, Program Director.

Gary Wolferton, Marketing & Promotion Director.

Rob Ruffin, Production Manager.

Regina James, Traffic Manager.



© 2005 Warren Communications News

Rates: On request.

City of License: Hattiesburg. Statlon DMA: Hattiesburg-Laurel, MS. Rank: 168.

Circulation © 2004 Nielsen. Coverage based on Nielsen study.

GrandTotal	Cable	Non-cable	Total
	TV Households	TV Households	TV Households
Estimated Station Totals * Average Weekly Circulation (2004) Average Daily Circulation (2004)	54,570 28,379	64,240 18,083	118,810 46,462 20,512
Station DMA Total	Cable	Non-cable	Total
	TV Households	TV Households	TV Households
Estimated Station Totals * Average Weekly Circulation (2004) Average Daily Circulation (2004)	53,590 27,907	43,700 16,299	97,290 44,206 20,043
Other DMA Total	Cable	Non-cable	Total
	TV Households	TV Households	TV Households
Estimated Station Totals * Average Weekly Circulation (2004) Average Daily Circulation (2004)	980 472	20,540 1,784	21,520 2,256 469

^{*}Estimated station totals are sums of the Nielsen TV and Cable TV household estimates for each county in which the station registers viewing of more than 5% as per the Nielsen Survey Methods.

Mississippi — Hattiesburg-Laurel

WHLT-DT Ch. 58

Network Service: CBS.

Grantee: Media General Communications, Inc., 333 E. Franklin St., Richmond, VA

23219.

Studio: 5912 Hwy. 49, Cloverleaf Mall, Hattiesburg, MS 39401.

Mailing Address: 5912 Hwy. 49, Hattiesburg, MS 39401.

Phone: 601-545-2077. Fax: 601-545-3589.

E-mail: sschrader@wjtv.com Web Site: http://www.whlt.com

Technical Facilities: Channel No. 58 (734-740 MHz). Authorized power: 1000-kw

max. visual. Antenna: 699-ft above av. terrain, 607-ft. above ground.

Latitude 31° Longitude 89° 24' 20" 14' 13"

Note: Latitude and longitude coordinates shown are based on the North American Datum of 1927 (NAD 27) as currently required by the Mass Media Bureau of the FCC.

Ownership: Media General Inc. (Group Owner).

Began Operation: Station operating; no on-air date

Personnel:

Bob Romine, General Manager.

Fred Howard, Station Manager & General Sales Manager.

Rick Russell, News Director.

Steve Schrader, Chief Engineer.

Billy Tinsley, Business Manager.

Jackie McDonald, Program Director.

Gary Wolverton, Marketing & Promotion Director.

Rob Ruffin, Production Manager.

Regina James, Traffic Manager.

City of License: Hattiesburg. Station DMA: Hattiesburg-Laurel, MS. Rank: 168.

Mississippi — Holly Springs

WBUY-DT Ch. 41

Network Service: TBN.

Licensee: Trinity Broadcasting Network Inc., 2442 Michelle Dr., Tustin, CA 92780.

Studio: 3447 Cazassa Rd., Memphis, TN 38116.

Mailing Address: 3447 Cazassa Rd., Memphis, TN 38116. Phone: 901-396-9541; 714-957-9699. Fax: 901-396-9585.

E-mail: wbuy@tbn.org; ngardner@tbn.org

Web Site: http://www.tbn.org

Technical Facilities: Channel No. 41 (632-638 MHz). Authorized power: 500-kw max. visual. Antenna: 400-ft above av. terrain, 403-ft. above ground.

> Latitude Longitude

34° 89° 59' 41'

20" 13"

Note: Latitude and longitude coordinates shown are based on the North American Datum of 1927 (NAD 27) as currently required by the Mass Media Bureau of the FCC.

Dwnership: Trinity Broadcasting Network Inc. (Group Owner).

Began Operation: September 24, 2002. Standard Definition. Operating operating under Special Temporary Authority at 4.5-kw max. visual.

Personnel:

Nina Gardner, Station Manager.

Douglass Puryear, Chief Engineer.

Cliff Pickell, Production Manager.

Tamela Woods-Calvin, Public Affairs Director.

Vicki Everett, Secretary.

City of License: Holly Springs. Station DMA: Memphis, TN. Rank: 44.

WBUY-TV Ch. 40

Network Service: TBN.

Licensee: Trinity Broadcasting Network Inc., 2442 Michelle Dr., Tustin, CA 92780.

Studio: 3447 Cazassa Rd., Memphis, TN 38116.

Mailing Address: 3447 Cazassa Rd., Memphis, TN 38116.

Phone: 901-396-9541. Fax: 901-396-9585 E-mail: wbuy@tbn.org; ngardner@tbn.org

Web Site: http://www.tbn.org

Technical Facilities: Channel No. 40 (626-632 MHz). Authorized power: 4624-kw max. visual. Antenna: 465-ft above av. terrain, 468-ft. above ground, 818-ft. above sea level.

Latitude 34° 59' 20" Longitude 89° 41' 13"

Transmitter: 0.43-ml. SSW of Byhalia Rd., at Tennessee border, near Barton.

Digital Facilities: Channel No. 41 (632-638 MHz). Power: 500-kw max. visual. Antenna: 400-ft above av. terrain, 403-ft. above ground.

Latitude 34° 59' 20" Longitude 89° 41' 13"

FCC Digital File Number: BPCDT-19991101AIC. Granted: March 07, 2001

Note: Latitude and longitude coordinates shown are based on the North American Datum of 1927 (NAD 27) as currently required by the Mass Media Bureau of the FCC.

Ownership: Trinity Broadcasting Network Inc. (Group Owner).

Began Operation: September 15, 1991. Sale to All American TV Inc. by Sonlight Broadcasting Systems Inc. approved by FCC May 27, 1997. Sale to present owner by All American TV Inc. approved by FCC May 8, 2000.

Personnel:

Nina Gardner, Station Manager.

Douglass Puryear, Chief Engineer.

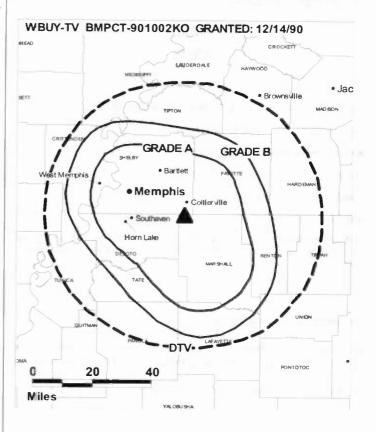
Cliff Pickell, Production Manager.

Tamela Woods-Calvin, Public Affairs Director.

Vicki Everett, Secretary.

Rates: On request.

City of License: Holly Springs. Station DMA: Memphis, TN. Rank: 44.



© 2005 Warren Communications News

Circulation © 2004 Nielsen. Coverage based on Nielsen study

Gran dT otal	Cable	Non-cable	Total
	TV Households	TV Households	TV Households
EstImated Station Totals * Average Weekly Circulation (2004) Average Daily Circulation (2004)	265,540 22,764	131,730 9,428	397,270 32,192 9,618

Station DMA Total	Cable	Non-cable	Total
	TV Households	TV Households	TV Households
Estimated Statlon Totals * Average Weekly Circulation (2004) Average Daily Circulation (2004)	265,540 22,764	131,730 9,428	397,270 32,192 9,618

^{*}Estimated station totals are sums of the Nielsen TV and Cable TV household estimates for each county in which the station registers viewing of more than 5% as per the Nielsen Survey Methods.

WKDH

Ch. 45

Network Service: ABC.

Licensee: Southern Broadcasting Inc., Box 2424, Meridian, MS 39302.

Studio: 1359 Rd. 681, Tupelo, MS 38801.

Mailing Address: Box 350, Topelo, MS 38802.

Phone: 662-842-7620. Fax: 662-844-7061.

E-mail: manager@wkdh.com

Web Site: http://www.wkdh.com

Technical Facilities: Channel No. 45 (656-662 MHz). Authorized power: 1854-kw max. visual. Antenna: 1611-ft above av. terrain, 1368-ft. above ground, 1949-ft.

above sea level.

Latitude Longitude 33° 89° 47'

40" 16"

Transmitter: 2.4-mi. from Woodland.

Note: Latitude and longitude coordinates shown are based on the North American Datum of 1927 (NAD 27) as currently required by the Mass Media Bureau of the FCC.

Ownership: Southern Broadcasting Inc. (Group Owner).

Began Operation: June 18, 2001. Pro forma assignment of permit to Southern Broadcasting Inc. from K & D Spain Partners granted by FCC August 10, 1998.

Represented (sales): Continental Television Sales.

Represented (legal): Haley, Bader & Potts PLC.

Represented (engineering): Richard L. Vega Group.

Personnel:

Mark Ledbetter, General Manager & Business Manager.

Walter Spain, Station Manager.

David Dillard, Director of Operations.

Larry Harris, General Sales Manager.

Melissa Ewing, Local Sales Manager.

Terry Smith, News Director.

Wendell Robinson, Chief Engineer.

Ed Bishop, Program Director.

Shannon Turner, Director of Production.

Donna Barnes, Traffic Manager.

City of License: Houston. Station DMA: Columbus-Tupelo-West Point, MS.

Rank: 132.

WAPT Ch. 16

Network Service: ABC.

Licensee: WAPT Hearst-Argyle Television Inc., 888 7th Ave., New York, NY 10106.

Studio: 7616 Channel 16 Way, Jackson, MS 39209.

Mailing Address: Box 10297, Jackson, MS 39289-0297.

Phone: 601-922-1607. Fax: 601-922-1663.

E-mail: gm@thejacksonchannel.com

Web Site: http://www.wapt.com/

Technical Facilities: Channel No. 16 (482-488 MHz), Authorized power: 4790-kw max. visual. Antenna: 1178-ft above av. terrain, 1037-ft. above ground, 1476-ft. above sea level.

Latitude Longitude

32°

16' 17'

41"

Transmitter: 7616 Channel 16 Way, Jackson.

Digital Facilities: Channel No. 21 (512-518 MHz). Power: 1000-kw max. visual, aural. Antenna: 1089-ft above av. terrain, 942-ft. above ground, 1388-ft. above sea level.

Latitude Longitude

32°

16' 17' 41"

Note: Latitude and longitude coordinates shown are based on the North American Datum of 1927 (NAD 27) as currently required by the Mass Media Bureau of the FCC.

Multichannel TV Sound: Stereo only.

Satellite Earth Stations: Transmitter Larcan; Scientific-Atlanta, 4-meter; Micro-dyne, 4-meter KC-band; Scientific-Atlanta, M/A-Com receivers.

News Service: AP

Ownership: Hearst-Argyle Television Inc. (Group Owner).

Began Operation: October 3, 1970. Merger with Hearst Corp. to form present owner approved by FCC June 2, 1997 (Vol. 37:13, 35). Sale to Argyle Television Inc. by Northstar Television Group Inc. approved by FCC November 7, 1994 (Television Digest, Vol. 34:37; 35:2). Sale to Northstar Television Group approved by FCC September 11, 1989. Sale to Price Communications approved by FCC June 23, 1987 (Vol. 27:21). Sale to Clay Communications by Lewis C. Hopper, et al., approved by FCC March 18, 1979. Sale to Lewis Hopper, et al., by American Public Life Insurance Co. approved by FCC March 18, 1976.

Represented (sales): Eagle Television Sales.

Personnel:

Stuart Kellogg, President & General Manager,

Jeff Wolfe, General Sales Manager.

Danny Walker, Local Sales Manager.

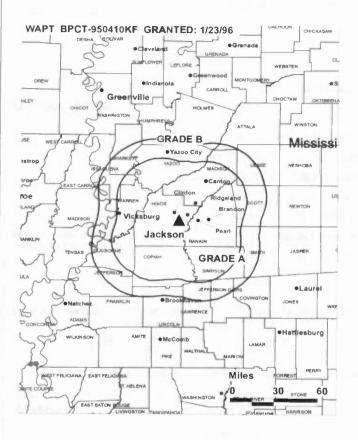
Bruce Barkley, News Director.

Tom Bondurant, Engineering Manager.

Stephen Thompson, Business Manager.

Linda Bozone, Program Director.

Abigail Flanders, Promotion Director.



© 2005 Warren Communications News

Kim Oxley, Production Manager

Tracy Mallett, Traffic Manager.

Highest 30 Sec. Rate: \$1000.

City of License: Jackson. Statlon DMA: Jackson, MS. Rank: 91.

Circulation © 2004 Nielsen. Coverage based on Nielsen study.

GrandTotal	Cable	Non-cable	Total
	TV Households	TV Households	TV Households
Estimated Station Totals * Average Weekly Circulation (2004) Average Daily Circulation (2004)	202,490 135,479	128,340 59,448	330,830 194,927 94,739

Station DMA Total	Cable	Non-cable	Total
	TV Households	TV Households	TV Households
Estimated Station Totals * Average Weekly Circulation (2004) Average Dally Circulation (2004)	183,520 130,142	122,780 58,770	306,300 188,912 93,427

Other DMA Total	Cable	Non-cable	Total
	TV Households	TV Households	TV Households
Estimated Station Totals * Average Weekly Circulation (2004) Average Daily Circulation (2004)	18,970 5,337	5,560 678	24,530 6,015 1,312

^{*}Estimated station totals are sums of the Nielsen TV and Cable TV household estimates for each county In which the station registers viewing of more than 5% as per the Nielsen Survey Methods.

WDBD Ch. 40

Network Service: WBN

Licensee: Jackson Television LLC, 700 Salnt Johns St., Suite 300, Lafayette, LA

70501

Studio: One Great Place, Jackson, MS 39209. Mailing Address: Box 6905, Jackson, MS 39209

Phone: 601-922-1234. Fax: 601-922-0268.

E-mail: tedrudolph@jam.rr.com Web Site: http://www.gomiss.com

Technical Facilities: Channel No. 40 (626-632 MHz). Authorized power: 4000-kw max. visual. Antenna: 1962-ft above av. terrain, 1854-ft. above ground, 2264-ft. above sea level.

32° 90° 12' 22' 49" Latitude Longitude

Digital Facilities: Channel No. 41 (632-638 MHz). Power: 1000-kw max. visual Antenna: 1962-ft above av. terrain, 1854-ft. above ground.

Latitude

Longitude

90°

FCC Digital File Number: BPCDT-980825KH, Granted: August 30, 2001

Note: Latitude and longitude coordinates shown are based on the North American Datum of 1927 (NAD 27) as currently required by the Mass Media Bureau of the FCC.

Ownership: Galloway/Elmore Holdings LLC

Began Operation: December 27, 1984. Transfer of control of permit to H. Bernard Dixon from Brenda Harrison approved by FCC April 30, 1985. Transfer of control to Media Central from H. Bernard Dixon approved by FCC November 26, 1985. Sale to C. Kenneth Still, trustee from Media Central, approved by FCC May 10, 1989. Sale to D & K Broadcast Properties LP approved by FCC June 22, 1989. Sale to Pegasus Communications Corp. approved by FCC February 18, 1993. Sale to present owner from Pegasus Communications Corp. approved by FCC August 11, 2003.

Represented (legal): Fletcher, Heald & Hildreth PLC.

Represented (sales): Katz Millenium

Represented (engineering): du Treil, Lundin & Rackley Inc.

Personnel:

Ted Rudolph, General Manager & Marketing Director.

Mike Dunlap, General Sales Manager

Robert Flanagan, Chief Engineer.

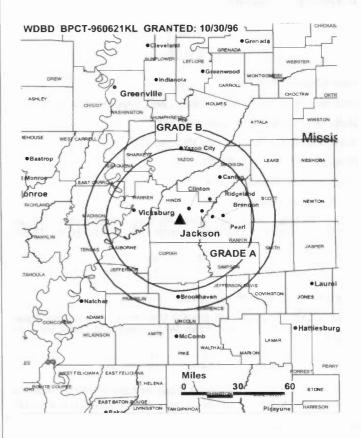
Debra Helberg, Business Manager.

Linda Jacobs, Program Director.

Heather Goode, Promotions Director.

Tim Irvine, Productions Manager.

Ruth Wadlington, Traffic Manager



© 2005 Warren Communications News

Highest 30 Sec. Rate: \$1500.

City of License: Jackson. Station DMA: Jackson, MS. Rank: 91.

Circulation © 2004 Nielsen. Coverage based on Nielsen study

GrandTotal	Cable TV Households	Non-cable TV Households	Total TV Households
Estimated Station Totals * Average Weekly Circulation (2004) Average Daily Circulation (2004)	202,640 60,011	131,040 33,829	333,680 93,840 31,717
Station DMA Total	Cable TV Households	Non-cable TV Households	Total TV Households
Estimated Station Totals * Average Weekly Circulation (2004) Average Daily Circulation (2004)	183,980 58,609	122,780 32,726	306,760 91,335 31,024
Other DMA Total	Cable TV Households	Non-cable TV Households	Total TV Households
Estimated Station Totals * Average Weekly Circulation (2004) Average Daily Circulation (2004)	18,660 1,402	8,260 1,103	26,920 2,505 693

^{*}Estimated station totals are sums of the Nielsen TV and Cable TV household estimates for each county in which the station registers viewing of more than 5% as per the Nielsen Survey Methods.

WDBD-DT

Ch. 41

Network Service: WBN.

Grantee: Jackson Television LLC, 700 Saint Johns St., Suite 300, Lafayette, LA 70501.

Studio: One Great Place, Jackson, MS 39209.

Mailing Address: Box 6905, Jackson, MS 39209.

Phone: 601-922-1234. Fax: 601-922-0268.

E-mail: tedrudolph@jam.rr.com

Web Site: http://www.gomiss.com

Technical Facilities: Channel No. 41 (632-638 MHz), Authorized power: 1000-kw max. visual, Antenna: 1962-ft above av. terrain, 1854-ft, above ground.

Latitude Longitude 32° 90° 12' 22' 49" 56"

Note: Latitude and longitude coordinates shown are based on the North American Datum of 1927 (NAD 27) as currently required by the Mass Media Bureau of the FCC.

Ownership: Galloway/Elmore Holdings LLC (Group Owner).

Began Operation: April 29, 2002. Operating under Special Temporary Authority at 50-kw max. visual.

Represented (legal): Fletcher, Heald & Hildreth PLC.

Represented (engineering): du Trell, Lundin & Rackley Inc.

Personnel:

Ted Rudolph, General Manager & Marketing Director.

Mike Dunlap, General Sales Manager.

Robert Flanagan, Chief Engineer.

Debra Helberg, Business Manager.

Linda Jacobs, Program Director.

Heather Goode, Promotions Director.

Tim Irvine, Production Manager.

Ruth Wadlington, Traffic Manager.

City of License: Jackson. Station DMA: Jackson, MS. Rank: 91.

WJTV Ch. 12

(Operates satellite WHLT, Hattiesburg-Laurel)

Network Service: CBS.

Licensee: Media General Communications, Inc., 333 E. Franklin St., Richmond, VA

23219.

Studio: 1820 TV Rd., Jackson, MS 39204.

Mailing Address: 1820 TV Rd., Jackson, MS 39204-4148

Phone: 601-372-6311. Fax: 601-372-8798.

E-mail: sschrader@wjtv.com Web Site: http://www.wjtv.com

Technical Facilities: Channel No. 12 (204-210 MHz). Authorized power: 316-kw vlsual, 43.7-kw aural. Antenna: 1630-ft above av. terrain, 1615-ft. above ground,

1949-ft, above sea level.

Latitude 32° 14' 25.59" Longitude 90° 24' 15.05"

Transmitter: 1.5-mi. SE of Raymond, 0.3-ml. S of Rte. 18.

Digital Facilities: Channel No. 52 (698-704 MHz). Power: 1000-kw max. visual.

Antenna: 1522-ft above av. terrain, 1483-ft. above ground.

Latitude 32° 14' Longltude 90° 24'

FCC Digital File Number: BPCDT-19991025AEF. Granted: December 08, 1999.

Note: Latitude and longitude coordinates shown are based on the North American Datum of 1927 (NAD 27) as currently required by the Mass Media Bureau of the FCC.

News Service: AP.

Ownership: Media General Inc. (Group Owner).

Began Operation: March 15, 1954. In 1955, after WSLI-TV (Ch. 12) owners got permission to sell 40% interest to MissIssIppi Publishers Corp., latter took WJTV (Ch. 25) off air on May 31 and WSLI-TV switched call letters to WJTV (Television Digest, Vol. 11:16, 21, 23). Sale to News-Press & Gazette Co. by Capitol Broadcasting Company approved by FCC March 7, 1983 (Vol. 22:50). Sale to New Vision Television I Inc. approved by FCC September 7, 1993 (Vol. 33:28). Sale to Ellis Communications approved by FCC February 10, 1995 (Vol. 34:48; 35:14). Transfer of control to Raycom Media approved July 26, 1996. Raycom swap of WHLH, Hattiesburg, WJTV, Jackson & WSAV-TV, Savannah, GA for Media General's WTVR-TV, Richmond, VA approved by FCC July 23, 1997 (Vol. 37:2).

Represented (sales): Blair Television.

Personnel:

Bob Romine, General Manager.

Ron Romines, General Sales Manager.

Rick Russell, News Director.

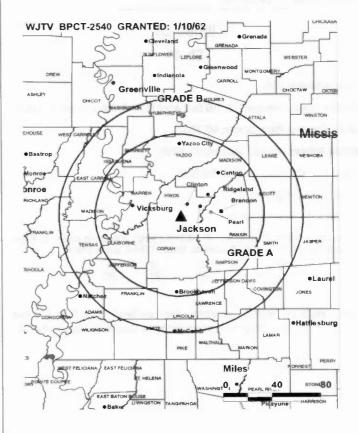
Steve Schrader, Chief Engineer.

Billy Tinsley, Business Manager.

Jackie McDonald, Program Director.

Gary Wolverton, Marketing & Promotion Director.

David Bunger, Production Manager.



© 2005 Warren Communications News

Regina James, Traffic Director.

Highest 30 Sec. Rate: \$800.

City of License: Jackson. Station DMA: Jackson, MS. Rank: 91.

Circulation © 2004 Nielsen. Coverage based on Nielsen study.

GrandTotal	Cable TV Households	Non-cable TV Households	Total TV Households
Estimated Station Totals * Average Weekly Circulation (2004) Average Dally Circulation (2004)	249,840 155,286	150,300 79,375	400,140 234,661 124,791
Station DMA Total	Cable TV Households	Non-cable TV Households	Total TV Households
Estimated Station Totals * Average Weekly Circulation (2004) Average Daily Circulation (2004)	185,040 136,262	122,780 76,060	307,820 212,322 117,174
Other DMA Total	Cable TV Households	Non-cable TV Households	Total TV Households
Estimated Station Totals * Average Weekly Circulation (2004) Average Daily Circulation (2004)	64,800 19,024	27,520 3,315	92,320 22,339 7,617

^{*}Estimated station totals are sums of the Nielsen TV and Cable TV household estimates for each county in which the station registers viewing of more than 5% as per the Nielsen Survey Methods.

WJTV-DT Ch. 52

Network Service: CBS.

Grantee: Media General Communications, Inc., 333 E. Franklin St., Richmond, VA

23219.

Studio: 1820 TV Rd., Jackson, MS 39204-4148.

Mailing Address: Jackson, MS 39204-4148.

Phone: 601-372-6311; 804-649-6000. Fax: 804-372-8798.

E-mall: sschrader@wjtv.com
Web Site: http://www.wjtv.com

Technical Facilities: Channel No. 52 (698-704 MHz). Authorized power: 1000-kw

max. visual. Antenna: 1522-ft above av. terrain, 1483-ft. above ground.

Latitude Longitude 32°

14'

26

Note: Latitude and longitude coordinates shown are based on the North American Datum of 1927 (NAD 27) as currently required by the Mass Media Bureau of the FCC.

Ownership: Media General Inc. (Group Owner).

Began Operation: April 19, 2002. Operating under Special Temporary Authority at 33-kw max. visual.

Personnel:

Bob Romine, General Manager.

Ron Romines, General Sales Manager.

Rick Russell, News Director.

Steve Schrader, Chief Engineer.

Billy Tinsley, Business Manager.

Jackie McDonald, Program Director.

Gary Wolverton, Marketing & Promotion Director.

David Bunger, Production Manager.

Regina James, Traffic Manager.

City of License: Jackson. Station DMA: Jackson, MS. Rank: 91.

WLBT Ch. 3

Network Service: NBC.

Licensee: CivCo Inc., 639 Isbell Rd., Suite 390, Reno, NV 89509.

Studio: 715 S. Jefferson St., Jackson, MS 39201-5622.

Mailing Address: 715 S. Jefferson St., Jackson, MS 39201-5622.

Phone: 601-948-3333. Fax: 601-960-4412.

E-mail: curtis@wlbt.net

Web Site: http://www.wlbt.com

Technical Facilities: Channel No. 3 (60-66 MHz). Authorized power: 95.5-kw visual, 19.1-kw aural. Antenna: 2050-ft above av. terrain, 1999-ft. above ground, 2419-ft. above sea level.

Latitude 32° 12' 46" Longitude 90° 22' 54"

Transmitter: 12-mi. SW of Jackson

Digital Facilities: Channel No. 9 (186-192 MHz). Power: 7-kw visual, aural. Antenna: 1289-ft above av. terrain, 1175-ft. above ground, 1585-ft. above sea level.

Latitude 32° 12' 49° Longitude 90° 22' 56°

Note: Latitude and longitude coordinates shown are based on the North American Datum of 1927 (NAD 27) as currently required by the Mass Media Bureau of the FCC.

Multichannel TV Sound: Stereo only.

Satellite Earth Station: Transmitter Larcan; Comtech, 5-meter; Pinzone receivers.

News Service: AP.

Ownership: Cosmos Broadcasting Corp. (Group Owner)

Began Operation: December 20, 1953. Original licensee, Lamar Life Insurance Co., denled renewal of license by court decision June 20, 1969. InterIm operating authority granted June 2, 1971 to Communications Improvement which began operation June 14, 1971. TV-3 began operation February 1, 1980. Sale to Civic Communications Corp. approved by FCC December 13, 1983. Sale to present owner by Civic Communications Corp. approved by FCC September 25, 2000 (Television Digest, Vol. 40:26).

Represented (sales): Continental Television Sales.

Represented (legal): Wiley, Rein & Fielding.

Personnel:

Haynes Hipp, President.

Dan Modisett, Vice President & General Manager.

Frankie Thomas, General Sales Manager.

Peggy Jeter, Local Sales Manager.


Dennis Smith, News Director.

Curtis McKnight, Chief Engineer.

Frank Carlisle, Business & Regional Manager.

Ingrid Cloy, Marketing Director.

Jacqueline Ellens, Promotion Director.



© 2005 Warren Communications News

Phil Flowers, Production Manager.

Teresa White, Traffic Manager.

Rates: On request.

City of License: Jackson. Station DMA: Jackson, MS. Rank: 91.

Circulation © 2004 Nielsen. Coverage based on Nielsen study.

GrandTotal	Cable	Non-cable	Total
	TV Households	TV Households	TV Households
Estimated Station Totals * Average Weekly Circulation (2004) Average Daily Circulation (2004)	239,050 156,484	162,890 86,139	401,940 242,623 137,519

Station DMA Total	Cable	Non-cable	Total
	TV Households	TV Households	TV Households
Estimated Station Totals * Average Weekly Circulation (2004) Average Daily Circulation (2004)	185,040 138,463	122,780 81,135	307,820 219,598 128,704

Other DMA Total	Cable	Non-cable	Total
	TV Households	TV Households	TV Households
Estimated Station Totals * Average Weekly Circulation (2004) Average Daily Circulation (2004)	54,010 18,021	40,110 5,004	94,120 23,025 8,815

^{*}Estimated station totals are sums of the Nielsen TV and Cable TV household estimates for each county In which the station registers viewing of more than 5% as per the Nielsen Survey Methods.

WDAM-DT Ch. 28

Network Service: NBC.

Licensee: WDAM LIcense Subsidiary Inc., 201 Monroe St., RSA Tower, Suite 710, Montgomery, AL 36104.

Studio: Hwy. 11 N, Hattiesburg, MS 39402.

Mailing Address: Box 16269, Hattiesburg, MS 39404.

Phone: 601-544-4730; 601-649-3111. Fax: 601-584-9302.

E-mail: jcameron@raycommedia.com

Web Site: http://www.wdam.com

Technical Facilities: Channel No. 28 (554-560 MHz). Authorized power: 79-kw max. visual. Antenna: 420-ft above av. terrain, 474-ft. above ground, 656-ft. above sea level

Latitude Longitude 31°

27'

12" 05"

Note: Latitude and longitude coordinates shown are based on the North American Datum of 1927 (NAD 27) as currently required by the Mass Media Bureau of the FCC.

Ownership: Raycom Media Inc. (Group Owner).

Began Operation: April 26, 2002. Standard Definition.

Personnel:

Jim Cameron, Vice President & General Manager,

Randy Swan, News Director.

Ted Palmer, General Sales Manager.

Dickie Mauldin, Local Sales Manager.

Cindy Smith, Local Sales Manager.


Wanda Morrison, National Sales Manager.

Jim Wilkinson, Chief Engineer.

Bobby Smith, Assistant Chlef Engineer.

Pam Napier, Business Manager.

Brenda Parker, Promotion Director.



© 2005 Warren Communications News

Louis Young, Production Manager

Pam McGovern. Creative Services Director.

Betty Young, Traffic Manager.

Beth McAlexander, Human Resources Director.

City of License: Laurel. Station OMA: Hattiesburg-Laurel, MS. Rank: 168.

WDAM-TV

Ch. 7

Network Service: NBC

Licensee: WDAM License Subsidiary Inc., 201 Monroe St., RSA Tower, Suite 710, Montgomery, AL 36104.

Studio: Hwy. 11 N, Hattiesburg, MS 39402.

Malling Address: Box 16269, Hattiesburg, MS 39404-6269.

Phone: 601-649-3111; 601-544-4730. Fax: 601-584-9302.

E-mall: jcameron@raycommedia.com

Web Site: http://www.wdam.com

Technical Facilities: Channel No. 7 (174-180 MHz). Authorized power: 316-kw visual, 47-kw aural. Antenna: 529-ft above av. terrain, 576-ft. above ground, 771-ft. above sea level.

31° 12" Latitude Longitude

Transmitter: U.S. Hwy. 11, approx. 1.2-ml. N of Eastabutchie.

Digital Facilities: Channel No. 28 (554-560 MHz). Power: 79-kw max. visual. Antenna: 420-ft above av. terrain, 474-ft. above ground, 656-ft. above sea level.

> Latitude 05 Longitude 89

FCC Digital File Number: BMPCDT-20020306AAN. Granted: October 29, 2002.

Note: Latitude and longitude coordinates shown are based on the North American Datum of 1927 (NAD 27) as currently required by the Mass Media Bureau of the FCC.

Satellite Earth Stations: Transmitter RCA; Harris, 3.5-meter; Harris, 8-meter; M/ A-Com, Harris, Avcom receivers.

News Service: AP

Ownership: Raycom Media Inc. (Group Owner).

Began Operation: June 8, 1956. First broadcast on Ch. 9. Two months later WDSU-TV New Orleans, acquired 51% Interest, with remaining 49% being held equally by 4 founding partners, Dave A. & Harold M. Matison and Milton J. & Alvin H. Fine (Television Digest, Vol. 12:31, 38). Plant was sold to owners, who held CP for Ch. 7, Laurel, MS; when WDSU-TV received FCC authorization to shift WAFB-TV, Baton Rouge from Ch. 28 to Ch. 9 pending outcome of hearings, new owners began operation on Ch. 7 September 3, 1959 (Vol. 13:44; 15:36). Sale of 43.75% to S. A. Rosenbaum as well as stock to Marvin Reuben & Jerry P. Keith by William S. Smylie family approved by FCC December 7, 1960 (Vol. 16:49, 50). Sale to Beam Communications approved by FCC July 27, 1983. Sale to Federal Broadcasting Company approved by FCC August 2, 1990. Sale to Raycom Media Inc. approved by FCC September 24, 1996.

Represented (sales): Katz Continental Television.

Represented (legal): Hogan & Hartson LLP

Represented (engineering): Carl T. Jones Corp.

Personnel:

Jim Cameron, Vice President & General Manager.

Ted Palmer, General Sales Manager.

Dickie Mauldin, Local Sales Manager.

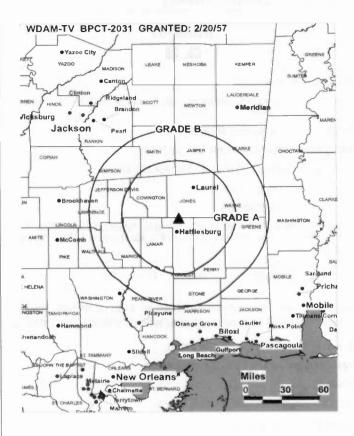
Cindy Smith, Local Sales Manager.

Wanda Morrison, National Sales Manager.

Randy Swan, News Director.

Jim Wilkinson, Chief Engineer.

Bobby Smith, Assistant Chief Engineer.



© 2005 Warren Communications News

Pam Napier, Business Manager,

Brenda Parker, Promotion Director,

Louis Young, Production Manager

Pam McGovern, Creative Services Director.

Betty Young, Traffic Manager

Beth McAlexander, Human Resources Director,

Rates: On request.

City of License: Laurel. Station DMA: Hattiesburg-Laurel, MS. Rank: 168.

Circulation © 2004 Nielsen, Coverage based on Nielsen study

GrandTotal	Cable	Non-cable	Total
	TV Households	TV Households	TV Households
Estimated Station Totals * Average Weekly Circulation (2004) Average Daily Circulation (2004)	84,210 52,390	69,870 31,112	154,080 83,502 53,736
Station DMA Total	Cable	Non-cable	Total
	TV Households	TV Households	TV Households
Estimated Station Totals * Average Weekly Circulation (2004) Average Dally Circulation (2004)	53,590 44,544	43,700 27,956	97,290 72,500 49,461
Other DMA Total	Cable	Non-cable	Total
	TV Households	TV Households	TV Households
Estimated Station Totals * Average Weekly Circulation (2004) Average Daily Circulation (2004)	30,620 7,846	26,170 3,156	56,790 11,002 4,275

^{*}Estimated station totals are sums of the Nielsen TV and Cable TV household estimates for each county in which the station registers viewing of more than 5% as per the Nielsen Survey Methods

WGBC

Ch. 30

Network Service: NBC.

Licensee: Global Communications Inc., 1151 Crestview Circle, Meridian, MS 39301

Studio: 1151 Crestvlew Circle, Meridian, MS 39301 Mailing Address: Box 2424, Meridian, MS 39302-2424.

Phone: 601-693-2424. Fax: 601-693-9889.

E-mall: operations@wqbctv.com Web Site: http://www.wgbctv.com

Technical Facilities: Channel No. 30 (566-572 MHz). Authorized power: 1600-kw max. visual, 160-kw aural. Antenna: 614-ft above av. terrain, 318-ft. above ground,

1049-ft. above sea level.

Latitude Longitude

Transmitter: 0.8-mi. S of Meridian at 4608 Skyland Dr.

Digital Facilities: Channel No. 31 (572-578 MHz). Power: 1000-kw max. visual Antenna: 600-ft above av. terrain, 358-ft. above ground.

Latitude Longitude

880

FCC Digital File Number: BPCDT-19990921AAN. Granted: January 11, 2001.

Note: Latitude and longitude coordinates shown are based on the North American Datum of 1927 (NAD 27) as currently required by the Mass Medla Bureau of the FCC.

Multichannel TV Sound: Stereo only

Satellite Earth Stations: Andrew, 3.7-meter Ku-band; Scientific-Atlanta, 4.5-meter KC-band; Harris, 4.5-meter Ku-band; Harris, 8-meter Ku-band; Harris receivers.

News Service: AP

LMA: Local marketing agreement with WMDN (C), Meridian.

Ownership: Global Communications Inc. (Group Owner).

Began Operation: September 30, 1982

Represented (sales): Millennium Sales & Marketing.

Represented (legal): Wiley, Rein & Fielding.

Personnel:

Susan Ross, General Manager & General Sale Manager.

Jack Scarbrough, Operations Supervisor.

Terry Graham, News Director.

Clyde Walker, Director Engineering & Operations.

Carol Lisenbe, Business Manager.

Renee Williams, Program Director.

Tim Garrett, Production & Creative Services Director.

Linda Jenkins, Traffic Manager.



© 2005 Warren Communications News

Highest 30 Sec. Rate: \$400.

City of License: Meridian. Station DMA: Meridian, MS. Rank: 184.

Circulation © 2004 Nielsen. Coverage based on Nielsen study

GrandTotal	Cable TV Households	Non-cable TV Households	Total TV Households
Estimated Station Totals * Average Weekly Circulation (2004) Average Daily Circulation (2004)	39,210 20,615	37,610 9,036	76,820 29,651 12,126
Station DMA Total	Cable	Non-cable	Total

Station DMA Total	Cable	Non-cable	Total
	TV Households	TV Households	TV Households
Estimated Station Totals * Average Weekly Circulation (2004) Average Dally Circulation (2004)	34,040 19,633	33,300 8,506	67,340 28,139 11,727

Other DMA Total	Cable	Non-cable	Total
	TV Households	TV Households	TV Households
Estimated Station Totals * Average Weekly Circulation (2004) Average Daily Circulation (2004)	5,170 982	4,310 530	9,480 1,512 3 9 9

^{*}Estimated station totals are sums of the Nielsen TV and Cable TV household estimates for each county in which the station registers viewing of more than 5% as per the Nielsen Survey Method

WGBC-DT Ch. 31

Network Service: NBC.

Grantee: Global Communications Inc., Box 2424, Meridian, MS 39302.

Studio: 1151 Crestview Circle, Meridian, MS 39301
Malling Address: Box 2424, Meridian, MS 39302.
Phone: 601-693-2424. Fax: 601-693-7126.

E-mail: sross@wgbctv.com

Web Site: http://www.wgbctv.com

Technical Facilities: Channel No. 31 (572-578 MHz). Authorized power: 1000-kw

max. visual. Antenna: 600-ft above av. terrain, 358-ft. above ground.

Latitude Longitude 32°

191

39.5"

Note: Latitude and longitude coordinates shown are based on the North American Datum of 1927 (NAD 27) as currently required by the Mass Media Bureau of the FCC. Ownership: Global Communications Inc. (Group Owner).

Began Operation: Station operating under Special Temporary Authority; no on-air date

Represented (sales): Millennium Sales & Marketing.

Personnel:

Susan Ross, General Manager & General Sales Manager.

Jack Scarbrough, Operations Supervisor.

Terry Graham, News Director.

Clyde Walker, Director of Engineering & Operations.

Carol Lisenbe, Business Manager.

Renee Williams, Program Director.

Tim Garrett, Creative Services & Production Manager.

Linda Jenkins, Traffic Manager.

City of License: Meridian. Station DMA: Meridian, MS. Rank: 184.

WMDN Ch. 24

Network Service: CBS.

Licensee: WMDN Inc., 6189 Federal Hwy., Fort Pierce, FL 33455.

Studio: 1151 Crestview Circle, Meridian, MS 39301

Mailing Address: 1151 Crestview Circle, Meridian, MS 39301.

Phone: 601-693-2424. Fax: 601-693-7126.

E-mall: operations@wmdn.net Web Site: http://www.wmdntv.com

Technical Facilities: Channel No. 24 (530-536 MHz). Authorized power: 745-kw max. & 621-kw horizontal visual, 75.6-kw & 63.1-kw horizontal aural. Antenna: 610-ft above av. terrain, 368-ft. above ground, 1049-ft. above sea level.

> Latitude Longitude 880 41' 28"

Holds CP for change to 581-ft above av. terrain, 994-ft. above ground, 374-ft. above sea level; lat. 32° 18° 43° , long. 88° 41° 33° , transmitter to U.S. Rte. 45, 3.67-mi. S of Meridian, in Lauderdale County. BPCT-920325KI.

Transmitter: 1151 Crestview Circle, Meridian,

Digital Facilities: Channel No. 26 (542-548 MHz). Power: 1000-kw max. visual Antenna: 542-ft above av. terrain, 300-ft. above ground

Longitude

39.54" 31.24"

FCC Digital File Number: BPCDT-990820KE. Granted: January 10, 2001.

Note: Latitude and longitude coordinates shown are based on the North American Datum of 1927 (NAD 27) as currently required by the Mass Media Bureau of the FCC.

Satellite Earth Stations: Transmitter Townsend; Vertex, 4.5-meter Ku-band; Scientific-Atlanta, 4.5-meter C-band; Prodelin, 4.5-meter C-band; Prodelin, 5meter C-band; Scientific-Atlanta, 7-meter C-band; Scientific-Atlanta, Microdyne, M/A-Com receivers.

News Service: AP

LMA: Local marketing agreement with WGBC (N), Meridian.

Dwnership: Frank K. Spaln (Group Owner)

Began Dperation: June 10, 1968. Left air October 13, 1970. Sale to Frank Spain, et al., by Delta Communications Corp. approved by FCC March 23, 1972. Resumed operation December 6, 1972. Sale to Meridian Broadcasting Partners approved by FCC August 15, 1985. Left air April 30, 1992. Resumed operation April 28, 1994 under present ownership

Represented (sales): Millennium Sales & Marketing.

Represented (legal): Haley, Bader & Potts.

Personnel:

Susan Ross, Station Manager.

Jet Scarbrough, Operations Manager.

Carol Lisenbe, Business Manager

Terry Graham, News Director.

Clyde Walker, Director of Engineering.

Renee Williams, Program Director



© 2005 Warren Communications News

Tim Garrett, Production & Creative Services Director.

Linda Jenkins, Traffic Manager.

Rates: On request.

City of License: Meridian. Station DMA: Meridian, MS. Rank: 184.

Circulation @ 2004 Nielsen. Coverage based on Nielsen study.

GrandTotal	Cable	Non-cable	Total
	TV Households	TV Households	TV Households
Estimated Station Totals * Average Weekly Circulation (2004) Average Daily Circulation (2004)	34,040 22,195	43,730 9,929	77,770 32,124 14,659

Station DMA Total	Cable	Non-cable	Total
	TV Households	TV Households	TV Households
Estimated Station Totals * Average Weekly Circulation (2004) Average Daily Circulation (2004)	34,040 22,195	33,300 9,102	67,340 31,297 14,469

Other DMA Total	Cable TV Households	Non-cable TV Households	Total TV Households
Estimated Station Totals *	0	10,430	10.430
Average Weekly Circulation (2004) Average Dally Circulation (2004)	0	827	827 190

^{*}Estimated station totals are sums of the Nielsen TV and Cable TV household estimates for each county in which the station registers viewing of more than 5% as per the Nielsen Survey Methods

WTOK-DT

Ch. 49

Network Service: ABC.

Grantee: Gray Television Licensee Inc., 815 23rd Ave., Meridian, MS 39302.

Studio: 815 23rd Ave., Meridian, MS 39302.

Mailing Address: Box 2988, Meridian, MS 39301.

Phone: 601-693-1441. Fax: 601-483-3266.

E-mail: wtok@wtok.com

Web Site: http://www.wtok.com

Technical Facilities: Channel No. 49 (680-686 MHz). Authorized power: 175-kw max.

visual. Antenna: 541-ft above av. terrain, 275-ft. above ground.

Latitude Longitude 32° 88° 191

38" 1' 28"

Note: Latitude and longitude coordinates shown are based on the North American Datum of 1927 (NAD 27) as currently required by the Mass Medla Bureau of the FCC. Ownership: Gray Television Inc. (Group Owner).

Began Operation: October 18, 2002. Operating under Special Temporary Authority at

85-kw max. visual.

Represented (legal): Wiley, Rein & Fielding.

Represented (sales): Continental Television Sales.

Personnel:

Ray J. Chumley, Vice President & General Manager.

Tim Walker, Operations Manager.

Brad LeBrun, Chief Engineer.

John Johnson, News Director.

Larry Torgerson, General Sales Manager.

Cassandra Turney, Program Director.

Julie Walker, Promotions Director.

Roy Givens, Business Manager.

City of License: Meridian. Station DMA: Meridian, MS. Rank: 184.

WTOK-TV Ch. 11

Network Service: ABC.

Licensee: Gray Television Licensee Inc., 815 23rd Ave., Meridian, MS 39302.

Studio: 815 23rd Ave., Meridian, MS 39302.

Mailing Address: Box 2988, Meridian, MS 39301.

Phone: 601-693-1441. Fax: 601-483-3266.

E-mail: wtok@wtok.com

Web Site: http://www.wtok.com

Technical Facilities: Channel No. 11 (198-204 MHz). Authorized power: 316-kw visual, 46.8-kw aural. Antenna: 536-ft above av. terrain, 319-ft. above ground,

984-ft. above sea level.

Latitude 191 38.3 Longitude 27.8

Transmitter: U.S. Hwy. 45, 1.8-mi. S of city.

Digital Facilities: Channel No. 49 (680-686 MHz). Power: 175-kw max, visual. Antenna: 541-ft above av. terrain, 275-ft. above ground.

> 32° Latitude 191 Longitude 88° 28" 41'

FCC Digital File Number: BPCDT-19991028ADD: Granted: March 10, 2002

Note: Latitude and longitude coordinates shown are based on the North American Datum of 1927 (NAD 27) as currently required by the Mass Media Bureau of the FCC.

Satellite Earth Stations: Transmitter RCA; Andrew, 4.5-meter C-band; Andrew, 7.2-meter C-band; RCA, Avantek, Andrew receivers.

News Services: CNN Newsource, AP, ABC NewsOne.

Ownership: Gray Television Inc. (Group Owner).

Began Operation: September 26, 1953. Sale to H & C Communications by Robert F. Wright, et al., approved by FCC July 28, 1981 (Television Digest, Vol. 21:14). Sale to Southwest Media Inc. (later United Broadcasting Corporation) approved by FCC October 24, 1984 (Vol. 24:26, 33). Sale to Benedek Broadcasting Co. LLC approved by FCC May 10, 1988 (Vol. 28:15). Sale to present owner by Benedek Broadcasting Co. LLC approved by FCC August 29, 2002 (Vol. 42:14).

Represented (sales): Continental Television Sales

Represented (legal): Wiley, Rein & Fielding.

Personnel:

Ray J. Chumley, Vice President & General Manager.

Larry Torgerson, General Sales Manager

John Johnson, News Director,

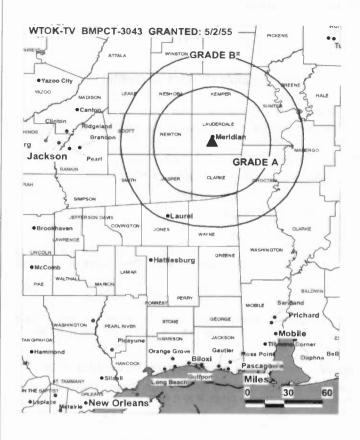
Cassandra Turney, Program Manager.

Julie Walker, Promotion Director.

Brad LeBrun, Chief Engineer

Roy Givens, Business Manager.

Tim Walker, Operations Manager.



© 2005 Warren Communications News

Highest 30 Sec. Rate: \$600

City of License: Meridian. Station DMA: Meridian, MS. Rank: 184.

Circulation © 2004 Nielsen. Coverage based on Nielsen study

GrandTotal	Cable	Non-cable	Total
	TV Households	TV Households	TV Households
Estimated Station Totals * Average Weekly Circulation (2004) Average Dally Circulation (2004)	74,540 39,717	58,910 20,809	133,450 60,526 35,835
Station DMA Total	Cable	Non-cable	Total
	TV Households	TV Households	TV Households

Station DMA Total	Cable	Non-cable	Total
	TV Households	TV Households	TV Households
Estimated Station Totals * Average Weekly Circulation (2004) Average Dally Circulation (2004)	34,040 29,267	33,300 17,590	67,340 46,857 31,268

Other DMA Total	Cable	Non-cable	Total
	TV Households	TV Households	TV Households
Estimated Station Totals * Average Weekly Circulation (2004) Average Daily Circulation (2004)	40,500 10,450	25,610 3,219	66,110 13,669 4,567

^{*}Estimated station totals are sums of the Nielsen TV and Cable TV household estimates for each county in which the station registers viewing of more than 5% as per the Nielsen Survey Methods.

WNTZ Ch. 48 (Satellite of KADN, Lafayette)

Network Service: FOX

Licensee: White Knight Bostg. of Natchez License Corp., Box 3058, Lafayette, LA 70502.

Studio: 1777 Jackson St., Alexandria, LA 71301.

Mailing Address: 1777 Jackson St., Alexandria, LA 71301.

Phone: 318-443-4700. Fax: 318-443-4899.

E-mail: fox48staff@fox48tv.com Web Site: http://www.fox48tv.com

Technical Facilities: Channel No. 48 (674-680 MHz). Authorized power: 2818-kw max. visual. Antenna: 1037-ft above av. terrain, 1020-ft. above ground, 1076-ft. above sea level.

Latitude Longitude 31°

40

0' 1'

08

30"

Holds CP for change to 5000-kw max. visual, 1801-ft above av. terrain, 1866-ft. above ground, 2019-ft. above sea level; lat. 31° 52′ 33″, long. 90° 54′ 35″, RPCT. 2001.1115.44F

Transmitter: Concordia Parish, 4.3-mi. SW of Dunbarton, near Ballina Oil Field.

Digital Facilities: Channel No. 49 (680-686 MHz). Power: 1000-kw max. vlsual Antenna: 1027-ft above av. terrain, 1020-ft. above ground.

Latitude Longitude

31°

40'

)' 08

Note: Latitude and longitude coordinates shown are based on the North American Datum of 1927 (NAD 27) as currently required by the Mass Media Bureau of the FCC.

Satellite Earth Stations: Comtech, 3.8-meter C-band; Comtech, 5-meter C-band; Plnzone receivers.

Ownership: White Knight Holdings Inc. (Group Owner).

Began Operation: November 16, 1985.

Represented (sales): Millennium Sales & Marketing.

Represented (legal): Fletcher, Heald & Hildreth PLC.

Represented (engineering): Peter V. Gureckis & Associates.

Personnel:

Sharon Carter, General Manager.


Al Smiley, Sales Manager.

Tony Guillory, Chief Engineer,

Vickie Chapman, Program & Traffic Manager.

Highest 30 Sec. Rate: \$500.

City of License: Natchez. Station DMA: Jackson, MS. Rank: 91.



© 2005 Warren Communications News

Circulation © 2004 Nielsen. Coverage based on Nielsen study

Average Weekly Circulation (2004)

Average Daily Circulation (2004)

GrandTotal	Cable	Non-cable	Total
	TV Households	TV Households	TV Households
Estimated Station Totals * Average Weekly Circulation (2004) Average Daily Circulation (2004)	77,440 35,001	41,360 5,458	118,800 40,459 14,340
Station OMA Total	Cable	Non-cable	Total
	TV Households	TV Households	TV Households
Estimated Station Totals * Average Weekly Circulation (2004) Average Daily Circulation (2004)	58,540 28,420	23,720 3,889	82,260 32,309 11,602
Other OMA Total	Cable	Non-cable	Total
	TV Households	TV Households	TV Households
Estimated Station Totals *	18,900	17,640	36,540

^{*}Estimated station totals are sums of the Nielsen TV and Cable TV household estimates for each county in which the station registers viewing of more than 5% as per the Nielsen Survey Methods.

6,581

8,150 2,738

1.569

Mississippi — Tupelo-Columbus

WTVA

Ch. 9

Network Service: NBC

Licensee: WTVA Inc., Box 350, Tupelo, MS 38802.

Studio: 1359 Road 681, Tupelo, MS 38801. Mailing Address: Box 350, Tupelo, MS 38802.

Phone: 662-842-7620. Fax: 662-844-7061.

E-mail: manager@wtva.com Web Site: http://www.wtva.com

Technical Facilities: Channel No. 9 (186-192 MHz). Authorized power: 316-kw visual, 31.6-kw aural. Antenna: 1780-ft above av. terraln, 1590-ft. above ground, 2170-ft.

above sea level

Latitude Longitude 16"

Transmitter: 2.1-mi. NW of Woodland.

Digital Facilities: Channel No. 8 (180-186 MHz). Power: 257-kw visual. Antenna: 1732-ft above av. terrain, 1490-ft. above ground, 2070-ft. above sea level.

Longitude 89° 051 16

Note: Latitude and longitude coordinates shown are based on the North American Datum of 1927 (NAD 27) as currently required by the Mass Media Bureau of the FCC.

SNG Mobile Dish: Hubcom, Ku-band.

News Service: AP

LMA: Local marketing agreement with WLOV-TV (F), West Point.

Ownership: WTVA Inc. (Group Owner). Began Operation: March 18, 1957.

Represented (sales): Continental Television Sales.

Represented (legal): Haley, Bader & Potts PLC.

Personnel:

Frank K. Spain, President.

Robert Ledbetter, General Manager.

Larry Harris, National Sales Director.

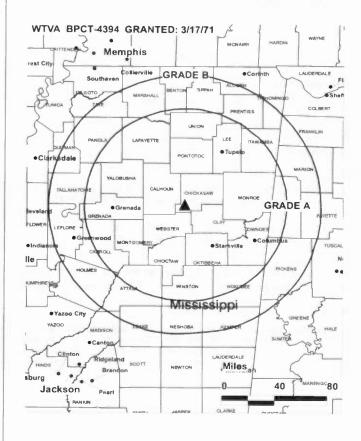
Charles Ed Bishop, Program Director.

Wendell Robinson, Chlef Engineer

David Dillard, Operations Director

Terry Smith, News Director.

Rates: On request,



© 2005 Warren Communications News

City of License: Tupelo. Station DMA: Columbus-Tupelo-West Point, MS.

Circulation © 2004 Nielsen. Coverage based on Nielsen study.

GrandTotal	Cable	Non-cable	Total
	TV Households	TV Households	TV Households
Estimated Station Totals * Average Weekly Circulation (2004) Average Daily Circulation (2004)	182,610 103,854	137,190 55,818	319,800 159,672 87,340

Station DMA Total	Cable	Non-cable	Total
	TV Households	TV Households	TV Households
Estimated Station Totals * Average Weekly Circulation (2004) Average Daily Circulation (2004)	95,550 73,092	82,560 48,897	178,110 121,989 71,296

Other DMA Total	Cable	Non-cable	Total
	TV Households	TV Households	TV Households
Estimated Station Totals * Average Weekly Circulation (2004) Average Daily Circulation (2004)	87,060 30,762	54,630 6,921	141,690 37,683 16,044

*Estimated station totals are sums of the Nielsen TV and Cable TV household estimates for each county in which the station registers viewing of more than 5% as per the Nielsen Survey Methods.

WUFX

Ch. 35

Network Service: FOX.

Licensee: Mississippl Television LLC, 700 St. Johns St., Suite 300, Lafayette, LA

70501.

Studio: One Great Place, Jackson, MS 39209.

Mailing Address: One Great Place, Jackson, MS 39209.

Phone: 601-922-1234. Fax: 601-922-0268.

Technical Facilities: Channel No. 35 (596-602 MHz). Authorized power: 5000-kw max, visual. Antenna: 830-ft above av. terrain, 801-ft. above ground, 1020-ft. above

sea level.

Latitude	32°	19'	35"
Longitude	90°	37'	003"

Note: Latitude and longitude coordinates shown are based on the North American Datum of 1927 (NAD 27) as currently required by the Mass Media Bureau of the FCC.

Ownership: Sheldon Galloway (Group Owner).

Began Operation: April 1, 2004. Per settlement agreement, KB Prime Media LLC became 50% owner of permit with Innovative Television Inc. Sale of remaining 50% interest to KB Prime Media LLC by Innovative Television LLC approved by FCC October 23, 2002. Sale to present owner from KB Prime Media LLC approved by FCC October 3, 2003.

Represented (legal): Goldberg, Godles, Wiener & Wright.

Personnel:

Mike Madigan, General Sales Manager.

Bob Axtell, Local Sales Manager.

Patti Matthews, Business Manager.

Linda Jacobs, Program Director.

Robert Flanagan, Chief Engineer.

City of License: Vicksburg. Station DMA: Jackson, MS. Rank: 91.

Circulation © 2004 Melsen. Coverage based on Nielsen study.

GrandTotal	Cable	Non-cable	Total
	TV Households	TV Households	TV Households
Estimated Station Totals * Average Weekly Circulation (2004) Average Daily Circulation (2004)	157,470 29,611	104,510 11,471	261,980 41,082 12,262
Station DMA Total	Cable	Non-cable	Total
	TV Households	TV Households	TV Households
Estimated Station Totals * Average Weekly Circulation (2004) Average Daily Circulation (2004)	157,470 29,611	104,510 11,471	261,980 41,082 12,262

^{*}Estimated station totals are sums of the Nielsen TV and Cable TV household estimates for each county In which the station registers viewing of more than 5% as per the Nielsen Survey Methods.

Mississippi — West Point

WLOV-DT Ch. 16

Network Service: FOX.

Grantee: Lingard Broadcasting Corp., 1828 L St. NW, Suite 1111, Washington, DC

20036

Studio: 1359 Rd. 681, Tupelo, MS 38801.

Mailing Address: Box 350, Tupelo, MS 38802.

Phone: 662-842-7620. Fax: 662-844-7061.

E-mail: manager@wlov.com
Web Site: http://www.wlov.com

Technical Facilities: Channel No. 16 (482-488 MHz). Authorized power: 525-kw max.

visual. Antenna: 1621-ft above av. terrain, 1378-ft. above ground.

Latitude Longitude 33°

47'

40" 16"

Note: Latitude and longitude coordinates shown are based on the North American Datum of 1927 (NAD 27) as currently required by the Mass Media Bureau of the FCC.

Ownership: Lingard Broadcasting Corp. (Group Owner).

Represented (sales): Continental Television Sales.

Personnel:

Jack Lingard, President.

Mark Ledbetter, General Manager.

Walter Spain, Station Manager.

David Dillard, Operations Director.

Larry Harris, Sales Director.

Melissa Ewing, Local Sales Manager.

Terry Smith, News Director.

Wendell Robinson, Chief Engineer.

Tammy Minor, Controller.

Edward Bishop, Program Director.

Shannon Turner, Production Director.

Donna Barnes, Traffic Director.

City of License: West Point. Station DMA: Columbus-Tupelo-West Point, MS.

Rank: 132.

WLOV-TV Ch. 27

Network Service: FOX

Licensee: Lingard Broadcasting Corp., 1828 L St. NW, Suite 1111, Washington, DC 20036

Studio: 1359 Rd. 681, Tupelo, MS 38801

Mailing Address: Box 350, Tupelo, MS 38802

Phone: 662-842-7620. Fax: 662-844-7061.

E-mail: manager@wlov.com Web Site: http://www.wlov.com

Technical Facilities: Channel No. 27 (548-554 MHz). Authorized power: 2000-kw max, & 468-kw horizontal visual, 200-kw & 46.8-kw horizontal aural. Antenna: 1680-ft above av. terrain, 1441-ft. above ground, 2021-ft. above sea level.

> Latitude Longitude

339 209 47'

4n' 05 16

Transmitter: 2.1-mi. NW of Woodland

Digital Facilities: Channel No. 16 (482-488 MHz). Power: 525-kw max. visual Antenna: 1621-ft above av. terrain, 1378-ft, above ground.

> Latitude Longitude

33 89

05

401 16

FCC Digital File Number: BPCDT-19991022ABH, Granted: May 18, 2001.

Note: Latitude and longitude coordinates shown are based on the North American Datum of 1927 (NAD 27) as currently required by the Mass Media Bureau of the FCC.

LMA: Local marketing agreement with WTVA (N), Columbus-Tupelo.

Dwnership: Lingard Broadcasting Corp. (Group Owner)

Began Operation: May 29, 1983

Represented (sales): Continental Television Sales.

Represented (legal): Robert E. Levine.

Personnel:

Jack Lingard, President.

Mark Ledbetter, General Manager

Walter Spain, Station Manager.

David Dillard, Operations Director.

Larry Harris, Sales Director.

Melissa Ewing, Local Sales Manager.

Terry Smith, News Director.

Wendell Robinson, Director of Engineering.

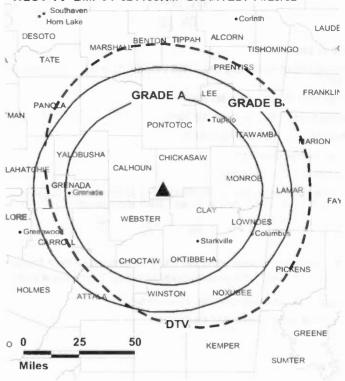
Tammy Minor, Controller,

Ed Bishop, Program Director.

Shannon Turner, Production Director

Donna Barnes, Traffic Director.

WLOV-TV BMPCT-821109KM GRANTED: 11/29/82



© 2005 Warren Communications News

Rates: On request

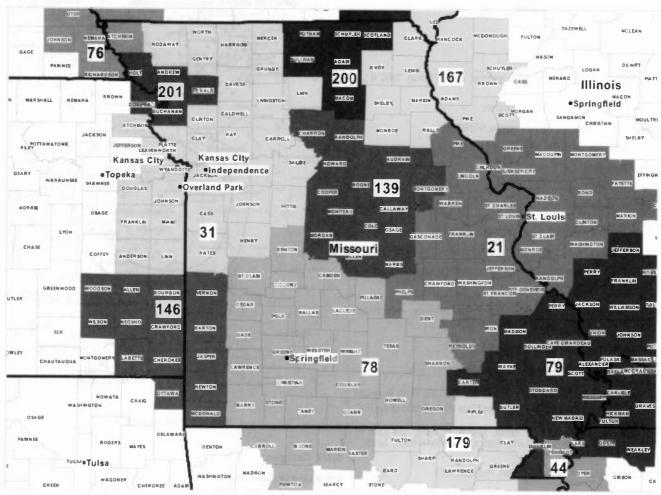
City of License: West Point. Station DMA: Columbus-Tupelo-West Point, MS.

Rank: 132.

Circulation © 2004 Nielsen. Coverage based on Nielsen study

GrandTotal	TV Households	TV Households	Total TV Households
Estimated Station Totals * Average Weekly Circulation (2004) Average Daily Circulation (2004)	115,190 51,581	109,120 28,599	224,310 80,180 31,084
Station DMA Total	Cable TV Households	Non-cable TV Households	Total TV Households
Estimated Station Totals * Average Weekly Circulation (2004) Average Daily Circulation (2004)	93,350 43,381	80,030 25,753	173,380 69,134 27,694
Other DMA Total	Cable TV Households	Non-cable TV Households	Total TV Households
Estimated Station Totals * Average Weekly Circulation (2004) Average Daily Circulation (2004)	21,840 8,200	29,090 2,846	50,930 11,046 3,390

^{*}Estimated station totals are sums of the Nielsen TV and Cable TV household estimates for each county in which the station registers viewing of more than 5% as per the Nielsen Survey Methods.



0 2	005 Warre	en Communicat	ions News
-----	-----------	---------------	-----------

MARKET	NIELSEN DMA TV HOUSEHOLDS	
St. Louis, MO	1,216,700	21
Kansas City, MO	894,580	31
Omaha, NE	396,460	76
Springfield, MO	388,530	78
Paducah, KY-Cape Girardeau-Harrisburg, MO- Mount Vemon, IL		79
Columbia-Jefferson City, MO	167,390	139
Joplin, MO-Pittsburg, KS		146
Quincy, IL-Hannibal, MO-Keokuk, IA	105,070	167
Jonesboro, AR Ottumwa, IA-Kirksville, MO St. Joseph, MO	51,190	179 200 201

Missouri Digital Station Totals as of December 1, 200				
	VHF	UHF	TOTAL	
Commercial Television	2	25	27	
Educational Television	0	5	5	
	2	30	32	

MARKET AREA COMMERCIAL STATIONS

KDNL-DT (31); KDNL-TV (30); KMOV-DT (56); KMOV (4); KNLC (24); KPLR-DT (26); KPLR-TV (11); KSDK-DT (35); KSDK (5); KTVI-DT (43); KTVI (2); WPXS (13); WRBU-DT (47); WRBU (46)

KCTV-DT (24); KCTV (5); KCWE-DT (31); KCWE (29); KMBC-DT (7); KMBC-TV (9); KMCI-DT (36); KMCI (38); KPXE-DT (51); KPXE (50); KSHB-DT (42); KSHB-TV (41); KSMO-DT (47); KSMO-TV (62); WDAF-DT (34); WDAF-TV (4)

KETV-DT (20); KETV (7); KMTV-DT (45); KMTV (3); KPTM-DT (43); KPTM (42); KXV0-DT (38); KXV0 (15); WOWT-DT (22); WOWT-TV (6)

KDEB-DT (28); KDEB-TV (27); KOLR-DT (52); KOLR (10); KSPR (33); KWBM (31); KWBS-TV (34); KYTV-DT (44); KYTV (3)

KBSI-DT (22); KBSI (23); KFVS-DT (57); KFVS-TV (12); KPOB-TV (15); WDKA-DT (50); WDKA (49); WPSD-DT (32); WPSD-TV (6); WSIL-DT (34); WSIL-TV (3); WTCT-DT (17); WTCT (27)

KMIZ-DT (22); KMIZ (17); KNLJ-DT (20); KNLJ (25); KOMU-DT (36); KOMU-TV (8); KRCG-DT (12); KRCG (13)

KFJX (14); KOAM-DT (30); KOAM-TV (7); KODE-DT (43); KODE-TV (12); KSNF-DT (46); KSNF (16)

KHQA-DT (29); KHQA-TV (7); WGEM-DT (54); WGEM-TV (10); WTJR-DT (32); WTJR (16)

KAIT-DT (9); KAIT (8); KVTJ (48) KTVO-DT (33); KTVO (3); KYOU-TV (15)

KQTV-DT (53); KQTV (2); KTAJ-DT (21); KTAJ-TV (16)

Missouri Analog Station Totals as of December 1, 2004 VHF UHF TOTAL

Commercial Television	15	15	30
Educational Television	2	3	5
	17	18	35

KBSI

Ch. 23

Network Service: FOX.

Licensee: KBSI Licensee LP, c/o Kathryn R. Schmeltzer, Shaw Pittman, 2300 N St. NW, Washington, DC 20037.

Studio: 806 Enterprise St., Cape Girardeau, MD 63701.

Malling Address: 806 Enterprise St., Cape Girardeau, MD 63701.

Phone: 573-334-1223. Fax: 573-334-1208.

E-mail: cgirard@kbsl23.com

Web Site: http://www.kbsi23.com

Technical Facilities: Channel No. 23 (524-530 MHz). Authorized power: 1860-kw max. visual, 187-kw aural. Antenna: 1781-ft above av. terrain, 1539-ft. above ground, 2247-ft. above sea level.

Latitude 37° 24' 23" Longitude 89° 33' 44"

Holds CP for change to 1781-ft above av. terrain, 1537-ft. above ground, 2247-ft. above sea level; BPCT-20040622AAT.

Digital Facilities: Channel No. 22 (518-524 MHz). Power: 1000-kw max. visual Antenna: 1775-ft above av. terrain, 1539-ft. above ground.

Latitude 37° 24' 23' Longitude 89° 33' 44'

FCC Digital File Number: BPCDT-19991028AAS. Granted: July 23, 2004.

Note: Latitude and longitude coordinates shown are based on the North American Datum of 1927 (NAD 27) as currently required by the Mass Media Bureau of the FCC.

Satellite Earth Stations: Transmitter RCA; Zenith, 3-meter KC-band; M/A-Com, 7-meter Ku-band; Gardiner, 7-meter C-band; Avcom, 10-meter C-band; Zenith, M/A-Com, Gardiner, Avcom receivers.

LMA: Local marketing agreement with WDKA (W), Paducah, KY.

Ownership: Sinclair Broadcast Group Inc. (Group Owner).

Began Operation: September 10, 1983.

Represented (legal): Shaw Pittman.

Represented (sales): Millennium Sales & Marketing.

Personnel:

Ted Stevens, General Manager.

Jennifer Chronister, General Sales Manager.

Jean Graham, National Sales Manager.

Alan Muster, Program Manager.

Chris Girard, Chief Engineer.

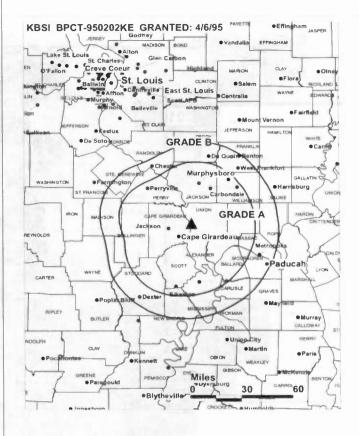
Chuck Moffitt, Creative Services Director.

Christy Benton, Business Manager.

Wanda Evans, Local Sales Manager.

John Schreiner, Traffic Manager

Rob Chronister, Production Manager.



© 2005 Warren Communications News

Rates: On request.

City of License: Cape Girardeau.

Station DMA: Paducah, KY-Cape Glrardeau-Harrisburg, MO-Mount Vernon, IL.

Rank: 79.

Circulation © 2004 Nielsen, Coverage based on Nielsen study.

GrandTotal	Cable	Non-cable	Total
	TV Households	TV Households	TV Households
Estimated Station Totals * Average Weekly Circulation (2004) Average Daily Circulation (2004)	198,730 70,643	169,990 39,968	368,720 110,611 36,738
Station DMA Total	Cable	Non-cable	Total
	TV Households	TV Households	TV Households
Estimated Station Totals * Average Weekly Circulation (2004) Average Daily Circulation (2004)	183,280 68,420	161,150 38,895	344,430 107,315 35,836
Other DMA Total	Cable	Non-cable	Total
	TV Households	TV Households	TV Households
Estimated Station Totals * Average Weekly Circulation (2004) Average Daily Circulation (2004)	15,450 2,223	8,840 1,073	24,290 3,296 902

^{*}Estimated station totals are sums of the Nielsen TV and Cable TV household estimates for each county In which the station registers viewing of more than 5% as per the Nielsen Survey Methods.

KBSI-DT

Ch. 22

Network Service: FOX.

Grantee: KBSI Licensee LP, c/o Kathryn R. Schmeltzer, Shaw Pittman, 2300 N St. NW,

Washington, DC 20037.

Studio: 806 Enterprise St., Cape Girardeau, MO 63701.

Mailing Address: 806 Enterprise St., Cape Girardeau, MD 63701

Phone: 573-334-1223. Fax: 573-334-1208.

E-mail: cgirard@kbsi23.com

Web Site: http://www.kbsi23.com

Technical Facilities: Channel No. 22 (518-524 MHz). Authorized power: 1000-kw max. visual. Antenna: 1775-ft above av. terrain, 1539-ft. above ground.

> Latitude Longitude

Holds CP for change to 435-kw max, visual, 1781-ft above av. terrain, 1537-ft. above ground, 2247-ft. above sea level; BMPCDT-20040622AAU.

Note: Latitude and longitude coordinates shown are based on the North American Datum of 1927 (NAD 27) as currently required by the Mass Media Bureau of the FCC.

Ownership: Sinclair Broadcast Group Inc. (Group Owner).

Began Operation: November 14, 2002. Standard Definition. Operating under Special Temporary Authority at 3.1-kw max. vlsual.

Represented (sales): Millennium Sales & Marketing.

Personnel:

Ted Stevens, General Manager.

Represented (legal): Shaw Pittman.

Chris Girard, Chief Engineer.

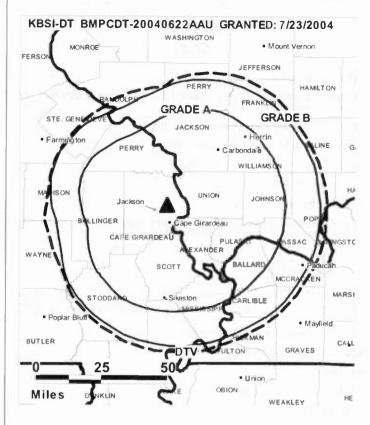
Jennifer Chronister, National Sales Manager.

Jean Graham, National Sales Manager.

Rob Chronister, Production Manager.

Alan Muster, Program Manager.

Chuck Moffitt, Creative Services Manager.



© 2005 Warren Communications News

Christy Benton, Business Manager.

Wanda Evans, Local Sales Manager

John Schreiner, Traffic Manager.

City of License: Cape Girardeau.

Statlon OMA: Paducah, KY-Cape Girardeau-Harrisburg, MO-Mount Vernon, IL.

Rank: 79.

Missouri — Cape Girardeau

KFVS-DT Ch. 57

Network Service: CBS.

Licensee: Raycom America License Subsidiary LLC, 201 Monroe St., 20th Floor, RSA

Tower, Montgomery, AL 36104.

Studio: 310 Broadway, Cape Girardeau, MO 63701.

Mailing Address: Box 100, Cape Girardeau, MO 63702.

Phone: 573-335-1212. Fax: 573-335-6303.

E-mail: manager@kfvs12.com

Web Site: http://www.kfvs12.com

Technical Facilities: Channel No. 57 (728-734 MHz). Authorized power: 246-kw max.

visual. Antenna: 1850-ft above av. terrain, 1489-ft. above ground.

Latitude

37° 89° 25' 30'

46 14"

Note: Latitude and longitude coordinates shown are based on the North American Datum of 1927 (NAD 27) as currently required by the Mass Media Bureau of the FCC.

Dwnership: Raycom Media Inc. (Group Owner).

Began Operation: April 23, 2002. High Definition.

Personnel:

Mike Smythe, Vice President & General Manager.

Paul Keener, Marketing & Promotion Director.

Chuck Voss, Creative Services Director.

Mike Wunderlich, Operations Director.


Joe Trepasso, General Sales Manager.

David Stockard, Local Sales Manager.

Brad Zaruba, National Sales Manager.

Mark Little, News Director.

Arnold Killian, Engineering Manager.



© 2005 Warren Communications News

Kathy Cowan, Business Manager & Program Director.

City of License: Cape Girardeau.

Statlon DMA: Paducah, KY-Cape Girardeau-Harrisburg, MO-Mount Vemon, IL.

Rank: 79

KFVS-TV Ch. 12

Network Service: CBS.

Licensee: Raycom America License Subsidiary LLC, 201 Monroe St., 20th Floor, RSA

Tower, Montgomery, AL 36104.

Studio: 310 Broadway, Cape Girardeau, MO 63701.

Mailing Address: Box 100, Cape Girardeau, MO 63702-0100.

Phone: 573-335-1212. Fax: 573-335-6303

E-mail: manager@kfvs12.com

Web Site: http://www.kfvs12.com

Technical Facilities: Channel No. 12 (204-210 MHz). Authorized power: 316-kw visual, 31.6-kw aural. Antenna: 2000-ft above av. terrain, 1677-ft. above ground,

2487-ft. above sea level.

25' 30' Latitude Longitude

Transmitter: 8.5-mi. N of Cape Girardeau, off County Road V.

Digital Facilities: Channel No. 57 (728-734 MHz). Power: 246-kw max. visual.

Antenna: 1850-ft above av. terrain, 1489-ft. above ground

Latitude Longitude 37° 89°

46" 30 14

FCC Digital File Number: BMPCT-20020306AAS. Granted: October 29, 2002.

Note: Latitude and longitude coordinates shown are based on the North American Datum of 1927 (NAD 27) as currently required by the Mass Media Bureau of the FCC.

Satellite Earth Stations: Transmitter Harris; RCA, 3.7-meter Ku-band; DH Satellite, 5-meter Ku-band; Standard Communications receivers.

News Services: Conus, AP

Ownership: Raycom Media Inc. (Group Owner).

Began Operation: October 3, 1954. Sale to American Family Corp. (AFLAC) by Oscar C. Hirsch, et al., approved by FCC April 4, 1979 (Television Digest, Vol. 18:41). Sale to present owner by AFLAC approved by FCC March 21, 1997.

Represented (sales): Harrington, Righter & Parsons Inc.

Represented (legal): Covington & Burling.

Personnel:

Mike Smythe, Vice President & General Manager.

Paul Keener, Marketing & Promotion Director.

Chuck Voss, Creative Services Director.

Mike Wunderlich, Operations Director.

Joe Trepasso, General Sales Manager.

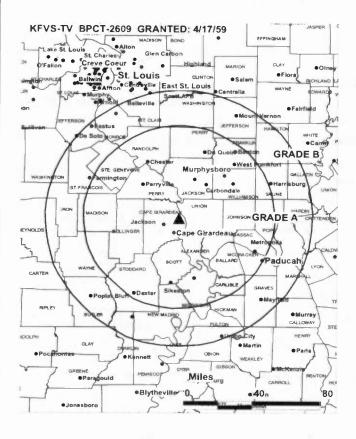
David Stockard, Local Sales Manager.

Brad Zaruba, National Sales Manager.

Mark Little, News Director.

Arnold Killian, Engineering Manager.

Kathy Cowan, Business Manager & Program Director.



© 2005 Warren Communications News

Rates: On request.

City of License: Cape Girardeau.

Station DMA: Paducah, KY-Cape Girardeau-Harrisburg, MO-Mount Vernon, IL.

Circulation © 2004 Nielsen Coverage based on Nielsen study

GrandTotal	Cable TV Households	Non-cable TV Households	Total TV Households
Estimated Station Totals * Average Weekly Circulation (2004) Average Daily Circulation (2004)	248,370 157,475	210,610 108,332	458,980 265,807 157,163
Station OMA Total	Cable	Non-cable	Total

Station OMA Total	Cable	Non-cable	Total
	TV Households	TV Households	TV Households
Estimated Station Totals * Average Weekly Circulation (2004) Average Daily Circulation (2004)	188,060 139,308	170,490 102,115	358,550 241,423 146,748

Other OMA Total	Cable	Non-cable	Total
	TV Households	TV Households	TV Households
Estimated Station Totals * Average Weekly Circulation (2004) Average Daily Circulation (2004)	60,310 18,167	40,120 6,217	100,430 24,384 10,415

^{*}Estimated station totals are sums of the Nielsen TV and Cable TV household estimates for each county in which the station registers viewing of more than 5% as per the Nielsen Survey Methods.

KMIZ Ch. 17

Network Service: ABC

Licensee: JW Broadcasting Inc., 11309 N. Meadow Sage Dr., Tucson, AZ 85737.

Studio: 501 Business Loop 70 E, Columbia, MO 65201.

Mailing Address: 501 Business Loop 70 E, Columbia, MO 65201.

Phone: 573-449-0917. Fax: 573-875-7078.

E-mall: droberts@kmiz.com
Web Site: http://www.kmiz.com

Technical Facilities: Channel No. 17 (488-494 MHz). Authorized power: 1600-kw max. visual. Antenna: 1141-ft above av. terrain, 1070-ft. above ground, 1877-ft.

above sea level

Latitude 38° 46' 29 Longitude 92° 33' 22

Transmitter: 3.5-mi. W of Jamestown.

Digital Facilities: Channel No. 22 (518-524 MHz). Power: 52.8-kw max. visual Antenna: 1142-ft above av. terraln, 1069-ft. above ground.

Latitude 38° 46' 29" Longitude 92° 33' 22"

FCC Oigital File Number: BPCDT-19991028ADL. Granted: May 12, 2000

Note: Latitude and longitude coordinates shown are based on the North American Datum of 1927 (NAD 27) as currently required by the Mass Media Bureau of the FCC.

Satellite Earth Statlons: Transmitter Tektronix; AFC, 3.7-meter Ku-band; Andrew, 4.5-meter C-band; Andrew, 7.3-meter C-band; Andrew receivers.

News Service: ABC NewsOne.

Ownership: JW Broadcasting LLC

Began Operation: December 5, 1971. Sale to Stauffer Communications by Richard E. & Robert H. Koenig approved by FCC December 13, 1984 (Television Digest, Vol. 24:43). Sale to Morris Communications by Stauffer Communications approved by FCC May 2, 1995 (Vol. 34:32). Sale to Benedek Broadcasting Co. LLC by Morris Communications approved by FCC April 12, 1996 (Vol. 35:49). Sale to Chelsey Broadcasting Co. LLC by Benedek Broadcasting Co. LLC approved by FCC August 29, 2002 (Vol. 42:14). Sale to present owner by Chelsey Broadcasting Co. LLC approved by FCC October 21, 2003.

Represented (sales): Petry Television Inc.

Represented (legal): Wiley, Reln & Fielding.

Personnel:

Randy Wright, Vice President & General Manager.

Michelle Linn, Director of Promotions & Public Relations

Mark Kammerich, Production Manager & Creative Services Director.

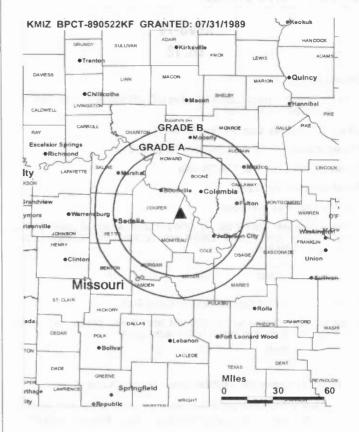
Donna Farmer, Traffic Manager.

Eric Holmes, Operation Manager & Program Director.

Mark Hotchkiss, Director of Sales.

Jim Hall, Local Sales Manager.

Curtis Varns. News Director.



© 2005 Warren Communications News

Dewayne Roberts, Chief Engineer,

Gary Peel, Business Manager.

Rates: On request

City of License: Columbia. Station DMA: Columbia-Jefferson City, MO. Rank: 139.

Circulation © 2004 Nielsen. Coverage based on Nielsen study.

GrandTotal	Cable TV Households	Non-cable TV Households	Total TV Households
Estimated Station Totals * Average Weekly Circulation (2004) Average Daily Circulation (2004)	136,480 61,940	102,450 36,892	238,930 98,832 41,867
Station DMA Total	Cable TV Households	Non-cable TV Households	Total TV Households
EstImated Station Totals * Average Weekly Circulation (2004) Average Daily Circulation (2004)	82,930 51,002	74,800 32,571	157,730 83,573 36,616
Other DMA Total	Cable TV Households	Non-cable TV Households	Total TV Households
Estimated Station Totals * Average Weekly Circulation (2004) Average Daily Circulation (2004)	53,550 10,938	27,650 4,321	81,200 15,259 5,251
	1500		

^{*}Estimated station totals are sums of the Nielsen TV and Cable TV household estimates for each county in which the station registers viewing of more than 5% as per the Nielsen Survey Methods.

Missouri — Columbia

KMIZ-DT Ch. 22

Network Service: ABC.

Grantee: JW Broadcasting LLC, 11309 N. Meadow Sage Dr., Tucson, AZ 85737.

Studio: 501 Business Loop 70 E, Columbia, MO 65201.

Mailing Address: 501 Business Loop 70 E, Columbia, MO 65201.

Phone: 573-449-0917. Fax: 573-875-7078.

E-mail: droberts@kmlz.com Web Site: http://www.kmiz.com

Technical Facilities: Channel No. 22 (518-524 MHz). Authorized power: 52.8-kw

max. visual. Antenna: 1142-ft above av. terrain, 1069-ft. above ground.

Latitude 38° 46' 29" Longitude 92° 33' 22"

Note: Latitude and longitude coordinates shown are based on the North American Datum of 1927 (NAD 27) as currently required by the Mass Media Bureau of the FCC.

Ownership: JW Broadcasting LLC.

Began Operation: Station operating under Special Temporary Authority; no on-air date.

Represented (sales): Petry Television Inc.

Personnel:

Randy Wright, Vice President & General Manager.

Michelle Linn, Director of Promotions & Public Relations.

Oonna Farmer, Traffic Manager.

Eric Holmes, Operations Manager & Program Director.

Mark Hotchkiss, Director of Sales.

Jim Hall, Local Sales Manager.

Curtis Varnes, News Director.

Dewayne Roberts, Chief Engineer.

Gary Peel, Business Manager.

Mark Kammerich, Production Manager & Creative Services Director.

City of License: Columbia. Station DMA: Columbia-Jefferson City, MO. Rank: 139.

KOMU-DT

Ch. 36

Network Service: NBC.

Licensee: The Curators of the U. of Missouri, 5550 Hwy. 63 S., Columbia, MO 65201

Studio: 5550 Hwy. 63 S, Columbia, MO 65201.

Malling Address: 5550 Hwy. 63 S, Columbia, MO 65201.

Phone: 573-882-8888. Fax: 573-884-8888.

E-mail: siddallm@mlsscuri.edu Web Site: http://www.komu.com

Technical Facilities: Channel No. 36 (602-608 MHz). Authorized power: 1000-kw

max. visual. Antenna: 738-ft above av. terrain, 663-ft. above ground.

Latitude Longitude

16"

Note: Latitude and longitude coordinates shown are based on the North American Datum of 1927 (NAD 27) as currently required by the Mass Media Bureau of the FCC.

Ownership: The Curators of the U. of Missouri (Group Owner).

Began Operation: July 1, 2002. Standard Definition.

Represented (sales): Millennium Sales & Marketing.

Personnel:

Martin L. Sidall, General Manager.

Sharon Glasker, Traffic Manager.

Al Leitl, General Sales Manager.

Tom Dugan, National Sales Manager.

Stacey Woelfel, News Director.

Chris Swisher, Chief Engineer.

Linda Tomlinson, Business Manager.

Brian Cottle, Production Manager.

Matt Garrett, Program & Marketing Director.

City of License: Columbia. Station DMA: Columbia-Jefferson City, MO. Rank: 139.

KOMU-TV Ch. 8

Network Service: NBC

Licensee: The Curators of the University of Missouri, Columbia, MO 65201

Studio: 5550 Hwy. 63 S, Columbia, MO 65201

Mailing Address: 5550 Hwy. 63 S, Columbia, MO 65201.

Phone: 573-882-8888. Fax: 573-884-8888

E-mail: slddallm@missouri.edu Web Site: http://www.komu.com

Technical Facilities: Channel No. 8 (180-186 MHz). Authorized power: 316-kw visual, 31.6-kw aural. Antenna: 793-ft above av. terrain, 738-ft. above ground, 1575-ft.

above sea level

Latitude 531 16" Longitude 48

Transmitter: U. of Missouri South Farm, 6.2-mi. SE of Columbia.

Digital Facilities: Channel No. 36 (602-608 MHz). Power: 1000-kw max, visual. Antenna: 738-ft above av. terrain, 663-ft. above ground.

Latitude 16' Longitude

FCC Digital File Number: BMPCDT-20000428ABO. Granted: November 08, 2002.

Note: Latitude and longitude coordinates shown are based on the North American Datum of 1927 (NAD 27) as currently required by the Mass Media Bureau of the FCC.

Multichannel TV Sound: Stereo only.

Satellite Earth Stations: Transmitter Harris; Harris, 4.5-meter Ku-band; Scientific-Atlanta, 4.6-meter; Harris, 6.5-meter; Scientific-Atlanta, 7-meter; Scientific-Atlanta, RCA, Harris receivers

SNG Mobile Dish: Satcom, 2.4-meter Ku-band.

News Service: AP.

Dwnership: The Curators of the U. of Missouri (Group Owner)

Began Operation: December 21, 1953

Represented (sales): Millennium Sales & Marketing.

Represented (legal): Shaw Pittman.

Personnel:

Martin L. Siddall, General Manager.

Brian Cottle, Production Manager.

Sharon Glasker, Traffic Manager.

Sharon Glasker, Traffic Manager.

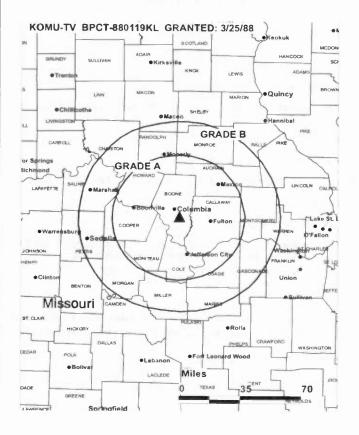
Al Leitl, General Sales Manager.

Tom Dugan, National Sales Manager.

Stacey Woelfel, News Director.

Chris Swisher, Chief Engineer.

Linda Tomlinson, Business Manager



© 2005 Warren Communications News

Matt Garrett, Program & Marketing Director.

Highest 30 Sec. Rate: \$700.

City of License: Columbia. Station DMA: Columbia-Jefferson City, MO. Rank: 139.

Circulation © 2004 Nielsen. Coverage based on Nielsen study.

Gran dT otal	Cable TV Households	Non-cable TV Households	Total TV Households
Estimated Station Totals * Average Weekly Circulation (2004) Average Daily Circulation (2004)	146,630 84,443	106,350 51,673	252,980 136,116 74,357
Station DMA Total	Cable	Non-cable	Total

Station DMA Total	Cable	Non-cable	Total
	TV Households	TV Households	TV Households
Estimated Station Totals * Average Weekly Circulation (2004) Average Daily Circulation (2004)	82,930 62,940	74,800 47,057	157,730 109,997 64,617

Other DMA Total	Cable	Non-cable	Total
	TV Households	TV Households	TV Households
Estimated Station Totals * Average Weekly Circulation (2004) Average Daily Circulation (2004)	63,700 21,503	31,550 4,616	95,250 26,119 9,740

^{*}Estimated station totals are sums of the Nielsen TV and Cable TV household estimates for each county in which the station registers viewing of more than 5% as per the Nielsen Survey Methods

Missouri — Hannibal-Quincy, Illinois

KHQA-DT Ch. 29

Network Service: CBS.

Grantee: Barrington Broadcasting Quincy Corp., 625 Madison Ave., 3rd Floor, New

York, NY 10022.

Studio: 301 S. 36th St., Quincy, IL 62301.

Mailing Address: 301 S. 36th St., Quincy, IL 62301.

Phone: 217-222-6200 (Quincy); 314-221-0209 (Hannibal). Fax: 217-228-3164.

E-mail: khqa@khqa.com

Web Site: http://www.khqa.com

Technical Facilities: Channel No. 29 (560-566 MHz). Authorized power: 648.2-kw

max. visual. Antenna: 889-ft above av. terrain, 771-ft. above ground.

Latitude Longitude 39° 91° 581

22"

Note: Latitude and longitude coordinates shown are based on the North American Datum of 1927 (NAD 27) as currently required by the Mass Media Bureau of the FCC.

Ownership: Pilot Group LP (Group Owner)

Began Operation: Station operating under Special Temporary Authority; no on-air date

Represented (legal): Paul, Hastings, Janofsky & Walker LLP.

Represented (sales): Continental Television Sales.

Personnel:

Frank Brady, Vice President & General Manager.

Sara Pasley, Marketing Director.

Paul Robertson, Promotion Director.

Kevin Herrin, Production Manager.

Tammi Trautvetter, Traffic Manager.

Cindy Johnson, Local Sales Manager.

Tracy Hagman, Local Sales Manager.

Carol Sowers, News Director.

Mike Seaver, Chief Engineer.

Carol Rees, Business Manager.

City of License: Hannibal. Station DMA: Quincy, IL-Hannibal, MO-Keokuk, IA.

Rank: 167.

KHQA-TV

Ch. 7

Network Service: CBS.

LIcensee: Barrington Broadcasting Quincy Corp., 625 Madison Ave., 3rd Floor, New

York, NY 10022

Studio: 301 S. 36th St., Quincy, IL 62301.

Mailing Address: 301 S. 36th St., Quincy, 4L 62301.

Phone: 217-222-6200 (Quincy); 314-221-0209 (Hannibal). Fax: 217-228-3164.

E-mail: khqa@khqa.com

Web Site: http://www.khqa.com

Technical Facilities: Channel No. 7 (174-180 MHz). Authorized power: 269-kw visual, 47.9-kw aural. Antenna: 890-ft above av. terrain, 804-ft. above ground, 1539-ft.

above sea level

Latitude Longitude

Transmitter: Columbus Rd., Quincy, IL.

Digital Facilities: Channel No. 29 (560-566 MHz). Power: 648.2-kw max. visual. Antenna: 889-ft above av. terrain, 771-ft. above ground.

Latitude Longitude

FCC Digital File Number: BPCDT-19991028ACR, Granted: February 22, 2001.

Note: Latitude and longitude coordinates shown are based on the North American Datum of 1927 (NAD 27) as currently required by the Mass Media Bureau of the FCC.

Satellite Earth Stations: Transmitter Harris; Harris, 3.5-meter C-band; AFC, 3.7meter Ku-band; Scientific-Atlanta, 4.6-meter C-band; Scientific-Atlanta, 7-meter C-band; Scientific-Atlanta, M/A-Com, Harris receivers.

News Services: Sports News Satellite, CNN Newsource, CBS Newspath, Bloomberg

Ownership: Pilot Group LP (Group Owner)

Began Operation: August 27, 1953. Sale to present owner by Chelsey Broadcasting Co. LLC approved by FCC March 11, 2004. Sale to Chelsey Broadcasting Co. LLC by Benedek Broadcasting Co. LLC approved by FCC August 29, 2002 (Television Digest, Vol. 42:14). Sale to Benedek Broadcasting Co. LLC by Lee Enterprises Inc. approved by FCC October 30, 1986 (Vol. 26:38).

Represented (legal): Paul, Hastings, Janofsky & Walker LLP.

Represented (sales): Continental Television Sales.

Personnel:

Frank Brady, Vice President & General Manager.

Sara Pasley, Marketing Director.

Paul Robertson, Promotion Director.

Kevin Herrin, Production Manager.

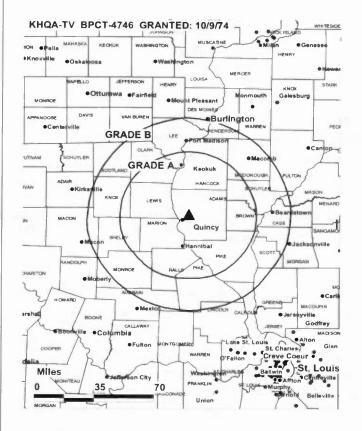
Tammi Trautvetter, Traffic Manager.

Tracy Hagman, Local Sales Manager.

Cindy Johnson, Local Sales Manager,

Carol Sowers, News Director.

Mike Seaver, Chief Engineer.



© 2005 Warren Communications News

Carol Rees, Business Manager.

Rates: On request.

City of License: Hannibal. Station DMA: Quincy, IL-Hannibal, MO-Keokuk, IA.

Rank: 167.

Circulation © 2004 Nielsen. Coverage based on Nielsen study.

GrandTotal	Cable	Non-cable	Total
	TV Households	TV Households	TV Households
Estimated Station Totals * Average Weekly Circulation (2004) Average Daily Circulation (2004)	92,220 63,379	88,810 37,977	181,030 101,356 57,181
Station DMA Total	Cable	Non-cable	Total
	TV Households	TV Households	TV Households
Estimated Station Totals * Average Weekly Circulation (2004) Average Daily Circulation (2004)	55,410 44,346	46,660 29,983	102,070 74,329 45,256
Other DMA Total	Cable	Non-cable	Total
	TV Households	TV Households	TV Households
Estimated Station Totals * Average Weekly Circulation (2004) Average Daily Circulation (2004)	36,810 19,033	42,150 7,994	78,960 27,027 11,925

^{*}Estimated station totals are sums of the Nielsen TV and Cable TV household estimates for each county in which the station registers viewing of more than 5% as per the Nielsen Survey Methods.

KNLJ Ch. 25

Network Service: IND.

Licensee: New Life Evangelistic Center Inc., Box 2525, New Bloomfield, MO 65063.

Studio: 9810 State Rd. AE, New Bloomfield, MO 65063.

Mailing Address: Box 2525, New Bloomfield, MO 65063.

Phone: 573-896-5105; 800-228-5284. Fax: 573-896-4376.

E-mail: larryr@hereshelpnet.org

Web Site: http://www.hereshelpnet.org

Technical Facilities: Channel No. 25 (536-542 MHz). Authorized power: 2042-kw max. visual, 204.2-kw aural. Antenna: 1028-ft above av. terrain, 916-ft. above ground, 1756-ft. above sea level.

Latitude 38° 42' 16" Longitude 92° 05' 20"

Transmitter: Hwys. 54 & 232, New Bloomfield.

Digital Facilities: Channel No. 20 (506-512 MHz). Power: 1000-kw max, visual. Antenna: 961-ft above av. terrain, 846-ft. above ground, 1686-ft. above sea level.

Latitude 38° 42' 15" Longitude 92° 05' 21"

FCC Digital File Number: BMPCDT-20011025AAM. Granted: January 24, 2001.

Note: Latitude and longitude coordinates shown are based on the North American Datum of 1927 (NAD 27) as currently required by the Mass Media Bureau of the FCC.

Satellite Earth Stations: Transmitter Townsend; Winegard, 3-meter; ADM, 3-meter; Uniden, Drake receivers,

Ownership: New Life Evangelistic Center Inc. (Group Owner).

Began Operation: March 30, 1986.

Represented (legal): John H. Midlen Jr.

Represented (sales): Savalli Broadcast Sales.

Personnel:

Larry Rice, President.

Penny Rice, General Manager.

Tom Branham, Production Manager,

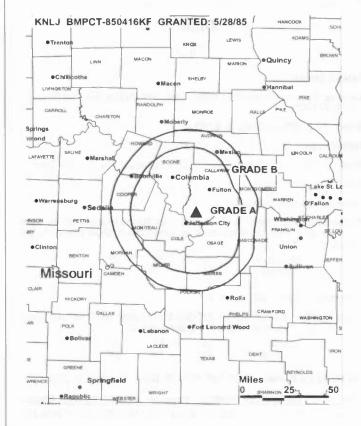
Jeff Davis, Traffic Manager.

Shawn Baker, Chief Engineer.

Highest 30 Sec. Rate: \$50.

City of License: Jefferson City. Station DMA: Columbia-Jefferson City, MO.

Rank: 139.



© 2005 Warren Communications News

Circulation © 2004 Nielsen. Coverage based on Nielsen study

GrandTotal	Cable	Non-cable	Total
	TV Households	TV Households	TV Households
Estimated Station Totals * Average Weekly Circulation (2004) Average Daily Circulation (2004)	8,090 668	36,220 3,939	44,310 4,607 889

Station DMA Total	Cable TV Households	Non-cable TV Households	Total TV Households
Estimated Station Totals * Average Weekly Circulation (2004) Average Daily Circulation (2004)	8,090 668	29,450 3,194	37,540 3,862 760

Other DMA Total	Cable TV Households	Non-cable TV Households	Total TV Households
EstImated Station Totals *	0	6,770	6,770
Average Weekly Circulation (2004) Average Dally Circulation (2004)	0	745	745 129

^{*}Estimated station totals are sums of the Nielsen TV and Cable TV household estimates for each county In which the station registers viewing of more than 5% as per the Nielsen Survey Methods.

Missouri — Jefferson City

KNLJ-DT

Ch. 20

Network Service: IND.

Grantee: New Life EvangelIstic Center Inc., 1411 Locust St., St. Louis, MO 63103.

Studio: 9810 State Rd. AE, New Bloomfield, MO 65063.

Mailing Address: Box 2525, New Bloomfield, MO 65063.

Phone: 573-896-5105; 314-436-2424. Fax: 573-896-4376.

E-mail: larry@hereshelpnet.org

Web Site: http://www.hereshelpnet.org

Technical Facilities: Channel No. 20 (506-512 MHz). Authorized power: 1000-kw max. visual. Antenna: 961-ft above av. terraln, 846-ft. above ground, 1686-ft. above

sea level.

Latitude 38° 42' 15" Longitude 92° 05' 21" Note: Latitude and longitude coordinates shown are based on the North American Datum of 1927 (NAD 27) as currently required by the Mass Media Bureau of the FCC.

Ownership: New Life Evangelistic Center Inc. (Group Owner).

Began Operation: March 8, 2002. Standard Definition. Station operating under Special Temporary Authority.

Personnel:

Larry Rice, President.

Penny Rice, General Manager.

Tom Branham, Production Manager.

Jeff Davis, Traffic Manager.

Shawn Baker, Chief Engineer.

City of License: Jefferson City. Station DMA: Columbia-Jefferson City, MO.

Rank: 139

KRCG Ch. 13

Network Service: CBS

Licensee: Mel Wheeler Inc., 5009 S. Hulen, Suite 101, Fort Worth, TX 76132.

Studio: 10188 Old Hwy. 54 N, New Bloomfield, MO 65063. Mailing Address: Box 659, Jefferson City, MO 65102

Phone: 573-896-5144. Fax: 573-896-5193.

E-mail: bfarris@krcg.com Web Site: http://www.krcg.com

Technical Facilities: Channel No. 13 (210-216 MHz). Authorized power: 316-kw visual, 47.4-kw aural. Antenna: 1012-ft above av. terrain, 929-ft. above ground,

1773-ft. above sea level.

Latitude Longitude 389 929

411 05

28

43

Transmitter: U.S. Hwy. 54, 2-ml. S of New Bloomfleld.

Digital Facilities: Channel No. 12 (204-210 MHz). Power: 15.1-kw visual. Antenna: 1010-ft above av. terrain, 897-ft. above ground.

Latitude Longitude

929

05

30"

FCC Digital File Number: BPCDT-19991019ABL. Granted: March 07, 2001

Note: Latitude and longitude coordinates shown are based on the North American Datum of 1927 (NAD 27) as currently required by the Mass Media Bureau of the FCC.

Multichannel TV Sound: Stereo only

Satellite Earth Stations: Transmitter Harris; M/A-Com, 3.7-meter Ku-band; Scientific-Atlanta, 4.6-meter C-band; Scientific-Atlanta, 7-meter C-band; Scientific-Atlanta, M/A-Com receivers.

News Services: CNN Newsource, CBS Newspath, AP.

Ownership: Mel Wheeler Inc. (Group Owner).

Began Operation: February 13, 1955. Sale to present owner by Price Communications approved by FCC September 9, 1988. Sale to Price Communications by LDX Broadcast approved by FCC November 15, 1984 (Television Digest, Vol. 24:36). Sale, including former satellite KMOS-TV, Sedalia, MO & KWOS(AM), to Mid-America TV by Jefferson TV Co. (Mrs. W. H. Weldon) approved by FCC July 13, 1966 (Vol. 5:52; 6:29).

Represented (sales): Continental Television Sales.

Represented (legal): Pepper & Corazzini LLP

Represented (engineering): Lohnes & Culver.

Personnel:

Betsy Farris, Vice President & General Manager.

Kevin O'Neal, Promotions Manager

Dave Griffith, Production Manager.

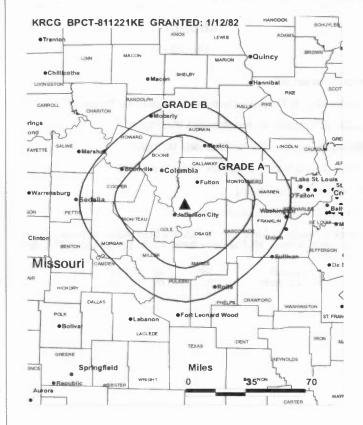
Renee Braun, Traffic Manager.

Lee Gordon, Station & Programming Manager.

Roger Hulett, Sales Manager, Jefferson City.

Wendy Bahr, Sales Manager, Columbia.

Jeff Raker, News Director



© 2005 Warren Communications News

Jim Malone, Chief Engineer.

Kim Falter, Business Manager.

Highest 30 Sec. Rate: \$750.

City of License: Jefferson City. Station DMA: Columbia-Jefferson City, MO

Rank: 139.

GrandTotal	Cable	Non-cable	Total
	TV Households	TV Households	TV Households
Estimated Station Totals * Average Weekly Circulation (2004) Average Dally Circulation (2004)	145,820 73,250	116,540 52,121	262,360 125,371 67,272
Station DMA Total	Cable	Non-cable	Total
	TV Households	TV Households	TV Households
Estimated Station Totals * Average Weekly Circulation (2004) Average Daily Circulation (2004)	82,930 57,441	74,800 45,933	157,730 103,374 58,331
Other DMA Total	Cable	Non-cable	Total
	TV Households	TV Households	TV Households
Estimated Station Totals * Average Weekly Circulation (2004) Average Daily Circulation (2004)	62,890 15,809	41,740 6,188	104,630 21,997 8,941

^{*}Estimated station totals are sums of the Nielsen TV and Cable TV household estimates for each county in which the station registers viewing of more than 5% as per the Nielsen Survey Methods.

Missouri - Jefferson City

KRCG-DT

Ch. 12

Network Service: CBS.

Grantee: Mel Wheeler Inc., 5009 S. Hulen, Suite 101, Fort Worth, TX 76132-1989.

Studio: 10188 Old Hwy. 54 N, New Bloomfield, MO 65063.

Mailing Address: Box 659, Jefferson City, MO 65102.

Phone: 573-896-5144. Fax: 573-896-5193.

E-mail: bfarris@krcg.com

Web Site: http://www.krcg.com

Technical Facilities: Channel No. 12 (204-210 MHz). Authorized power: 15.1-kw

visual. Antenna: 1010-ft above av. terrain, 897-ft. above ground.

Latitude Longitude 38° 92° 41' 05'

30" 44"

Note: Latitude and longitude coordinates shown are based on the North American Datum of 1927 (NAD 27) as currently required by the Mass Media Bureau of the FCC.

Ownership: Mel Wheeler Inc. (Group Owner).

Began Operation: May 1, 2003.

Represented (sales): Continental Television Sales.

Personnel:

Betsy Farris, Vice President & General Manager.

Kevin O'Neal, Promotions Manager.

David Griffith, Production Manager.

Renee Braun, Traffic Manager.

Lee Gordon, Station & Programming Manager.

Roger Hulett, Sales Manager, Jefferson City.

Wendy Bahr, Sales Manager, Columbia.

Jeff Raker, News Director.

Jim Malone, Chief Engineer.

Kim Falter, Business Manager.

City of License: Jefferson City. Station DMA: Columbia-Jefferson City, MO.

Rank: 139

KODE-DT Ch. 43

Network Service: ABC.

Grantee: Mission Broadcasting of Joplin Inc., 544 Red Rock Dr., Wadsworth, OH

44281-2211

Studio: 1928 W. 13th St., Joplin, MO 64801.

Mailing Address: 1928 W. 13th St., Joplin, MO 64801.

Phone: 417-623-7260. Fax: 417-623-3736

E-mail: abc12@kode-tv.com

Web Site: http://www.koda-tv.com

Technical Facilities: Channel No. 43 (644-650 MHz). Authorized power: 1000-kw

max. visual. Antenna: 932-ft above av. terrain, 852-ft, above ground.

Latitude Longitude 37° 94° 04'

37" 15"

Note: Latitude and longitude coordinates shown are based on the North American Datum of 1927 (NAD 27) as currently required by the Mass Media Bureau of the FCC.

Ownership: Mission Broadcasting Inc. (Group Owner).

Began Operation: Station operating under Special Temporary Authority; no on-air date

Represented (sales): Blair Television.

Represented (legal): Drinker Biddle & Reath LLP.

Personnel:

Gary Hood, General Manager.

Dean Edwards, Marketing, Creative Services & Production Manager.

Ron Lipe, General Sales Manager.

Larry Young, News Director.

Rex Chambers, Chief Engineer.

Shirley Morton, Business Manager.

Janice Rohman, Program Director & Traffic Manager.

City of License: Joplin. Station DMA: Joplin, MO-Pittsburg, KS. Rank: 146.

KODE-TV Ch. 12

Network Service: ABC

Licensee: Mission Broadcasting of Joplin Inc., 544 Red Rock Dr., Wadsworth, OH 44281-2211

Studio: 1928 W. 13th St., Joplin, MO 64801.

Mailing Address: 1928 W. 13th St., Joplin, MO 64801.

Phone: 417-623-7260. Fax: 417-623-3736.

E-mail: abc12@kode-tv.com

Web Site: http://www.kode-tv.com

Technical Facilities: Channel No. 12 (204-210 MHz). Authorized power: 316-kw visual, 63.2-kw aural. Antenna: 1020-ft above av. terrain, 938-ft. above ground. 1985-ft. above sea level.

Latitude Longitude

Transmitter: 1928 W. 13th St.

Digital Facilities: Channel No. 43 (644-650 MHz). Power: 1000-kw max. visual. Antenna: 932-ft above av. terrain, 852-ft. above ground.

Latitude Longitude

321

FCC Digital File Number: BPCDT-19991022AAV. Granted: March 07, 2001.

Note: Latitude and longitude coordinates shown are based on the North American Datum of 1927 (NAD 27) as currently required by the Mass Media Bureau of the FCC.

Satellite Earth Stations: AFC, 3.7-meter Ku-band; ADM, 3.7-meter C-band; Andrew, 4.5-meter C-band; Andrew, 7.3-meter C-band; M/A-Com, Avantek re-

News Services: AP. ABC NewsOne.

Ownership: Misslon Broadcasting Inc. (Group Owner)

Began Operation: September 26, 1954. Sale to present onwer by GOCOM Holdings LLC approved by FCC Feb. 27, 2002. Merger with GOCOM Communications LLC to form GOCOM Holdings LLC approved by FCC November 1, 1999. Sale to Grapevine Communications Inc. by Eastern Broadcasting Corp. approved by FCC July 3, 1997 (Television Digest, Vol. 37:12). Sale to Eastern Broadcasting Corp. by Gilmore Broadcasting approved by FCC March 23, 1990 (Vol. 30:8). Sale to Gilmore Broadcasting by WSTV Inc. (United Printers & Publishers Inc.) approved by FCC May 23, 1962 (Vol. 2:22). Transfer of Friendly Stations to United Printers & Publishers Inc. by WSTV Inc., original owner, approved by FCC November 8, 1961 (Vol. 17:30, 33; 2:14). Sale to WSTV Inc. by Austin Harrison approved by FCC October 21, 1956 (Vol. 12:39, 44).

Represented (sales): Blair Television

Represented (legal): Drinker Biddle & Reath LLP.

Represented (engineering): Cohen, Dippell & Everist PC.

Personnel:

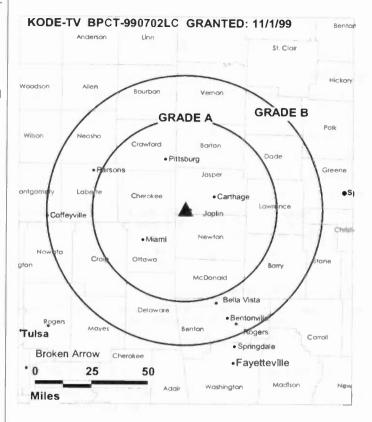
Gary Hood, General Manager.

Dean Edwards, Marketing, Creative Services & Production Director

Ron Lipe, General Sales Manager.

Larry Young, News Director.

Rex Chambers, Chief Engineer.



© 2005 Warren Communications News

Shirley Morton, Business Manager.

Janice Rohman, Program Director & Traffic Manager.

Highest 30 Sec. Rate: \$600.

Average Daily Circulation (2004)

City of License: Joplin. Station DMA: Joplin, MO-Pittsburg, KS. Rank: 146.

Circulation © 2004 Nielsen. Coverage based on Nielsen study.

GrandTotal	Cable	Non-cable	Total
	TV Households	TV Households	TV Households
Estimated Statlon Totals * Average Weekly Circulation (2004) Average Daily Circulation (2004)	108,930 55,958	110,270 53,371	219,200 109,329 52,220
Station DMA Total	Cable	Non-cable	Total
	TV Households	TV Households	TV Households
Estimated Station Totals * Average Weekly Circulation (2004)	76,630	73,380	150,010
	47,771	46,647	94,418

Other DMA Total	Cable	Non-cable	Total
	TV Households	TV Households	TV Households
Estimated Station Totals * Average Weekly Circulation (2004) Average Daily Circulation (2004)	32,300 8,187	36,890 6,724	69,190 14,911 5,288

*Estimated station totals are sums of the Nielsen TV and Cable TV household estimates for each county in which the station registers viewing of more than 5% as per the Nielsen Survey Method

46,932

KSNF Ch. 16

Network Service: NBC.

Licensee: Nexstar Flnance Inc., 909 Lake Carolyn Pkwy., Suite 1450, Irving, TX 75039

Studio: 1502 Cleveland Ave., Joplin, MO 64801.

Mailing Address: Box 1393, Joplin, MO 64802.

Phone: 417-781-2345. Fax: 417-782-2417.

E-mail: jhoffman@ksntv.com

Web Site: http://www.ksntv.com

Technical Facilities: Channel No. 16 (482-488 MHz). Authorized power: 2600-kw max, visual, 260-kw aural. Antenna: 1060-ft above av. terrain, 1017-ft. above ground, 2056-ft, above sea level.

Latitude 37° 04' 33" Longitude 94° 33' 16"

Transmitter: 1502 Cleveland Ave.

Digital Facilities: Channel No. 46 (662-668 MHz). Power: 1000-kw max. visual. Antenna: 698-ft above av. terrain, 618-ft, above ground.

Latitude 37° 04' 33' 16' 33' 16

FCC Digital File Number: BMPCDT-20000501ABS. Granted: February 12, 2001

Note: Latitude and longitude coordinates shown are based on the North American Datum of 1927 (NAD 27) as currently required by the Mass Media Bureau of the FCC.

Satellite Earth Stations: RCA, 3.2-meter Ku-band; Scientific-Atlanta, 4.6-meter; Harris, 6.2-meter Ku-band; Scientific-Atlanta, M/A-Com, ChannelMaster receivers.

News Services: NBC News Channel, AP.

Ownership: Nexstar Broadcasting Group Inc. (Group Owner).

Began Operation: September 2, 1967. Sale to Kansas State Network by Virginia S. Hickey, et al., approved by FCC April 29, 1975. Sale to Price Communications by Kansas State Network approved by FCC February 27, 1987. Sale to US Broadcast Group by Price Communications Corp. approved by FCC November 9, 1995 (Television Digest, Vol. 35:35). Sale to present owner by US Broadcast Group approved by FCC November 6, 1997.

Represented (sales): Blair Television.

Represented (legal): Drinker Biddle & Reath LLP.

Personnel:

John Hoffman, General Manager.

Sarah Snow, Promotion Manager.

Dennis Agee, Production Manager.

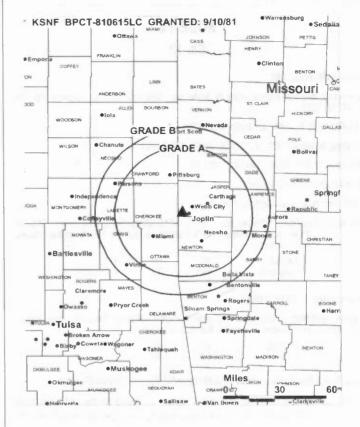
Theresa Newman, Traffic Manager

Penny Burton, Operations Manager.

Debora Palmer, General & Local Sales Manager.

Larry Young, News Director.

Jeff Hadley, Chief Engineer.



© 2005 Warren Communications News

Bob Shryock, Business Manager.

Robin Richey, Programming Assistant.

Rates: On request.

City of License: Joplin. Station DMA: Joplin, MO-Pittsburg, KS. Rank: 146.

Circulation $\ @$ 2004 Nielsen. Coverage based on Nielsen study,

GrandTotal	Cable TV Households	Non-cable TV Households	Total TV Households
Estimated Station Totals * Average Weekly Circulation (2004) Average Daily Circulation (2004)	151,790 65,461	129,020 50,896	280,810 116,357 57,955

Station DMA Total	Cable	Non-cable	Total
	TV Households	TV Households	TV Households
Estimated Station Totals * Average Weekly Circulation (2004) Average Daily Circulation (2004)	76,630 53,121	73,380 44,343	150,010 97,464 50,970

Other DMA Total	Cable	Non-cable	Total
	TV Households	TV Households	TV Households
Estimated Station Totals * Average Weekly Circulation (2004) Average Daily Circulation (2004)	75,160 12,340	55,640 6,553	130,800 18,893 6,985

^{*}Estimated station totals are sums of the Nielsen TV and Cable TV household estimates for each county in which the station registers viewing of more than 5% as per the Nielsen Survey Methods.

KSNF-DT Ch. 46

Network Service: NBC.

Grantee: Nexstar Finance Inc., 909 Lake Carolyn Pkwy., Suite 1450, Irving, TX 75039.

Studio: 1502 Cleveland Ave., Joplin, MO 64801.

Mailing Address: Box 1393, Joplin, MO 64802.

Phone: 417-781-2345. Fax: 417-782-2417.

E-mall: jhoffman@ksntv.com
Web Site: http://www.ksntv.com

Technical Facilities: Channel No. 46 (662-668 MHz). Authorized power: 1000-kw

max. visual. Antenna: 698-ft above av. terrain, 618-ft. above ground.

Latitude Longitude 37° 94° 04' 33' 33" 16"

Note: Latitude and longitude coordinates shown are based on the North American Datum of 1927 (NAD 27) as currently required by the Mass Media Bureau of the FCC.

Ownership: Nexstar Broadcasting Group Inc. (Group Owner).

Began Operation: Station operating under Special Temporary Authority; no on-air date.

Represented (legal): Drinker Biddle & Reath LLP.

Represented (sales): Blair Television.

Personnel:

John Hoffman, General Manager.

Sarah Snow, Promotion Manager.

Dennis Agee, Production Manager.

Theresa Newman, Traffic Manager.

Penny Burton, Operations Manager.

Debora Palmer, General & Local Sales Manager.

Larry Young, News Director.

Jeff Hadley, Chief Engineer.

Bob Shryock, Business Manager.

Robin Richey, Programming Assistant.

City of License: Joplin. Station DMA: Joplin, MO-Pittsburg, KS. Rank: 146.

KCTV Ch. 5

Network Service: CBS.

Licensee: Meredith Corp., 1716 Locust St., Des Moines, IA 50309-3023.

Studio: 4500 Shawnee Mission Pkwy., Fairway, KS 66205.

Mailing Address: Box 5555, Kansas City, MO 64109.

Phone: 913-677-5555. Fax: 913-677-7284.

E-mail: kctv5@kctv5.com

Web Site: http://www.kctv5.com

Technical Facilities: Channel No. 5 (76-82 MHz). Authorized power: 100-kw visual, 15-kw aural. Antenna: 1128-ft above av. terrain, 998-ft. above ground, 2005-ft.

above sea level.

Latitude 39° 04' 15" Longitude 94° 34' 57"

Transmitter: 129 E. 31st St.

Digital Facilities: Channel No. 24 (530-536 MHz). Power: 820-kw max. visual

Antenna: 731-ft above av. terrain, 600-ft. above ground.

Latitude 39° 004' 15 Longitude 94° 34' 57

FCC Digital File Number: BMPCDT-20011130AEM. Granted: September 02, 2004.

Note: Latitude and longitude coordinates shown are based on the North American Datum of 1927 (NAD 27) as currently required by the Mass Media Bureau of the FCC.

News Services: Newscope, CNN Newsource.

Ownership: Meredith Corp. (Group Owner)

Began Operation: September 27, 1953.

Represented (sales): TeleRep Inc.

Represented (legal): Dow, Lohnes & Albertson.

Personnel:

Kirk Black, Vice President & General Manager.

Ken Bauer, Promotion Manager.

Erin Gripka, Traffic Manager.

Susan Brier, General Sales Manager.

Pam Carder, Local Sales Manager

Dave Duncan, Local Sales Manager.

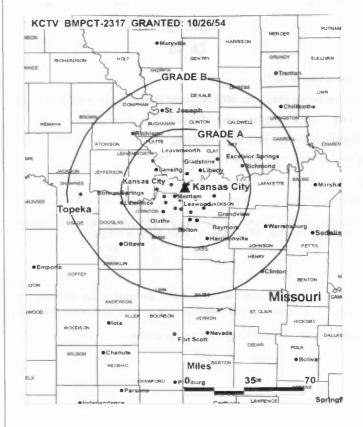
Jim Brown, National Sales Manager.

Regent Ducas, News Director.

Daniel Somes, Engineering Director.

Chuck Poduska, Business Manager

Beth Green, Program Coordinator.



© 2005 Warren Communications News

Rates: On request.

City of License: Kansas City. Station DMA: Kansas City, MO. Rank: 31.

Circulation © 2004 Nielsen. Coverage based on Nielsen study.

GrandTotal	Cable	Non-cable	Total
	TV Households	TV Households	TV Households
Estimated Station Totals * Average Weekly Circulation (2004) Average Daily Circulation (2004)	698,870 464,834	358,630 216,109	1,057,500 680,943 344,035
Station DMA Total	Cable	Non-cable	Total
	TV Households	TV Households	TV Households
Estimated Station Totals * Average Weekly Circulation (2004) Average Dally Circulation (2004)	548,610 414,837	290,160 202,399	838,770 617,236 321,095
Other DMA Total	Cable	Non-cable	Total
	TV Households	TV Households	TV Households
Estimated Station Totals * Average Weekly Circulation (2004) Average Daily Circulation (2004)	150,260 49,997	68,470 13,710	218,730 63,707 22,940

^{*}Estimated station totals are sums of the Nielsen TV and Cable TV household estimates for each county in which the station registers viewing of more than 5% as per the Nielsen Survey Methods.

KCTV-DT Ch. 24

Network Service: CBS.

Grantee: Meredith Corp., 1716 Locust St., Des Moines, IA 50309-3023.

Studio: 4500 Shawnee Misslon Pkwy., Fairway, KS 66205.

Mailing Address: Box 5555, Fairway, KS 64109. Phone: 913-677-5555. Fax: 913-677-7243.

E-mail: kctv5@kctv5.com

Web Site: http://www.kctv5.com

Technical Facilities: Channel No. 24 (530-536 MHz). Authorized power: 820-kw max. visual. Antenna: 731-ft above av. terrain, 600-ft. above ground.

Latituda

Latitude Longitude

39° 94° 004° 34' 15" 57"

Holds CP for change to 1000-kw max. visual, 1048-ft above av. terrain, 925-ft. above ground, 1932-ft. above sea level; BMPCDT-20040715ADD.

Note: Latitude and longitude coordinates shown are based on the North American Datum of 1927 (NAD 27) as currently required by the Mass Media Bureau of the FCC.

Ownership: Meredith Corp. (Group Owner).

Began Operation: October 15, 2002. Standard Definition. Operating under Special Temporary Authority at 225-kw max. visual.

Represented (sales): TeleRep Inc.

Personnel:

Kirk Black, Vice President & General Manager.

Ken Bauer, Production Manager.

Erin Gripka, Traffic Manager.

Susan Brier, General Sales Manager.

Dave Duncan, Local Sales Manager.

Pam Carder, Local Sales Manager.

Jim Brown, National Sales Manager.

Regent Ducas, News Director.

Daniel Somes, Engineering Director.

Chuck Poducka, Business Manager.

Beth Green, Program Coordinator.

City of License: Kansas City. Station DMA: Kansas City, MO. Rank: 31.

KCWE Ch. 29

Network Service: UPN.

Licensee: KCWE-TV Inc., 605 W. 47th St., Suite 300, Kansas City, MO 64112.

Studio: 1049 Central St., Kansas City, MO 64105.

Mailing Address: 1049 Central St., Kansas City, MO 64105.
Phone: 816-221-2900; 816-221-9999. Fax: 816-760-9170

E-mail: kmbcnewstips@thekansascitychannel.com

Web Site: http://www.kmbc.com/kcwetv

Technical Facilities: Channel No. 29 (560-566 MHz). Authorized power: 5000-kw max. visual, 500-kw aural. Antenna: 1175-ft above av. terrain, 1125-ft. above ground, 2014-ft. above sea level.

Latitude 39° 05' 01 Longitude 94° 30' 57

Transmitter: 5701 E. 22nd St.

Digital Facilitles: Channel No. 31 (572-578 MHz). Power: 1000-kw max. visual Antenna: 1089-ft above av. terrain, 1004-ft. above ground.

Latitude 39° 05' 01 Longitude 94° 30' 57

FCC Digital File Number: BMPCDT-20011127AAT. Granted: December 19, 2001.

Note: Latitude and longitude coordinates shown are based on the North American Datum of 1927 (NAD 27) as currently required by the Mass Media Bureau of the FCC.

LMA: Local marketing agreement with KMBC-TV (A), Kansas City, MO.

Ownership: KCWE TV Inc. (Group Owner).

Began Operation: September 14, 1996. Original CP for Ch. 32, granted STA for operation on Ch. 29 June 21, 1996. Transfer of control from Robert B. Liepold & Thomas B. James to David E. Salzman & Sonia G. Salzman approved by FCC November 4, 1999.

Personnel:

C. Wayne Godsey, President & General Manager.

Bob Lorenzen, Creative Services Manager.

Anne Nichols, Traffic Manager.

Shannon Hart, General Sales Manager.

Susie Kirkpatrick, National Sales Manager.

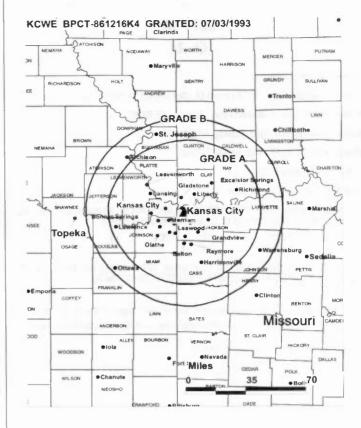
Jerry Agresti, Vice President & Chief Engineer.

Kraig Johnson, Business Manager.

Karen King, Programming Director.

Rates: On request.

City of License: Kansas City. Station DMA: Kansas City, MO. Rank: 31.



© 2005 Warren Communications News

Circulation © 2004 Nielsen. Coverage based on Nielsen study

GrandTotal	Cable	Non-cable	Total
	TV Households	TV Households	TV Households
Estimated Station Totals * Average Weekly Circulation (2004) Average Daily Circulation (2004)	579,860 133,074	314,130 88,288	893,990 221,362 62,749

Station DMA Total	Cable	Non-cable	Total
	TV Households	TV Households	TV Households
Estimated Station Totals * Average Weekly Circulation (2004) Average Daily Circulation (2004)	542,670 128,424	280,150 85,050	822,820 213,474 61,079

Other DMA Total	Cable	Non-cable	Total
Estimated Station Totals *	37.190	TV Households 33.980	71,170
Average Weekly Circulation (2004) Average Daily Circulation (2004)	4,650	3,238	7,888 1,670

^{*}Estimated station totals are sums of the Nielsen TV and Cable TV household estimates for each county in which the station registers viewing of more than 5% as per the Nielsen Survey Methods.

KCWE-DT Ch. 31

Network Service: UPN.

Licensee: KCWE-TV Inc., 605 W. 47th St., Suite 300, Kansas City, MO 64112.

Studio: 1049 Central St., Kansas City, MO 64105.

Mailing Address: 1049 Central St., Kansas City, MO 64105.
Phone: 816-221-2900; 816-221-9999. Fax: 816-760-9170.

E-mail: kmbcnewstips@thekansascitychannel.com

Web Site: http://www.kmbc.com/kcwetv

Technical Facilities: Channel No. 31 (572-578 MHz). Authorized power: 1000-kw max. visual. Antenna: 1089-ft above av. terrain, 1004-ft. above ground.

Latitude Longitude 39° 94° 05°

01" 57"

Note: Latitude and longitude coordinates shown are based on the North American Datum of 1927 (NAD 27) as currently required by the Mass Media Bureau of the FCC.

Ownership: KCWE TV Inc. (Group Owner).

Began Operation: May 1, 2002. Standard Definition. Operating under Special Temporary Authority at 525-kw.

Personnel:

Wayne Godsey, President & General Manager.

Bob Lorenzen, Creative Services Manager


Anne Nichols, Traffic Manager.

Shannon Hart, General Sales Manager.

Susie Kirkpatrick, National Sales Manager.

Jerry Agresti, Vice President & Chief Engineer.

Kraig Johnson, Business Manager.



© 2005 Warren Communications News

Karen King, Programming Director.

City of License: Kansas City. Station DMA: Kansas City, MO. Rank: 31.

KMBC-DT Ch. 7

Network Service: ABC.

Licensee: KMBC Hearst-Argyle Television Inc., 1049 Central St., Kansas City, MO

64105.

Studio: 1049 Central St., Kansas City, MO 64105.

Mailing Address: 1049 Central St., Kansas City, MO 64105.

Phone: 816-221-9999. Fax: 816-760-9170.

Web Site: http://www.kmbc.com

Technical Facilities: Channel No. 7 (174-180 MHz). Authorized power: 85-kw visual

Antenna: 1171-ft above av. terrain, 1086-ft. above ground.

Latitude Longitude 39°

05'

0' 57

Note: Latitude and longitude coordinates shown are based on the North American Datum of 1927 (NAD 27) as currently required by the Mass Media Bureau of the FCC.

Ownership: Hearst-Argyle Television Inc. (Group Owner).

Began Operation: April 24, 2002. Standard Definition.

Represented (sales): Eagle Television Sales

Personnel:

C. Wayne Godsey, President & General Manager.

Blake Hodges, Marketing Director.

Bob Lorencen, Promotion Director.

Linda Pitts, Traffic Manager

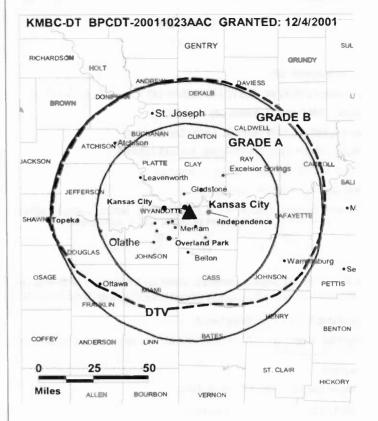
Peggy Madigan, General Sales Manager.

Denise Dailey, Local Sales Manager.

Kim Sitta, National Sales Manager.

Michael Sipes, News Director.

Jerry Agresti, Chief Englneer



© 2005 Warren Communications News

Kraig Johnson, Business Manager.

Karen King, Program Director.

City of License: Kansas City. Station DMA: Kansas City, MO. Rank: 31.

KMBC-TV Ch. 9

Network Service: ABC

Licensee: KMBC Hearst-Argyle Television Inc., 1049 Central St., Kansas City, MO

64105

Studio: 1049 Central St., Kansas City, MO 64105-1676. Mailing Address: 1049 Central St., Kansas City, MO 64105

Phone: 816-221-9999. Fax: 816-760-9170.

Web Site: http://www.kmbc.com

Technical Facilities: Channel No. 9 (186-192 MHz). Authorized power: 316-kw visual, 42.7-kw aural. Antenna: 1170-ft above av. terrain, 1124-ft. above ground, 2049-ft.

above sea level

Latitude Longitude

Transmitter: 5701 E. 22nd St

Digital Facilities: Channel No. 7 (174-180 MHz), Power: 85-kw visual, Antenna; 1171-ft above av. terrain, 1086-ft. above ground.

> Latitude Longitude 94° 30 57

FCC Digital File Number: BPCDT-20011023AAC. Granted: October 29, 2002.

Note: Latitude and longitude coordinates shown are based on the North American Datum of 1927 (NAD 27) as currently required by the Mass Media Bureau of the FCC.

Multichannel TV Sound: Stereo only.

Satellite Earth Stations: Transmitter NEC; Microdyne, 3.7-meter Ku-band; Andrew, 4.5-meter C-band; SatCom, 5.5-meter Ku-band; Andrew, 7.3-meter Cband; M/A-Com, DX Antenna, Andrew receivers.

SNG Mobile Dish: Andrew, 2.3-meter Ku-band.

News Services: AP, ABC NewsOne.

LMA: Local marketing agreement with KCWE (U), Kansas City, MO.

Ownership: Hearst-Argyle Television Inc. (Group Owner).

Began Operation: August 1, 1953. As WHB-TV, Initially shared time with KMBC-TV operated by Midland Broadcasting Co. On June 9, 1954, FCC approved sale and WHB Broadcasting Co. was changed to KMBC Broadcasting Co. and acquired KMBC-TV-AM & KFRM (Television Digest, Vol. 10:17, 20, 24). Sale to Metropolitan Broadcasting (divison of Metromedia Inc.) approved by FCC July 26, 1961. Sale to Hearst Broadcasting by Metromedia approved by FCC April 1, 1982 (Vol. 21:37, 23:14). Margar with Apple Delivering the Research of the Proceedings of the Proceedings of the Procedure of the Pr 22:14). Merger with Argyle Television Inc. to form present owner approved by FCC June 2, 1997 (Vol. 37:13, 29, 35).

Represented (sales): Eagle Television Sales.

Personnel:

C. Wayne Godsey, President & General Manager.

Blake Hodges, Marketing Director.

Bob Lorencen, Promotion Director.

Linda Pitts, Traffic Manager,

Peggy Madigan, General Sales Manager.

Denise Dailey, Local Sales Manager.

Kim Sitta, National Sales Manager.

Michael Sipes, News Director.



© 2005 Warren Communications News

Jerry Agresti, Chief Engineer.

Kraig Johnson, Business Manager.

Karen King, Program Director.

Rates: On request.

GrandTotal

City of License: Kansas City. Station DMA: Kansas City, MO. Rank: 31.

Circulation © 2004 Nielsen. Coverage based on Nielsen study.

	TV Households	TV Households	TV Households
Estimated Station Totals * Average Weekly Circulation (2004) Average Daily Circulation (2004)	761,010 448,669	351,320 212,744	1,112,330 661,413 329,019
Station OMA Total	Cable TV Households	Non-cable TV Households	Total TV Households
Estimated Station Totals * Average Weekly Circulation (2004) Average Daily Circulation (2004)	548,220 397,081	290,160 202,770	838,380 599,851 308,928
Other OMA Total	Cable	Non-cable	Total

Cable

Non-cable

Total

Other OMA Total	Cable TV Households	Non-cable TV Households	Total TV Households
Estimated Station Totals * Average Weekly Circulation (2004) Average Daily Circulation (2004)	212,790 51,588	61,160 9,974	273,950 61,562 20,091

Estimated station totals are sums of the Nielsen TV and Cable TV household estimates for each county in which the station registers viewing of more than 5% as per the Nielsen Survey Methods

KPXE Ch. 50

Network Service: PAX.

Licensee: Paxson Kansas City License Inc., 601 Clearwater Park Rd., West Palm Beach, FL 33401.

Studio: 4720 Oak St., Kansas City, MO 64112.

Mailing Address: 4720 Oak St., Kansas City, MO 64112.

Phone: 816-924-5050. Fax: 816-931-1818.

E-mall: fuchsman@kmci.com

Web Site: http://www.paxtv.com

Technical Facilities: Channel No. 50 (686-692 MHz). Authorized power: 1170-kw max. visual, 117-kw aural. Antenna: 1119-ft above av. terrain, 1164-ft. above ground, 2049-ft. above sea level.

Latitude 39° 01' 19" Longitude 94° 30' 50"

Transmitter: 6309 E. 56th St.

Digital Facilities: Channel No. 51 (692-698 MHz). Power: 1000-kw max. visual. Antenna: 1112-ft above av. terraln, 1136-ft. above ground, 2021-ft. above sea level.

Latitude 39° 001' 19° Longitude 94° 30' 49°

FCC Digital File Number: BPCDT-19991018AAT. Granted: October 31, 2000.

Note: Latitude and longitude coordinates shown are based on the North American Datum of 1927 (NAD 27) as currently required by the Mass Media Bureau of the FCC.

Satellite Earth Stations: Transmitter Harris; Star, 5-meter C-band; Andrew, 5-meter C-band; Harris receivers.

Ownership: Paxson Communications Corp. (Group Owner)

Began Dperation: December 15, 1978.

Represented (legal): Dow, Lohnes & Albertson PLLC.

Personnel:

Jim Swinehart, General Manager.

Frank Barajas, Promotions, Public Affairs Director & Business Manager.

Brian Thomas, Traffic Manager.

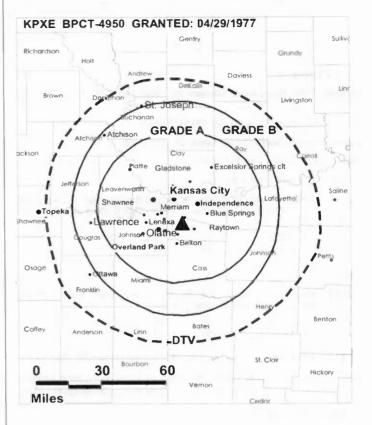
Alan Fuchsman, General Sales Manager

Zach Liberman, Local Sales Manager.

Dave Campbell, Chief Engineer.

Rates: On request

City of License: Kansas City. Station DMA: Kansas City, MO. Rank: 31.



© 2005 Warren Communications News

Circulation © 2004 Nielsen. Coverage based on Nielsen study

GrandTotal	Cable	Non-cable	Total
	TV Households	TV Households	TV Households
Estimated Station Totals * Average Weekly Circulation (2004) Average Daily Circulation (2004)	537,620 64,119	277,860 47,756	815,480 111,875 32,690

Station OMA Total	Cable	Non-cable	Total
	TV Households	TV Households	TV Households
Estimated Station Totals * Average Weekly Circulation (2004) Average Daily Circulation (2004)	531,520 62,243	263,300 46,782	794,820 109,025 32,169

Other OMA Total	Cable	Non-cable	Total
	TV Households	TV Households	TV Households
Estimated Station Totals * Average Weekly Circulation (2004) Average Daily Circulation (2004)	6,100 1,876	14,560 974	20,660 2,850 521

^{*}Estimated station totals are sums of the Nielsen TV and Cable TV household estimates for each county in which the station registers viewing of more than 5% as per the Nielsen Survey Methods.

KPXE-DT Ch. 51

Network Service: PAX.

Licensee: Paxson Kansas City License Inc., 601 Clearwater Park Rd., West Palm Beach, FL 33401.

Studio: 4720 Oak St., Kansas City, MO 64112.

Mailing Address: 4720 Oak St., Kansas City, MO 64112.

Phone: 816-924-5050. Fax: 816-931-1818.

E-mail: fuchsman@kmci.com Web Site: http://www.paxtv.com

Technical Facilities: Channel No. 51 (692-698 MHz). Authorized power: 1000-kw max. visual. Antenna: 1112-ft above av. terrain, 1136-ft. above ground, 2021-ft.

above sea level.

Latitude 001' 19" 39° Longitude 301 49"

Note: Latitude and longitude coordinates shown are based on the North American Datum of 1927 (NAD 27) as currently required by the Mass Media Bureau of the FCC.

Ownership: Paxson Communications Corp. (Group Owner).

Began Operation: April 5, 2004.

Personnel:

Jim Swinehart, General Manager.

Brian Thomas, Traffic Manager.

Alan Fuchsman, General Sales Manager.

Zach Lieberman, Local Sales Manager.

Dave Campbell, Chief Engineer.

Frank Barajas, Business Manager, Promotion & Public Affairs Director,

City of License: Kansas City. Station DMA: Kansas City, MO. Rank: 31.

Missouri — Kansas City

KSHB-DT Ch. 42

Network Service: NBC.

Licensee: Scripps Howard Broadcasting Co., Box 1650, Cincinnati, OH 45201-5610.

Studio: 4720 Oak St., Kansas City, MO 64112.

Mailing Address: 4720 Oak St., Kansas City, MO 64112.

Phone: 816-753-4141. Fax: 816-932-4122.

E-mail: news@kshb.com

Web Site: http://www.kshb.com

Technical Facilities: Channel No. 42 (638-644 MHz). Authorized power: 450-kw max. visual. Antenna: 905-ft above av. terrain, 965-ft. above ground, 1849-ft. above sea

level.

Latitude Longitude 38°

58' 42

Note: Latitude and longitude coordinates shown are based on the North American Datum of 1927 (NAD 27) as currently required by the Mass Media Bureau of the FCC.

Ownership: E. W. Scripps Co. (Group Owner).

Began Operation: Station operating; no on-air date.

Personnel:

Jim Swinehart, Vice President & General Manager.

Jim Neal, Production Manager.

Alicia Curry, Trafic Manager.

Craig Allison, Station Manager.

Alan Fuchman, General Sales Manager.

Dan Mason, Local Sales Manager.

Mike Wang, National Sales Manager.

Debbie Bush, News Director

Barry Pinney, Chief Engineer.

Brian Graver, Business Manager.

Dana Boyd, Program Director.

City of License: Kansas City. Station DMA: Kansas City, MO. Rank: 31.

KSHB-TV Ch. 41

Network Service: NRC

Licensee: Scripps Howard Broadcasting Co., 1100 Central Trust Tower, Box 5380,

Cincinnati, OH 45201

Studio: 4720 Oak St., Kansas City, MO 64112.

Mailing Address: 4720 Oak St., Kansas City, MO 64112

Phone: 816-753-4141. Fax: 816-932-4122.

E-mail: news@kshb.com

Web Site: http://www.kshb.com/

Technical Facilities: Channel No. 41 (632-638 MHz). Authorized power: 1320-kw max. & 1000-kw horizontal visual, 132-kw & 100-kw horizontal aural. Antenna: 1060-ft above av. terrain, 1159-ft. above ground, 2045-ft. above sea level.

Longitude

940

04' 35

45

Requests CP for change to 650-kw max. visual; BXMLCT-20030908ADT.

Holds CP for change to 3980-kw max. visual, 1003-ft above av. terrain, 1063-ft above ground, 1948-ft. above sea level; lat. 38° 58' 42", long. 94° 32' 01.8", BMPCT-20020621AEX.

Transmitter: 3017 Belleview

Digital Facilities: Channel No. 42 (638-644 MHz). Power: 450-kw max. visual. Antenna: 905-ft above av. terrain, 965-ft. above ground, 1849-ft. above sea level.

Longitude

389 94 581 001.80" 321

FCC Digital File Number: BPCDT-19991021ACR. Granted: September 17, 2002.

Note: Latitude and longitude coordinates shown are based on the North American Datum of 1927 (NAD 27) as currently required by the Mass Media Bureau of the FCC.

Satellite Earth Stations: Transmitter RCA; Microdyne, 3.6-meter Ku-band; Prodelin, 3.7-meter Ku-band; DH Satellite, 4.2-meter C-band; Harris, 6.1-meter C-band; Standard Communications, M/A-Com, Harris, DX Engineering receivers.

News Services: NBC News Channel, AP

Ownership: E. W. Scripps Co. (Group Owner).

Began Operation: September 28, 1970. Transfer of control to Benno C. Schmidt from William D. Grant approved by FCC December 1, 1971. Sale to present owner approved by FCC September 15, 1977 (Television Digest, Vol. 16:50; 17:38).

Represented (legal): Baker & Hostetler.

Represented (engineering): Paul Godley Co.

Personnel:

Jim Swinehart, Vice President & General Manager.

Jim Neal, Production Manager.

Alicia Curry, Traffic Manager,

Craig Allison, Station Manager

Alan Fuchman, General Sales Manager,

Dan Mason, Local Sales Manager.

Mike Wang, National Sales Manager.

Debbie Bush, News Director



© 2005 Warren Communications News

Barry Pinney, Chief Engineer.

Brian Graver, Business Manager

Dana Boyd, Program Director

Average Daily Circulation (2004)

Rates: On request.

City of License: Kansas City. Station DMA: Kansas City, MO. Rank: 31.

Circulation © 2004 Nielsen. Coverage based on Nielsen study

Grandiotai	TV Households	Non-cable TV Households	Total TV Households
Estimated Station Totals * Average Weekly Circulation (2004) Average Daily Circulation (2004)	686,490 374,500	342,890 164,401	1,029,380 538,901 233,753
Station DMA Total	Cable	Non-cable	Total
	TV Households	TV Households	TV Households
Estimated Station Totals * Average Weekly Circulation (2004)	548,220	290,160	838,380
	339,678	156,407	496,085

219,033

Other DMA Total	Cable TV Households	Non-cable TV Households	Total TV Households
Estimated Station Totals * Average Weekly Circulation (2004) Average Daily Circulation (2004)	138,270 34,822	52,730 7,994	191,000 42,816 14,720

^{*}Estimated station totals are sums of the Nielsen TV and Cable TV household estimates for each county In which the station registers viewing of more than 5% as per the Nielsen Survey Methods.

KSMO-DT Ch. 47

Network Service: WBN.

Grantee: KSMO Licensee Inc., 10706 Beaver Dam Rd., Cockeysville, MD 21030.

Studio: 10 E. Cambridge Circle Dr., Kansas City, KS 66103-1342.

Malling Address: 10 E. Cambridge Circle Dr., Kansas City, KS 66103-1342.

Phone: 913-621-6262. Fax: 913-621-4703.

E-mail: comments@wb62.com Web Site: http://www.wb62.com

Technical Facilities: Channel No. 47 (668-674 MHz). Authorized power: 1000-kw max. visual. Antenna: 1168-ft above av. terrain, 1142-ft. above ground.

Latitude 39° 05' 26' Longitude 94° 28' 18'

Note: Latitude and longitude coordinates shown are based on the North American Datum of 1927 (NAD 27) as currently required by the Mass Media Bureau of the FCC.

Ownership: Sinclair Broadcast Group Inc. (Group Owner).

Began Operation: April 19, 2002. Standard Definition. Operating under Special Temporary Authority at 9-kw max. vlsual.

Represented (sales): Millennium Sales & Marketing.

Personnel:

Mark Martin, General Manager.

Brent Hamilton, Marketing Director.

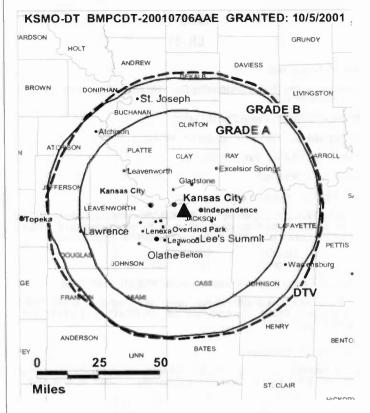
Jeff Clement, Production Manager & Creative Services Director.

Megen Nipper, Traffic Manager.

Judy Crawford, Local Sales Manager.

Mitchell Hershey, National Sales Manager.

Bob Schneider, Chief Engineer.



© 2005 Warren Communications News

Ruth Mispagel, Accounting Manager.

City of License: Kansas City. Station DMA: Kansas City, MO. Rank: 31.

KSMO-TV Ch. 62

Network Service: WBN.

Licensee: KSMO Licensee Inc., 10706 Beaver Dam Rd., Cockeysville, MD 21030.

Studio: 10 E. Cambridge Circle Dr., Kansas City, KS 66103-1342. Mailing Address: 10 E. Cambridge Dr., Kansas City, KS 66103-1342.

Phone: 913-621-6262. Fax: 913-621-4703.

E-mail: webmaster@wb62.com Web Site: http://www.wb62.com

Technical Facilities: Channel No. 62 (758-764 MHz). Authorized power: 2190-kw max. & 88.13-kw horizontal visual, 218.3-kw & 8.81-kw horizontal aural. Antenna: 1115-ft above av. terrain, 1142-ft. above ground, 1968-ft. above sea level

> Latitude 04 59" Longitude 949 28 49

Holds CP for change to 1795-kw max. visual, 1119-ft above av. terrain, 1092-ft. above ground, 1971-ft. above sea level; lat. 39° 05' 26", long. 94° 28' 18", BPCT-19991014ABV.

Transmitter: 21st St. & Stark Ave.

Digital Facilities: Channel No. 47 (668-674 MHz). Power: 1000-kw max. visual. Antenna: 1168-ft above av. terrain, 1142-ft. above ground.

39° 051 Latitude Longitude 949 28 18

FCC Digital File Number: BMPCDT-20010706AAE. Granted: October 05, 2001

Note: Latitude and longitude coordinates shown are based on the North American Datum of 1927 (NAD 27) as currently required by the Mass Media Bureau of the FCC.

Satellite Earth Stations: Transmitter RCA; M/A-Com, 3-meter Ku-band; Comtech, 5-meter C-band; Standard Communications receivers

News Service: AP

Ownership: Sinclair Broadcast Group Inc. (Group Owner)

Began Operation: December 7, 1983

Represented (sales): Millennium Sales & Marketing.

Represented (engineering): A. D. Ring PA.

Personnel:

Mark Martin, General Manager.

Brent Hamilton, Marketing Director.

Jeff Clement, Production Manager & Creative Services Director.

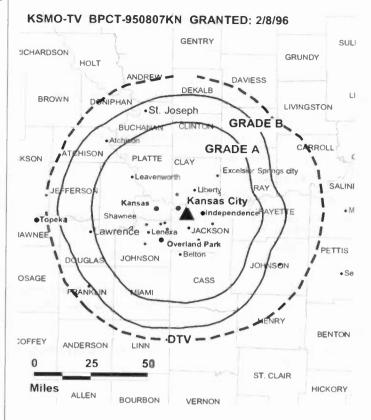
Megen Nipper, Traffic Manager

Judy Crawford, Local Sales Manager.

Mitchell Hershey, National Sales Manager.

Bob Schneider, Chief Engineer.

Ruth Mispagel, Accounting Manager.



© 2005 Warren Communications News

Rates: On request

City of License: Kansas City, Station DMA: Kansas City, MO. Rank: 31,

Circulation © 2004 Nielsen. Coverage based on Nielsen study

GrandTotal	Cable TV Households	Non-cable TV Households	Total TV Households
Estimated Station Totals * Average Weekly Circulation (2004) Average Daily Circulation (2004)	562,240 175,148	311,220 90,970	873,460 266,118 83,768
Station AMA Total	Coble	Non ashla	7-1-1

Station OMA Total	Cable	Non-cable	Total
	TV Households	TV Households	TV Households
Estimated Station Totals * Average Weekly Circulation (2004) Average Daily Circulation (2004)	547,490 172,316	283,050 88,663	830,540 260,979 82,803

Other OMA Total	Cable	Non-cable	Total
	TV Households	TV Households	TV Households
Estimated Station Totals * Average Weekly Circulation (2004) Average Daily Circulation (2004)	14,750 2,832	28,170 2,307	42,920 5,139 965

^{*}Estimated station totals are sums of the Nielsen TV and Cable TV household estimates for each county in which the station registers viewing of more than 5% as per the Nielsen Survey Method

WDAF-DT Ch. 34

Network Service: FOX.

Grantee: WDAF License Inc., 5151 Wisconsln Ave. NW, Washington, DC 20016.

Studio: 3030 Summit St., Kansas City, MO 64108-3300.

Mailing Address: 3030 Summit St., Kansas City, MO 64108-3300.

Phone: 816-753-4567. Fax: 816-932-9202; 816-561-4181.

E-mail: wdaftv4@wdaftv4.com

Web Site: http://www.wdaftv4.com

Technical Facilities: Channel No. 34 (590-596 MHz). Authorized power: 1000-kw

max. visual. Antenna: 968-ft above av. terrain, 968-ft. above ground.

Latitude Longitude 39°

04'

35' 45

Note: Latitude and longitude coordinates shown are based on the North American Datum of 1927 (NAD 27) as currently required by the Mass Media Bureau of the FCC.

Ownership: Fox Television Stations Inc. (Group Owner).

Began Operation: March 25, 2002. Operating under Special Temporary Authority at 1.1-kw max. visual.

Personnel:

Bryan McGruder, Vice President, News.

Jim Moore, Vice President, Englneering.

Thermal Stewart, Vice President, Business Manager.

Damon Bryant, Vice President, Marketing & Creative Service Director.

Cheryl Kerns McDonald, Vice President & General Manager.

Kelly Satalowich, Vice President, General Sales Manager.

Scott Sjoberg, Local Sales Manager.

John Hegedus, National Sales Manager.

Joy Little, Engineer.

Matthew Rankin, Program Manager.

Sarah Hendrickson, Research Director.

Jeni Cardin Podrebarac, Creative Services & Community Relations Manager.

Veronica Warson, Traffic Manager.

Gail Lang, Human Resources Director.

City of License: Kansas City. Station DMA: Kansas City, MO. Rank: 31.

WDAF-TV Ch. 4

Network Service: FOX.

Licensee: WDAF License Inc., Signal Hill, Kansas City, MO 64108.

Studio: 3030 Summit, Kansas City, MO 64108.

Mailing Address: 3030 Summit, Kansas City, MO 64108.

Phone: 816-753-4567. Fax: 816-932-9202; 816-561-4181.

E-mail: wdaftv4@wdaftv4.com Web Site: http://www.wdaftv4.com

Technical Facilities: Channel No. 4 (66-72 MHz). Authorized power: 100-kw visual, 10-kw aural. Antenna: 1130-ft above av. terrain, 1163-ft. above ground, 2049-ft.

above sea level

Latitude 39° 04' 20" Longitude 94° 35' 45"

Transmitter: Signal Hill,

Digital Facilities: Channel No. 34 (590-596 MHz), Power: 1000-kw max. visual. Antenna: 968-ft above av. terrain, 968-ft. above ground.

oo-it above av. terrain, 900-it. above ground

Latitude 39° 04' 21' Longitude 94° 35' 45'

FCC Digital File Number: BPCDT-19991004ABP. Granted: January 11, 2001.

Note: Latitude and longitude coordinates shown are based on the North American Datum of 1927 (NAD 27) as currently required by the Mass Media Bureau of the FCC.

Multichannel TV Sound: Stereo and separate audio program.

Satellite Earth Stations: Transmitter Larcan; Scientific-Atlanta, 3-meter C-band; Harris, 9.2-meter C-band; Harris receivers.

SNG Mobile Dish: Midwest, 3-meter Ku-band.

News Services: Fox NewsEdge, CNN Newsource, AP

Ownership: Fox Television Stations Inc. (Group Owner)

Began Operation: October 16, 1949. Sale to present owner by New World Communications Group approved by FCC November 7, 1996. Sale to New World Communications Group by Great American Broadcasting Co. approved by FCC July 15, 1994 (Television Digest, Vol. 34:19, 38, 42). Sale to Great American Broadcasting Co. by Taft TV & Radio approved by FCC October 2, 1987 (Vol. 27:16, 18, 23, 30, 41). Sale to Taft TV & Radio by Transcontinent Television Corp. approved by FCC February 19, 1964 (Vol. 3:15, 16, 31; 4:8). Sale to Transcontinent by National-Missouri TV Inc. (wholly owned by National Theatres & Television Inc.) approved by FCC July 13, 1960 (Vol. 16:29). Sale to National-Missouri TV Inc. by founding Kansas City Star in compliance with government anti-trust consent decree approved April 23, 1958 (Vol. 13:47,48; 14:17).

Represented (sales): Fox Television Sales.

Personnel:

Bryan McGruder, Vice President, News.

Jim Moore, Vice President, Engineering

Thermal Stewart, Vice President, Business Manager.

Damon Bryant, Vice President, Creative Services & Marketing Director.

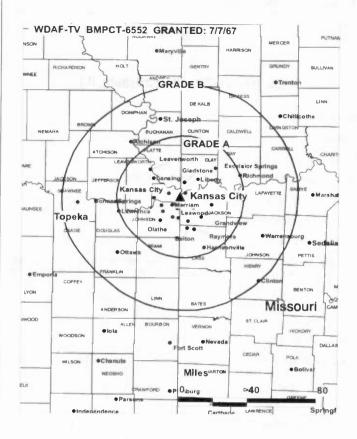
Cheryl Kerns McDonald, Vice President & General Manager.

Kelly Satalowich, Vice President, General Sales Manager

Scott Sjoberg, Local Sales Manager.

John Hegedus, National Sales Manager.

Joy Little, Engineer.



© 2005 Warren Communications News

Matthew Rankin, Program Manager.

Sarah Hendricksen, Research Director.

Jeni Cardin Podrebarac, Creative Services & Community Relations Manager.

Veronica Warson, Traffic Manager.

Gail Lang, Human Resources Director.

Highest 30 Sec. Rate: \$5000.

City of License: Kansas City. Station DMA: Kansas City, MO. Rank: 31.

Circulation © 2004 Nielsen. Coverage based on Nielsen study.

GrandTotal	Cable TV Households	Non-cable TV Households	Total TV Households
Estimated Station Totals * Average Weekly Circulation (2004) Average Daily Circulation (2004)	708,270 435,478	374,850 215,748	1,083,120 651,226 315,063
Station OMA Total	Cable TV Households	Non-cable TV Households	Total TV Households
EstImated Station Totals * Average Weekly Circulation (2004) Average Daily Circulation (2004)	548,610 377,491	290,160 200,175	838,770 577,666 290,176
Other OMA Total	Cable TV Households	Non-cable TV Households	Total TV Households
Estimated Station Totals * Average Weekly Circulation (2004) Average Daily Circulation (2004)	159,660 57,987	84,690 15,573	244,350 73,560 24,887

^{*}Estimated station totals are sums of the Nielsen TV and Cable TV household estimates for each county in which the station registers viewing of more than 5% as per the Nielsen Survey Methods.

KPOB-TV

Ch. 15

(Satellite of WSIL-TV, Harrisburg, IL)

Network Service: ABC.

Licensee: WSIL-TV Inc., Rte. 13, Carterville, IL 62918.

Studio: 1416 Country Aire, Carterville, IL 62918.

Mailing Address: 1416 Country Aire, Carterville, IL 62918.

Phone: 618-985-2333. Fax: 618-985-3709

E-mail: swheeler@wsiltv.com

Web Site: http://www.wsiltv.com

Technical Facilities: Channel No. 15 (476-482 MHz). Authorized power: 773-kw max. visual. Antenna: 603-ft above av. terrain, 523-ft. above ground, 1023-ft. above sea

level.

Latitude 36° 48' 04" Longitude 90° 27' 06"

Transmitter: Rte. 6 & Hwy. 67 N, Poplar Bluff.

Digital Facilities: Channel No. 18 (494-500 MHz). Power: 50-kw max. visual

Antenna: 604-ft above av. terrain, 525-ft. above ground.

Latitude 36° 48' 04 Longitude 90° 27' 06

FCC Digital File Number: BPCDT-19991019ABN. Granted: February 22, 2001.

Note: Latitude and longitude coordinates shown are based on the North American Datum of 1927 (NAD 27) as currently required by the Mass Media Bureau of the FCC.

Satellite Earth Station: Gardiner, 6-meter.

News Service: AP

Ownership: Mel Wheeler Inc. (Group Owner).

Began Operation: September 2, 1961. Left alr September 21, 1966; returned January

14, 1977

Represented (sales): Katz Television.

Represented (legal): Pepper & Corazzini LLP.

Personnel:

Steve Wheeler, General Manager & General Sales Manager.

Ron Hamburg, Production Manager.

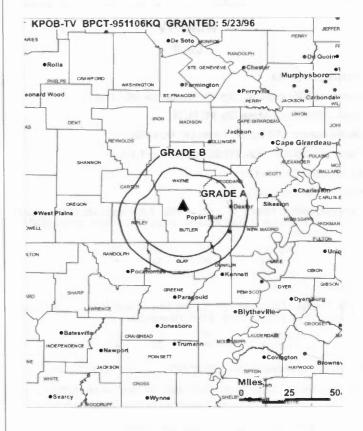
Lou Ann Simpson, Traffic Manager.

Dave Cisco, Local Sales Manager.

Mike Snusfer, News Director.

Pat Victoria, Chief Engineer.

Rates: On request.



© 2005 Warren Communications News

City of License: Poplar Bluff.

Station DMA: Paducah, KY-Cape Girardeau-Harrisburg, MO-Mount Vernon, IL.

Rank: 79.

GrandTotal

Circulation © 2004 Nielsen. Coverage based on Nielsen study.

Grandiolai	TV Households	TV Households	TV Households
Estimated Station Totals * Average Weekly Circulation (2004) Average Daily Circulation (2004)	24,600 6,012	29,470 4,861	54,070 10,873 4,282
Station DMA Total	Cable TV Households	Non-cable TV Households	Total TV Households
Estimated Station Totals * Average Weekly Circulation (2004) Average Daily Circulation (2004)	24,600 6,012	23,140 4,392	47,740 10,404 4,186
Other DMA Total	Cable TV Households	Non-cable TV Households	Total TV Households
Estimated Station Totals * Average Weekly Circulation (2004) Average Daily Circulation (2004)	0	6,330 469	6, 33 0 469 96

Cable

Non-cable

Total

^{*}Estimated station totals are sums of the Nielsen TV and Cable TV household estimates for each county in which the station registers viewing of more than 5% as per the Nielsen Survey Methods.

KDEB-DT Ch. 28

Network Service: FOX.

Grantee: Nexstar Finance Inc., 909 Lake Carolyn Pkwy., Suite 1450, Irving, TX 75039.

Studio: 2560 E. Division St., Springfield, MO 65803.

Mailing Address: 2650 E. Division St., Springfield, MO 65803.

Phone: 417-862-2727. Fax: 417-831-4209.

E-mail: mlkev@fox27.com

Web Site: http://www.fox27.com

Technical Facilities: Channel No. 28 (554-560 MHz). Authorized power: 960-kw max. visual. Antenna: 1791-ft above av. terrain, 1664-ft. above ground, 3241-ft. above

sea level.

Latitude 37° 13' 008" Longitude 92° 56' 56"

Transmitter: 2981 N State Hwy. FF.

Note: Latitude and longitude coordinates shown are based on the North American Datum of 1927 (NAD 27) as currently required by the Mass Media Bureau of the FCC.

Ownership: Nexstar Broadcasting Group Inc. (Group Owner).

Began Operation: Station operating under Special Temporary Authority; no on-air date

Represented (legal): Drinker Biddle & Reath LLP.

Represented (sales): Millennium Sales & Marketing.

Personnel:

Mark Gordon, Vice President & General Manager.

Anna Robins, Promotion & Marketing Director.

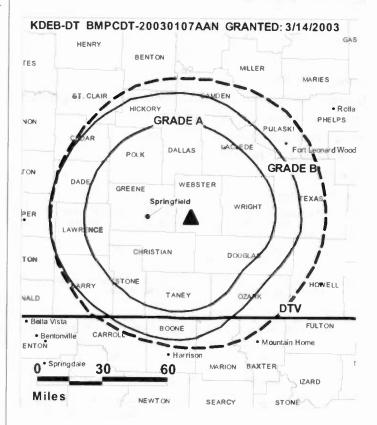
Dave Bowen, Production Manager.

Alison Burton, Traffic Manager.

Dave Thomason, General Sales Manager.

Kevin Scott, Local Sales Manager.

Molly MacGowan, National & Regional Sales Manager.



© 2005 Warren Communications News

Polly Van Doren, News Director.

Randy Selvidge, Chief Engineer.

Bonnie Jelks, Business Manager.

Nancy Bingaman, Program Director.

City of License: Springfield. Station DMA: Springfield, MO. Rank: 78.

KDEB-TV Ch. 27

Network Service: FOX.

Licensee: Nexstar Finance Inc., 909 Lake Carolyn Pkwy., Suite 1450, Irving, TX 75039.

Studio: 2650 E. Division St., Springfield, MO 65803.

Mailing Address: 2650 E. Division St., Springfield, MO 65803.

Phone: 417-862-2727. Fax: 417-831-4209.

E-mail: mikev@fox27.com

Web Site: http://www.fox27.com

Technical Facilities: Channel No. 27 (548-554 MHz). Authorized power: 4575-kw max, visual. Antenna: 1695-ft above av. terrain, 1568-ft. above ground, 3145-ft.

above sea level.

Latitude 37° 13' 008' Longitude 92° 56' 56'

Requests CP for change to 5000-kw max. visual, 1695-ft above av. terrain, 1570-ft. above ground, 3145-ft. above sea level; BPCT-20040803AAU.

Digital Facilities: Channel No. 28 (554-560 MHz). Power: 960-kw max. vlsual. Antenna: 1791-ft above av. terraln, 1664-ft. above ground, 3241-ft. above sea level.

Latitude 37° 13' 008" Longitude 92° 56' 56"

FCC Digital File Number: BPCDT-19991101ADK. Granted: March 14, 2003.

Note: Latitude and longitude coordinates shown are based on the North American Datum of 1927 (NAD 27) as currently required by the Mass Media Bureau of the FCC.

Multichannel TV Sound: Stereo only.

Satellite Earth Stations: Transmitter Harris; Andrew, Ku-band; DH Satellite, 4.5meter C-band; DH Satellite, 5-meter C-band; Standard Components receivers.

Ownership: Nexstar Broadcasting Group Inc. (Group Owner).

Began Dperation: October 2, 1968. Sale to Woods Communications Group Inc. by Kenneth E. Meyer, et al., approved by FCC March 18, 1985. Assignment to BANAM Broadcasting Inc. approved by FCC September 21, 1993. Sale to Petracom Equity Partners LP approved by FCC May 31, 1995. Sale to Quorum Broadcast Holdings Inc. by Petracom Equity Partners LP approved by FCC May 4, 1998 (Television Dlgest, Vol. 37:37). Merger of Quorum Broadcast Holdings Inc. into present owner approved by FCC October 30, 2003.

Represented (sales): Millennium Sales & Marketing.

Represented (legal): Drinker Biddle & Reath LLP.

Personnel:

Mark Gordon, Vice President & General Manager.

Anna Robins, Promotion & Marketing Director.

Dave Bowen, Production Manager.

Alison Burton, Traffic Manager.

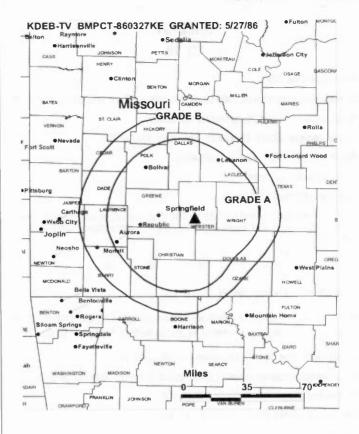
Dave Thomason, General Sales Manager.

Kevin Scott, Local Sales Manager.

Molly MacGowan, National & Regional Sales Manager.

Polly Van Doren, News Director.

Randy Selvidge, Chief Engineer.



© 2005 Warren Communications News

Bonnie Jelks, Business Manager.

Nancy Bingaman, Program Director.

Highest 30 Sec. Rate: \$750.

City of License: Springfield. Station DMA: Springfield, MO. Rank: 78.

Circulation © 2004 Nielsen. Coverage based on Nielsen study

GrandTotal	Cable	Non-cable	Total
	TV Households	TV Households	TV Households
Estimated Station Totals * Average Weekly Circulation (2004) Average Daily Circulation (2004)	207,610 84,261	213,960 83,440	421,570 167,701 68,211
Station DMA Total	Cable	Non-cable	Total
	TV Households	TV Households	TV Households
Estimated Station Totals * Average Weekly Circulation (2004) Average Daily Circulation (2004)	160,050 78,675	180,470 80,457	340,520 159,132 65,649
Other DMA Total	Cable	Non-cable	Total
	TV Households	TV Households	TV Households
Estimated Station Totals * Average Weekly Circulation (2004) Average Daily Circulation (2004)	47,560 5,586	33,490 2,983	81,050 8,569 2,562

^{*}Estimated station totals are sums of the Nielsen TV and Cable TV household estimates for each county in which the station registers viewing of more than 5% as per the Nielsen Survey Methods.

KOLR Ch. 10

Network Service: CBS.

Licensee: Mission Broadcasting Inc., 544 Red Rock Dr., Wadsworth, OH 44281

Studio: 2650 E. Division St., Springfield, MO 65803

Malling Address: 2650 E. Division St., Springfield, MO 65803

Phone: 417-862-1010. Fax: 417-862-6439.

E-mail: dean@kolr10.com

Web Site: http://www.kolr10.com

Technical Facilities: Channel No. 10 (192-198 MHz). Authorized power: 316-kw visual, 31.6-kw aural. Antenna: 2070-ft above av. terrain, 2000-ft. above ground, 3575-ft. above sea level.

Latitude 13 08 Longitude 56

Transmitter: State Hwy. FF, near Fordland

Digital Facilities: Channel No. 52 (698-704 MHz), Power: 1000-kw max, visual Antenna: 1880-ft above av. terrain, 1745-ft. above ground, 3323-ft. above sea level.

> Latitude Longitude

FCC Digital File Number: BPCDT-990331KM. Granted: May 13, 1999.

Note: Latitude and longitude coordinates shown are based on the North American Datum of 1927 (NAD 27) as currently required by the Mass Media Bureau of the FCC.

Multichannel TV Sound: Stereo only.

Satellite Earth Stations: Transmitter Larcan; Scientific-Atlanta, Ku-band; Scientific-Atlanta, 4.6-meter; Andrew, 4.6-meter Ku-band; Scientific-Atlanta, 7-meter; Scientific-Atlanta receivers.

News Service: AP

Ownership: Mission Broadcasting Inc. (Group Owner)

Began Dperation: March 14, 1953. Pro forma assignment of license to present owner by Kenos Broadcasting Inc. (David Smith) approved by FCC December 22, 2003 Sale to Kenos Broadcasting Inc. (David Smith) from VHR Broadcasting Inc. approved by FCC December 17, 2003.

Represented (sales): Continental Television Sales.

Represented (legal): Drinker Biddle & Reath LLP.

Personnel:

Dean Wasson, General Manager & Program Director.

Dave Bowen, Production Manager & Creative Services Director.

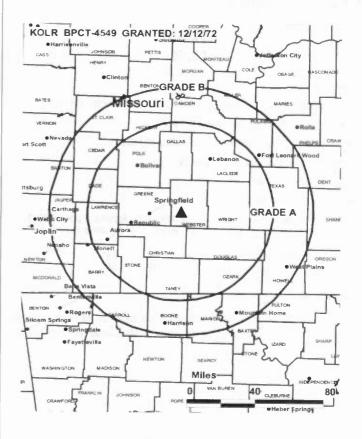
Allison Bruton, Traffic Manager.

Dave Thomason, General Sales Manager

Jeff Gamble, Local Sales Manager.

Polly Van Doren, News Director

David Smith, Chief Engineer.



© 2005 Warren Communications News

Susan Waugh, Business Manager

Highest 30 Sec. Rate: \$700.

City of License: Springfield. Station DMA: Springfield, MO. Rank: 78.

Circulation © 2004 Nielsen. Coverage based on Nielsen study.

GrandTotal	Cable TV Households	Non-cable TV Households	Total TV Households
Estimated Station Totals * Average Weekly Circulation (2004) Average Daily Circulation (2004)	278,520 134,208	217,400 125,033	495,920 259,241 138,170
Station DMA Total	Cable	Non-cable	Total

Station DMA Total	Cable	Non-cable	Total
	TV Households	TV Households	TV Households
Estimated Station Totals * Average Weekly Circulation (2004) Average Daily Circulation (2004)	160,050 111,129	183,910 121,309	343,960 232,438 130,190

Other DMA Total	Cable	Non-cable	Total
	TV Households	TV Households	TV Households
Estimated Station Totals * Average Weekly Circulation (2004) Average Dally Circulation (2004)	118,470 23,079	33,490 3,724	151,960 26,803 7,980

^{*}Estimated station totals are sums of the Nielsen TV and Cable TV household estimates for each county in which the station registers viewing of more than 5% as per the Nielsen Survey Methods

Missouri — Springfield

KOLR-DT Ch. 52

Network Service: CBS.

Grantee: Mission Broadcasting Inc., 544 Red Rock Dr., Wadsworth, OH 44281.

Studio: 2650 E. Division St., Springfield, MO 65803.

Mailing Address: 2650 E. Division St., Springfield, MO 65803.

Phone: 417-862-1010. Fax: 417-862-6439.

E-mail: dean@kolr10.com

Web Site: http://www.kolr10.com

Technical Facilities: Channel No. 52 (698-704 MHz). Authorized power: 1000-kw max. visual. Antenna: 1880-ft above av. terrain, 1745-ft. above ground, 3323-ft.

above sea level.

Latitude 37° 13' 08' Longitude 92° 56' 56'

Transmitter: State Hwy. FF, near Fordland.

Note: Latitude and longitude coordinates shown are based on the North American Datum of 1927 (NAD 27) as currently required by the Mass Media Bureau of the FCC. Ownership: Mission Broadcasting Inc. (Group Owner).

Began Operation: Station operating under Special Temporary Authority; no on-air date

Represented (legal): Drinker Biddle & Reath LLP.

Represented (sales): Continental Television Sales.

Personnel:

Dean Wasson, General Manager & Program Director.

Dave Bowen, Creative Services Director & Production Manager.

Alison Bruton, Traffic Manager.

Dave Thomason, General Sales Manager.

Jeff Gamble, Local Sales Manager.

Polly Van Doren, News Director.

David Smith, Chief Engineer.

Susan Waugh, Business Manager.

City of License: Springfield. Station DMA: Springfield, MO. Rank: 78.

KSPR

Ch. 33

Network Service: ABC.

Licensee: Spring License LLC, 7621 Little Ave., Suite 506, Charlotte, NC 28226

Studio: 1359 St. Louis St., Springfield, MO 65802.

Mailing Address: Box 6030, Springfield, MO 65802

Phone: 417-831-1333. Fax: 417-831-4125.

E-mail: gocomjlm@mindspring.com

Web Site: http://www.springfield33.com

Technical Facilities: Channel No. 33 (584-590 MHz). Authorized power: 5010-kw max. & 1580-kw horizontal visual, 110-kw & 110-kw horizontal aural. Antenna: 1995-ft above av. terrain, 1816-ft. above ground, 3390-ft. above sea level.

Latitude 37° 13' 08' Longitude 92° 56' 56'

Transmitter: 4-mi. N of Fordland.

Digital Facilities: Channel No. 19 (500-506 MHz). Power: 1000-kw max. visual. Antenna: 1955-ft above av. terrain, 1814-ft. above ground.

Latitude 37° 13' 08 Longitude 92° 56' 56

FCC Digital File Number: BPCDT-19991029ADI. Granted: November 09, 2000.

Note: Latitude and longitude coordinates shown are based on the North American Datum of 1927 (NAD 27) as currently required by the Mass Media Bureau of the FCC.

Multichannel TV Sound: Stereo only.

Satellite Earth Stations: Transmitter Harris; RCA, 3.7-meter Ku-band; Andrew, 4.5-meter C-band; Harris, 6.1-meter C-band; Andrew, 7.3-meter C-band; Harris, Gardiner, Andrew receivers

News Services: CNN Newsource, ABC NewsOne.
Ownership: GOCOM Holdings LLC (Group Owner).

Began Operation: March 9, 1983. Merger with Grapevine Communications Inc. to form present owner approved by FCC November 1, 1999. Sale to GOCOM Communications LLC by Cottonwood Communications LLC approved by FCC September 18, 1997. Sale to Cottonwood Communications LLC by Davis Goldfarb approved by FCC March 29, 1995 (Vol. 35:30). Sale to Davis Goldfarb Communications approved by FCC December 1, 1988. Sale to Goltrin Communications Inc. by Lorimar-Telepictures approved by FCC February 12, 1988 (Television Digest, Vol. 28:17). Sale to Lorimar-Telepictures by Springfield TV Assoc. Ltd. approved by FCC December 12, 1984.

Represented (sales): Continental Television Sales.

Represented (legal): Wiley, Rein & Fielding.

Represented (engineering): Hammett & Edison Inc.

Personnel:

Dave Tillery, Executive Vice President & General Manager.

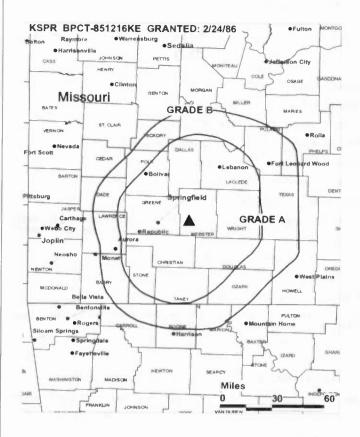
Dax Bedell, Marketing & Creative Services Director.

Dawn Forgey, Traffic Manager.

James Trussell, Operations Manager & Programming Director.

Lee Redick, General & Local Sales Manager.

April Mann, National Sales Assistant.



© 2005 Warren Communications News

Erik Schrader, News Director.

Neal Evans, Chief Engineer.

Bill Saddler, Business Manager.

Highest 30 Sec. Rate: \$700.

City of License: Springfield. Station DMA: Springfield, MO. Rank: 78.

Circulation © 2004 Nielsen. Coverage based on Nielsen study

GrandTotal	Cable	Non-cable	Total
	TV Households	TV Households	TV Households
Estimated Station Totals * Average Weekly Circulation (2004) Average Daily Circulation (2004)	174,770 91,807	206,800 82,296	381,570 174,103 72,684
Station OMA Total	Cable	Non-cable	Total
	TV Households	TV Households	TV Households
Estimated Station Totals * Average Weekly Circulation (2004) Average Daily Circulation (2004)	160,050 89,837	180,470 80,204	340,520 170,041 70,987
Other OMA Total	Cable	Non-cable	Total
	TV Households	TV Households	TV Households
Estimated Station Totals * Average Weekly Circulation (2004) Average Daily Circulation (2004)	14,720 1,970	26,330 2,092	41,050 4,062 1,697

^{*}Estimated station totals are sums of the Nielsen TV and Cable TV household estimates for each county in which the station registers viewing of more than 5% as per the Nielsen Survey Methods.

KYTV Ch. 3

Network Service: NBC.

Licensee: KY3 Inc., Box 3500, Springfield, MO 65808 Studio: 999 W. Sunshine, Springfield, MO 65807

Mailing Address: 999 W. Sunshine, Springfield, MO 65807.

Phone: 417-268-3000. Fax: 417-268-3100

E-mail: ky3news@ky3.com Web Site: http://www.ky3.com

Technical Facilities: Channel No. 3 (60-66 MHz), Authorized power: 95.5-kw visual, 14.1-kw aural. Antenna: 2005-ft above av. terrain, 1919-ft. above ground, 3468-ft.

above sea level

Latitude Longitude

Transmitter: 0.7-mi. N of Fordland.

Digital Facilities: Channel No. 44 (650-656 MHz). Power: 967-kw max. visual. Antenna: 2064-ft above av. terrain, 1978-ft. above ground.

> Latitude Longitude

92°

FCC Digital File Number: BPCDT-19990927AAY. Granted: May 02, 2001.

Note: Latitude and longitude coordinates shown are based on the North American Datum of 1927 (NAD 27) as currently required by the Mass Media Bureau of the FCC.

SNG Mobile Dish: DX, .

News Service: AP

Ownership: Schurz Communications Inc. (Group Owner).

Began Operation: October 1, 1953. Sale to present owner by Harte-Hanks Communications Inc. approved by FCC February 19, 1987 (Television Digest, Vol. 26:46, 48). Sale to Harte-Hanks by Grand Prairie Investment Co. & Mark Twain Media Inc. approved by FCC October 13, 1978 (Vol. 18:21).

Represented (sales): Harrington, Righter & Parsons Inc.

Represented (legal): Hogan & Hartson LLP.

Represented (engineering): du Treil, Lundin & Rackley Inc.

Personnel:

Mike Scott, President & General Manager.

Peggy LaComfora, Promotion & Public Affairs Manager.

Tracy Porter, Production Coordinator.

Mike Lopez, Creative Services Director.

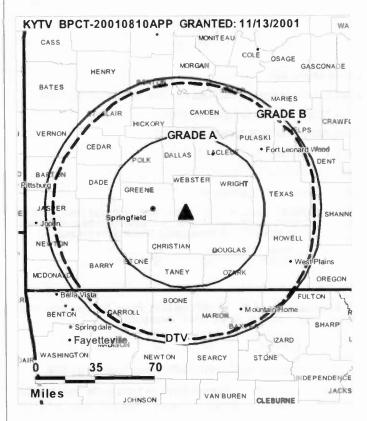
Denny Van Valkenburgh, General Sales Manager.

Karen Parry, National Sales Manager.

Jeff Benscoter, News Director.

Tom McKleroy, Chief Engineer.

Sherry Yates, Business Manager.



© 2005 Warren Communications News

Trenna Underhill, Program Coordinator.

Rates: On request.

City of License: Springfield. Station DMA: Springfield, MO. Rank: 78.

Circulation © 2004 Nielsen. Coverage based on Nielsen study

GrandTotal	Cable	Non-cable	Total
	TV Households	TV Households	TV Households
Estimated Station Totals * Average Weekly Circulation (2004) Average Daily Circulation (2004)	187,600 134,984	217,470 129,715	405,070 264,699 170,870
Station OMA Total	Cable	Non-cable	Total
	TV Households	TV Households	TV Households
Estimated Station Totals * Average Weekly Circulation (2004) Average Daily Circulation (2004)	160,050 124,800	183,910 125,343	343,960 250,143 164,460
Other OMA Total	Cable	Non-cable	Total
	TV Households	TV Households	TV Households
Estimated Station Totals * Average Weekly Circulation (2004) Average Dally Circulation (2004)	27,550 10,184	33,560 4,372	61,110 14,556 6,410

^{*}Estimated station totals are sums of the Nielsen TV and Cable TV household estimates for each county in which the station registers viewing of more than 5% as per the Nielsen Survey Methods.

Missouri — Springfield

KYTV-DT Ch. 44

Network Service: NBC.

Licensee: KY3 Inc., 999 W. Sunshine, Springfield, MO 65087.

Studio: 999 W. Sunshine, Springfield, MO 65087.

Mailing Address: 999 W. Sunshine, Springfield, MO 65087.

Phone: 417-268-3000. Fax: 417-268-3100.

E-mail: ky3news@ky3.com Web Site: http://www.ky3.com

Technical Facilities: Channel No. 44 (650-656 MHz). Authorized power: 967-kw max.

visual. Antenna: 2064-ft above av. terrain, 1978-ft. above ground.

Latitude Longitude 37°

10' 56'

Transmitter: Approx. 1.25-ml. N of Fordland.

Note: Latitude and longitude coordinates shown are based on the North American Datum of 1927 (NAD 27) as currently required by the Mass Media Bureau of the FCC.

Ownership: Schurz Communications Inc. (Group Owner).

Began Dperation: January 31, 2002. High Definition.

Personnel:

Mike Scott, President & General Manager.

Peggy LaComfora, Promotion & Public Affairs Manager.

Tracy Porter, Production Coordinator.

Mike Lopez, Creative Services Director.

Denny Van Valkenburgh, General Sales Manager.

Karen Parry, National Sales Manager.

Jeff Benscoter, News Director.

Tom McKleroy, Chief Engineer.

Sherry Yates, Business Manager.

Trenna Underhill, Program Coordinator.

City of License: Springfield. Station DMA: Springfield, MO. Rank: 78.

KQTV

Ch. 2

Network Service: ABC.

Licensee: Nexstar Finance Inc., 909 Lake Carolyn Pkwy., Suite 1450, Irving, TX 75039

Studio: 40th & Faraon Sts., St. Joseph, MO 64506.

Malling Address: Box 8369, St. Joseph, MO 64508

Phone: 816-364-2222. Fax: 816-364-3787.

E-mail: kq2@kq2.com

Web Site: http://www.kq2.com

Technical Facilities: Channel No. 2 (54-60 MHz). Authorized power: 100-kw visual, 10-kw aural, Antenna: 750-ft above av. terrain, 750-ft. above ground, 1770-ft. above sea level.

Latitude 39° 46' 12" Longitude 94° 47' 53"

Transmitter: 40th & Faraon Sts.

Digital Facilities: Channel No. 53 (704-710 MHz). Power: 10-kw max. visual. Antenna: 706-ft above av. terrain, 600-ft. above ground.

Latitude 39° 46' 12 Longitude 94° 47' 53

FCC Digital File Number: BPCDT-19991029AHH. Granted: August 12, 2004.

Note: Latitude and longitude coordinates shown are based on the North American Datum of 1927 (NAD 27) as currently required by the Mass Media Bureau of the FCC.

Satellite Earth Stations: Transmitter Harris; RCA, 3-meter Ku-band; Andrew, 4.5-meter C-band; ADM, 6.1-meter KC-band; Andrew, 7.3-meter C-band; Standard Aglle Omni, Avcom, Avantek receivers.

News Services: CNN Newsource, AP, ABC NewsOne.

Ownership: Nexstar Broadcasting Group Inc. (Group Owner).

Began Operation: September 13, 1953. Transfer of control to present owner from TCS Television Partners approved by FCC February 14, 1997. Sale to TCS Television Partners by Malcolm I. Glazer approved by FCC May 1, 1990 (Television Digest, Vol. 30:8, 26). Sale to Glazer by Amaturo Group approved by FCC September 10, 1979 (Vol. 19:24). Sale to Amaturo Group by ISC Industries approved by FCC July 3, 1973 (Vol. 13:29). Sale to ISC Industries by Panax Corp. approved by FCC July 2, 1969 (Vol. 8:49, 9:27). Sale to Panax Corp. by Jesse D. Fine family approved by FCC August 30, 1963 (Vol. 3:12). Sale to Fine family by Kenyon Brown-Bing Crosby group approved by FCC September 19, 1957 (Vol. 13:34, 38). Sale to Kenyon Brown-Bing Crosby group by Barton Pitts approved by FCC December 31, 1955 (Vol. 11:34, 47, 52).

Represented (sales): Blair Television.

Represented (legal): Drinker Biddle & Reath LLP.

Represented (engineering): Lohnes & Culver

Personnel:

Patrick Torrey, Promotion Manager.

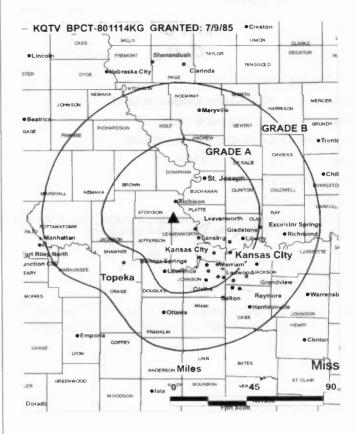
Bob Shultz, Creative Services Director.

Sue Matlack, Traffic Manager

Heather Shearin, Station Manager.

Steve Cline, Operations Manager & Program Director.

Doug Conrad, General Sales Manager.



© 2005 Warren Communications News

Jill Jensen, News Director.

Don Fitch, Chief Englneer.

Cyndee Simpson, Business Manager.

Rates: On request.

City of License: St. Joseph. Station DMA: St. Joseph, MO. Rank: 201.

Circulation © 2004 Nielsen, Coverage based on Nielsen study

GrandTotal	Cable	Non-cable	Total
	TV Households	TV Households	TV Households
Estimated Station Totals * Average Weekly Circulation (2004) Average Daily Circulation (2004)	51,560 32,125	49,560 15,940	101,120 48,065 27,694
Station OMA Total	Cable	Non-cable	Total
	TV Households	TV Households	TV Households
Estimated Station Totals * Average Weekly Circulation (2004) Average Daily Circulation (2004)	32,510 22,840	16,900 9,942	49,410 32,782 20,705
Other OMA Total	Cable	Non-cable	Total
	TV Households	TV Households	TV Households
Estimated Statlon Totals * Average Weekly Circulation (2004) Average Daily Circulation (2004)	19,050 9,285	32 ,660 5, 998	51,710 15,283 6,989

^{*}Estimated station totals are sums of the Nielsen TV and Cable TV household estimates for each county in which the station registers viewing of more than 5% as per the Nielsen Survey Methods.

KQTV-DT

Ch. 53

Network Service: ABC.

Grantee: Nexstar Finance Inc., 909 Lake Carolyn Pkwy., Suite 1450, Irving, TX 75039

Studio: 40th & Faraon Sts., St. Joseph, MO 64506.

Mailing Address: Box 8369, St. Joseph, MO 64508.

Phone: 816-364-2222. Fax: 816-364-3787.

E-mail: kq2@kq2.com

Web Site: http://www.kq2.com

Technical Facilities: Channel No. 53 (704-710 MHz). Authorized power: 10-kw max visual. Antenna: 706-ft above av. terraln, 600-ft. above ground.

Latitude 39° 46' 12' Longitude 94° 47' 53'

Holds CP for change to 1000-kw max. vlsual, 810-ft above av. terrain, 699-ft. above ground, 1719-ft. above sea level; BMPCDT-20040312ADV.

Note: Latitude and longitude coordinates shown are based on the North American Datum of 1927 (NAD 27) as currently required by the Mass Media Bureau of the FCC.

Ownership: Nexstar Broadcasting Group Inc. (Group Owner).

Began Operation: Station operating under Special Temporary Authority; no on-air date

Represented (legal): Drinker Biddle & Reath LLP.

Represented (sales): Blair Television.

Personnel:

Patrick Torrey, Promotion Manager.

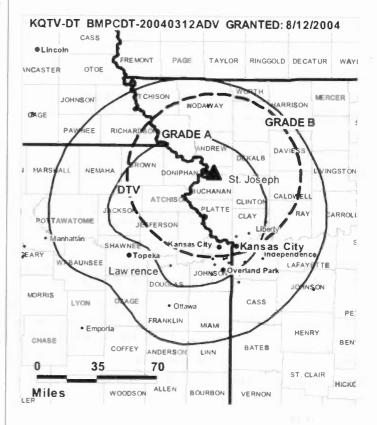
Bob Shultz, Creative Services Director.

Sue Matlack, Traffic Manager.

Heather Shearin, Station Manager.

Steve Cline, Operations Manager & Program Director.

Doug Conrad, General Sales Manager.



© 2005 Warren Communications News

Jill Jensen, News Director.

Don Fitch, Chief Engineer.

Cyndee Simpson, Business Manager.

City of License: St. Joseph. Station DMA: St. Joseph, MO. Rank: 201.

KTAJ-DT Ch. 21

Network Service: TBN.

Grantee: Trinity Broadcasting Network Inc., 2442 Michelle Dr., Tustin, CA 92780.

Studio: 4402-A S. 40th, St. Joseph, MO 64503.

Mailing Address: 4402-A S. 40th, St. Joseph, MO 64503.

Phone: 816-364-1616. Fax: 816-364-6729.

E-mail: ktaj@xc.org

Web Site: http://www.tbn.org

Technical Facilities: Channel No. 21 (512-518 MHz). Authorized power: 500-kw max. visual. Antenna: 1168-ft above av. terrain, 1138-ft. above ground.

Latitude 39° 05' 26 Longitude 94° 28' 19

Requests modification of CP for change to 1000-kw max, visual, 1036-ft above av. terrain, 1053-ft. above ground, 1939-ft. above sea level; lat. 39° 01' 20", long. 94° 30' 49", BMPCDT-20040715ACD.

Note: Latitude and longitude coordinates shown are based on the North American Datum of 1927 (NAD 27) as currently required by the Mass Media Bureau of the FCC.

Ownership: Trinity Broadcasting Network Inc. (Group Owner).

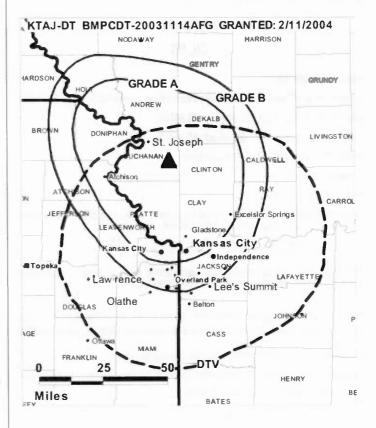
Began Operation: Station operating under Special Temporary Authority; no on-air date **Personnel**:

Andrea McKinley, Traffic Manager.

Julie Cluck, Station, Program & Production Manager.

Jeff Landers, Chief Engineer.

City of License: St. Joseph. Station DMA: St. Joseph, MO. Rank: 201.



© 2005 Warren Communications News

KTAJ-TV Ch. 16

Network Service: TBN.

Licensee: Trinity Broadcasting Network Inc., 2442 Michelle Dr., Tustin, CA 92780.

Studio: 4402-A S. 40th, St. Joseph, MO 64503.

Mailing Address: 2402-A S. 40th, St. Joseph, MO 64503.

Phone: 816-364-1616. Fax: 816-364-6729.

E-mail: ktaj@xc.org

Web Site: http://www.tbn.org

Technical Facilities: Channel No. 16 (482-488 MHz). Authorized power: 5000-kw max. visual, 500-kw aural. Antenna: 1071-ft above av. terrain, 1027-ft. above ground, 2012-ft. above sea level.

Latitude 39° 39' 03" Longitude 94° 40' 11"

Transmitter: 1.5-mi. SW of intersection of Hwy. 31 & Rte. E, near Gower.

Digital Facilities: Channel No. 21 (512-518 MHz). Power: 500-kw max. visual. Antenna: 1168-ft above av. terrain, 1138-ft. above ground.

Latitude 39° 05' 26 Longitude 94° 28' 19

FCC Digital File Number: BPCDT-19991101AHU. Granted: February 08, 2001.

Note: Latitude and longitude coordinates shown are based on the North American Datum of 1927 (NAD 27) as currently required by the Mass Media Bureau of the FCC.

Ownership: Trinity Broadcasting Network Inc. (Group Owner).

Began Operation: October 7, 1986.

Represented (engineering): Smith & Fisher.

Personnel:

Julie Cluck, Station, Program & Production Manager.

Andrea McKinley, Traffic Manager.

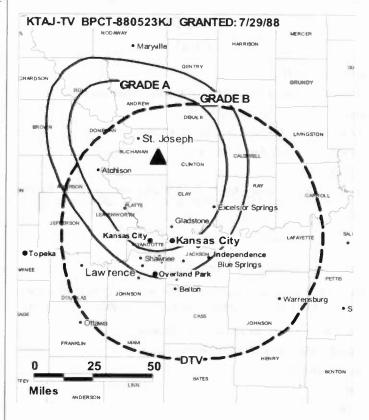
Jeff Landers, Chief Engineer.

Highest 30 Sec. Rate: \$45.

City of License: St. Joseph. Station DMA: St. Joseph, MO. Rank: 201.

Television & Cable Factbook: ONLINE

For information, call 800-771-9202 www.factbookonline.com



© 2005 Warren Communications News

Circulation © 2004 Nielsen. Coverage based on Nielsen study

GrandTotal	Cable TV Households	Non-cable TV Households	Total TV Households
Estimated Station Totals * Average Weekly Circulation (2004) Average Dally Circulation (2004)	31,590 1,628	44,010 3,732	75,600 5,360 989
Station DMA Total	Cable	Non-cable	Total

Station DMA Total	Cable	Non-cable	Total
	TV Households	TV Households	TV Households
Estimated Station Totals * Average Weekly Circulation (2004) Average Daily Circulation (2004)	26,980 1,349	8,830 551	35,810 1,900 498

Other DMA Total	Cable	Non-cable	Total
	TV Households	TV Households	TV Households
Estimated Station Totals * Average Weekly Circulation (2004) Average Dally Circulation (2004)	4,610 279	35,180 3,181	39,790 3,460 491

^{*}Estimated station totals are sums of the Nielsen TV and Cable TV household estimates for each county in which the station registers viewing of more than 5% as per the Nielsen Survey Methods.

KDNL-DT Ch. 31

Network Service: ABC.

Grantee: KDNL Licensee Inc., 10706 Beaver Dam Rd., Cockeysville, MD 21030.

Studio: 1215 Cole St., St. Louis, MO 63106.

Mailing Address: 1215 Cole St., St. Louis, MO 63106.

Phone: 314-436-3030. Fax: 314-259-5504.

Web Site: http://www.abcstlouis.com

Technical Facilities: Channel No. 31 (572-578 MHz). Authorized power: 1000-kw max. visual. Antenna: 1102-ft above av. terrain, 1122-ft. above ground, 1617-ft.

above sea level.

Latitude 38° 34' 50" Longitude 90° 19' 45"

Transmitter: 7501 Watson Rd., Shrewsbury.

Note: Latitude and longitude coordinates shown are based on the North American Datum of 1927 (NAD 27) as currently required by the Mass Media Bureau of the FCC.

Ownership: Sinclair Broadcast Group Inc. (Group Owner).

Began Operation: January 2, 2001. Standard Definition.

Represented (sales):

Personnel:

Tom Tipton, General Manager.

Tom Mungenast, Production Manager.

Martha Perry, Research Director.

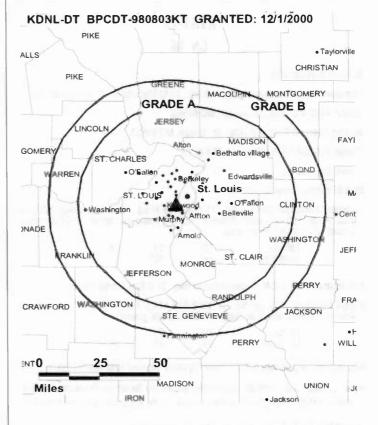
Frankie Horan, Traffic Manager.

Jim Wright, Operations & Engineering Director.

John Strassner, General Sales Manager.

Andrea Schaffer, National Sales Manager

Dean Keune, Engineering Supervisor.



© 2005 Warren Communications News

Mary Kay Peters, Business Manager.

Sandra Habeck, Program Manager.

Rates: On request.

City of License: St. Louis, Station DMA: St. Louis, MO. Rank: 21.

KDNL-TV Ch. 30

Network Service: ABC.

Licensee: KDNL Licensee LLC, 10706 Beaver Dam Rd., Çockeysville, MD 21030.

Studio: 1215 Cole St., St. Louis, MO 63106.

Mailing Address: 1215 Cole St., St. Louis, MO 63106.

Phone: 314-436-3030. Fax: 314-259-5504.

Web Site: http://www.abcstlouis.com

Technical Facilities: Channel No. 30 (566-572 MHz), Authorized power: 2190-kw max. & 1950-kw horizontal visual, 218.5-kw aural. Antenna: 1135-ft above av. terrain, 1155-ft. above ground, 1649-ft. above sea level.

Latitude 38° 34' 48' Longitude 90° 19' 43'

Holds CP for change to 5000-kw max, visual, 1102-ft above av. terrain, 1122-ft. above ground, 1616-ft, above sea level; lat. 38° 34′ 50″, long. 90° 19′ 45″, BPCT-960621KJ.

Transmitter: 7501 Watson Rd., Shrewsbury.

Digital Facilities: Channel No. 31 (572-578 MHz). Power: 1000-kw max. visual. Antenna: 1102-ft above av. terrain, 1122-ft. above ground, 1617-ft, above sea level.

Latitude 38° 34' 50" Longitude 90° 19' 45"

FCC Digital File Number: BPCDT-980803KT. Granted: December 01, 2000.

Note: Latitude and longitude coordinates shown are based on the North American Datum of 1927 (NAD 27) as currently required by the Mass Medla Bureau of the FCC.

Multichannel TV Sound: Stereo only.

Satellite Earth Stations: Transmitter RCA; Comtech, 5-meter KC-band; Andrew, 5-meter KC-band; Andrew, 5-meter Ku-band; Standard Communications receivers.

News Services: AP, ABC NewsOne.

Ownership: Sinclair Broadcast Group Inc. (Group Owner).

Began Operation: June 8, 1969. Sale to Cox Enterprises by Evans Broadcasting approved by FCC November 25, 1981 (Television Digest, Vol. 21:10) Sale to Better Communications by Cox Enterprises approved by FCC July 14, 1989 (Vol. 29:9, 37). Sale to present owner by Better Communications approved by FCC May 1, 1997. (Vol. 36:16).

Represented (sales): Millennium Sales & Marketing

Represented (legal): Shaw Pittman.

Represented (engineering): Carl T. Jones Corp.

Personnel:

Tom Tipton, General Manager.

Tom Mungenast, Production Manager


Martha Perry, Research Director.

Frankle Horan, Traffic Manager.

Jim Wright, Operations & Engineering Director.

John Strassner, General Sales Manager

Andrea Schaffer, National Sales Manager



© 2005 Warren Communications News

Dean Keune, Engineering Supervisor

Mary Kay Peters, Business Manager.

Sandra Habeck, Program Manager.

Highest 30 Sec. Rate: \$10,000.

Average Daily Circulation (2004)

City of License: St. Louis. Station DMA: St. Louis, MO. Rank: 21.

Circulation © 2004 Nielsen. Coverage based on Nielsen study.

GrandTotal	Cable	Non-cable	Total
	TV Households	TV Households	TV Households
Estimated Station Totals * Average Weekly Circulation (2004) Average Daily Circulation (2004)	637,760 319,309	583,630 279,499	1,221,390 598,808 208,957
Station DMA Total	Cable	Non-cable	Total
	TV Households	TV Households	TV Households
Estimated Station Totals * Average Weekly Circulation (2004) Average Daily Circulation (2004)	615,320 312,485	540,510 275,872	1,155,830 588,357 206,765
Other DMA Total	Cable	Non-cable	Total
	TV Households	TV Households	TV Households
Estimated Station Totals * Average Weekly Circulation (2004)	22,440	43,120	65,560
	6,824	3,627	10,451

[&]quot;Estimated station totals are sums of the Nielsen TV and Cable TV household estimates for each county in which the station registers viewing of more than 5% as per the Nielsen Survey Methods.

2,192

KMOV Ch. 4

Network Service: CBS.

Licensee: KMOV-TV Inc., One Memorial Dr., St. Louis, MO 63102.

Studio: One Memorial Dr., St. Louis, MO 63102.

Mailing Address: One Memorial Dr., St. Louis, MO 63102.

Phone: 314-621-4444. Fax: 314-444-3367.

E-mail: news@kmov.com

Web Site: http://www.kmov.com

Technical Facilities: Channel No. 4 (66-72 MHz). Authorized power: 100-kw visual, 15-kw aural. Antenna: 1125-ft above av. terrain, 1184-ft. above ground, 1621-ft.

above sea level.

Latitude 38° 31' 47" Longitude 90° 17' 58"

Transmitter: 1900 Ave. H (Reavis Barracks Rd.), Lemay.

Digital Facilities: Channel No. 56 (722-728 MHz). Power: 1000-kw max. visual. Antenna: 1092-ft above av. terrain, 1145-ft. above ground, 1581-ft. above sea level.

Latitude 38° 31' 47' Longitude 90° 17' 58'

FCC Digital File Number: BPCDT-980226KE. Granted: June 04, 1998.

Note: Latitude and longitude coordinates shown are based on the North American Datum of 1927 (NAD 27) as currently required by the Mass Media Bureau of the FCC.

Satellite Earth Stations: Transmitter RCA; Vertex, 4.6-meter Ku-band; Scientific-Atlanta, 4.6-meter C-band; Vertex, 6.1-meter C-band; Scientific-Atlanta, 7-meter C-band; Scientific-Atlanta, Andrew receivers.

News Services: CNN Newsource, AP.

Ownership: Belo Corp. (Group Owner).

Began Operation: July 8, 1954. Sale to present owner by Viacom International Inc. approved by FCC April 16, 1997 (Television Digest, Vol. 37:9). Initially operated as KWK-TV. Sale to Viacom International Inc. by CBS Inc. approved by FCC April 4, 1986 (Vol. 25:43, 49; 26:4, 6). Sale to CBS by group which included Robert T. Convey, Globe-Democrat Publishing Co. (Newhouse) and KTSP Inc. approved by FCC October 30, 1957, but dld not begin operation as KMOV-TV until March 16, 1958 (Vol. 13:36, 43, 44, 48; 14:1, 2, 9).

Represented (sales): TeleRep Inc

Personnel:

Allan Cohen, President & General Manager.

Marty Van Housen, News Director.

Laura Larrabee, Traffic Manager.

Bob Totsch, General Sales Manager.

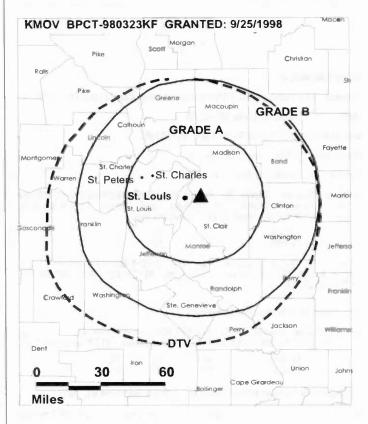
Dave Slazinik, Local Sales Manager.

Bruce Morgan, Local Sales Manager.

Paul Conaty, National Sales Manager.

Walter Nichol, Engineering Director.

Peggy Milner, Controller.



© 2005 Warren Communications News

Jim Rothschild, Program & Promotion Director.

Rates: On request.

City of License: St. Louis. Station DMA: St. Louis, MO. Rank: 21.

Circulation © 2004 Nielsen, Coverage based on Nielsen study

GrandTotal	Cable	Non-cable	Total
	TV Households	TV Households	TV Households
Estimated Station Totals * Average Weekly Circulation (2004) Average Daily Circulation (2004)	664,440 468,967	595,750 422,922	1,260,190 891,889 480,875
Station OMA Total	Cable	Non-cable	Total
	TV Households	TV Households	TV Households

	TV Households	TV Households	TV Households
Estimated Station Totals * Average Weekly Circulation (2004) Average Daily Circulation (2004)	615,320 456,701	540,510 413,228	1,155,830 869,929 472,970
Other OMA Total	Cable	Non-cable	Total

Other OMA Total	Cable	Non-cable	Total
	TV Households	TV Households	TV Households
Estimated Statlon Totals * Average Weekly Circulation (2004) Average Daily Circulation (2004)	49,120 12,266	55,240 9,694	104,360 21,960 7,905

^{*}Estimated station totals are sums of the Nielsen TV and Cable TV household estimates for each county in which the station registers viewing of more than 5% as per the Nielsen Survey Methods.

KMOV-DT

Ch. 56

Network Service: CBS.

Licensee: KMOV-TV Inc., One Memorial Dr., St. Louis, MO 63102.

Studio: One Memorial Dr., St. Louis, MO 63102.

Mailing Address: One Memorial Dr., St. Louis, MO 63102.

Phone: 314-621-4444; 314-444-3378. Fax: 314-444-3367.

E-mail: webmaster@kmov.com

Web Site: http://www.kmov.com

Technical Facilities: Channel No. 56 (722-728 MHz). Authorized power: 1000-kw max. visual. Antenna: 1092-ft above av. terraln, 1145-ft. above ground, 1581-ft.

above sea level.

Latitude Longitude 38°

31'

4

Transmitter: 1900 Ave. H (Reavis Barracks Rd.), Lemay.

Note: Latitude and longitude coordinates shown are based on the North American Datum of 1927 (NAD 27) as currently required by the Mass Media Bureau of the FCC.

Ownership: Belo Corp. (Group Owner).

Began Operation: October 1, 1999. High Definition.

Represented (sales): TeleRep Inc.

Represented (legal): Wiley, Rein & Fielding.

Represented (engineering): Denny & Associates PC.

Personnel:

Allan Cohen, General Manager.

Jennifer Oberschelp, Marketing & Research Director.

Laura Larrabee, Traffic Manager.

Bob Totsch, General Sales Manager.

Dave Slazinik, Local Sales Manager.

Bruce Morgan, Local Sales Manager.

Paul Conaty, National Sales Manager.

Marty VanHousen, News Director.

Walt Nichol, Chief Engineer.

Peggy Milner, Controller.

Jim Rothschild, Program & Promotion Director.

City of License: St. Louis, Station DMA: St. Louis, MO. Rank: 21.

KNLC Ch. 24

Network Service: IND

Licensee: New Life Evangelistic Center Inc., 1411 Locust St., St. Louis, MO 63103.

Studio: 1411 Locust St., St. Louis, MO 63103.

Mailing Address: Box 924, St. Louis, MO 63188.

Phone: 314-436-2424; 800-228-5284. Fax: 314-436-2434.

E-mail: larryr@hereshelpnet.org

Web Site: http://www.hereshelpnet.org

Technical Facilities: Channel No. 24 (530-536 MHz). Authorized power: 3090-kw max. visual, 309-kw aural, Antenna: 1000-ft above av. terrain, 706-ft. above ground, 1621-ft. above sea level.

> Latitude Longitude 90°

Holds CP for change to 2950-kw max. visual, 1299-ft above av. terrain, 997-ft. above ground, 1912-ft. above sea level; lat. 38° 21' 40", long. 90° 32' 54", BMPCT-970509KF

40"

58"

Transmitter: 6091 Tower Rd., House Springs.

Digital Facilities: Channel No. 14 (470-476 MHz). Power: 1000-kw max. visual. Antenna: 1299-ft above av. terrain, 1004-ft, above ground.

Latitude 389 qn Longitude

FCC Digital File Number: BMPCDT-20000428ABW. Granted: April 17, 2001.

Note: Latitude and longitude coordinates shown are based on the North American Datum of 1927 (NAD 27) as currently required by the Mass Media Bureau of the FCC.

Ownership: New Life Evangelistic Center Inc. (Group Owner).

Began Operation: September 12, 1982.

Represented (legal): John H. Midlen Jr.

Personnel:

Larry Rice, President & General Manager.

Jim Barnes, Consulting Manager.

Judy Redlich, General & Local Sales Manager & Promotion Manager.

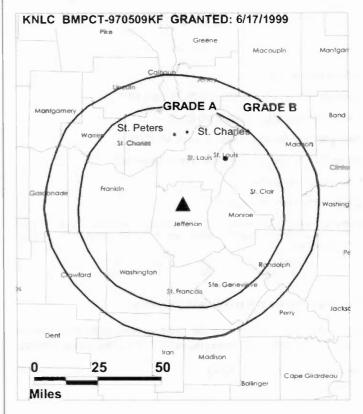
Shawn Baker, Chief Engineer.

Charlie Hale, Business Manager.

Victor Anderson, Program Director & Traffic Manager.

Rates: On request.

City of License: St. Louis. Station DMA: St. Louis, MO. Rank: 21.



© 2005 Warren Communications News

Circulation © 2004 Nielsen. Coverage based on Nielsen study.

....

GrandTotal	Cable TV Households	Non-cable TV Households	Total TV Households	
Estimated Station Totals * Average Weekly Circulation (2004) Average Daily Circulation (2004)	77,070 4,471	43,200 3,794	120,270 8,265 1,117	
Station OMA Total	Cable TV Households	Non-cable	Total TV Households	

Station OMA Total	Cable	Non-cable	Total
	TV Households	TV Households	TV Households
Estimated Station Totals * Average Weekly Circulation (2004) Average Daily Circulation (2004)	76,030 4,399	43,200 3,794	119,230 8,193 1,115

Uther UMA Total	TV Households	TV Households	TV Households
Estimated Station Totals * Average Weekly Circulation (2004) Average Daily Circulation (2004)	1,040 72	0	1,040 72 2

^{*}Estimated station totals are sums of the Nielsen TV and Cable TV household estimates for each county in which the station registers viewing of more than 5% as per the Nielsen Survey Methods.

KPLR-DT

Ch. 26

Network Service: WBN.

Licensee: KPLR Inc., 2250 Ball Dr., St. Louis, MO 63146.

Studio: 2250 Ball Dr., St. Louls, MO 63146.

Mailing Address: 2250 Ball Dr., St. Louis, MO 63146.

Phone: 314-447-1111.

E-mail: admin@wb11tv.com

Web Site: http://www.wb11tv.com

Technical Facilities: Channel No. 26 (542-548 MHz). Authorized power: 1000-kw visual. Antenna: 945-ft above av. terrain, 984-ft. above ground.

Latitude Longitude

38°

34' 19' 24" 30"

Note: Latitude and longitude coordinates shown are based on the North American Datum of 1927 (NAD 27) as currently required by the Mass Media Bureau of the FCC.

Ownership: Tribune Broadcasting Co. (Group Owner).

Began Operation: Station operating; no on-air date.

Represented (legal): Sidley Austin Brown & Wood LLC.

Personnel:

Glen P. Callanan, General Sales Manager.

Chris Fricke, Chief Financial Officer.

City of License: St. Louis. Station DMA: St. Louis, MO. Rank: 21.

KPLR-TV Ch. 11

Network Service: WBN.

Licensee: KPLR Inc., 2250 Ball Dr., St. Louis, MO 63146

Studio: 2250 Ball Dr., St. Louis, MO 63146.

Mailing Address: 2250 Ball Dr., St. Louis, MO 63146.

Phone: 314-447-1111. Fax: 314-447-6430.

E-mail: admln@wb11tv.com

Web Site: http://www.wb11tv.com

Technical Facilities: Channel No. 11 (198-204 MHz). Authorized power: 316-kw visual, 55-kw aural. Antenna: 1007-ft above av. terrain, 1214-ft. above ground, 1506-ft. above sea level.

Latitude 38° 31' 47 Longitude 90° 17' 58

Holds CP for change to 1070-ft above av. terrain, 1033-ft. above ground, 1611-ft. above sea level; lat. 38° 28'56", long. 90° 23'57", BPCT-19991116AIR.

Transmitter: Reavis Barracks Rd. & Ave. H, Lemay.

Digital Facilities: Channel No. 26 (542-548 MHz). Power: 1000-kw visual. Antenna: 945-ft above av. terrain, 984-ft. above ground.

Latitude 38° 34' 24" Longitude 90° 19' 30"

Note: Latitude and longitude coordinates shown are based on the North American Datum of 1927 (NAD 27) as currently required by the Mass Media Bureau of the FCC.

Multichannel TV Sound: Stereo only.

Satellite Earth Stations: Transmitter RCA; Microdyne, 3.7-meter Ku-band; Simulsat, 5-meter C-band; Harris, 9.1-meter C-band; Harris, 11-meter C-band; Sony, Microdyne, M/A-Com, Harris, Gardiner receivers.

News Services: UPI, CNN Newsource, AP.

Ownership: Tribune Broadcasting Co. (Group Owner).

Began Operation: April 28, 1959. Sale to present owner by ACME Communications Inc. approved by FCC March 14, 2003. Sale to ACME Communications Inc. by Koplar Communications Inc. approved by FCC February 18, 1998 (Television Digest, Vol. 37:21). ACME Communications Inc. went public September 30, 1999. Sale pends to Tribune Broadcasting Co. (Vol. 43:1).

Represented (sales): MMT Sales Inc.

Represented (legal): Sidley Austin Brown & Wood LLC.

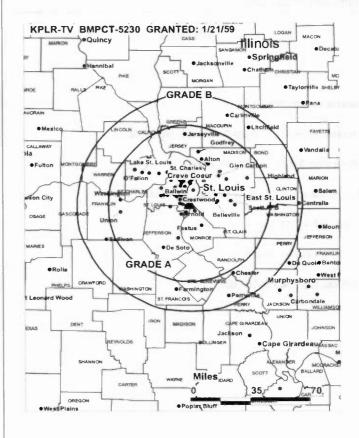
Personnel:

Glen P. Callanan, General Sales Manager.

Chris Fricke, Chlef Financial Officer.

Highest 30 Sec. Rate: \$3000.

City of License: St. Louis. Station DMA: St. Louis, MO. Rank: 21.



© 2005 Warren Communications News

Circulation © 2004 Nielsen, Coverage based on Nielsen study.

GrandTotal	Cable	Non-cable	Total
	TV Households	TV Households	TV Households
Estimated Station Totals * Average Weekly Circulation (2004) Average Daily Circulation (2004)	751,700 329,026	554,740 294,291	1,306,440 623,317 235,754

Station DMA Total	Cable	Non-cable	Total
	TV Households	TV Households	TV Households
Estimated Station Totals * Average Weekly Circulation (2004) Average Daily Circulation (2004)	615,320 292,443	529,650 290,855	1,144,970 583,298 227,308

Other DMA Total	Cable	Non-cable	Total
	TV Households	TV Households	TV Households
Estimated Station Totals * Average Weekly Circulation (2004) Average Daily Circulation (2004)	136,380 36,583	25,090 3,436	161,470 40,019 8,446

^{*}Estimated station totals are sums of the Nielsen TV and Cable TV household estimates for each county in which the station registers viewing of more than 5% as per the Nielsen Survey Methods.

KSDK Ch. 5

Network Service: NBC.

Licensee: Multimedla KSDK Inc., 1100 Wilson Blvd., Arlington, VA 22234.

Studio: Television Plaza, 1000 Market St., St. Louis, MO 63101.

Malling Address: 1000 Market St., Television Plaza, St. Louls, MO 63101.

Phone: 314-421-5055. Fax: 314-444-5263.

E-mail: mtamme@ksdk.gannett.com

Web Site: http://www.ksdk.com

Technical Facilitles: Channel No. 5 (76-82 MHz). Authorized power: 100-kw visual, 20-kw aural. Antenna: 1073-ft above av. terrain, 1086-ft. above ground, 1585-ft. above sea level.

Latitude 38° 34' 05" Longitude 90° 19' 55"

Transmitter: 6871 Heege Rd., Shrewsbury.

Digital Facilities: Channel No. 35 (596-602 MHz). Power: 1000-kw max, vlsual. Antenna: 1112-ft above av. terraln, 1129-ft. above ground, 1627-ft. above sea level.

Latitude 38° 34' 05" Longitude 90° 19' 55"

FCC Digital File Number: BPCDT-20000501ACD. Granted: March 26, 2001.

Note: Latitude and longitude coordinates shown are based on the North American Datum of 1927 (NAD 27) as currently required by the Mass Media Bureau of the FCC.

Multichannel TV Sound: Stereo only.

Satellite Earth Stations: Transmitter Toshiba; RCA, 3.7-meter Ku-band; Microdyne, 3.7-meter Ku-band; Comtech, 5-meter C-band; Anixter-Mark, 5-meter C-band; Harris, 6.1-meter Ku-band; Standard Components, Microdyne, Comtech receivers.

SNG Mobile Dish: BAF/Andrew, 2.3-meter Ku-band.

News Services: UPI, NBC News Channel, AP.

Ownership: Gannett Broadcasting Group (Group Owner).

Began Operation: February 8, 1947. Sale to Multimedia by Pulitzer Publishing approved by FCC February 17, 1983 (Television Digest, Vol. 21:12; 22:1; 23:8). Transfer to Gannett Broadcasting Group approved by FCC November 30, 1995 (Vol. 35:25, 31).

Represented (sales): Blair Television,

Represented (legal): Dow, Lohnes & Albertson PLLC.

Represented (engineering): Denny & Associates PC.

Personnel:

Lynn Beall, President & General Manager.

Mike Meara, Vice President & General Sales Manager.

Jeff Winget, Marketing & Promotion Director.

Andrea Fellin, Research Director.

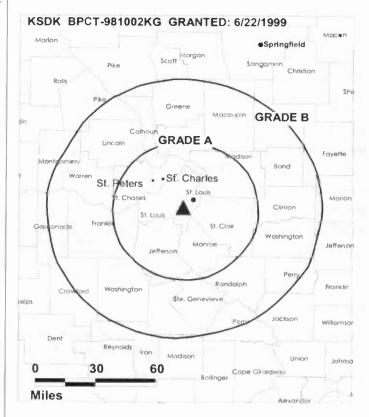
Ruth McGinthy, Traffic Manager.

Michelle Shockley, Community Relations Manager.

Alisha Elsner, Local Sales Manager.

Mike Fuhrman, National Sales Manager.

Mike Shipley, News Director.



© 2005 Warren Communications News

Mike Tamme, Engineering Director

Julie Heskett, Business Manager.

Rebecca Rahm, Program Director.

Rates: On request.

City of License: St. Louis, Station DMA: St. Louis, MO. Rank: 21.

Circulation © 2004 Nielsen. Coverage based on Nielsen study.

GrandTotal	Cable	Non-cable	Total
	TV Households	TV Households	TV Households
Estimated Station Totals * Average Weekly Circulation (2004) Average Daily Circulation (2004)	692,290 529,354	594,480 451,508	1,286,770 980,862 595,284
Station OMA Total	Cable	Non-cable	Total
	TV Households	TV Households	TV Households
Estimated Station Totals * Average Weekly Circulation (2004) Average Daily Circulation (2004)	615,320 503,581	540,510 441,347	1,155,830 944,928 579,667
Other DMA Total	Cable	Non-cable	Total
	TV Households	TV Households	TV Households
Estimated Station Totals * Average Weekly Circulation (2004) Average Daily Circulation (2004)	76,970 25,773	53,970 10,161	130,940 35,934 15,617

^{*}Estimated station totals are sums of the Nielsen TV and Cable TV household estimates for each county in which the station registers viewing of more than 5% as per the Nielsen Survey Methods.

KSDK-DT

Ch. 35

Network Service: NBC.

Licensee: Multimedia KSDK Inc., 1000 Market St., Television Plaza, St. Louis, MO

63101.

Studio: 1000 Market St., St. Louis, MO 63101.

Mailing Address: 1000 Market St., Television Plaza, St. Louis, MO 63101.

Phone: 314-421-5055. Fax: 314-444-5263.

E-mail: mtamme@ksdk.gannett.com Web Site: http://www.ksee24.com

Technical Facilities: Channel No. 35 (596-602 MHz). Authorized power: 1000-kw max, visual. Antenna: 1112-ft above av. terrain, 1129-ft. above ground, 1627-ft.

above sea level.

Latitude 38° 34' Longitude 90° 19'

Transmitter: 6871 Heege Rd., Shrewsbury.

Note: Latitude and longitude coordinates shown are based on the North American Datum of 1927 (NAD 27) as currently required by the Mass Media Bureau of the FCC.

Ownership: Gannett Broadcasting Group (Group Owner).

Began Operation: November 1, 1999. High Definition.

Represented (sales): Blair Television.

Represented (legal): Wiley, Rein & Fielding.

Personnel:

Lynn Beall, General Manager.

Mike Meara, Vice President & General Sales Manager.

Jeff Winget, Marketing & Promotion Director.

Andrea Fellin, Research Director.

Ruth McGinthy, Traffic Manager.

Michelle Shockley, Community Relations Manager.

Alisha Elsner, Local Sales Manager.

Mike Fuhrman, National Sales Manager.

Mike Shipley, News Director.

Mike Tamme, Engineering Director.

Julie Heskett, Business Manager.

Rebecca Rahm, Program Director.

City of License: St. Louis. Station DMA: St. Louis, MO. Rank: 21.

KTVI Ch. 2

Network Service: FOX.

Licensee: KTVI License Inc., 3200 Windy HIII Rd., Sulte 1100 W, Marietta, GA 30067.

Studio: 5915 Berthold Ave., St. Louis, MO 63110.

Mailing Address: 5915 Berthold Ave., St. Louis, MO 63110.

Phone: 314-647-2222. Fax: 314-644-7419.

E-mail: ktviweb@fox.com

Web Site: http://www.fox2ktvi.com

Technical Facilities: Channel No. 2 (54-60 MHz). Authorized power: 100-kw visual, 20-kw aural. Antenna: 1085-ft above av. terrain, 1049-ft. above ground, 1649-ft. above sea level.

300 10101,

Latitude Longitude

38°

32'

07" 23"

Holds CP for change to 1089-ft above av. terrain, 1014-ft, above ground, 1614-ft. above sea level; BPCT-20010726ABO.

Transmitter: 10001 Emil Ave., Sappington.

Digital Facilities: Channel No. 43 (644-650 MHz). Power: 834-kw max. visual. Antenna: 1106-ft above av. terrain, 1027-ft. above ground, 1627-ft. above sea level.

Latitude Longitude

38°

321

07" 23"

FCC Digital File Number: BPCDT-980601KG. Granted: July 08, 1998.

Note: Latitude and longitude coordinates shown are based on the North American Datum of 1927 (NAD 27) as currently required by the Mass Media Bureau of the FCC.

Satellite Earth Stations: Transmitter Harris; Microdyne, 3.7-meter Ku-band; Vertex, 4.5-meter KC-band; Andrew, 4.5-meter C-band; DH Satellite, 5-meter KC-band; Andrew, 7.3-meter C-band; Standard Communications, M/A-Com, Avantek receivers.

SNG Mobile Dish: Midwest Vertex, 2.6-meter Ku-band.

News Services: UPI, AP.

Ownership: Fox Television Stations Inc. (Group Owner).

Began Operation: August 10, 1953. Station started as WTVI, Ch. 54, Belleville, IL-St. Louis; on April 9, 1955 shifted facilities to Ch. 36 acquired from off-air KSTM-TV (Television Digest, Vol. 11:16). March 20, 1957, left air temporarily for changeover to Ch. 2; resumed operation April 15, 1957 (Vol. 14:6, 12). Sale of 74% by Harry Tenenbaum, Paul E. Peltason & associates to Newhouse Broadcasting, increasing its holdings to 100%, approved by FCC June 10, 1964. Sale to Times Mirror Co. by Newhouse Broadcasting approved by FCC March 7, 1980 (Vol. 18:50, 19:19). Sale to Argyle Television by Times Mirror Co. approved by FCC May 13, 1993 (Vol. 33:13, 14). Sale to New World Communications by Argyle Television approved by FCC March 31, 1995. Sale to present owner by New World Communications approved by FCC November 7, 1996.

Represented (sales): Fox Television Sales.

Represented (legal): Lewis, Rice & Fingersh.

Personnel:

Spencer Koch, Vice President & General Manager,

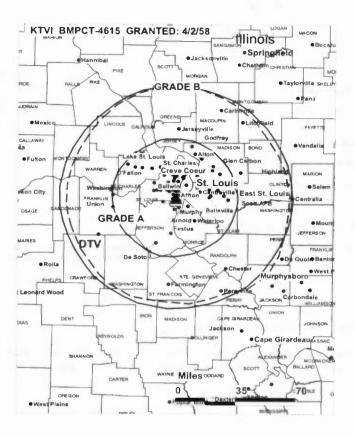
Kathy T. Hansen, Promotion Manager & Creative Services Director.

Jane Beckman, Production Manager.

Jan Pendelton, Traffic Manager.

Kurt Krueger, General Sales Manager.

Steve Mills, Local Sales Manager.



© 2005 Warren Communications News

Cindy Rosen, National Sales Manager.

Brad Remington, News Director.

Ernie Dachel, Vice President & Engineering Director.

Jay Gill, Chief Engineer.

Elaine Claspill, Program Director.

Rates: On request.

City of License: St. Louis. Station DMA: St. Louis, MO. Rank: 21.

Circulation © 2004 Nielsen. Coverage based on Nielsen study

GrandTotal	Cable	Non-cable	Total
	TV Households	TV Households	TV Households
Estimated Station Totals * Average Weekly Circulation (2004) Average Daily Circulation (2004)	651,360 443,604	595,180 382,887	1,246,540 826,491 386,760
Station DMA Total	Cable	Non-cable	Total
	TV Households	TV Households	TV Households
Estimated Station Totals * Average Weekly Circulation (2004) Average Daily Circulation (2004)	613,820 429,673	540,510 374,978	1,154,330 804,651 379,063
Other DMA Total	Cable	Non-cable	Total
	TV Households	TV Households	TV Households
Estimated Station Totals * Average Weekly Circulation (2004) Average Daily Circulation (2004)	37,540 13,931	54,670 7,909	92,210 21,840 7,697

^{*}Estimated station totals are sums of the Nielsen TV and Cable TV household estimates for each county in which the station registers viewing of more than 5% as per the Nielsen Survey Methods.

KTVI-DT Ch. 43

Network Service: FOX.

Licensee: KTVI License Inc., 5151 Wisconsin Ave. NW, c/o Molly Pauker, Washington, DC 20016.

00 20010

Studio: 5915 Berthold Ave., St. Louis, MO 63110.

Mailing Address: 5915 Berthold Ave., St. Louls, MO 63110.

Phone: 314-647-2222. Fax: 314-644-7409.

E-mail: ktviweb@fox.com

Web Site: http://www.fox2ktvi.com

Technical Facilities: Channel No. 43 (644-650 MHz), Authorized power: 834-kw max. visual, Antenna: 1106-ft above av. terrain, 1027-ft. above ground, 1627-ft. above

sea level.

Latitude 38° 32' 07' Longitude 90° 22' 23'

Transmitter: 10001 Emil Ave., Sappington.

Note: Latitude and longitude coordinates shown are based on the North American Datum of 1927 (NAD 27) as currently required by the Mass Media Bureau of the FCC. Ownership: Fox Television Stations Inc. (Group Owner)

Began Operation: November 1, 1999. Standard Definition.

Personnel:

Spencer Koch, General Manager.

Kathy Hansen, Promotion & Creative Services Director.

Jane Beckman, Production Manager.

Jan Pendelton, Traffic Manager.

Jan Pendelton, Traffic Manager.

Kurt Krueger, General Sales Manager.

Steve Mills, Local Sales Manager.

Cindy Rosen, National Sales Manager.

Brad Remington, News Director.

Ernie Dachel, Vice President & Engineering Director.

Jay Gill, Chief Engineer.

Elaine Claspill, Program Director.

City of License: St. Louis. Station DMA: St. Louis, MO. Rank: 21.

WRBU (formerly WHSL) Ch. 46

Network Service: UPN

Licensee: Roberts Broadcasting Co., 1408 N. Kingshighway Blvd., Suite 300, St. Louis, MO 63113

Studio: 1408 N. Kingshighway Blvd., Suite 300, St. Louis, MO 63113.

Mailing Address: 1408 N. Kingshighway Blvd., Suite 300, St. Louis, MO 63113.

Phone: 314-367-4600. Fax: 314-367-0174.

E-mail: rrascr@aol.com

Web Site: http://www.upn46stl.com

Technical Facilities: Channel No. 46 (662-668 MHz). Authorized power: 5000-kw visual, 500-kw aural. Antenna: 1132-ft above av. terrain, 820-ft. above ground, 1719-ft. above sea level.

> Latitude Longitude 900

Holds CP for change to 1433-ft above av. terrain, 1120-ft. above ground, 2020-ft. above sea level; lat. 38° 23' 16", long. 90° 29' 18", BPCT-960716KG.

Transmitter: 4200 Dry Fork Rd., Imperial.

Digital Facilities: Channel No. 47 (668-674 MHz), Power, 109,4-kw max, visual, Antenna: 1043-ft above av. terrain, 764-ft, above ground

> Latitude Longitude

FCC Digital File Number: BPCDT-19991101AHN. Granted: March 06, 2001

Note: Latitude and longitude coordinates shown are based on the North American Datum of 1927 (NAD 27) as currently required by the Mass Media Bureau of the FCC.

Ownership: St. Louis/Denver LLC (Group Owner).

Began Operation: September 11, 1989. Univision Communications Inc. acquired 44% equity interest in Roberts Brothers Broadcasting LLC in 2001. Transfer of voting rights to St. Louis/Denver LLC (Roberts Brothers Broadcasting LLC & TeleFutura/ Univision) approved by FCC February 10, 2003.

Personnel:

Steven C. Roberts, President & General Manager.

Monica Nettles Johnson, General Sales Manager & Promotion Director

Monica Nettles Johnson, General Sales Manager & Program Director

Monica Nettles Johnson, General Sales Manager & Marketing Director,

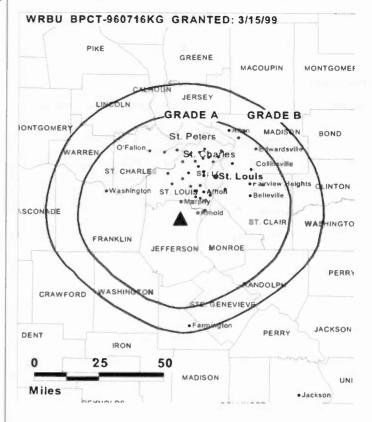
Monica Nettles Johnson, General Sales Manager

Mike Roberts, National Sales Manager

Rodger Martin, Chief Engineer.

Victor Roberts, Business Manager.

Rates: On request



© 2005 Warren Communications News

City of License: East St. Louis. Station DMA: St. Louis. MO. Rank: 21.

Circulation @ 2004 Nielsen. Coverage based on Nielsen study.

GrandTotal	Cable	Non-cable	Total
	TV Households	TV Households	TV Households
Estimated Station Totals * Average Weekly Circulation (2004) Average Daily Circulation (2004)	601,610 122,939	504,070 90,821	1,105,680 213,760 72,791
Station OMA Total	Cable	Non-cable	Total
	TV Households	TV Households	TV Households
Estimated Station Totals * Average Weekly Circulation (2004) Average Dally Circulation (2004)	593,170 121,701	496,430 90,237	1,089,600 211,938 72,611
Other OMA Total	Cable	Non-cable	Total
	TV Households	TV Households	TV Households
Estimated Station Totals * Average Weekly Circulation (2004) Average Daily Circulation (2004)	8,440 1,238	7,640 584	16,080 1,822 180

^{*}Estimated station totals are sums of the Nielsen TV and Cable TV household estimates for each county in which the station registers viewing of more than 5% as per the Nielsen Survey Methods.

St. Louis-East St. Louis Missouri -

WRBU-DT

Ch. 47

Network Service: UPN.

Licensee: Roberts Broadcasting Co., 1408 N. Kingshighway Blvd., Suite 300, St. Louis, MO 63113.

Studio: 1408 N. Kingshighway Blvd., Sulte 300, St. Louis, MO 63113.

Mailing Address: 1408 N. Kingshighway Blvd., Suite 300, St. Louis, MO 63113.

Phone: 314-367-4600. Fax: 314-367-0174.

E-mail: FilandrinosG@upn46stl.com

Web Site: http://www.upn46stl.com

Technical Facilities: Channel No. 47 (668-674 MHz). Authorized power: 109.4-kw max. visual. Antenna: 1043-ft above av. terraln, 764-ft. above ground.

> Latitude Longitude

90°

18" 16'

Note: Latitude and longitude coordinates shown are based on the North American Datum of 1927 (NAD 27) as currently required by the Mass Media Bureau of the FCC.

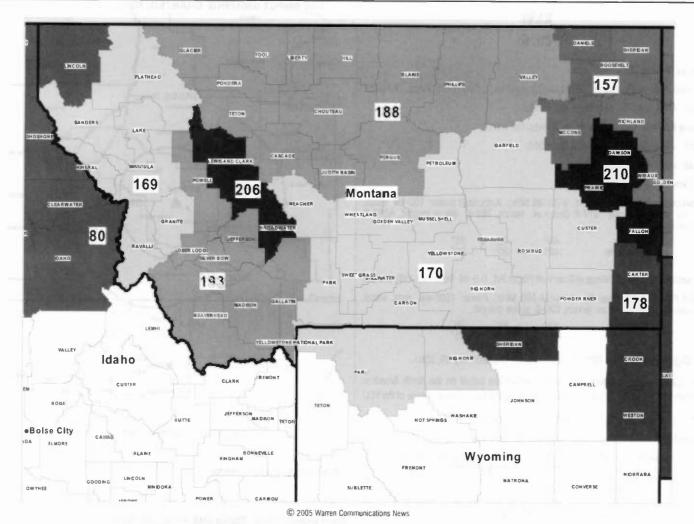
Ownership: St. Louis/Denver LLC (Group Owner).

Began Operation: May 1, 2002.

Personnel:

Steve Roberts, General Manager.

City of License: East St. Louis. Station DMA: St. Louis, MO. Rank: 21.



MARKET	NIELSEN DMA TV HOUSEHOLDS	RANK
Spokane, WA		80
Minot-Bismarck-Dickinson, ND	135,760	157
Missoula, MT		169
Billings, MT	102,370	170
Rapid City, SD	93,220	178
Great Falls, MT	64,650	188
Butte-Bozeman, MT	57,680	193
Helena, MT	25,360	206
Glendive, MT	5,150	210

Montana <u>Digital</u> Station Total	s as of Dec	ember	1, 2004
	VHF	UHF	TOTAL
Commercial Television	2	6	8
Educational Television	0	1	1
	2	7	9

MARKET AREA COMMERCIAL STATIONS

KAYU-DT (30); KAYU-TV (28); KGPX (34); KHQ-DT (15); KHQ-TV (6); KREM-DT (20); KREM-TV (2); KSKN (22); KXLY-DT (13); KXLY-TV (4)

KBMY (17); KFYR-TV (5); KMCY (14); KMOT (10); KNDX (26); KQCD-TV (7); KUMV-TV (8); KXMA-TV (2); KXMB-DT (23); KXMB-TV (12); KXMC-TV (13); KXMD-TV (11); KXND (24)

KCFW-DT (38); KCFW-TV (9); KECI-DT (40); KECI-TV (13); KMMF (17); KPAX-DT (35); KPAX-TV (8); KTMF (23)

KHMT-DT (22); KHMT (4); KSVI-DT (18); KSVI (6); KTVQ (2); KULR-DT (11); KULR-TV (8); KYUS-TV (3)

KCLO-TV (15); KDUH-DT (7); KDUH-TV (4); KEVN-TV (7); KHSD-DT (10); KHSD-TV (11); KIVV-TV (5); KNBN (21); KOTA-DT (2); KOTA-TV (3); KSGW-DT (13); KSGW-TV (12); KSWY (7)

KBAO (13); KBBJ (9); KFBB-DT (8); KFBB-TV (5); KRTV (3); KTGF (16)

KBZK (7); KTVM-DT (33); KTVM (6); KWYB (18); KXLF-TV (4)

KMTF (10); KTVH (12)

KXGN-TV (5)

Montana Analog Station Totals as of December 1, 2004			
	VHF	UHF	TOTAL
Commercial Television	18	4	22
Educational Television	2	0	2
	20	4	24

Montana — Billings

KSVI Ch. 6

Network Service: ABC

Licensee: Nexstar Finance Inc., 909 Lake Carolyn Pkwy., Suite 1450, Irving, TX 75039.

Studio: 445 S. 24th St. W, Billings, MT 59102.

Mailing Address: 445 S. 24th St. W, Billings, MT 59102.

Phone: 406-652-4743. Fax: 406-652-6963.

E-mail: ksvi@ksvi.com

Web Site: http://www.abc6fox4.com

Technical Facilities: Channel No. 6 (82-88 MHz). Authorized power: 100-kw visual, 10-kw aural. Antenna: 817-ft above av. terraln, 361-ft. above ground, 4222-ft. above sea level.

Latitude 45° 48' 26' Longitude 108° 20' 25'

Transmitter: 8-ml. E of Billings at Quarry off Hogan Rd., 0.5-mi. from I-90, Yellowstone.

Digital Facilities: Channel No. 18 (494-500 MHz). Power: 1000-kw max. visual. Antenna: 746-ft above av. terrain, 290-ft, above ground.

Latitude 45° 48' 26' Longitude 108° 20' 25'

FCC Digital File Number: BPCDT-19991029ACI. Granted: May 09, 2001.

Note: Latitude and longitude coordinates shown are based on the North American Datum of 1927 (NAD 27) as currently required by the Mass Media Bureau of the FCC.

LMA: Local marketing agreement with KHMT (F), Hardin-Billings.

Ownership: Nexstar Broadcasting Group Inc. (Group Owner).

Began Operation: January 8, 1993. Sale to Great Trails Broadcasting Corp. by Big Hom Communications Inc. approved by FCC February 4, 1998. Sale by Great Trails Broadcasting Corp. to Midwest Holding Partnership LP (Douglas Wolf), who then sold station to Quorum Broadcast Holdings Inc., consummated December 31, 1998 (Television Digest, Vol. 38:46). Merger of Quorum Broadcast Holdings Inc. into present owner approved by FCC October 30, 2003.

Represented (sales): Millennium Sales & Marketing.

Represented (legal): Drinker Biddle & Reath LLP.

Represented (engineering): Mullaney Engineering Inc.

Personnel:

Scott Bruce, Vice President & General Manager.

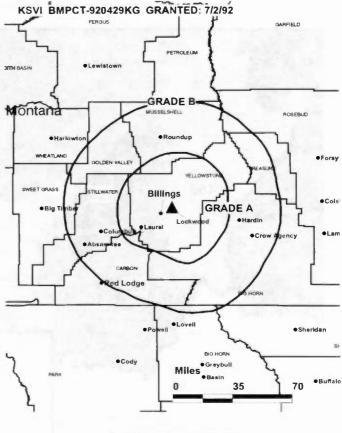
Kris Aschim, Promotion Director.

Tracy Flohr, Production Manager.

Tracy Schott, Traffic Manager.

Ron Walden, Chief Engineer.

Betty Kercher, Business Manager.



© 2005 Warren Communications News

Patricia King, Program Director.

Rates: On request.

City of License: Billings. Station DMA: Billings, MT. Rank: 170.

Circulation © 2004 Nielsen. Coverage based on Nielsen study

GrandTotal	Cable	Non-cable	Total
	TV Households	TV Households	TV Households
Estimated Station Totals * Average Weekly Circulation (2004) Average Daily Circulation (2004)	53,480 29,641	41,770 19,071	95,250 48,712 18,085

Station DMA Total	Cable	Non-cable	Total
	TV Households	TV Households	TV Households
Estimated Station Totals * Average Weekly Circulation (2004) Average Daily Circulation (2004)	53,480 29,641	41,770 19,071	95,250 48,712 18,085

*Estimated station totals are sums of the Nielsen TV and Cable TV household estimates for each county in which the station registers viewing of more than 5% as per the Nielsen Survey Methods.

Montana — Billings

KSVI-DT Ch. 18

Network Service: ABC.

Grantee: Nexstar Finance Inc., 909 Lake Carolyn Pkwy., Suite 1450, Irving, TX 75039.

Studio: 445 S. 24th St. W., Billings, MT 59102.

Mailing Address: 445 S. 24th St. W., Billings, MT 59102.

Phone: 406-652-4743. Fax: 406-652-6963.

E-mail: ksvi@ksvi.com

Web Site: http://www.abc6fox4.com

Technical Facilities: Channel No. 18 (494-500 MHz). Authorized power: 1000-kw

max. visual. Antenna: 746-ft above av. terrain, 290-ft. above ground.

Latitude Longitude 45° 108° 48' 20'

26" 25"

Note: Latitude and longitude coordinates shown are based on the North American Datum of 1927 (NAD 27) as currently required by the Mass Media Bureau of the FCC.

Ownership: Nexstar Broadcasting Group Inc. (Group Owner).

Began Operation: Station operating under Special Temporary Authority; no on-air date

Represented (legal): Drinker Biddle & Reath LLP.

Represented (sales): Millennium Sales & Marketing.

Personnel:

Scott Bruce, Vice President & General Manager.

Kris Aschim, Promotion Director.

Tracy Flohr, Production Manager.

Tracy Schott, Traffic Manager.

Ros Walden, Chief Engineer.

Betty Kercher, Business Manager.

Patricia King, Program Director.

City of License: Billings. Station DMA: Billings, MT. Rank: 170.

KTVQ Ch. 2

Network Service: CBS.

Licensee: KTVQ Communications Inc., 3203 3rd Ave. N, Billings, MT 59101.

Studio: 3203 3rd Ave. N, Billings, MT 59101.

Mailing Address: Box 2557, Billings, MT 59103.

Phone: 406-252-5611. Fax: 406-252-9938.

E-mail: mwallis@ktvq.com Web Site: http://www.ktvq.com

Technical Facilities: Channel No. 2 (54-60 MHz). Authorized power: 100-kw visual, 10.2-kw aural. Antenna: 670-ft above av. terrain, 383-ft. above ground, 4183-ft. above sea level.

Latitude 45° 46' 00.2' Longitude 108° 27' 26.7'

Transmitter: 2-mi. ESE of Billings on Sacrifice Cliff.

Digital Facilities: Channel No. 17 (488-494 MHz). Power: 18.1-kw max. visual. Antenna: 367-ft above av. terrain, 210-ft. above ground.

Latitude 45° 46' 00 Longitude 108° 27' 27

FCC Digital File Number: BPCDT-19991027ADP. Granted: September 25, 2003.

Note: Latitude and longitude coordinates shown are based on the North American Datum of 1927 (NAD 27) as currently required by the Mass Media Bureau of the FCC.

News Services: MTN, CNN Newsource, CBS Newspath, AP.

Ownership: Evening Post Publishing Co. (Group Owner).

Began Operation: November 9, 1953. Sale to SJL Inc. by Garryowen Corp. (J. S. Sample) approved by FCC December 21, 1983. Sale to KTVQ Communications Inc. approved by FCC March 16, 1992, but not consummated. Sale to present owner by SJL Inc. approved by FCC May 20, 1994.

Represented (sales): Petry Television Inc.

Represented (sales): Montana Television Network.

Represented (legal): Dow, Lohnes & Albertson PLLC.

Represented (engineering): Jansky & Bailey.

Personnel

Monty Wallis, President & General Manager.

Dennis Lyle, Promotion Director.

Duane Crants, Production Manager.

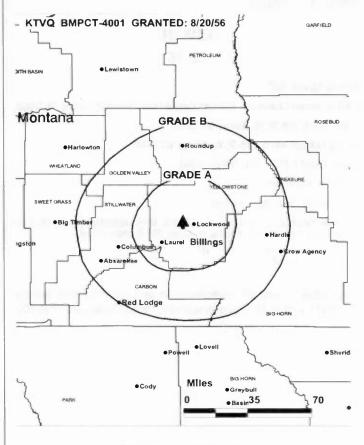
Pam Hofferber, Traffic Manager.

Tim Keating, Assistant & General Sales Manager.

Jon Stepanek, News Director.

John Webber, Chief Engineer.

Glenda Anderson, Business Manager.



© 2005 Warren Communications News

Highest 30 Sec. Rate: \$500.

City of License: Billings. Station DMA: Billings, MT. Rank: 170.

Circulation © 2004 Nielsen. Coverage based on Nielsen study

GrandTotal	Cable	Non-cable	Total
	TV Households	TV Households	TV Households
Estimated Station Totals * Average Weekly Circulation (2004) Average Daily Circulation (2004)	63,470 49,471	46,610 25,330	110,080 74,801 45,005

Station DMA Total	Cable	Non-cable	Total
	TV Households	TV Households	TV Households
Estimated Station Totals * Average Weekly Circulation (2004) Average Daily Circulation (2004)	53,890 42,942	43,180 23,780	97,070 66,722 41,296

Other DMA Total	Cable	Non-cable	Total
	TV Households	TV Households	TV Households
Estimated Station Totals * Average Weekly Circulation (2004) Average Daily Circulation (2004)	9,580 6,529	3,430 1,550	13,010 8,079 3,709

^{*}Estimated station totals are sums of the Nielsen TV and Cable TV household estimates for each county in which the station registers viewing of more than 5% as per the Nielsen Survey Methods.

Montana — Billings

KULR-DT Ch. 11

Network Service: NBC.

Licensee: MMM License II LLC, 900 Laskin Rd., Virginia Beach, VA 23451.

Studio: 2045 Overland Ave., Billings, MT 59106.

Mailing Address: Box 80810, Billings, MT 59108.

Phone: 406-656-8000. Fax: 406-652-8207.

E-mail: jlangeliers@kulr.com Web Site: http://www.kulr8.com

Technical Facilities: Channel No. 11 (198-204 MHz). Authorized power: 6.08-kw

visual. Antenna: 626-ft above av. terrain, 360-ft. above ground.

Latitude Longitude

45° 108° 45'

35"

Note: Latitude and longitude coordinates shown are based on the North American Datum of 1927 (NAD 27) as currently required by the Mass Media Bureau of the FCC.

Ownership: Max Media LLC (Group Owner).

Began Operation: May 6, 2002. Standard Definition.

Represented (legal): Smithwick & Belendluk PC.

Represented (sales): Continental Television Sales.

Personnel:

Bruce Cummings, President & General Manager.

Coleen Lind, Promotion Director.

Nathan Woodard, Production Manager.

Christy Klaunder, Traffic Manager.

John Langeliers, General Sales Manager.

Toni Schneider, Local Sales Manager.

Blaire Martin, News & Public Affairs Director.

Mark Huller, Chief Engineer.

Marcie Hummel, Business Manager.

Linda Shandy, Program Director.

City of License: Billings. Station DMA: Billings, MT. Rank: 170.

KULR-TV Ch. 8

(Operates satellite KYUS, Miles City)

Network Service: NBC

Licensee: MMM License II LLC, 900 Laskin Rd., Virginia Beach, VA 23451

Studio: 2045 Overland Ave., Billings, MT 59102.

Mailing Address: Box 80810, Billings, MT 59108

Phone: 406-656-8000. Fax: 406-652-8207.

E-mail: jlangeliers@kulr.com Web Site: http://www.kulr8.com

Technical Facilities: Channel No. 8 (180-186 MHz). Authorized power: 316-kw visual, 38.9-kw aural. Antenna: 750-ft above av. terrain, 530-ft. above ground, 4249-ft. above sea level.

Sea level.

Latitude Longitude 45° 108°

45' 27'

Transmitter: 2.7-mi. E of Billings

Digital Facilities: Channel No. 11 (198-204 MHz). Power: 6.08-kw visual. Antenna: 626-ft above av. terraln, 360-ft. above ground.

e av. terrain, 500-it. c

Latitude Longitude

45° 108° 45' 27' 35" 14"

35"

13.6

FCC Digital File Number: BMPCDT-20010629ABC. Granted: October 03, 2002.

Note: Latitude and longitude coordinates shown are based on the North American Datum of 1927 (NAD 27) as currently required by the Mass Media Bureau of the FCC.

Satellite Earth Stations: Transmitter RCA; Andrew, 2.4-meter Ku-band; Vertex, 4.5-meter Ku-band; Scientific-Atlanta, 4.6-meter C-band; Harris, 6.1-meter C-band; Scientific-Atlanta, DX Antenna, Andrew receivers.

News Services: NBC News Channel, CNN Newsource, AP.

Ownership: Max Media LLC (Group Owner)

Began Operation: March 15, 1958. Sale to present owner by Wooster Republican Printing Co. approved by FCC June 9, 2004. Sale to Wooster Republican Printing Co. by Harriscope approved by FCC December 12, 1986 (Television Digest, Vol. 26:45). Sale to Harriscope by Crain-Snyder TV (Rex Baker, Arthur Miller & Thor Myhre) approved by FCC March 8, 1967 (Vol. 6:46). Sale to Crain-Snyder Television Inc. by Midland Emplre Broadcasting Co. approved by FCC December 17, 1962 (Vol. 2:52).

Represented (sales): Continental Television Sales

Represented (legal): Smithwick & Belendiuk PC.

Represented (engineering): Hammett & Edison Inc.

Personnel:

Bruce Cummings, President & General Manager.

Coleen Lind, Promotion Director.

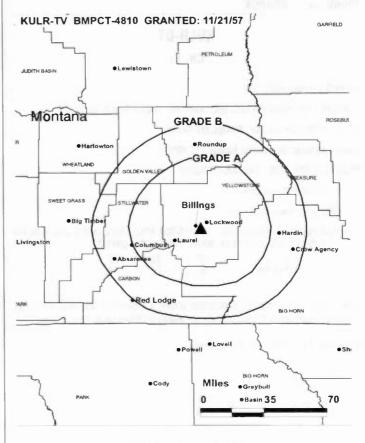
Nathan Woodard, Production Manager.

Christy Klaunder, Traffic Manager.

John Langeliers, General Sales Manager.

Toni Schneider, Local Sales Manager

Blaire Martin, News & Public Affairs Director.



© 2005 Warren Communications News

Mark Huller, Chief Engineer.

Marcie Hummel, Business Manager.

Linda Shandy, Program Director.

Highest 30 Sec. Rate: \$600.

City of License: Billings. Station DMA: Billings, MT. Rank: 170.

Circulation © 2004 Nielsen. Coverage based on Nielsen study

GrandTotal	Cable	Non-cable	Total
	TV Households	TV Households	TV Households
Estimated Station Totals * Average Weekly Circulation (2004) Average Daily Circulation (2004)	63,200 39,655	46,700 23,032	109,900 62,687 33,462

Station OMA Total	Cable	Non-cable	Total
	TV Households	TV Households	TV Households
Estimated Station Totals * Average Weekly Circulation (2004) Average Daily Circulation (2004)	53,890 37,877	43,180 22,739	97,070 60,616 33,028

Other DMA Total	Cable	Non-cable	Total
	TV Households	TV Households	TV Households
Estimated Station Totals * Average Weekly Circulation (2004) Average Daily Circulation (2004)	9,310 1,778	3,520 293	12,830 2,071 434

^{*}Estimated station totals are sums of the Nielsen TV and Cable TV household estimates for each county in which the station registers viewing of more than 5% as per the Nielsen Survey Methods.

KBZK

Ch. 7

Network Service: CBS

Licensee: KCTZ Communications Inc., 134 Columbus St., Charleston, SC 29403.

Studio: 1128 E. Main St., Bozeman, MT 59715.

Mailing Address: 1128 E. Main St., Bozeman, MT 59715

Phone: 406-586-3280. Fax: 406-586-4135

E-mail: misty@kbak.com

Web Site: http://www.kbzk.com

Technical Facilities: Channel No. 7 (174-180 MHz), Authorized power: 44.1-kw visual, 4.41-kw aural. Antenna: 816-ft above av. terrain, 306-ft. above ground, 6916-ft. above sea level.

Latitude 45 40' 24' 02 Longitude 110° 52

Requests CP for change to 43.7-kw visual, 909-ft above av. terrain, 335-ft. above ground, 6945-ft. above sea level; BPCT-20040730AHW.

Holds CP for change to 1122-ft above av. terrain, 305-ft. above ground, 6916-ft. above sea level; BMPCT-880812KF.

Transmitter: 1.75-mi. W of Hwy. 10, 7.7-mi. E of Bozeman.

Digital Facilities: Channel No. 13 (210-216 MHz). Power: 160-kw max. visual, aural. Antenna: 889-ft above av. terrain, 314-ft. above ground, 6925-ft. above sea level.

> Latitude Longitude 110° 52 002

Note: Latitude and longitude coordinates shown are based on the North American Datum of 1927 (NAD 27) as currently required by the Mass Media Bureau of the FCC.

News Service: AP.

Ownership: Evening Post Publishing Co. (Group Owner)

Began Operation: September 1, 1987

Represented (sales): Seltel Inc.

Personnel:

Ron Cass, Regional Manager.

Tim Gazy, Station & General Sales Manager

Tim Gazy, General Sales Manager.

Chet Layman, News Director

Judy Kingma, Program Director.

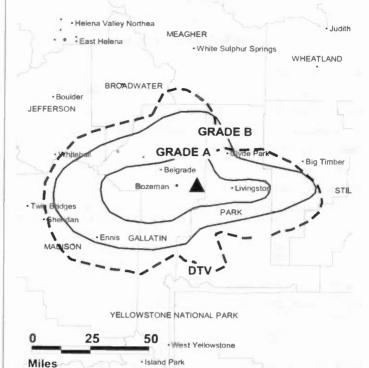
Mike Lease, Chief-Engineer.

Frank Palazzi, Production Manager.

Highest 30 Sec. Rate: \$150.

City of License: Bozeman, Station DMA: Butte-Bozeman, MT. Rank: 193,

KBZK BPCT-880812KFE GRANTED: 9/5/91



© 2005 Warren Communications News

Circulation © 2004 Nielsen. Coverage based on Nielsen study.

GrandTotal	Cable TV Households	Non-cable TV Households	Total TV Households
Estimated Station Totals * Average Weekly Circulation (2004) Average Daily Circulation (2004)	13,600 9,152	14,200 6,347	27,800 15,4 9 9 7,795

Station OMA Total	Cable	Non-cable	Total
	TV Households	TV Households	TV Households
Estimated Station Totals * Average Weekly Circulation (2004) Average Daily Circulation (2004)	13,110 9,125	14,200 6,347	27,310 15,472 7,783

Other DMA Total	Cable	Non-cable	Total
	TV Households	TV Households	TV Households
Estimated Statlon Totals * Average Weekly Circulation (2004) Average Daily Circulation (2004)	490 27	0	490 27 12

*Estimated station totals are sums of the Nielsen TV and Cable TV household estimates for each county in which the station registers viewing of more than 5% as per the Nielsen Survey Methods

KTVM Ch. 6 (Satellite of KECI, Missoula)

Network Service: NBC

Licensee: BlueStone License Holdings Inc., 8802 Shannon Way, Wichita, KS 67206.

Studio: 750 Dewey Blvd., Suite 1, Butte, MT 59701.

Mailing Address: 201 S. Wallace, Suite A5, Bozeman, MT 59715.

Phone: 406-586-0296. Fax: 406-586-0554.

E-mail: news@ktvm.com

Web Site: http://www.nbcmontanacom

Technical Facilities: Channel No. 6 (82-88 MHz). Authorized power: 100-kw visual, 12.5-kw aural. Antenna: 1936-ft above av. terrain, 213-ft. above ground, 8458-ft. above sea level.

Latitude 46° 00' 27 Longitude 112° 26' 30

Transmitter: On mountain peak, 2.6-mi. E of Butte.

Digital Facilitles: Channel No. 33 (584-590 MHz). Power: 300-kw max. visual. Antenna: 1811-ft above av. terrain, 50-ft. above ground.

Latitude 46° 00' 27" Longitude 112° 26' 30"

FCC Digital File Number: BMPCDT-20010723AAI. Granted: August 24, 2001.

Note: Latitude and longitude coordinates shown are based on the North American Datum of 1927 (NAD 27) as currently required by the Mass Media Bureau of the FCC.

Multichannel TV Sound: Stereo only.

Satellite Earth Station: Transmitter RCA; Andrew, 2.8-meter Ku-band.

News Services: NBC News Channel, AP.

Ownership: BlueStone TV Holdings Inc. (Group Owner).

Began Operation: May 15, 1970. Sale to present owner by Lamco Communications Inc. approved by FCC April 29, 2004. Sale to Lamco Communications Inc. by Precht Communications Inc. approved by FCC April 29, 1998.

Represented (sales): Katz Television.

Represented (legal): Hogan & Hartson LLP.

Represented (engineering): Cohen, Dippell & Everist PC.

Personnel:

Keith Sommer, General Manager.

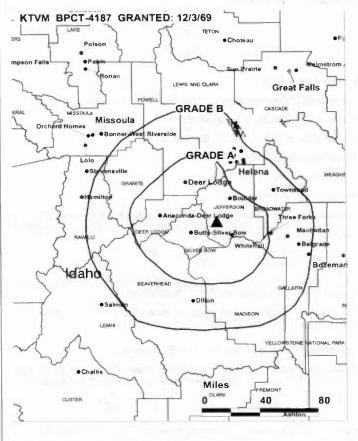
Sherry Kay, Traffic Manager.

Steve Fetveit, Station, General Sales & Production Manager.

Jim Harmon, News Director.

Billy Ward, Chief Engineer.

Jean Zosel, Program Director.



© 2005 Warren Communications News

Rates: On request.

City of License: Butte. Station DMA: Butte-Bozeman, MT. Rank: 193.

Circulation © 2004 Nielsen. Coverage based on Nielsen study

Cable TV Households	Non-cable TV Households	Total TV Households
29,720 20,347	28,080 10,664	57,800 31,011 15,859
	TV Households 29,720	TV Households TV Households 29,720 28,080

Station OMA Total	Cable	Non-cable	Total
	TV Households	TV Households	TV Households
Estimated Station Totals * Average Weekly Circulation (2004) Average Daily Circulation (2004)	29,230 20,320	28,080 10,664	57,310 30,984 15,851

Other OMA Total	Cable TV Households	Non-cable TV Households	Total TV Households
Estimated Station Totals *	490	0	490
Average Weekly Circulation (2004)	27	0	27
Average Weekly Circulation (2004) Average Daily Circulation (2004)			8

^{*}Estimated station totals are sums of the Nielsen TV and Cable TV household estimates for each county in which the station registers viewing of more than 5% as per the Nielsen Survey Methods.

KTVM-DT

Ch. 33

Network Service: NBC.

Licensee: BlueStone License Holdings Inc., 8802 Shannon Way, Wichita, KS 67206.

Studio: 750 Dewey Blvd., Suite 1, Butte, MT 59701.

Mailing Address: 201 S. Wallace, Suite A5, Bozeman, MT 59715.

Phone: 406-586-0296. Fax: 406-586-0554.

E-mail: news@ktvm.com

Web Site: http://www.nbcmontana.com

Technical Facilities: Channel No. 33 (584-590 MHz). Authorized power: 300-kw max.

visual. Antenna: 1811-ft above av. terrain, 50-ft. above ground.

Latitude Longitude 46°

00' 26' 27" 30"

Note: Latitude and longitude coordinates shown are based on the North American Datum of 1927 (NAD 27) as currently required by the Mass Media Bureau of the FCC.

Ownership: BlueStone TV Holdings Inc. (Group Owner).

Began Operation: February 28, 2002. Standard Definition. Operating under Special Temporary Authority at 6.19-kw max. visual. Standard Definition.

Represented (legal): Hogan & Hartson LLP.

Represented (sales): Katz Television.

Personnel:

Keith Sommer, General Manager.

Sherry Kay, Traffic Manager.

Steve Fetveit, Station, General Sales & Production Manager.

Jim Harmon, News Director.

Billy Ward, Chief Engineer.

Jean Zosel, Program Director.

City of License: Butte. Station DMA: Butte-Bozeman, MT. Rank: 193.

KWYB Ch. 18

Network Service: ABC.

Licensee: MMM License LLC, 900 Laskin Rd., Virginia Beach, VA 23451.

Studio: 505 W. Park, Butte, MT 59701.

Malling Address: 505 W. Park, Butte, MT 59701.

Phone: 406-782-7185; 406-542-8900. Fax: 406-723-9269.

E-mail: jay@kwyb.com

Web Site: http://www.kwyb.com

Technical Facilities: Channel No. 18 (494-500 MHz), Authorized power; 2690-kw max. visual, 262-kw aural. Antenna: 1919-ft above av. terrain, 262-ft. above ground, 8442-ft. above sea level.

Latitude 46° 00' 24" Longitude 112° 26' 30"

Holds CP for change to 1774.4-kw max. vlsual; transmitter to 0.3-mi. E of Butte, 500-ft. S of KTVM(TV) tower. BMPCT-970915KE.

Transmitter: 3.1-mi. E of Butte.

Digital Facilities: Channel No. 19 (500-506 MHz). Power: 125-kw max. visual. Antenna: 8441-ft above av. terrain, 262-ft. above ground.

Latitude 46° 00' 24 Longitude 112° 26' 33

FCC Digital File Number: BPCDT-19991101AJX. Granted: June 14, 2002.

Note: Latitude and longitude coordinates shown are based on the North American Datum of 1927 (NAD 27) as currently required by the Mass Media Bureau of the FCC.

Ownership: Max Media LLC (Group Owner).

Began Operation: September 27, 1996. Sale to present owner by Continental Television Network Inc. approved by FCC February 5, 2001.

Represented (sales): Blair Television.

Represented (legal): Reddy, Begley & McCormick.

Represented (engineering): Peter V. Gureckis & Associates.

Personnel:

Linda Tracey, Promotion Manager.

Chip Njaa, Production Manager.

LeRay Babb, Traffic Manager.

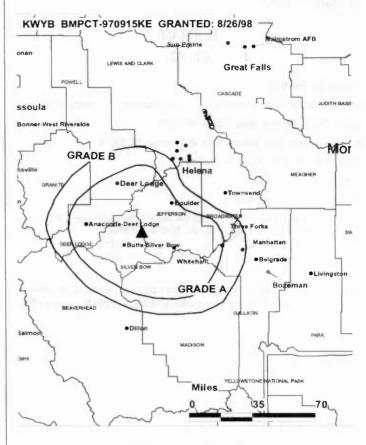
Jay Trinder, Station Manager.

Roy Lee, Sales Manager.

Melissa Mooney, National Sales Manager.

Linda Gray, President.

Mike Warner, Director of Engineering.



© 2005 Warren Communications News

Clay Meissner, Business Manager.

Linda Julius, Program Director.

Highest 30 Sec. Rate: \$450.

City of License: Butte. Station DMA: Butte-Bozeman, MT. Rank: 193.

Circulation © 2004 Nielsen. Coverage based on Nielsen study.

GrandTotal	Cable	Non-cable	Total
	TV Households	TV Households	TV Households
Estimated Station Totals * Average Weekly Circulation (2004) Average Daily Circulation (2004)	26,090 14,146	25,290 3,873	51,380 18,019 6,984

Station OMA Total	Cable TV Households	Non-cable TV Households	Total TV Households
Estimated Station Totals * Average Weekly Circulation (2004) Average Daily Circulation (2004)	26,090 14,146	25,290 3,873	51,380 18,019 6,984

^{*}Estimated station totals are sums of the Nielsen TV and Cable TV household estimates for each county in which the station registers viewing of more than 5% as per the Nielsen Survey Methods.

KXLF-TV Ch. 4

Network Service: CBS.

Licensee: KXLF Communications Inc., Box 3500, Butte, MT 59702.

Studio: 1003 S. Montana St., Butte, MT 59701.

Mailing Address: 1003 S. Montana St., Butte, MT 59701.

Phone: 406-496-8400. Fax: 406-782-8906.

E-mail: kxtf@kxlf.com

Web Site: http://www.kxlf.com

Technical Facilities: Channel No. 4 (66-72 MHz). Authorized power: 100-kw visual, 20-kw aural. Antenna: 1892-ft above av. terrain, 199-ft. above ground, 8450-ft.

above sea level.

Latitude 46° 00' 27" Longltude 112° 26' 30"

Transmitter: 3-mi. E of Butte on XL Heights.

Digital Facilities: Channel No. 15 (476-482 MHz). Power: 22.2-kw max. visual. Antenna: 1772-ft above av. terrain, 80-ft. above ground.

Latitude 46° 00'

Longitude 112° 26'

FCC Digital File Number: BPCDT-19991029AHG. Granted: January 30, 2004.

Note: Latitude and longitude coordinates shown are based on the North American Datum of 1927 (NAD 27) as currently required by the Mass Media Bureau of the FCC.

Multichannel TV Sound: Separate audio program.

Satellite Earth Stations: Transmitter Harris; RCA, Ku-band; Harris, 6.1-meter, Harris receivers.

Tiding Todolvois.

News Services: Montana TV Network News, AP.

Ownership: Evening Post Publishing Co. (Group Owner).

Began Operation: August 14, 1953. Sale to present owner by SJL Inc. approved by FCC October 31, 1986. Sale to SJL Inc. by Garryowen Corp. (J. S. Sample) approved by FCC December 23, 1983. Sale to Garryowen by Ed Craney approved by FCC January 18, 1961 (Television Digest, Vol. 16:42; 17:4).

Represented (legal): Dow, Lohnes & Albertson PLLC

Personnel:

Pat Cooney, President & General Manager.

Pam Chittenben, Promotion Director.

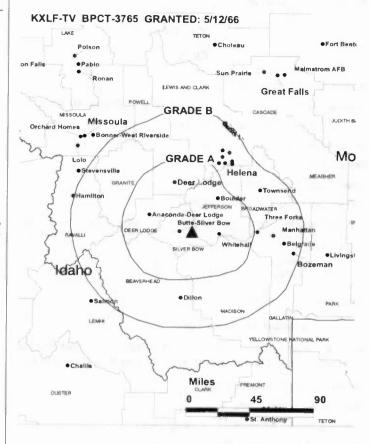
Lynn Hopewell, Operations Manager.

Phil Konechy, News Director.

Ron Schlosser, Chief Engineer.

Heidi LePalm, Business Manager.

Highest 30 Sec. Rate: \$325



© 2005 Warren Communications News

City of License: Butte. Station DMA: Butte-Bozeman, MT. Rank: 193.

Circulation © 2004 Nielsen, Coverage based on Nielsen study.

Average Daily Circulation (2004)

GrandTotal	Cable	Non-cable	Total
	TV Households	TV Households	TV Households
Estimated Station Totals * Average Weekly Circulation (2004) Average Daily Circulation (2004)	16,610 13,590	42,570 8,455	59,180 22,045 14,128
Station DMA Total	Cable	Non-cable	Total
	TV Households	TV Households	TV Households
Estimated Station Totals * Average Weekly Circulation (2004) Average Daily Circulation (2004)	16,120 13,271	28,080 7,163	44,200 20,434 13,466
Other DMA Total	Cable	Non-cable	Total
	TV Households	TV Households	TV Households
Estimated Station Totals * Average Weekly Circulation (2004)	490	14,490	14,980
	319	1,292	1,611

^{*}Estimated station totals are sums of the Nielsen TV and Cable TV household estimates for each county in which the station registers viewing of more than 5% as per the Nielsen Survey Methods.

KXGN-TV Ch. 5

Network Service: NBC, FOX, CBS.

Licensee: Glendive Broadcasting Corp., 210 S. Douglas St., Glendive, MT 59330.

Studio: 210 S. Douglas St., Glendive, MT 59330.

Malling Address: 210 S. Douglas St., Glendive, MT 59330.

Phone: 406-377-3377. Fax: 406-365-2181. E-mail: studios@glendivebroadcasting.com Web Site: http://www.glendlvebroadcasting.com

Technical Facilities: Channel No. 5 (76-82 MHz). Authorized power: 14.8-kw visual, 2.95-kw aural. Antenna: 513-ft above av. terrain, 158-ft. above ground, 2818-ft. above sea level.

Latitude 104° Longitude

Transmitter: 4-mi. SE of city.

FCC Digital File Number: Ch. 15. (pending).

Note: Latitude and longitude coordinates shown are based on the North American Datum of 1927 (NAD 27) as currently required by the Mass Media Bureau of the FCC.

AM Affiliate: KXGN, 1-kw, 1400 kHz, News Service: National Weather Service.

Ownership: Glendive Broadcasting Corp. (Group Owner).

Began Dperation: November 1, 1957.

Represented (sales): Millennium Sales & Marketing Represented (engineering): Mullaney Engineering Inc.

Personnel:

Paul Sturlaugson, General Manager.

Wayne Harbig, Production Director.

Nikki Mannon, Traffic Manager.

Jill Page, Office Manager.

Jon Arneson, Sales Manager.

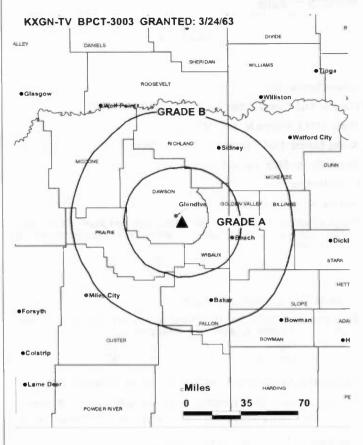
Ed Agre, News Director.

Mike Huseby, Chief Engineer.

Laurie Harbig, Program & Promotion Director.

Highest 30 Sec. Rate: \$150.

City of License: Glendive. Station DMA: Glendive, MT. Rank: 210.



© 2005 Warren Communications News

Circulation © 2004 Nielsen, Coverage based on Nielsen study

GrandTotal	Cable	Non-cable	Total
	TV Households	TV Households	TV Households
Estimated Station Totals * Average Weekly Circulation (2004) Average Daily Circulation (2004)	7,650 3,850	5,020 732	12,670 4,582 2,395

Station OMA Total	Cable	Non-cable	Total
	TV Households	TV Households	TV Households
Estimated Station Totals * Average Weekly Circulation (2004) Average Daily Circulation (2004)	3,390 2,365	1,590 520	4,980 2,885 1,673

Other OMA Total	Cable	Non-cable	Total
	TV Households	TV Households	TV Households
Estimated Station Totals * Average Weekly Circulation (2004) Average Daily Circulation (2004)	4,260 1,485	3,430 212	7,690 1,697 722

^{*}Estimated station totals are sums of the Nielsen TV and Cable TV household estimates for each county in which the station registers viewing of more than 5% as per the Nielsen Survey Methods.

KFBB-DT

Ch. 8

Network Service: ABC

Licensee: KFBB LLC, Hwy. 87 N, Box 1139, Great Falls, MT 59403.

Studio: 3200 Old Havre Hwy., Black Eagle, MT 59414.

Mailing Address: Box 1139, Great Falls, MT 59403.

Phone: 406-453-4377. Fax: 406-727-9703.

E-mail: kfbb@kfbb.com

Web Site: http://www.kfbb.com

Technical Facilities: Channel No. 8 (180-186 MHz). Authorized power: 3.39-kw max.

visual. Antenna: 479-ft above av. terrain, 400-ft. above ground.

Latitude Longitude

47°

32'

08.2" 02.1"

Note: Latitude and longitude coordinates shown are based on the North American Datum of 1927 (NAD 27) as currently required by the Mass Media Bureau of the FCC.

Ownership: Wooster Republican Printing Co. (Group Owner).

Began Operation: March 25, 2002. Standard Definition.

Represented (engineering): Hammett & Edison Inc.

Represented (legal): Baker & Hostetler LLP.

Represented (sales): Continental Television Sales.

Personnel:

Susan Johnson, General Manager.

Marty Wilcox, Promotion Director.

Andy Ashcraft, Production Manager.

Kim Flood, Traffic Manager.

Sue Johnson, General Sales Manager.

Karen Venetz, Local Sales Manager.

Brenda Paynter, News Director.

John Brady, Chief Engineer.

Debble Britzius, Business Manager.

Christy Baldry, Programming Director.

City of License: Great Falls. Station DMA: Great Falls, MT. Rank: 188.

KFBB-TV Ch. 5

Network Service: ABC.

Licensee: KFBB LLC, Hwy. 87 N, Box 1139, Great Falls, MT 59403.

Studio: 3200 Old Havre Hwy., Black Eagle, MT 59414.

Mailing Address: Box 1139, Great Falls, MT 59403.

Phone: 406-453-4377. Fax: 406-727-9703.

E-mail: kfbb@kfbb.com

Web Site: http://www.kfbb.com

Technical Facilities: Channel No. 5 (76-82 MHz). Authorized power: 100-kw visual, 20-kw aural, Antenna: 590-ft above av. terrain, 540-ft. above ground, 4310-ft. above sea level.

Latitude 47° 32' 08' Longitude 111° 17' 02'

Transmitter: U.S. Hwy. 87, 1-mi. N of Missouri River, Great Falls.

Digital Facilities: Channel No. 8 (180-186 MHz). Power: 3.39-kw max. vlsual Antenna: 479-ft above av. terrain, 400-ft. above ground.

Latitude 47° 32' 08.2' Longitude 111° 17' 02.1'

FCC Digital File Number: BPCDT-20010905AAC, Granted: March 14, 2002.

Note: Latitude and longitude coordinates shown are based on the North American Datum of 1927 (NAD 27) as currently required by the Mass Media Bureau of the FCC.

Satellite Earth Statlons: Transmitter Harris; Vertex, 4.5-meter Ku-band; Andrew, 4.5-meter; Microdyne, 7-meter; M/A-Com, Avantek, Microdyne receivers.

News Services: National Weather Service, ABC NewsOne, AP. Ownership: Wooster Republican Printing Co. (Group Owner).

Began Operation: March 21, 1954. Sale to Max Media LLC approved by FCC October 22, 2004, but not yet consummated. Sale to present owner by Advance Corp. approved by FCC April 26, 1982 (Television Digest, Vol. 22:8). Sale to Advance by Harriscope Broadcasting Corp. approved by FCC April 21, 1977. Sale to Harriscope by David E. Bright, Ernest Scanlon & Daniel O'Shea approved by FCC May 23, 1962 (Vol. 2:11, 22). Sale to Bright, Scanlon & O'Shea by Joseph P. Wilkins and assoclates approved by FCC January 27, 1960 (Vol. 16:3, 5).

Represented (sales): Continental Television Sales.

Represented (legal): Baker & Hostetler LLP.

Represented (engineering): Hammett & Edison Inc.

Personnel:

Susan Johnson, General Manager.

Marty Wilcox, Promotion Director.

Andy Ashcraft, Production Manager.

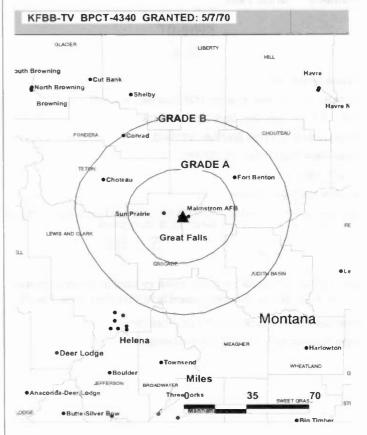
Kim Flood, Traffic Manager.

Sue Johnson, General Sales Manager.

Karen Venetz, Local Sales Manager.

Brenda Paynter, News Director.

Debbie Britzius, Business Manager.



© 2005 Warren Communications News

John Brady, Chief Engineer.

Christy Baldry, Programming Director.

Highest 30 Sec. Rate: \$450.

City of License: Great Falls. Station DMA: Great Falls, MT. Rank: 188.

Circulation © 2004 Nielsen. Coverage based on Nielsen study.

GrandTotal	Cable	Non-cable	Total
	TV Households	TV Households	TV Households
Estimated Station Totals * Average Weekly Circulation (2004) Average Daily Circulation (2004)	37,370 24,766	31,310 13,212	68,680 37,978 17,180

Station DMA Total	Cable	Non-cable	Total
	TV Households	TV Households	TV Households
Estimated Station Totals * Average Weekly Circulation (2004) Average Daily Circulation (2004)	35,350 23,733	27,710 12,965	63,060 36,698 16,774

Other OMA Total	Cable	Non-cable	Total
	TV Households	TV Households	TV Households
Estimated Station Totals * Average Weekly Circulation (2004) Average Daily Circulation (2004)	2,020 1,033	3,600 247	5,620 1,280 406

^{*}Estimated station totals are sums of the Nielsen TV and Cable TV household estimates for each county in which the station registers viewing of more than 5% as per the Nielsen Survey Methods.

KRTV Ch. 3

Network Service: CBS.

Licensee: KRTV Communications Inc., Box 2989, Great Falls, MT 59403.

Studio: 3300 Old Havre Hwy., Black Eagle, MT 59414.

Mailing Address: Box 2989, Great Falls, MT 59403.

Phone: 406-791-5400. Fax: 406-791-5479.

E-mail: bill@krtv.com

Web Site: http://www.krtv.com

Technical Facilities: Channel No. 3 (60-66 MHz). Authorized power: 100-kw visual, 10-kw aural. Antenna: 586-ft above av. terrain, 557-ft. above ground, 4100-ft. above sea level

Latitude 47° 32' 09 Longitude 111° 17' 02

Transmitter: U.S. Hwy. 87, 1-mi. N of Missouri River, Great Falls.

Digital Facilities: Channel No. 7 (174-180 MHz). Power: 160-kw visual, aural. Antenna: 591-ft above av. terrain, 509-ft, above ground, 4052-ft. above sea level.

Latitude 47° 32' 009" Longitude 111° 17' 002"

Note: Latitude and longitude coordinates shown are based on the North American Datum of 1927 (NAD 27) as currently required by the Mass Media Bureau of the FCC.

Multichannel TV Sound: Separate audio progam.

Satellite Earth Stations: Transmitter Harris; Prodelin, 3.2-meter C-band; RCA, 4.5-meter Ku-band; DH Satellite, 5-meter Ku-band; Scientific-Atlanta, M/A-Com, Agile Omni receivers.

News Services: Montana TV Network News, AP.

Ownership: Evening Post Publishing Co. (Group Owner).

Began Operation: October 5, 1958. Sale to present owner by SJL Inc. approved by FCC October 31, 1986. Sale to SJL Inc. by Garryowen Corp. approved by FCC December 21, 1983. Sale to Garryowen by Dan Snyder & associates approved by FCC February 28, 1969. Sale to Dan Snyder & associates by Francis N. & Robert R. Laird approved by FCC October 1, 1958 (Television Digest, Vol. 14:40).

Represented (sales): Petry Television Inc.

Represented (legal): Dow, Lohnes & Albertson PLLC.

Personnel:

William Preston, President & General Manager.

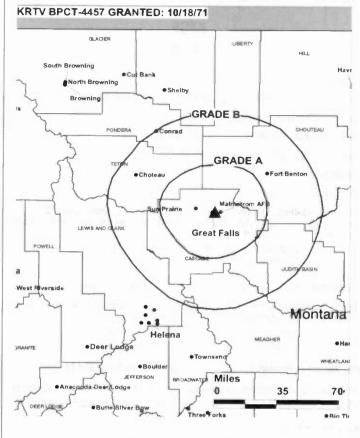
Tim Luinstra, Production Coordinator,

Roxanna Rattray, Traffic Manager, Promotion Director & Program Coordinator.

Art Taft, General & Local Sales Manager.

Julie Klesh, News Director.

Marlowe Rames, Chief Engineer.



© 2005 Warren Communications News

Connie Walter, Business Manager.

Rates: On request.

GrandTotal

City of License: Great Falls. Station DMA: Great Falls, MT. Rank: 188.

Circulation © 2004 Nielsen. Coverage based on Nielsen study

Grand Total	TV Households	TV Households	TV Households
Estimated Station Totals * Average Weekly Circulation (2004) Average Daily Circulation (2004)	35,350 28,868	27,710 14,081	63,060 42,949 27,330
Station DMA Total	Cable	Non-cable	Total
	TV Households	TV Households	TV Households

^{*}Estimated station totals are sums of the Nielsen TV and Cable TV household estimates for each county in which the station registers viewing of more than 5% as per the Nielsen Survey Methods.

KTGF Ch. 16

Network Service: NBC.

Licensee: MMM License LLC, 900 Laskin Rd., Virginia Beach, VA 23451.

Studio: 118 6th St. S, Great Falls, MT 59405.

Mailing Address: 118 6th St. S, Great Falls, MT 59405.

Phone: 406-761-8816. Fax: 406-454-3484.

E-mail: jpmay@ktgf.com

Web Site: http://www.ktgf.com

Technical Facilitles: Channel No. 16 (482-488 MHz). Authorized power: 2030-kw max. visual, 203-kw aural. Antenna: 1046-ft above av. terrain, 769-ft. above ground, 4619-ft. above sea level.

Latitude 47° 36' 26' Longitude 111° 21' 27'

Transmitter: 3.5-mi. W of Bootlegger Trail, 7-mi. N of Missouri River.

Digital Facilities: Channel No. 45 (656-662 MHz). Power: 157-kw max. visual. Antenna: 4557-ft above av. terrain, 708-ft. above ground.

Latitude 47° 36' 26 Longitude 111° 21' 27

FCC Digital File Number: BPCDT-19991101AIO. Granted: September 18, 2001.

Note: Latitude and longitude coordinates shown are based on the North American Datum of 1927 (NAD 27) as currently required by the Mass Media Bureau of the FCC.

Multichannel TV Sound: Stereo only.

Satellite Earth Stations: Transmitter Comark; Scientific-Atlanta, 4-meter Ku-band; Paraclipse, 4-meter C-band; Vertex, 5-meter Ku-band; Microdyne, M/A-Com receivers

News Service: AP.

Ownership: Max Media LLC (Group Owner).

Began Operation: September 21, 1986. Sale to Destiny Communications LLC (Damell Washington) approved by FCC October 22, 2004, but not yet consummated. Sale to The KTGF Trust, Paul T. Luccl, Trustee dismissed by FCC September 20, 2004 at applicant's request. Sale to present owner by Continental Television Network Inc. approved by FCC February 5, 2001.

Represented (sales): Blair Television.

Represented (legal): Reddy, Begley & McCormick LLP.

Represented (engineering): Peter V. Gureckis & Associates.

Personnel:

Jack May, General Manager.

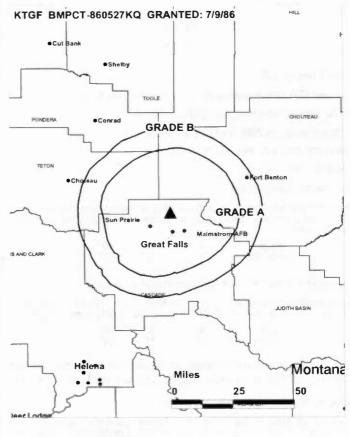
Linda Tracy, Promotion Manager.

Linda Julius, Program Director.

Hayes Delisle, Production Manager.

LeRay Babb, Traffic Manager

Melissa Mooney, National Sales Manager.



© 2005 Warren Communications News

Linda Gray, President.

Martin Hastings, Chief Engineer.

Clay Meissner, Business Manager.

Highest 30 Sec. Rate: \$700.

City of License: Great Falls. Station DMA: Great Falls, MT. Rank: 188.

Circulation © 2004 Nielsen. Coverage based on Nielsen study

GrandTotal	Cable TV Households	Non-cable TV Households	Total TV Households
Estimated Station Totals * Average Weekly Circulation (2004) Average Daily Circulation (2004)	35,350 22,764	22,090 9,521	57,440 32,285 13,936
Station DMA Total	Cable	Non eable	Total

Station DMA Total	Cable	Non-cable	Total
	TV Households	TV Households	TV Households
Estimated Station Totals * Average Weekly Circulation (2004) Average Daily Circulation (2004)	35,350 22,764	22,090 9,521	57,440 32,285 13,936

^{*}Estimated station totals are sums of the Nielsen TV and Cable TV household estimates for each county in which the station registers viewing of more than 5% as per the Nielsen Survey Methods.

KHMT-DT

Ch. 22

Network Service: FOX.

Grantee: Mission Broadcasting Inc., 544 Red Rock Dr., Wadsworth, OH 44281.

Studio: 445 S. 24th St. W, Billings, MT 59102.

Mailing Address: 445 S. 24th St. W, Billings, MT 59102.

Phone: 406-652-7366. Fax: 406-652-6963.

E-mail: khmt@khmt.com

Web Site: http://www.abc6fox4.com

Technical Facilities: Channel No. 22 (518-524 MHz). Authorized power: 1000-kw

max. visual. Antenna: 945-ft above av. terrain, 513-ft. above ground.

Latitude Longitude 45° 108° 44'

08'

Note: Latitude and longitude coordinates shown are based on the North American

Datum of 1927 (NAD 27) as currently required by the Mass Media Bureau of the FCC.

Ownership: Mission Broadcasting Inc. (Group Owner).

Began Operation: Station operating under Special Temporary Authority; no on-air date

Represented (legal): Drinker Biddle & Reath LLP.

Represented (sales): Millennium Sales & Marketing.

Personnel:

Bill Burkhart, General Manager.

Kris Aschim, Promotion Director.

Tracy Schott, Traffic Manager.

Scott Smith, Operations Manager.

Kim White, Local Sales Manager.

Ron Walden, Chief Engineer.

Betty Kercher, Business Manager.

Patricia King, Program Director.

City of License: Hardin. Station DMA: Billings, MT. Rank: 170.

KHMT (formerly KOUS-TV) Ch. 4

Network Service: FOX

Licensee: Mission Broadcasting Inc., 544 Red Rock Dr., Wadsworth, OH 44281

Studio: 445 S. 24th St. W, Billings, MT 59102

Mailing Address: 445 S. 24th St. W, Billings, MT 59102.

Phone: 406-652-7366. Fax: 406-652-6963

E-mail: khmt@khmt.com

Web Site: http://www.abc6fox4.com

Technical Facilities: Channel No. 4 (66-72 MHz). Authorized power: 100-kw visual, 10-kw aural. Antenna: 1060-ft above av. terrain, 628-ft. above ground, 4688-ft.

above sea level.

29' 44 Latitude 459 08 Longitude 1089 19"

Transmitter: Pryor Star Rte., Billings.

Digital Facilities: Channel No. 22 (518-524 MHz), Power: 1000-kw max. visual. Antenna: 945-ft above av. terrain, 513-ft. above ground.

Latitude Longitude 108° 081 181

FCC Digital File Number: BPCDT-19991101AKB. Granted: September 26, 2001.

Note: Latitude and longitude coordinates shown are based on the North American Datum of 1927 (NAD 27) as currently required by the Mass Media Bureau of the FCC.

LMA: Local marketing agreement with KSVI (A), Billings.

Ownership: Mission Broadcasting Inc. (Group Owner)

Began Operation: November 26, 1980. Pro forma assignment to present owner by Kenos Broadcasting II Inc. (David Smith) approved by FCC December 22, 2003. Sale to Kenos Broadcasting II Inc. (David Smith) by VHR Broadcasting Inc. approved by FCC December 17, 2003. Sale to VHR Broadcasting Inc. by Wolf Mountain Broadcasting Inc. approved by FCC November 29, 2001.

Represented (legal): Drinker Biddle & Reath LLP.

Represented (sales): Millennium Sales & Marketing

Personnel:

Bill Burkhart, General Manager.

Kris Aschim, Promotion Director.

Tracy Schott, Traffic Manager.

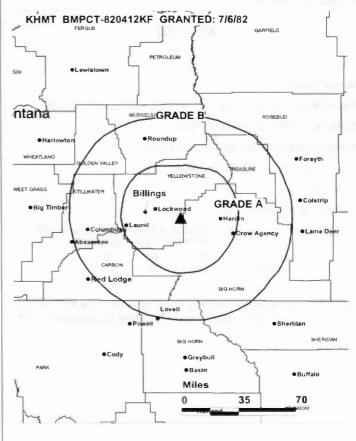
Scott Smith, Operations Manager.

Kim White, Local Sales Manager.

Ron Walden, Chief Engineer.

Betty Kercher, Business Manager.

Patricia King, Program Director.



© 2005 Warren Communications News

Highest 30 Sec. Rate: \$250.

City of License: Hardin. Station DMA: Billings, MT. Rank: 170.

Circulation © 2004 Nielsen. Coverage based on Nielsen study

Cable TV Households	Non-cable TV Households	Total TV Households
52,690 20,767	42,760 12,894	95,450 33,661 11,604
Cable TV Households	Non-cable TV Households	Total TV Households
52,690 20,767	40,300 12,650	92,990 33,417 11,543
Cable TV Households	Non-cable TV Households	Total TV Households
0 0	2,460 244	2,460 244 61
	TV Households 52,690 20,767 Cable TV Households 52,690 20,767 Cable TV Households	TV Households TV Households

^{*}Estimated station totals are sums of the Nielsen TV and Cable TV household estimates for each county in which the station registers viewing of more than 5% as per the Nielsen Survey Method:

KBBJ

Ch. 9

Network Service: NBC.

Licensee: Sunbelt Communications Co., 1500 Foremaster Lane, Las Vegas, NV 89101.

Studio: 100 Lyndale Ave., Suite A. Helena, MT 59604.

Mailing Address: 100 Lyndale Ave., Suite A, Helena, MT 59604.

Phone: 406-457-1212. Fax: 406-442-5106.

E-mail: ktvh@ktvh.com

Technical Facilitles: Channel No. 9 (186-192 MHz). Authorized power: 9-kw visual. Antenna: 1302-ft above av. terrain, 43-ft. above ground, 4852-ft. above sea level.

Latitude Longitude 48° 109° 20'

32" 41"

Note: Latitude and longitude coordinates shown are based on the North American Datum of 1927 (NAD 27) as currently required by the Mass Media Bureau of the FCC.

Ownership: Sunbelt Communications Co. (Group Owner).

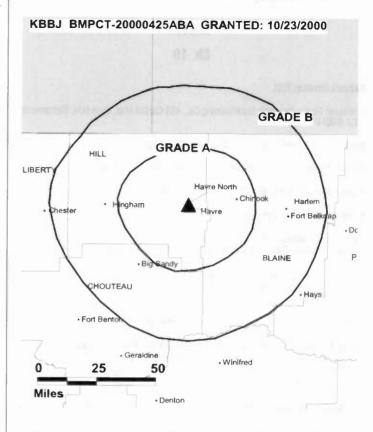
Began Operation: January 2, 2001.

Personnel:

Kathy Ernst, General Manager.

Ken Haynes, Chief Engineer.

City of License: Havre. Station DMA: Great Falls, MT. Rank: 188.



© 2005 Warren Communications News

KMTF Ch. 10

Network Service: PAX.

Licensee: Rocky Mountain Broadcasting Co., 455 Capitol Mall, Suite 604, Sacramento, CA 95814.

Studio: 100 W. Lindale St., Suite B, Helena, MT 59601.

Mailing Address: 100 W. Lindale St., Suite 604, Helena, MT 59601

Phone: 406-457-1010; 457-2753. Fax: 406-442-5106

E-mail: palbertson@ktvh.com

Technical Facilities: Channel No. 10 (192-198 MHz). Authorized power: 217-kw visual. Antenna: 2332-ft above av. terrain, 138-ft. above ground, 7934-ft. above sea level.

> 49 469 Latitude 111° Longitude

Transmitter: Hogback Mountain, 21.2-mi. NE of Helena.

Digital Facilities: Channel No. 29 (560-566 MHz). Power: 100-kw max. visual. Antenna: 2287-ft above av. terrain, 90-ft. above ground.

Latitude

46° 111° Longitude

FCC Digital File Number: BPCDT-19991101AJT. Granted: October 18, 2001.

Note: Latitude and longitude coordinates shown are based on the North American Datum of 1927 (NAD 27) as currently required by the Mass Media Bureau of the FCC.

Ownership: Uhlmann & Latshaw Broadcasting LLC (Group Owner).

Began Operation: August 15, 1998.

Represented (legal): Dow, Lohnes & Albertson PLLC

Represented (engineering): du Treil, Lundin & Rackley Inc.

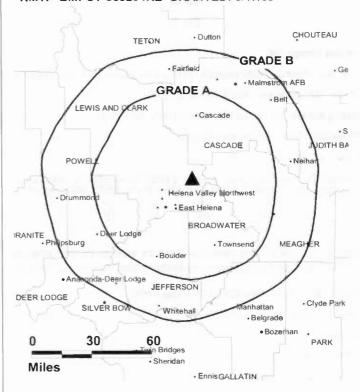
Personnel:

Paul Albertson, Station Manager.

Rates: On request.

City of License: Helena. Station DMA: Helena, MT. Rank: 206.

KMTF BMPCT-980204KE GRANTED: 3/17/99



© 2005 Warren Communications News

Circulation @ 2004 Nielsen. Coverage based on Nielsen study.

GrandTotal	Cable	Non-cable	Total
	TV Households	TV Households	TV Households
Estimated Station Totals * Average Weekly Circulation (2004) Average Daily Circulation (2004)	13,690 2,054	10,730 1,411	24,420 3,465 1,009

Station DMA Total	Cable	Non-cable	Total
	TV Households	TV Households	TV Households
Estimated Statlon Totals * Average Weekly Circulation (2004) Average Daily Circulation (2004)	13,690 2,054	10,730 1,411	24,420 3,465 1,009

 $[\]label{eq:controller} \begin{tabular}{ll} \tt `Estimated station totals are sums of the Nielsen TV and Cable TV household estimates for each county in which the station registers viewing of more than 5% as per the Nielsen Survey Methods. \\ \end{tabular}$

KTVH Ch. 12

Network Service: NBC

Licensee: Bear Tooth Communications Co., 1500 Foremaster Lane, Las Vegas, NV 89101

Studio: 100 W. Lyndale Ave., Helena, MT 59601 Mailing Address: Box 6125, Helena, MT 59604

Phone: 406-457-1212. Fax: 406-442-5106

E-mail: kaemst@ktvh.com Web Site: http://www.ktvh.com

Technical Facilities: Channel No. 12 (204-210 MHz). Authorized power: 180-kw visual, 10.5-kw aural. Antenna: 2333-ft above av. terrain, 144-ft. above ground,

7943-ft. above sea level.

Latitude Longitude

Transmitter: Hogback Mountain, approx. 22-mi. NE of Helena.

Digital Facilities: Channel No. 14 (470-476 MHz). Power: 140-kw max. visual. Antenna: 2287-ft above av. terrain, 90-ft. above ground.

> Latitude 46° Longitude 111° 42 33"

FCC Digital File Number: BPCDT-19991029AAX. Granted: October 22, 2001

Note: Latitude and longitude coordinates shown are based on the North American Datum of 1927 (NAD 27) as currently required by the Mass Media Bureau of the FCC

Satellite Earth Stations: Transmitter Harris; Paraclipse, 3-meter C-band; AFC, 3meter Ku-band; Vertex, 4.6-meter Ku-band; Microdyne, M/A-Com, DX Antenna receivers

News Services: NBC News Channel, AP.

Ownership: Sunbelt Communications Co. (Group Owner)

Began Operation: January 1, 1958. Left air February 5, 1959; resumed operation August 6, 1959 (Television Digest, Vol. 15:6, 33, 36). Sale to Helena TV Inc. by Joseph S. Sample, who took over all properties from Ed Craney, approved by FCC January 18, 1961 (Vol. 16:42; 17:4). Sale to Capital City by Helena TV Inc. approved by FCC June 5, 1963 (Vol. 3:23). Transfer of control to Tim Babcock by Paul B. McAdam & A. W. Scribner approved by FCC December 18, 1968. Sale to Lynn H. Koch, et al., by Tim Babcock approved by FCC November 29, 1979. Sale to Donna G. Bradley, Lyle A. Courtnage & Lundherg approved by FCC April 22, 1985. Sale G. Bradley, Lyle A. Courtnage & Lundberg approved by FCC April 22, 1985. Sale to Big Sky Broadcasting LP approved by FCC August 4, 1988. Sale to Grapevine Communications Inc. approved by FCC November 22, 1996 but never consummated. Sale to present owner by Blg Sky Broadcasting LP approved by FCC May 15, 1997.

Represented (sales): Blair Television.

Represented (legal): Gerald S. Rourke.

Personnel:

Kathy Ernst, General Manager & General Sales Manager.

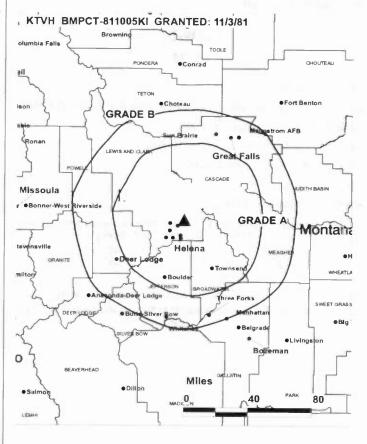
Carrie Stewart, Marketing Specialist.

Greg Pace, Creative Services & Promotion Manager.

Carli Clark, Traffic Manager.

Shawn Harkness, News & Production Director.

Mike Anderson, Chief Engineer



© 2005 Warren Communications News

Wendy Bingham, Business Manager.

Barb Monroy, Program Director

Highest 30 Sec. Rate: \$400

City of License: Helena. Station DMA: Helena, MT. Rank: 206.

Circulation © 2004 Nielsen. Coverage based on Nielsen study.

GrandTotal	Cable	Non-cable	Total
	TV Households	TV Households	TV Households
Estimated Station Totals * Average Weekly Circulation (2004) Average Daily Circulation (2004)	21,920 12,857	15,770 6,544	37,690 19,401 10,406

Station DMA Total	Cable	Non-cable	Total
	TV Households	TV Households	TV Households
Estimated Station Totals * Average Weekly Circulation (2004) Average Daily Circulation (2004)	14,180 10,894	10,730 6,014	24,910 16,908 9,444

Other OMA Total	Cable	Non-cable	Total
	TV Households	TV Households	TV Households
Estimated Station Totals * Average Weekly Circulation (2004) Average Daily Circulation (2004)	7,740 1,963	5,040 530	12,780 2,493 962

^{*}Estimated station totals are sums of the Nielsen TV and Cable TV household estimates for each county in which the station registers viewing of more than 5% as per the Nielsen Survey Methods.

KCFW-DT Ch. 38

Network Service: NBC.

Grantee: BlueStone License Holdings Inc., 8802 Shannon Way, Wichita, KS 67206.

Studio: 401 First Ave. E, Kalispell, MT 59901.

Mailing Address: 401 First Ave. E, Kalispell, MT 59901.

Phone: 406-755-5239. Fax: 406-752-8002.

E-mail: news@kcfw.com

Web Site: http://www.nbcmontana.com

Technical Facilitles: Channel No. 38 (614-620 MHz). Authorized power: 29.9-kw

max. visual. Antenna: 2749-ft above av. terrain, 188-ft. above ground.

Latitude Longitude 48° 114° 00'

48" 55"

Note: Latitude and longitude coordinates shown are based on the North American Datum of 1927 (NAD 27) as currently required by the Mass Media Bureau of the FCC.

Ownership: BlueStone TV Holdings Inc. (Group Owner).

Began Operation: February 1, 2002. Standard Definition.

Represented (legal): Hogan & Hartson LLP.

Represented (sales): Katz Television.

Personnel:

Keith Sommer, General Manager & National Sales Manager.

Shari Kay Austin, Traffic Manager.

Steve Fetzeit, Local Sales Manager.

Jim Harmon, News Director.

Charlie Cannaliato, Chief Engineer.

Danni Gray, Business Manager.

Jean Zosel, Program, Promotion & Marketing Director.

City of License: Kalispell. Station DMA: Missoula, MT. Rank: 169.

KCFW-TV Ch. 9 (Satellite of KECI-TV, Missoula)

Network Service: NBC.

Licensee: BlueStone License Holdings Inc., 8802 Shannon Way, Wichita, KS 67206.

Studio: 401 First Ave. E, Kalispell, MJ 59901.

Mailing Address: 401 First Ave. E, Kalispell, MT 59901.

Phone: 406-755-5239. Fax: 406-752-8002.

E-mail: news@kcfw.com

Web Site: http://www.nbcmontana.com

Technical Facilities: Channel No. 9 (186-192 MHz). Authorized power: 26.5-kw visual, 5.3-kw aural. Antenna: 2794-ft above av. terrain, 240-ft. above ground,

6898-ft. above sea level.

Latitude 48° 00' 48" Longitude 114° 21' 55"

Transmitter: Blacktail Mountain, 6.5-mi. W of Lakeside, MT.

Digital Facilities: Channel No. 38 (614-620 MHz). Power: 29.9-kw max, visual.

Antenna: 2749-ft above av. terrain, 188-ft. above ground.

Latitude 48° 00' 48" Longitude 114° 21' 55"

FCC Digital File Number: BPCDT-19991026ABY, Granted: October 18, 2001.

Note: Latitude and longitude coordinates shown are based on the North American Datum of 1927 (NAD 27) as currently required by the Mass Media Bureau of the FCC.

Multichannel TV Sound: Stereo only.

Satellite Earth Station: Transmitter Harris; Andrew, 2.8-meter Ku-band.

News Services: NBC News Channel, AP.

Ownership: BlueStone TV Holdings Inc. (Group Owner).

Began Operation: June 10, 1968. Sale to present owner by Lamco Communications Inc. approved by FCC April 29, 2004. Sale to Lamco Communications Inc. by Precht Communications Inc. approved by FCC April 29, 1998.

Represented (sales): Katz Television.

Represented (legal): Hogan & Hartson LLP.

Represented (engineering): Cohen, Dippell & Everist PC.

Personnel:

Kelth Sommer, General Manager & National Sales Manager.

Shari Kay Austin, Traffic Manager.

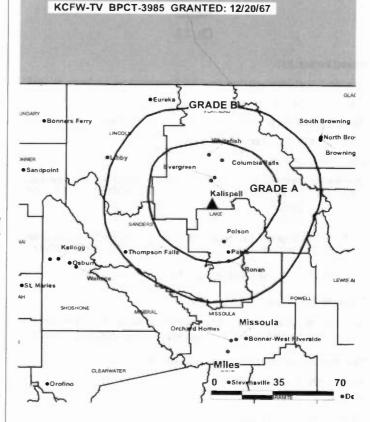
Steve Fetveit, Local Sales Manager.

Jim Harmon, News Director.

Charlie Cannaliato, Chief Engineer.

Danni Gray, Business Manager.

Jean Zosel, Program, Promotion & Marketing Director.



© 2005 Warren Communications News

Rates: On request.

City of License: Kallspell. Station DMA: Missoula, MT. Rank: 169.

Circulation © 2004 Nielsen. Coverage based on Nielsen study.

GrandTotal

Grandiotal	TV Households	TV Households	TV Households
Estimated Station Totals * Average Weekly Circulation (2004) Average Daily Circulation (2004)	19,970 14,990	30,160 9,029	50,130 24,019 13,673
Station DMA Total	Cable TV Households	Non-cable TV Households	Total TV Households
Estimated Station Totals * Average Weekly Circulation (2004) Average Daily Circulation (2004)	16,490 13,093	24,040 8,551	40,530 21,644 12,306
Other DMA Total	Cable TV Households	Non-cable TV Households	Total TV Households
Estimated Station Totals * Average Weekly Circulation (2004) Average Daily Circulation (2004)	3,480 1,897	6,120 478	9,600 2,375 1,367

^{*}Estimated station totals are sums of the Nielsen TV and Cable TV household estimates for each county in which the station registers viewing of more than 5% as per the Nielsen Survey Methods.

KBAO Ch. 13

Network Service: NBC.

Licensee: Sunbelt Communications Co., 1500 Foremaster Lane, Las Vegas, NV 89101.

Studio: 100 W. Lindale Ave., Suite A, Helena, MT 59604.

Mailing Address: 100 W. Lindale Ave., Suite A, Helena, MT 59604.

Phone: 406-457-1212. Fax: 406-442-5106.

E-mail: ktvh@ktvh.com

Technical Facilities: Channel No. 13 (210-216 MHz). Authorized power: 5-kw visual. Antenna: 1929-ft above av. terrain, 190-ft. above ground, 5869-ft. above sea level.

Latitude

109°

Holds CP for change to 5.3-kw visual, 1880-ft above av. terrain, 26-ft. above ground, 5823-ft. above sea level; lat. 47° 10' 40", long. 109° 32' 05", BMPCT-990520KE.

Transmitter: NW 1/4 of SE 1/4 of Section 2, T16N, R17E, Fergus County.

FCC Digital File Number: Ch. 21. (pending).

Note: Latitude and longitude coordinates shown are based on the North American Datum of 1927 (NAD 27) as currently required by the Mass Media Bureau of the FCC.

Ownership: Sunbelt Communications Co. (Group Owner).

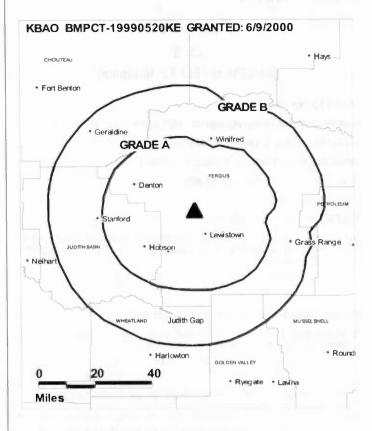
Began Operation: January 3, 2001.

Personnel:

Kathy Ernst, General Manager.

Mike Anderson, Chief Engineer.

City of License: Lewistown. Station DMA: Great Falls, MT. Rank: 188.



© 2005 Warren Communications News

KYUS-TV Ch. 3 (Satellite of KULR, Billings)

Network Service: NBC

Licensee: KYUS Broadcasting Corp., 210 S. Douglas, Glendive, MT 59330.

Studio: 2045 Overland Ave., Billings, MT 59102. Mailing Address: Box 80810, Billings, MT 59108. Phone: 406-656-8000. Fax: 406-652-8207.

E-mail: jlangliers@kulr.com Web Site: http://www.kulr8.com

Technical Facilities: Channel No. 3 (60-66 MHz). Authorized power: 10.42-kw visual, 1.02-kw aural. Antenna: 102-ft above av. terrain, 75-ft. above ground, 2644-ft.

above sea level.

Latitude 48" Longitude 105°

Transmitter: 1-mi. NW of Miles City

Digital Facilities: Channel No. 13 (210-216 MHz). Power: 2.9-kw visual. Antenna: 98-ft above av. terrain, 51-ft. above ground.

Latitude 46 Longitude 105° 38

FCC Digital File Number: BPCDT-19991028AAX. Granted: May 25, 2000.

Note: Latitude and longitude coordinates shown are based on the North American Datum of 1927 (NAD 27) as currently required by the Mass Media Bureau of the FCC.

Ownership: Glendive Broadcasting Corp. (Group Owner).

Began Operation: September 1, 1969. Sale to present owner by KOUS-TV approved by FCC February 15, 1995. Sale to KOUS-TV by Custer Broadcasting Corp. approved by FCC March 14, 1984.

Represented (sales): Roslin TV Sales.

Personnel:

Bruce Cummings, President & General Manager.

Coleen Lind, Promotion Director.

Nathan Woodward, Production Manager.

Christy Klaunder, Traffic Manager.

John Langeliers, General Sales Manager.

Toni Schneider, Local Sales Manager.

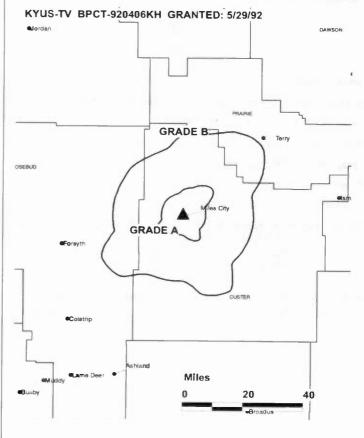
Blaire Martin, News & Public Affairs Director.

Mark Huller, Chief Engineer.

Marice Hummel, Business Manager.

Linda Shandy, Program Director.

Rates: On request.



© 2005 Warren Communications News

City of License: Miles City. Station DMA: Billings, MT. Rank: 170.

Circulation © 2004 Nielsen. Coverage based on Nielsen study.

Cable TV Households	Non-cable TV Households	Total TV Households
3,630 621	1,430 271	5,060 892 429
Cable TV Households	Non-cable TV Households	Total TV Households
3,330 499	1,250 256	4,580 755 371
Cable TV Households	Non-cable TV Households	Total TV Households
300 122	180 15	480 137 58
	TV Households 3,630 621 Cable TV Households 3,330 499 Cable TV Households 300	TV Households 3,630 1,430 621 271 Cable TV Households TV Households TV Households 3,330 1,250 499 256 Cable TV Households TV Households TV Households TV Households TV Households TV Households

^{*}Estimated station totals are sums of the Nielsen TV and Cable TV household estimates for each county in which the station registers viewing of more than 5% as per the Nielsen Survey Methods

KECI-DT Ch. 40

Network Service: NBC.

Licensee: BlueStone License Holdings Inc., 8802 Shannon Way, Wichita, KS 67206.

Studio: 340 W. Main St., Missoula, MT 59802.

Mailing Address: 340 W. Main St., Missoula, MT 59802.

Phone: 406-721-2063. Fax: 406-721-6791.

E-mail: news@keci.com

Web Site: http://www.nbcmontana.com

Technical Facilities: Channel No. 40 (626-632 MHz). Authorized power: 116-kw max.

visual. Antenna: 2021-ft above av. terrain, 141-ft. above ground.

Latitude Longitude 114°

Note: Latitude and longitude coordinates shown are based on the North American Datum of 1927 (NAD 27) as currently required by the Mass Media Bureau of the FCC. Dwnership: BlueStone TV Holdings Inc. (Group Owner).

Began Operation: Station operating under Special Temporary Authority; no on-air date

Represented (engineering):

Represented (legal): Hogan & Hartson LLP.

Represented (sales): Continental Television Sales.

Personnel:

Keith Sommer, General Manager & National Sales Manager.

Shari Kay Austin, Traffic Manaer.

Steve Felzeit, Local Sales Manager.

Jim Harmon, News Director.

Charlie Cannaliato, Chief Engineer.

Danni Gray, Business Manager.

Jean Zosel, Program, Promotion & Marketing Director.

City of License: Missoula. Station DMA: Missoula, MT. Rank: 169.

KECI-TV

Ch. 13

(Operates satellites KTVM, Butte; KCFW-TV, Kalispell)

Network Service: NBC.

Licensee: BlueStone License Holdings Inc., 8802 Shannon Way, Wichlta, KS 67206.

Studio: 340 W. Main St., Missoula, MT 59802.

Mailing Address: 340 W. Main St., Missoula, MT 59802.

Phone: 406-721-2063. Fax: 406-721-6791.

E-mail: news@kecl.com

Web Site: http://www.nbcmontana.com

Technical Facilities: Channel No. 13 (210-216 MHz). Authorized power: 300-kw visual, 30-kw aural. Antenna: 2000-ft above av. terrain, 289-ft. above ground, 7060-ft. above sea level.

Latitude 47° 01' 05' Longitude 114° 00' 41'

Transmitter: 10-mi. N of Missoula, near Evaro, MT.

Digital Facilities: Channel No. 40 (626-632 MHz). Power: 116-kw max. visual. Antenna: 2021-ft above av. terrain, 141-ft. above ground.

Latitude 47° 01' 04 Longitude 114° 00' 47

FCC Digital File Number: BPCDT-19991015ABC, Granted: March 10, 2000.

Note: Latitude and longitude coordinates shown are based on the North American Datum of 1927 (NAD 27) as currently required by the Mass Media Bureau of the FCC.

Multichannel TV Sound: Stereo only.

Satellite Earth Stations: Transmitter Larcan; Harris, 3-meter Ku-band; Vertex, 4.5-meter Ku-band; Paraclipse, 4.5-meter C-band; Harris, 4.5-meter C-band; Harris, 7-meter Ku-band; M/A-Com, Harris, Andrew receivers.

SNG Mobile Dish: Harris-Allied, 1.8-meter Ku-band

News Services: NBC News Channel, AP.

Ownership: BlueStone TV Holdings Inc. (Group Owner).

Began Operation: July 1, 1954. Sale to KMSO-TV Inc. (Dale G. Moore) by Mosby's Inc. approved by FCC September 11, 1964 (Television Digest, Vol. 4:32, 38). Sale to Precht Communications Inc. by Dale G. Moore approved by FCC August 24, 1978. Sale to Lamco Communications Inc. by Precht Communications Inc. approved by FCC April 29, 1998. Sale to present owner by Lamco Communications Inc. approved by FCC April 29, 2004.

Represented (sales): Continental Television Sales.

Represented (legal): Hogan & Hartson LLP.

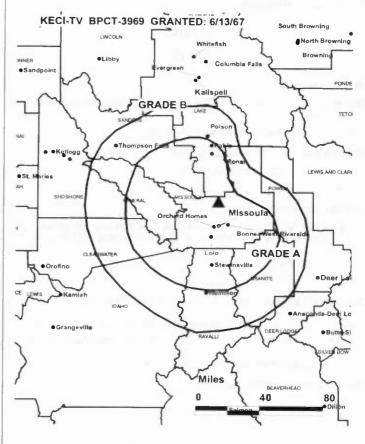
Represented (engineering): Cohen, Dippell & Everist PC.

Personnel:

Keith Sommer, General Manager & National Sales Manager.

Shari Kay Austin, Traffic Manager.

Steve Felzeit, Local Sales Manager



© 2005 Warren Communications News

Jim Harmon, News Director.

Charlie Cannaliato, Chief Engineer.

Danni Gray, Business Manager.

Jean Zosel, Program, Promotion & Marketing Director.

Rates: On request.

City of License: Missoula. Station DMA: Missoula, MT. Rank: 169.

Circulation © 2004 Nielsen. Coverage based on Nielsen study.

GrandTotal	Cable	Non-cable	Total
	TV Households	TV Households	TV Households
Estimated Station Totals * Average Weekly Circulation (2004) Average Daily Circulation (2004)	26,950 20,232	40,840 20,150	67,790 40,382 22,158

Station OMA Total	Cable	Non-cable	Total
	TV Households	TV Households	TV Households
Estimated Station Totals * Average Weekly Circulation (2004) Average Daily Circulation (2004)	26,950 20,232	40,840 20,150	67,790 40,382 22,158

^{*}Estimated station totals are sums of the Nielsen TV and Cable TV household estimates for each county in which the station registers viewing of more than 5% as per the Nielsen Survey Methods.

KMMF Ch. 17

Network Service: FOX.

Grantee: Montana License Sub Inc., One Shackleford Dr., Suite 400, Little Rock, AR

72211-2545.

Studio: 5115 US Highway 93S., Missoula, MT 59804.

Mailing Address: 5115 US Highway 93S, MIssoula, MT 59804.

Phone: 406-251-1360. Fax: 406-251-1364.

E-mail: tciprari@ebcorp.net
Web Site: http://www.fox-17.com

Technical Facilities: Channel No. 17 (488-494 MHz). Authorized power: 589-kw max. visual. Antenna: 2060-ft above av. terrain, 85-ft. above ground, 6256-ft. above sea

level.

Latitude 46° 48' 08" Longitude 113° 58' 19"

Transmitter: N.W. slope of Mount Dean Stone, 2.5-mi. S of Missoula.

Note: Latitude and longitude coordinates shown are based on the North American Datum of 1927 (NAD 27) as currently required by the Mass Media Bureau of the FCC.

Ownership: Equity Broadcasting Corp. (Group Owner)

Began Operation: December 1, 2001.

Personnel:

Linda Tracy, Promotion Director.

Larae Babb, Traffic Manager.

Tom Ciprari, Operations Manager.

Linda Baumann, General & Local Sales Manager.

Anna Cloer, News Director.

Mike Warner, Chief Englneer.

Clay Meissner, Business Manager.

Linda Julius, Program Director.

City of License: Missoula. Station DMA: Missoula, MT. Rank: 169.

GrandTotal	Cable TV Households	Non-cable TV Households	Total TV Households
Estimated Station Totals * Average Weekly Circulation (2004) Average Daily Circulation (2004)	42,940 15,497	43,160 8,325	86,100 23,822 7,009
On the Data Year	Cable	Non coble	Total

Station DMA Total	Cable	Non-cable	Total
	TV Households	TV Households	TV Households
Estimated Station Totals * Average Weekly Circulation (2004) Average Daily Circulation (2004)	42,940 15,497	43,160 8,325	86,100 23,822 7,009

^{*}Estimated station totals are sums of the Nielsen TV and Cable TV household estimates for each county in which the station registers viewing of more than 5% as per the Nielsen Survey Methods.

Montana — Missoula

KPAX-DT Ch. 35

Network Service: CBS.

Grantee: KPAX Communications Inc., Box 4827, Missoula, MT 59806.

Studio: 1049 W. Central Ave., Missoula, MT 59801.

Mailing Address: 1049 W. Central Ave., Box 4827, Missoula, MT 59801.

Phone: 406-542-4400. Fax: 406-543-7111.

E-mail: bob@kpax.com

Web Site: http://www.kpax.com

Technical Facilities: Channel No. 35 (596-602 MHz). Authorized power: 28-kw max. visual. Antenna: 2044-ft above av. terrain, 181-ft. above ground.

Latitude Longitude

47° 114° 011

06"

Note: Latitude and longitude coordinates shown are based on the North American Datum of 1927 (NAD 27) as currently required by the Mass Media Bureau of the FCC.

Ownership: Evening Post Publishing Co. (Group Owner).

Began Operation: Station operating under Special Temporary Authority; no on-air date

Personnel:

Robert Hermis, President, General & Station Manager.

James Rafferty, Promotion Director.

Dave McLean, Production Manager.

Tonya Roberts, Local Traffic Manager.

Jim McLean, General & Local Sales Manager.

Joel Lundstad, News Director.

Larry Arbaugh, Chief Engineer.

Michelle Weber, Business Manager.

Tammy Engle, Program Director & Operations Manager.

City of License: Missoula. Statlon DMA: Missoula, MT. Rank: 169.

KPAX-TV Ch. 8

Network Service: CBS.

Licensee: KPAX Communications Inc., 1049 W Central Ave., Box 4827, Missoula, MT 59806

Studio: 1049 W. Central Ave., Missoula, MT 59801

Mailing Address: 1049 W. Central Ave., Missoula, MT 59801

Phone: 406-542-4400. Fax: 406-543-7111.

E-mail: bob@kpax.com

Web Site: http://www.kpax.com

Technical Facilities: Channel No. 8 (180-186 MHz). Authorized power: 275-kw & 257-kw horizontal visual, 51.5-kw & 48-kw horizontal aural. Antenna: 2150-ft above av. terrain, 284-ft. above ground, 7101-ft. above sea level.

> Latitude Longitude

114°

00' 41

Transmitter: TV Mountain, 4-mi. E of Evaro.

Olgital Facilities: Channel No. 35 (596-602 MHz). Power: 28-kw max. visual Antenna: 2044-ft above av. terrain, 181-ft. above ground.

> Latitude Longitude

114°

00

41

FCC Digital File Number: BMPCDT-20011025ABQ. Granted: December 06, 2001.

Note: Latitude and longitude coordinates shown are based on the North American Datum of 1927 (NAD 27) as currently required by the Mass Media Bureau of the FCC.

Multichannel TV Sound: Stereo and separate audio program.

Satellite Earth Stations: Transmitter NEC; Scientific-Atlanta, Ku-band; Scientific-Atlanta, C-band; Scientific-Atlanta receivers.

News Services: Montana TV Network News, All News Network, AP.

Ownership: Evening Post Publishing Co. (Group Owner).

Began Operation: May 1, 1970. Sale to present owner by SJL Inc. approved by FCC October 31, 1986. Previous sale to SJL by Garryowen Corp. approved by FCC December 23, 1983.

Represented (sales): Seltel Inc.

Represented (legal): Dow, Lohnes & Albertson PLLC

Personnel:

Robert Hermis, President, General & Station Manager.

James Rafferty, Promotion Director.

Dave McLean, Production Manager.

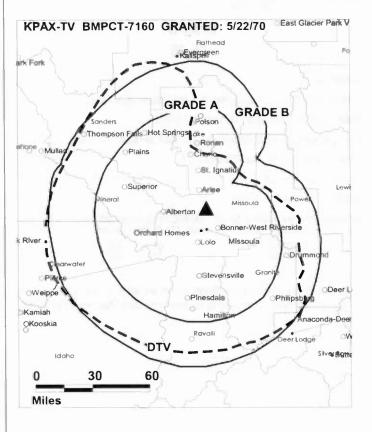
Tonya Roberts, Local Traffic Manager.

Tammy Engle, Program Director & Operations Manager.

Jim McLean, Sales Manager.

Joel Lundstad, News Director

Larry Arbaugh, Chief Engineer.



© 2005 Warren Communications News

Michelle Weber, Business Manager

Highest 30 Sec. Rate: \$400.

City of License: Missoula. Station DMA: Missoula, MT. Rank: 169.

Cable TV Households	Non-cable TV Households	Total TV Households
26,950 21,738	57,910 23,541	84,860 45,279 27,474
Cable TV Households	Non-cable TV Households	Total TV Households
26,950 21,738	54,020 22,884	80,970 44,622 27,252
Cable TV Households	Non-cable TV Households	Total TV Households
0	3,890 657	3,890 657 222
	TV Households 26,950 21,738 Cable TV Households 26,950 21,738 Cable TV Households	TV Households TV Households 26,950 57,910 21,738 23,541

^{*}Estimated station totals are sums of the Nielsen TV and Cable TV household estimates for each county in which the station registers viewing of more than 5% as per the Nielsen Survey Methods

KTMF Ch. 23

Network Service: ABC.

Licensee: MMM License LLC, 900 Laskin Rd., Virginia Beach, VA 23451.

Studio: 5115 U.S. Hwy. 93 S, Missoula, MT 59804.

Mailing Address: 5115 U.S. Hwy. 93 S, Missoula, MT 59804.

Phone: 406-251-1360. Fax: 406-251-1364.

E-mail: linda@maxmontana.com Web Site: http://www.ktmf.com

Technical Facilities: Channel No. 23 (524-530 MHz). Authorized power: 1820-kw max. visual. Antenna: 2106-ft above av. terrain, 256-ft, above ground, 7047-ft.

above sea level.

Latitude 47° 01' 10" Longitude 114° 00' 46"

Transmitter: TV Mountain, approx. 10.56-mi. N of Missoula.

Digital Facilities: Channel No. 36 (602-608 MHz). Power: 122-kw max. visual. Antenna: 6972-ft above av. terrain, 180-ft. above ground.

Latitude 47° 01' 10" Longitude 114° 00' 46"

FCC Digital File Number: BPCDT-19991101AIY. Granted: September 26, 2001.

Note: Latitude and longitude coordinates shown are based on the North American Datum of 1927 (NAD 27) as currently required by the Mass Media Bureau of the FCC.

Multichannel TV Sound: Stereo only.

Ownership: Max Media LLC (Group Owner).

Began Operation: November 16, 1990. Represented (sales): Blair Television.

Represented (legal): Reddy, Begley & McCormick.

Represented (engineering): Peter V. Gureckis & Associates.

Personnel:

Linda Baumann, General Manager.

Linda Tracy, Promotions Manager.

Hayes Delisle, Production Manager.

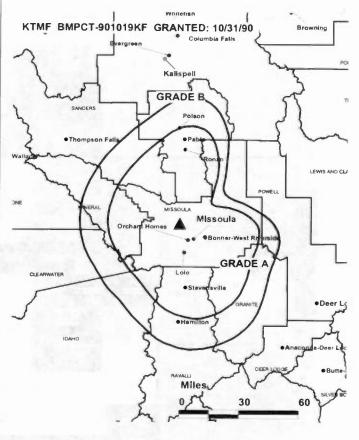
LeRay Babb, Traffic Manager.

Melissa Mooney, National Sales Manager.

Mike Warner, Chief Engineer.

Clay Meissner, Business Manager.

Linda Julius, Program Director.



© 2005 Warren Communications News

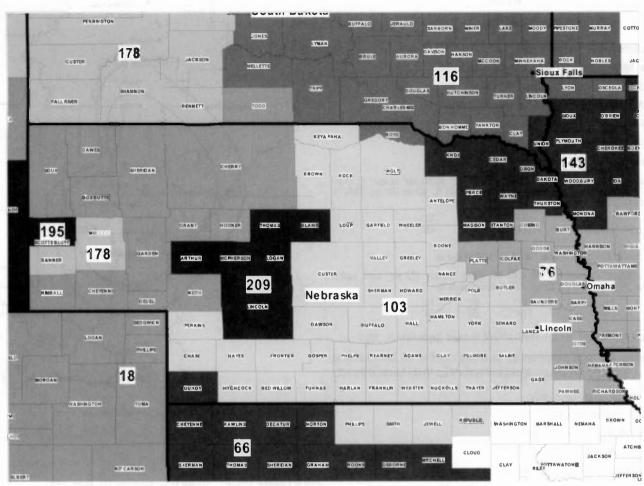
Highest 30 Sec. Rate: \$550

City of License: Missoula. Station DMA: Missoula, MT. Rank: 169.

GrandTotal	Cable	Non-cable	Total
	TV Households	TV Households	TV Households
Estimated Station Totals * Average Weekly Circulation (2004) Average Daily Circulation (2004)	43,440 25,293	50,230 11,900	93,670 37,193 13,501

Station DMA Total	Cable	Non-cable	Total
	TV Households	TV Households	TV Households
Estimated Station Totals * Average Weekly Circulation (2004) Average Daily Circulation (2004)	43,440 25,293	50,230 11,900	93,670 37,193 13,501

^{*}Estimated station totals are sums of the Nielsen TV and Cable TV household estimates for each county in which the station registers viewing of more than 5% as per the Nielsen Survey Methods.



© 2005 Warren Communications News

MARKET	NIELSEN DMA TV HOUSEHOLDS	RANK	MARKET AREA COMMERCIAL STATIONS
Denver, CO	1,401,760	18	KCEC (50); KCNC-DT (35); KCNC-TV (4); KDEN (25); KDVR-DT (32); KDVR (31); KFCT-DT (21); KFCT (22); KMAS-DT (10); KMAS-TV (24); KMGH-DT (17); KMGH-TV (7); KPXC-TV (59); KREG-DT (23); KREG-TV (3); KTFD-DT (15); KTFD-TV (14); KTVD (20); KUPN (3); KUSA-DT (16); KUSA-TV (9); KWGN-DT (34); KWGN-TV (2); KWHD-DT (46); KWHD (53)
Wichita-Hutchinson, KS	445,690	66	KAAS-DT (17); KAAS-TV (18); KAKE-DT (21); KAKE-TV (10); KBDK (14); KBSD-TV (6); KBSH-TV (7); KBSL-TV (10); KLBY-DT (17); KLBY (4); KSAS-DT (26); KSAS-TV (24); KSCC-DT (36); KSCC (36); KSNC-DT (22); KSNC (2); KSNG-DT (16); KSNG (11); KSNK (8); KSNW-DT (45); KSNW (3); KUPK-DT (18); KUPK-TV (13); KWCH-DT (19); KWCH-TV (12); KWCV-DT (31); KWCV (33)
Omaha, NE	396,460	76	KETV-DT (20); KETV (7); KMTV-DT (45); KMTV (3); KPTM-DT (43); KPTM (42); KXV0-DT (38); KXV0 (15); WOWT-DT (22); WOWT-TV (6)
Lincoln & Hastings-Keamey, NE	275,230	103	KGIN-OT (32); KĠIN (11); KHAS-DT (21); KHAS-TV (5); KHGI-DT (36); KHGI-TV (13); KLKN-DT (31); KLKN (8); KOLN-DT (25); KOLN (10); KSNB-DT (34); KSNB-TV (4); KTVG-DT (19); KTVG (17)
Sioux Falls (Mitchell), SD	242,930	116	KABY-DT (28); KABY-TV (9); KAUN (36); KDLO-DT (2); KDLO-TV (3); KDLT-DT (47); KDLT-TV (46); KDLV-DT (26); KDLV-TV (5); KELO-DT (32); KELO-TV (11); KPLO-DT (14); KPLO-TV (6); KPRY-DT (19); KPRY-TV (4); KSFY-DT (29); KSFY-TV (13); KTTM-DT (22); KTTM (12); KTTW-DT (7); KTTW (17)
Sloux City, IA	157,340	143	KCAU-DT (30); KCAU-TV (9); KMEG-DT (39); KMEG (14); KPTH-DT (49); KPTH (44); KTIV (4)
Rapid City, SD	93,220	178	KCLO-TV (15); KDUH-DT (7); KDUH-TV (4); KEVN-TV (7); KHSD-DT (10); KHSD-TV (11); KIVV-TV (5); KNBN (21); KOTA-DT (2); KOTA-TV (3); KSGW-DT (13); KSGW-TV (12); KSWY (7)
Cheyenne, WY-Scottsbluff, NE	53,920	195	KGWN-DT (30); KGWN-TV (5); KKTU-DT (11); KKTU (33); KLWY (27); KSTF-DT (29); KSTF (10)
North Platte, NE	15,590	209	KNOP-DT (22); KNOP-TV (2); KWNB-DT (18); KWNB-TV (6)

Nebraska <i>Digital</i> Station To	als as of Dece	mber	1, 2004
	VHF	UHF	TOTAL
Commercial Television	1	15	16
Commercial Television Iducational Television	0	9	9
	1	24	25

Nebraska Analog Station Totals as of December 1, 2004			
	VHF	UHF	TOTAL
Commercial Television	14	3	17
Educational Television	6	3	9
	20	6	26

KGIN Ch. 11 (Satellite of KOLN, Lincoln)

Network Service: CBS.

Licensee: WEAU Licensee Corp., Box 30350, Lincoln, NE 68503.

Studio: 123 N. Locust, Grand Island, NE 68801.

Mailing Address: 123 N. Locust, Grand Island, NE 68801.

Phone: 308-382-6100. Fax: 308-382-3216.

E-mail: kgln1011@hotmail.com

Web Site: http://www.kolnkgin.com

Technical Facilities: Channel No. 11 (198-204 MHz). Authorized power: 316-kw visual, 55.5-kw aural. Antenna: 1009-ft above av. terrain, 1069-ft. above ground,

3149-ft. above sea level.

Latitude 40° 35' 14" Longitude 98° 48' 10"

Transmitter: 10-mi. NE of Minden, near Hartwell.

Oigital Facilities: Channel No. 32 (578-584 MHz). Power: 830.6-kw max. visual.

Antenna: 899-ft above av. terrain, 870-ft. above ground.

Latitude 40° 35' 14" Longitude 98° 48' 10"

Note: Latitude and longitude coordinates shown are based on the North American Datum of 1927 (NAD 27) as currently required by the Mass Media Bureau of the FCC.

Satellite Earth Stations: Transmitter Harrls; Prodelin, 5-meter KC-band; Microdyne, 7-meter C-band; Standard Electronics, Microdyne receivers.

News Services: U.S. Weather Bureau, CBS, AP.

Ownership: Gray Television Inc. (Group Owner).

Began Operation: October 1, 1961.

Represented (sales): TeleRep Inc.

Represented (legal): Wiley, Rein & Fielding.

Represented (engineering): Lohnes & Culver.

Personnel:

Lisa Guill, President & General Manager.

Brent Haun, Chief Engineer & Operations Manager.

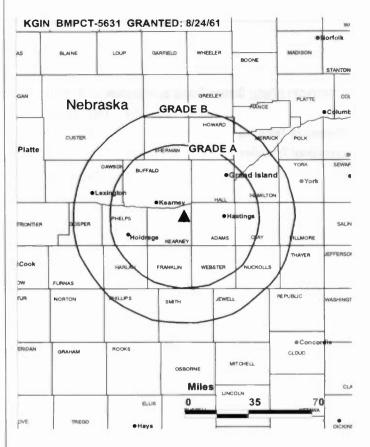
Kris Ryan, General & National Sales Manager.

Clint Simmons, Local Sales Manager.

Rates: On request.

City of License: Grand Island. Station DMA: Lincoln & Hastings-Kearney, NE.

Rank: 103.



© 2005 Warren Communications News

GrandTotal	Cable	Non-cable	Total
	TV Households	TV Households	TV Households
Estimated Station Totals * Average Weekly Circulation (2004) Average Dally Circulation (2004)	75,830 49,896	50,570 25,569	126,400 75,465 41,624

Station DMA Total	Cable	Non-cable	Total
	TV Households	TV Households	TV Households
Estimated Station Totals * Average Weekly Circulation (2004) Average Daily Circulation (2004)	62,580 43,573	43,620 23,711	106,200 67,284 37,765

Other DMA Total	Cable	Non-cable	Total
	TV Households	TV Households	TV Households
Estimated Station Totals * Average Weekly Circulation (2004) Average Daily Circulation (2004)	13,250 6,323	6,950 1,858	20,200 8,181 3,859

^{*}Estimated station totals are sums of the Nielsen TV and Cable TV household estimates for each county in which the station registers viewing of more than 5% as per the Nielsen Survey Methods.

KGIN-DT

Ch. 32

Network Service: CBS.

Grantee: WEAU Licensee Corp., Box 30350, Lincoln, NE 68503.

Studio: 123 N. Locust, Grand Island, NE 68801.

Mailing Address: 123 N. Locust, Grand Island, NE 68801.

Phone: 308-382-6100. Fax: 308-382-3216.

E-mail: kgin1011@hotmail.com

Web Site: http://www.kolnkgin.com

Technical Facilities: Channel No. 32 (578-584 MHz). Authorized power: 830.6-kw

max. visual. Antenna: 899-ft above av. terrain, 870-ft. above ground.

Latitude Longitude 40° 98° 35' 48' 14" 10" Note: Latitude and longitude coordinates shown are based on the North American Datum of 1927 (NAD 27) as currently required by the Mass Media Bureau of the FCC.

Ownership: Gray Television Inc. (Group Owner).

Began Operation: Station operating under Special Temporary Authority; no on-air date

Represented (legal): Wiley, Rein & Fielding.

Personnel:

Lisa Guill, President & General Manager.

Brent Haun, Chief Engineer & Operations Manager.

Kris Ryan, General & National Sales Manager.

Clint Simmons, Local Sales Manager.

City of License: Grand Island. Station DMA: Lincoln & Hastings-Keamey, NE.

Rank: 103.

KTVG

Ch. 17

(Operates satellite KSNB, Superior)

Network Service: FOX.

Licensee: Hill Broadcasting Co. Inc., 211-D S. 5th St., Gadsden, AL 35901

Studio: 1078 25 Rd., Axtell, NE 68924.

Mailing Address: Box 220, Keamey, NE 68848 Phone: 308-743-2494. Fax: 308-743-2644.

E-mail: news@ntb.keamey.net

Technical Facilities: Channel No. 17 (488-494 MHz). Authorized power: 3890-kw visual. Antenna: 610-ft above av. terraln, 571-ft. above ground, 2595-ft. above sea

level.

Latitude 13" Longitude

Transmitter: 12100 Rainforth Rd., 3-ml. N of Prosser.

Digital Facilities: Channel No. 19 (500-506 MHz). Power: 1000-kw max. visual. Antenna: 610-ft above av. terrain, 571-ft. above ground.

Latitude Longitude

FCC Digital File Number: BPCDT-19991015ABA. Granted: November 24, 2000.

Note: Latitude and longitude coordinates shown are based on the North American Datum of 1927 (NAD 27) as currently required by the Mass Media Bureau of the FCC.

Ownership: Hill Broadcasting Co. Inc. (Group Owner).

Began Operation: September 15, 1993.

Represented (legal): Fletcher, Heald & Hildreth PLC. Represented (engineering): Gary M. McGlothlen.

Personnel:

Stephen Morris, Vice President & General Manager.

Mike Wallace, Production Manager.

Roxle Johnson, Traffic Manager.

Anita Wragge, Public Affairs Director.


Mark Baumert, News Director.

Jerry Fuehrer, Chief Engineer.

Tim Williams, Chief Operator.

Cheryl Alkire, Business Manager.

Rates: On request



© 2005 Warren Communications News

City of License: Grand Island. Station DMA: Lincoln & Hastings-Keamey, NE.

Rank: 103.

GrandTotal	Cable	Non-cable	Total
	TV Households	TV Households	TV Households
Estimated Station Totals * Average Weekly Circulation (2004) Average Daily Circulation (2004)	49,710 16,760	31,490 10,591	81,200 27,351 10,302

Station DMA Total	Cable	Non-cable	Total
	TV Households	TV Households	TV Households
Estimated Station Totals * Average Weekly Circulation (2004) Average Daily Circulation (2004)	49,710 16,760	31,490 10,591	81,200 27,351 10,302

[&]quot;Estimated station totals are sums of the Nielsen TV and Cable TV household estimates for each county in which the station registers viewing of more than 5% as per the Nielsen Survey Methods.

KTVG-DT

Ch. 19

Network Service: FOX.

Grantee: Hill Broadcasting Co. Inc., 2154 Highland Ave, Birmingham, AL 35205.

Studio: 1078 25 Rd., Axtell, NE 68924.

Mailing Address: Box 220, Keamey, NE 68848.

Phone: 308-743-2494. Fax: 308-743-2644.

E-mail: news@ntb.kearnney.net

Technical Facilities: Channel No. 19 (500-506 MHz). Authorized power: 1000-kw

max. visual. Antenna: 610-ft above av. terrain, 571-ft. above ground.

Latitude Longitude 40° 98° 43'

44" 13"

Note: Latitude and longitude coordinates shown are based on the North American Datum of 1927 (NAD 27) as currently required by the Mass Media Bureau of the FCC.

Ownership: Hill Broadcasting Co. Inc. (Group Owner).

Began Operation: Station operating under Special Temporary Authority; no on-air date

Personnel:

Stephen Morris, Vice President & General Manager.

Mike Wallace, Production Manager.

Roxie Johnson, Traffic Manager.

Anita Wragge, Public Affairs Director.

Mark Baumert, News Director.

Jerry Fuehrer, Chief Englneer.

Tim Williams, Chlef Operator.

Cheryl Alkire, Business Manager.

City of License: Grand Island. Station DMA: Lincoln & Hastings-Kearney, NE.

Rank: 103.

Nebraska — Hastings

KHAS-DT Ch. 21

Network Service: NBC.

Grantee: Greater Nebraska Television Inc., 6475 Osborne Dr. W, Hastings, NE 68901

Studio: 6475 Osbome Dr. W, Hastings, NE 68902. **Mailing Address:** Box 578, Hastings, NE 68902. **Phone:** 402-463-1321. **Fax:** 402-463-6551.

E-mail: khastv@khastv.com

Web Site: http://www.khastv.com

Technical Facilities: Channel No. 21 (512-518 MHz). Authorized power: 1000-kw max. visual. Antenna: 715-ft above av. terrain, 705-ft. above ground, 2641-ft. above

sea level.

Latitude 40° 38' 56" Longitude 98° 23' 001"

Note: Latitude and longitude coordinates shown are based on the North American Datum of 1927 (NAD 27) as currently required by the Mass Media Bureau of the FCC.

Ownership: Shively Communications.

Began Operation: Station operating under Special Temporary Authority; no on-air date

Represented (legal): Fletcher, Heald & Hildreth PLC.

Represented (sales): Millennium Sales & Marketing.

Personnel:

Ulysses Carlini Jr., General Manager.

Al Uerling, Operations Director.

Marcia Hogan, General Sales Manager & Traffic Manager.

Dennis Kellogg, News Director.

Jeff Marousek, Chief Engineer.

Julie Stewart, Business Manager.

Jackie Ackerman, Program Director.

City of License: Hastings. Station DMA: Lincoln & Hastings-Keamey, NE. Rank: 103. Nielsen Data: Not available.

KHAS-TV Ch. 5

Network Service: NBC.

Licensee: Greater Nebraska Television Inc., 6475 Osborne Dr. W, Hastings, NE 68901

Studio: 6475 Osborne Dr. W., Hastings, NE 68902

Mailing Address: Box 578, Hastings, NE 68902.

Phone: 402-463-1321. Fax: 402-463-6551

E-mail: khastv@khastv.com

Web Site: http://www.khastv.com

Technical Facilities: Channel No. 5 (76-82 MHz). Authorized power: 100-kw visual, 20-kw aural. Antenna: 730-ft above av. terrain, 767-ft. above ground, 2707-ft.

above sea level.

Latitude 40° 39' 06" Longitude 98° 23' 04"

Transmitter: Hwy. 281, 3-mi. N of Hastings

Digital Facilities: Channel No. 21 (512-518 MHz). Power: 1000-kw max, visual Antenna: 715-ft above av. terrain, 705-ft. above ground, 2641-ft. above sea level.

Latitude 40° 38' 56" Longitude 98° 23' 001"

Note: Latitude and longitude coordinates shown are based on the North American Datum of 1927 (NAD 27) as currently required by the Mass Media Bureau of the FCC.

Multichannel TV Sound: Stereo only.

Satellite Earth Stations: RCA, 3.9-meter Ku-band; Harris, 6.1-meter C-band; M/ A-Com, Harris receivers.

News Services: WSI, NBC News Channel, AP

Ownership: Shively Communications (Group Owner).

Began Operation: January 1, 1956.

Represented (sales): Millennium Sales & Marketing.

Represented (legal): Fletcher, Heald & Hildreth PLC.

Personnel:

Ulysses Carlini Jr., General Manager.

Marcia Hogan, General Sales Manager & Traffic Manager.

Al Uerling, Operations Director.

Dennis Kellogg, News Director.

Jeff Marousek, Chief Engineer.

Julie Stewart, Business Manager.

Jackie Ackerman, Program Director.

Highest 30 Sec. Rate: \$350.

City of License: Hastings. Station DMA: Lincoln & Hastings-Keamey, NE. Rank: 103.

KHAS-TV BPCT-960724KG GRANTED: 9/5/97 WAYNE • Norfolk BLAINE GARFIELD WHEELER LOUP MADISON STANTON CU BOONE COLEAX PLATTE •Columbus CLISTE GRADE B SHERMAN HOWARD GRADE A DAWSON WARD BUFFALC HAMILTO GOSPER HELPS lastings KEAR ILLMORE INE ADAMS OW FUA FRANKLIN WEBSTER NUCKOLLS FERSON UBLIC NORTON WASHINGTO DTV-GRAHAM ROOKS IAN OSBORNE CLOUD MITCHELL CLAY 0 35 70

© 2005 Warren Communications News

LINCOLN

OTTAWA

Circulation © 2004 Nielsen. Coverage based on Nielsen study

Miles

GrandTotal	Cable	Non-cable	Total
	TV Households	TV Households	TV Households
Estimated Station Totals * Average Weekly Circulation (2004) Average Daily Circulation (2004)	66,220 36,242	41,580 18,010	107,800 54,252 25,156

Station DMA Total	Cable	Non-cable	Total
	TV Households	TV Households	TV Households
Estimated Station Totals * Average Weekly Circulation (2004) Average Daily Circulation (2004)	63,650 36,019	41,580 18,010	105,230 54,029 25,133

Other DMA Total	Cable	Non-cable	Total
	TV Households	TV Households	TV Households
Estimated Station Totals * Average Weekly Circulation (2004) Average Daily Circulation (2004)	2,570 223	0	2,570 223 23

*Estimated station totals are sums of the Nielsen TV and Cable TV household estimates for each county in which the station registers viewing of more than 5% as per the Nielsen Survey Methods.

Nebraska — Hayes Center

KWNB-DT Ch. 18

Network Service: ABC.

 $\mbox{\bf Grantee:}$ Pappas Telecasting of Central Nebraska LP (A Delaware LP), 500 S. Chinowth Rd., Visalia, CA 93277.

Studio: 1078 25 Road, Axtel, NE 68924.

Mailing Address: Box 220, Keamey, NE 68848-0220.

Phone: 308-743-2494. Fax: 308-743-2660.

E-mail: news@ntv.keamey.net

Technical Facilities: Channel No. 18 (494-500 MHz). Authorized power: 1000-kw max. visual. Antenna: 649-ft above av. terrain, 465-ft. above ground.

Latitude Longitude 101°

Note: Latitude and longitude coordinates shown are based on the North American Datum of 1927 (NAD 27) as currently required by the Mass Media Bureau of the FCC.

Ownership: Pappas Telecasting Companies (Group Owner).

Began Operation: Station operating under Special Temporary Authority; no on-air date

Represented (legal): Paul, Hastings, Janofsky & Walker LLP.

Personnel:

Steve Morris, Vice President & General Manager.

Brian Siebel, Regional Marketing Representative.

Anita Wragge, Promotion Manager.

Mike Wallace, Production Manager.

Roxle Johnson, Traffic Manager.

Mark Baumert, News Director.

Jerry Fuehrer, Chief Engineer.

Cheryl Alkirz, Business Manager.

Scott Swenson, Program Coordinator.

City of License: Hayes Center. Station DMA: North Platte, NE. Rank: 209.

KWNB-TV Ch. 6

(Satellite of KHGI, Kearney-Hastings-Grand Island)

Network Service: ABC

Licensee: Pappas Telecasting of Central Nebraska LP (A Delaware LP), 500 S. Chinowth Rd., Visalia, CA 93277.

Studio: 1078 25 Road, Axtel, NE 68924.

Mailing Address: Box 220, Kearney, NE 68848-0220.

Phone: 308-743-2494. Fax: 308-743-2660.

E-mail: news@ntv.kearney.net

Technical Facilities: Channel No. 6 (82-88 MHz). Authorized power: 100-kw visual, 10-kw aural. Antenna: 725-ft above av. terraln, 541-ft. above ground, 3806-ft. above sea level.

Latitude 40° 37' 32' Longitude 101° 01' 46"

Transmitter: 8-mi. N of Hayes Center.

Digital Facilities: Channel No. 18 (494-500 MHz). Power: 1000-kw max. visual. Antenna: 649-ft above av. terrain, 465-ft. above ground.

Latitude 40° 37' 32 Longitude 101° 01' 45

FCC Digital File Number: BPCDT-19991101IJ. Granted: June 09, 2000

Note: Latitude and longitude coordinates shown are based on the North American Datum of 1927 (NAD 27) as currently required by the Mass Media Bureau of the FCC.

Satellite Earth Station: Transmitter RCA; Prodelin, 5-meter; Standard Components receivers.

News Services: Sports News Satellite, Conus, WSI, National Weather Service, AP, ABC NewsOne.

Ownership: Pappas Telecasting Companies (Group Owner).

Began Operation: February 9, 1956.

Represented (legal): Paul, Hastings, Janofsky & Walker LLP.

Represented (sales): Petry Television Inc.

Represented (engineering): Denny & Associates PC.

Personnel:

Steve Morris, Vice President & General Manager.

Brian Siebel, Regional Marketing Representative.

Anita Wragge, Promotion Manager.

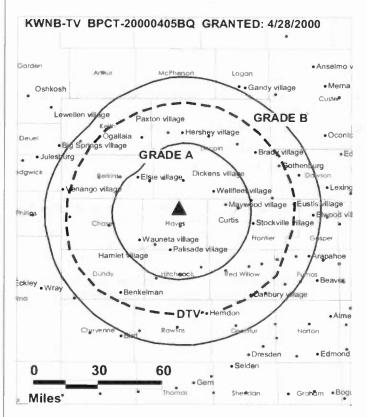
Mike Wallace, Production Manager.

Roxie Johnson, Traffic Manager.

Mark Baumert, News Director.

Jerry Fuehrer, Chief Engineer.

Cheryl Alkirz, Business Manager.



© 2005 Warren Communications News

Scott Swenson, Program Coordinator.

Rates: On request.

City of License: Hayes Center. Station DMA: North Platte, NE. Rank: 209.

GrandTotal	Cable	Non-cable	Total
	TV Households	TV Households	TV Households
Estimated Station Totals * Average Weekly Circulation (2004) Average Daily Circulation (2004)	17,830 9,089	11,790 3,264	29,620 12,353 5,181

Station OMA Total	Cable	Non-cable	Total
	TV Households	TV Households	TV Households
Estimated Station Totals * Average Weekly Circulation (2004) Average Daily Circulation (2004)	9,890 5,375	5,210 1,803	15,100 7,178 2,734

Other OMA Total	Cable	Non-cable	Total
	TV Households	TV Households	TV Households
Estimated Station Totals * Average Weekly Circulation (2004) Average Dally Circulation (2004)	7,940 3,714	6,580 1,461	14,520 5,175 2,447

^{*}Estimated station totals are sums of the Nielsen TV and Cable TV household estimates for each county in which the station registers viewing of more than 5% as per the Nielsen Survey Methods.

KHG1-DT Ch. 36

Network Service: ABC.

Grantee: Pappas Telecasting of Central Nebraska LP (A Delaware LP), 500 S. Chlnowth Rd., Visalia, CA 93277.

Studio: 1078 25 Rd., Axtell, NE 68924.

Mailing Address: Box 220, Kearney, NE 68848-0220.

Phone: 308-743-2494. Fax: 308-743-2644.

E-mail: news@ntv.keamv.net

Technical Facilities: Channel No. 36 (602-608 MHz). Authorized power: 838-kw max.

visual. Antenna: 1047-ft above av. terrain, 1053-ft. above ground.

Latitude Longitude

40° 98

39' 51'

27° 24°

Note: Latitude and longitude coordinates shown are based on the North American Datum of 1927 (NAD 27) as currently required by the Mass Media Bureau of the FCC.

Ownership: Pappas Telecasting Companies (Group Owner).

Began Operation: Station operating under Special Temporary Authority; no on-air date

Represented (legal): Paul, Hastings, Janofsky & Walker LLP.

Personnel:

Steve Morris, Vice President & General Manager.

Mike Wallace, Production Manager.

Brian Seibel, Regional Marketing Representative.

Roxie Johnson, Traffic Manager.

Mark Baumert, News Director.

Jerry Fuehrer, Chief Engineer.

Anita Wragge, Promotion Manager.

Scott Swenson, Program Coordinator.

City of License: Kearney. Station DMA: Lincoln & Hastings-Kearney, NE. Rank: 103.

KHGI-TV

Ch. 13

(Operates satellite KWNB-TV, Hayes Center)

Network Service: ABC.

Licensee: Pappas Telecasting of Central Nebraska LP (A Delaware LP), 500 S Chinowth Rd., Visalia, CA 93277.

Studio: 1078 25 Rd., Axtell, NE 68924.

Branch Office: 7501 O St., Suite 101, Lincoln, NE 68510.

Mailing Address: Box 220, Kearney, NE 68848-0220.

Phone: 308-743-2494. Fax: 308-743-2644.

E-mail: news@ntv.keamey.net

Technical Facilities: Channel No. 13 (210-216 MHz). Authorized power: 316-kw visual, 31.6-kw aural. Antenna: 1110-ft above av. terrain, 1163-ft. above ground, 3240-ft. above sea level.

Latitude 40° 39' 20" Longitude 98° 51' 04"

Holds CP for change to 1115-ft above av. terrain, 1121-ft. above ground, 3199-ft. above sea level; lat. 40° 39'27", long. 98° 51'24", BPCT-20000405ABT.

Transmitter: 6-mi. S of Gibbon.

Oigital Facilitles: Channel No. 36 (602-608 MHz). Power: 838-kw max. visual. Antenna: 1047-ft above av. terrain, 1053-ft. above ground.

Latitude 40° 39' 27" Longitude 98° 51' 24"

Note: Latitude and longitude coordinates shown are based on the North American Datum of 1927 (NAD 27) as currently required by the Mass Media Bureau of the FCC.

Satellite Earth Station: Transmitter RCA; Prodelin, 5-meter; Standard Components receivers.

News Services: WSI, Sports News Satellite, National Weather Service, AP, ABC NewsOne.

Ownership: Pappas Telecasting Companies (Group Owner).

Began Operation: December 24, 1953. Sale to NTV Enterprises by Bi-States Co. (F. Wayne Brewster, et al.) approved by FCC April 29, 1974 (Television Digest, Vol. 14:7). Sale to Amaturo Group by NTV Enterprises approved by FCC November 16, 1979 (Vol. 19:24). Sale to Gordon Broadcasting Inc. by Amaturo Group approved by FCC January 17, 1986. Sale to Sterling Communications by Gordon Broadcasting Inc. approved by FCC February 27, 1989, but not consummated. Assignment to Joseph C. Amaturo, Receiver, approved by FCC June 28, 1989. Assignment to Joseph Girard, Receiver, approved by FCC November 22, 1991. Sale to Fant Broadcasting Co. of Nebraska Inc. granted by FCC May 13, 1993 (Vol. 33:7). Sale to Blackstar Communications approved by FCC December 15, 1995, but not consummated. Sale to present owner by Fant Broadcasting Co. LLC approved by FCC February 11, 1999.

Represented (legal): Paul, Hastings, Janofsky & Walker LLP.

Represented (sales): Petry Television Inc.

Represented (engineering): Denny & Associates PC.

Personnel:


Steve Morris, Vice President & General Manager.

Anita Wragge, Promotion Manager.

Mike Wallace, Production Manager.

Brian Seibel, Regional Marketing Representative.

Roxie Johnson, Traffic Manager.



© 2005 Warren Communications News

Mark Baumert, News Director

Jerry Fuehrer, Chief Engineer.

Cheryl Alkirz, Business Manager.

Scott Swenson, Programming Coordinator.

Highest 30 Sec. Rate: \$1500

City of License: Keamey. Station OMA: Lincoln & Hastings-Keamey, NE. Rank: 103

GrandTotal	Cable	Non-cable	Total
	TV Households	TV Households	TV Households
Estimated Station Totals * Average Weekly Circulation (2004) Average Daily Circulation (2004)	68,480 43,205	38,190 22,006	106,670 65,211 36,803

Station DMA Total	Cable	Non-cable	Total
	TV Households	TV Households	TV Households
Estimated Station Totals * Average Weekly Circulation (2004) Average Daily Circulation (2004)	65,010 42,276	38,190 22,006	103,200 64,282 36,560

Other DMA Total	Cable TV Households	Non-cable TV Households	Total TV Households
Estimated Station Totals *	3,470	0	3,470
Average Weekly Circulation (2004) Average Dally Circulation (2004)	929	0	929 243

^{*}Estimated station totals are sums of the Nielsen TV and Cable TV household estimates for each county in which the station registers viewing of more than 5% as per the Nielsen Survey Methods.

KLKN Ch. 8

Network Service: ABC.

Licensee: Citadel Communications LLC, 3240 S. 10th St., Lincoln, NE 68502.

Studio: 3240 S. 10th St., Lincoln, NE 68502.

Mailing Address: 3240 S. 10th St., Lincoln, NE 68502.

Phone: 402-434-8000. Fax: 402-436-2236.

E-mail: dackerman@klkntv.com Web Site: http://www.klkntv.com

Technical Facilities: Channel No. 8 (180-186 MHz). Authorized power: 316-kw visual. Antenna: 1240-ft above av. terrain, 1200-ft. above ground, 2785-ft. above sea level.

> Latitude 40° 52' 59" Longitude 97° 18' 20"

Transmitter: 2-mi. SE of Utica

Digital Facilities: Channel No. 31 (572-578 MHz). Power: 1000-kw max. visual. Antenna: 1234-ft above av. terrain, 1200-ft. above ground, 1582-ft. above sea level.

Latitude 40° 52' 59" Longitude 97° 18' 19"

FCC Digital File Number: BMPCDT-20000428ABB. Granted: February 12, 2001.

Note: Latitude and longitude coordinates shown are based on the North American Datum of 1927 (NAD 27) as currently required by the Mass Media Bureau of the FCC.

Satellite Earth Stations: Transmitter RCA; Pinzone, 3.7-meter; Pinzone, 5-meter; ChannelMaster, 5-meter; Pinzone receivers.

Ownership: Citadel Communications Co. LLC (Group Owner).

Began Operation: December 5, 1964. Sale to present owner as KCAN, Albion, by Amaturo Group Inc. approved by FCC November 12, 1986. Began operation as KLKN, Lincoln, April 1, 1996 (Television Digest, Vol. 34:50; 35:27).

Represented (sales): Continental Television Sales.

Represented (legal): Latham & Watkins.

Represented (engineering): Denny & Associates PC

Personnel:

Roger Moody, Vice President & General Manager.

Dave Dwinell, Promotion Director.

Lenise Barber, Traffic Manager.

Ken Maddox, Local Sales Manager.

Mark Haggar, News Director.

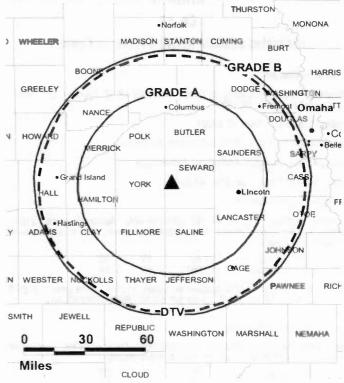
Dan Ackerman, Chief Engineer.

Steve Anderson, Business Manager.

Jeff Swanson, Program Director.

Rates: On request





© 2005 Warren Communications News

City of License: Lincoln. Station DMA: Lincoln & Hastings-Keamey, NE. Rank: 103.

GrandTotal	Cable	Non-cable	Total
	TV Households	TV Households	TV Households
Estimated Station Totals * Average Weekly Circulation (2004) Average Daily Circulation (2004)	151,950 69,415	66,950 27,994	218,900 97,409 42,282

Station DMA Total	Cable	Non-cable	Total
	TV Households	TV Households	TV Households
Estimated Station Totals * Average Weekly Circulation (2004) Average Daily Circulation (2004)	135,970 65,151	44,220 23,926	180,190 89,077 39,806

Other OMA Total	Cable	Non-cable	Total
	TV Households	TV Households	TV Households
Estimated Station Totals * Average Weekly Circulation (2004) Average Daily Circulation (2004)	15,980 4,264	22,730 4,068	38,710 8,332 2,476

^{*}Estimated station totals are sums of the Nielsen TV and Cable TV household estimates for each county in which the station registers viewing of more than 5% as per the Nielsen Survey Methods.

KLKN-DT Ch. 31

Network Service: ABC.

Grantee: Citadel Communications LLC, 99 Pondfield Rd., Bronxville, NY 10708.

Studio: 3240 S. 10th St., Lincoln, NE 68502.

Mailing Address: 3240 S. 10th St., Lincoln, NE 68502.

Phone: 402-434-8000; 914-793-3400. Fax: 402-736-2236

E-mail: dackerman@klkntv.com Web Site: http://www.klkntv.com

Technical Facilities: Channel No. 31 (572-578 MHz). Authorized power: 1000-kw max. visual. Antenna: 1234-ft above av. terrain, 1200-ft. above ground, 1582-ft.

above sea level.

Latitude 40° 52' 59" Longitude 97° 18' 19"

Note: Latitude and longitude coordinates shown are based on the North American Datum of 1927 (NAD 27) as currently required by the Mass Media Bureau of the FCC.

Ownership: Citadel Communications Co. LLC (Group Owner).

Began Operation: August 12, 2002. Standard Definition. Operating under Special Temporary Authority at 3.2-kw max. visual.

Represented (sales): Continental Television Sales.

Personnel:

Roger Moody, Vice President & General Manager.

Dave Dwinell, Promotion Director.

Lenise Barber, Traffic Manager.

Ken Maddox, Local Sales Manager.

Mark Haggar, News Director.

Dan Ackerman, Chief Engineer.

Steve Anderson, Business Manager.

Jeff Swanson, Program Director.

City of License: Lincoln. Station DMA: Lincoln & Hastings-Kearney, NE. Rank: 103.

KOLN Ch. 10

(Operates satellite KGIN, Grand Island)

Network Service: CBS

Licensee: WEAU Licensee Corp., Box 30350, Lincoln, NE 68503.

Studio: 40th & W Sts., Lincoln, NE 68503.

Mailing Address: Box 30350, Lincoln, NE 68503.

Phone: 402-467-4321. Fax: 402-467-9210.

E-mail: info@kolnkgin.com

Web Site: http://www.kolnkgin.com

Technical Facilities: Channel No. 10 (192-198 MHz). Authorized power: 316-kw visual, 31.6-kw aural. Antenna: 1490-ft above av. terrain, 1500-ft. above ground, 3030-ft. above sea level.

Latitude 40° 48' 11" Longitude 97° 10' 52"

Transmitter: 6-mi. E of Beaver Crossing

Digital Facilities: Channel No. 25 (536-542 MHz). Power: 679.8-kw max. visual. Antenna: 1395-ft above av. terrain, 1370-ft. above ground.

Latitude 40° 48' 11' Longitude 97° 10' 52'

Note: Latitude and longitude coordinates shown are based on the North American Datum of 1927 (NAD 27) as currently required by the Mass Media Bureau of the FCC.

Satellite Earth Stations: Transmitter RCA; Prodelin, 5-meter KC-band; Microdyne, 5-meter KC-band; Microdyne, 7-meter C-band; Standard Electronics, Microdyne receivers.

News Services: U.S. Weather Bureau, AP.

Ownership: Gray Television Inc. (Group Owner).

Began Operation: February 18, 1953. Sale to Fetzer Broadcasting Co. approved by FCC March 24, 1954; transfer to John Fetzer approved by FCC November 15, 1955 (Television Digest, Vol. 9:30, 34; 10:9, 13, 20). Sale to Gillett by Fetzer Communications Inc. approved by FCC October 29, 1985. Sale to Busse Broadcasting Corp. by Gillette Broadcasting approved by FCC July 31, 1987. Sale to present owner by Busse Broadcasting Corp. approved by FCC July 30, 1998 (Vol. 38:3).

Represented (sales): TeleRep Inc.

Represented (legal): Wiley, Rein & Fielding.

Represented (engineering): Lohnes & Culver.

Personnel:

Frank Jonas, President & General Manager.

Kris Ryan, General & National Sales Manager.

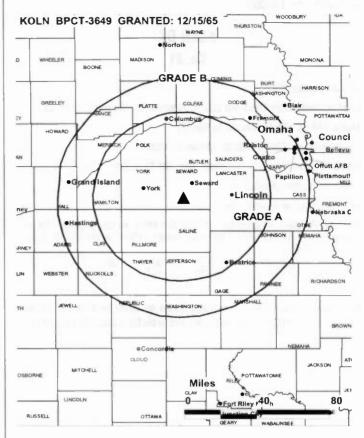
Marty Winters, Local Sales Manager.

Brent Haun, Chief Engineer & Operations Manager.

Randy Lube, News Director.

Charlie Peterson, Program, Promotion & Administration Manager.

Lisa Guill, Production Supervisor.



© 2005 Warren Communications News

Tish Gade-Jones, Controller.

Highest 30 Sec. Rate: \$2500

City of License: Lincoln. Station DMA: Lincoln & Hastings-Keamey, NE. Rank: 103.

GrandTotal	Cable TV Households	Non-cable TV Households	Total TV Households
Estimated Station Totals * Average Weekly Circulation (2004) Average Daily Circulation (2004)	169,600 105,178	75,900 35,927	245,500 141,105 82,821
Station DMA Total	Cable	Non-cable	Total

Station DMA Total	Cable	Non-cable	Total
	TV Households	TV Households	TV Households
Estimated Station Totals * Average Weekly Circulation (2004) Average Daily Circulation (2004)	123,140 85,057	49,720 29,267	172,860 114,324 69,618

Other DMA Total	Cable	Non-cable	Total
	TV Households	TV Households	TV Households
Estimated Station Totals * Average Weekly Circulation (2004) Average Daily Circulation (2004)	46,460 20,121	26,180 6,660	72,640 26,781 13,203

^{*}Estimated station totals are sums of the Nielsen TV and Cable TV household estimates for each county in which the station registers viewing of more than 5% as per the Nielsen Survey Methods.

KOLN-DT

Ch. 25

Network Service: CBS.

Licensee: WEAU Licensee Corp., Box 30350, Lincoln, NE 68503.

Mailing Address: Box 30350, Lincoln, NE 68503.

E-mail: info@kolnkgin.com

Web Site: http://www.kolnkgin.com

Technical Facilities: Channel No. 25 (536-542 MHz). Authorized power: 679.8-kw max. visual. Antenna: 1395-ft above av. terrain, 1370-ft. above ground.

Longitude

Requests modification of CP for change to 1322-ft above av. terrain, 1299-ft. above ground; BMPCDT-20020412AAA.

Note: Latitude and longitude coordinates shown are based on the North American Datum of 1927 (NAD 27) as currently required by the Mass Media Bureau of the FCC.

Ownership: Gray Television Inc. (Group Owner).

Began Operation: Station operating; no on-air date.

Represented (legal): Wiley, Rein & Fielding.

Personnel:

Frank Jones, President & General Manager.

City of License: Lincoln. Station DMA: Lincoln & Hastings-Keamey, NE. Rank: 103.

KSNK

Ch. 8

(Satellite of KSNW, Wichita, KS)

Network Service: NBC

Licensee: Emmis Television License Corp. of Wichita, 3500 W. Olive Ave., Suite 300,

Burbank, CA 91505-4604.

Studio: U.S. Hwy. W. 36, Oberlin, KS 67749. Mailing Address: Box 238, Oberlin, KS 67749 Phone: 785-475-2248. Fax: 785-475-3944.

E-mail: soswald@ksn.com
Web Site: http://www.ksn.com

Technical Facilities: Channel No. 8 (180-186 MHz). Authorized power: 297.2-kw visual, 29.5-kw aural. Antenna: 710-ft above av. terraln, 677-ft. above ground,

3537-ft. above sea level.

Latitude 39° 49' 48" Longitude 100° 42' 04"

Transmitter: U.S. Hwy. 36 W, 9-mi. W of Oberlin

Digital Facilities: Channel No. 12 (204-210 MHz). Power: 13.6-kw visual. Antenna: 579-ft above av. terrain, 500-ft. above ground, 3367-ft. above sea level.

Latitude 39° 49' 48' Longitude 100° 42' 04'

FCC Digital File Number: BMPCDT-20020520AAI. Granted: November 07, 2003.

Note: Latitude and longitude coordinates shown are based on the North American Datum of 1927 (NAD 27) as currently required by the Mass Media Bureau of the FCC.

Satellite Earth Station: M/A-Com, 4-meter; M/A-Com receivers.

News Services: KSN, Conus, CNN Newsource, AP.

Ownership: Emmis Communications Corp. (Group Owner).

Began Operation: October 16, 1959.

Represented (sales): Continental Television Sales.

Represented (legal): Latham & Watkins.

Represented (engineering): du Treil, Lundin & Rackley Inc.

Personnel:

Shawn Oswald, Vice President & General Manager.

David Bell, Promotion Director.

David Thornton, Production Director.

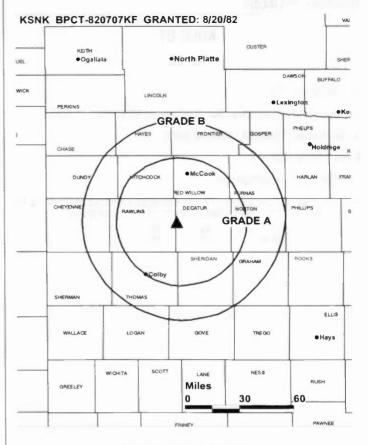
Dan Hogan, Local Sales Manager.

Becky Swan, National Sales Manager.

Todd Spessard, News Director.

Dave Rickels, Chief Engineer.

Georgianna Mattke, Business Manager.



© 2005 Warren Communications News

Betty Erickson, Program Coordinator

Rates: On request.

City of License: McCook. Station DMA: Wichita-Hutchinson, KS. Rank: 66.

GrandTotal	Cable	Non-cable	Total
	TV Households	TV Households	TV Households
Estimated Station Totals * Average Weekly Circulation (2004) Average Dally Circulation (2004)	12,450 5,851	7,040 1,653	19,490 7,504 3,356

Station DMA Total	Cable	Non-cable	Total
	TV Households	TV Households	TV Households
Estimated Station Totals * Average Weekly Circulation (2004) Average Daily Circulation (2004)	5,220 3,035	880 294	6,100 3,329 1,645

Other DMA Total	Cable	Non-cable	Total
	TV Households	TV Households	TV Households
EstImated Station Totals * Average Weekly Circulation (2004) Average Daily Circulation (2004)	7,230 2,816	6,160 1,359	13,390 4,175 1,711

^{*}Estimated station totals are sums of the Nielsen TV and Cable TV household estimates for each county in which the station registers wewing of more than 5% as per the Nielsen Survey Methods.

Nebraska -- North Platte

KNOP-DT Ch. 22

Network Service: NBC.

Grantee: Greater Nebraska Television Inc., 6475 Osborne Dr. W, Hastings, NE 68901.

Studio: 8020 N. Hwy 83, North Platte, NE 69101.

Mailing Address: Box 749, North Platte, NE 69101.

Phone: 308-532-2222. Fax: 308-532-9579.

E-mail: knop@knoptv.com

Web Site: http://www.kncp.msnbc.com

Technical Facilities: Channel No. 22 (518-524 MHz). Authorized power: 1000-kw max. visual. Antenna: 820-ft above av. terrain, 850-ft. above ground.

Latitude Longitude 41° 100°

06' 58' 13" 52"

Note: Latitude and longitude coordinates shown are based on the North American Datum of 1927 (NAD 27) as currently required by the Mass Media Bureau of the FCC.

Ownership: Shively Communications (Group Owner).

Began Operation: Station operating under Special Temporary Authority; no on-air date

Represented (legal): Fletcher, Heald & Hildreth PLC.
Represented (sales): Millennium Sales & Marketing.

Personnel:

Ulysses A. Carlini, Vice President & General Manager.

Joe Swift, Sports Director.

Lewys Carlini, General Sales Manager.

Darlene Wheeler, Local Sales Manager.

Jacque Harmes, News Director.

Mike McNeil, Chief Engineer.

Gregg Hoover, Program & Promotion Director.

City of License: North Platte. Station DMA: North Platte, NE. Rank: 209.

KNOP-TV Ch. 2

Network Service: NBC.

Licensee: Greater Nebraska Television Inc., 6475 Osborne Dr. W, Hastings, NE 68901.

Studio: 8020 N. Hwy. 83, North Platte, NE 69101.

Mailing Address: Box 749, North Platte, NE 69101

Phone: 308-532-2222. Fax: 308-532-9579.

E-mail: knop@knoptv.com

Web Site: http://www.knop.msnbc.com

Technical Facilities: Channel No. 2 (54-60 MHz). Authorized power: 100-kw visual, 15-kw aural. Antenna: 630-ft above av. terrain, 609-ft. above ground, 3621-ft above sea level.

Latitude 41° 12' 13' Longitude 100° 43' 58'

Transmitter: 4.7-mi. NNE of center of town.

Digital Facilities: Channel No. 22 (518-524 MHz). Power: 1000-kw max. visual. Antenna: 820-ft above av. terrain, 850-ft. above ground.

Latitude 41° 06' 13' Longitude 100° 58' 52'

FCC Digital File Number: BPCDT-19991101AJA. Granted: April 24, 2001.

Note: Latitude and longitude coordinates shown are based on the North American Datum of 1927 (NAD 27) as currently required by the Mass Medla Bureau of the FCC.

News Service: AP.

Ownership: Shively Communications (Group Owner).

Began Operation: December 15, 1958. Sale to present owner by group headed by Fred E. Shrake & Mac Smock approved by FCC June 16, 1967.

Represented (legal): Fletcher, Heald & Hildreth PLC.

Represented (sales): Millennium Sales & Marketing.

Represented (engineering): Denny & Associates PC.

Personnel:

Ulysses A. Carlini, Vice President & General Manager.

Joe Swift, Sports Director.

Lewys Carlini, General Sales Manager.

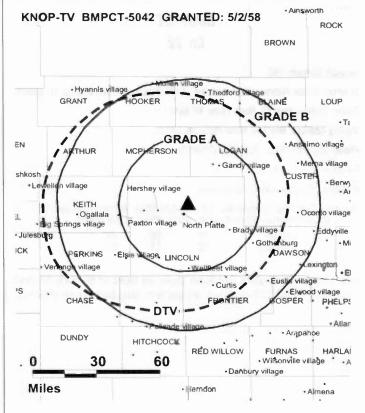
Darlene Wheeler, Local Sales Manager.

Jacque Harms, News Director.

Mike McNeil, Chief Engineer.

Gregg Hoover, Program & Promotion Director.

Rates: On request.



© 2005 Warren Communications News

City of License: North Platte. Station DMA: North Platte, NE. Rank: 209.

GrandTotal	Cable	Non-cable	Total
	TV Households	TV Households	TV Households
Estimated Station Totals * Average Weekly Circulation (2004) Average Daily Circulation (2004)	19,900 14,282	10,730 5,606	30,630 19,888 11,888

Station DMA Total	Cable	Non-cable	Total
	TV Households	TV Households	TV Households
Estimated Station Totals * Average Weekly Circulation (2004) Average Daily Circulation (2004)	9,890 8,456	5,400 3,637	15,290 12,093 8,270

ı	Other DMA Total	Cable TV Households	Non-cable TV Households	Total TV Households
	EstImated Statlon Totals * Average Weekly Circulation (2004) Average Daily Circulation (2004)	10,010 5,826	5,330 1,969	15,340 7,795 3,618

^{*}Estimated station totals are sums of the Nielsen TV and Cable TV household estimates for each county in which the station registers viewing of more than 5% as per the Nielsen Survey Methods.

KETV Ch. 7

Network Service: ABC.

Licensee: KETV Hearst-Argyle Television Inc., 888 7th Ave., New York, NY 10106.

Studio: 2665 Douglas St., Omaha, NE 68131.

Mailing Address: 2665 Douglas St., Omaha, NE 68131.

Phone: 402-345-7777. Fax: 402-978-8922.

E-mail: wbehrens@hearst.com

Web Site: http://www.theomahachannel.com

Technical Facilities: Channel No. 7 (174-180 MHz). Authorized power: 316-kw visual, 31.6-kw aural. Antenna: 1360-ft above av. terrain, 1363-ft. above ground, 2549-ft.

above sea level.

Latitude 41° 18' 32" Longitude 96° 01' 37"

Requests CP for change to 1299-ft above av. terrain, 1266-ft. above ground, 2428-ft. above sea level; lat. 41° 18'32", long. 96° 001'33", BPCT-20040325ABG.

Transmitter: 5600 N. 72nd St.

Digital Facilities: Power: 700-kw visual, aural. Antenna: 1299-ft above av. terraln,

1266-ft. above ground, 2428-ft. above sea level.

Latitude 41° 18' 32 Longitude 96° 001' 33

FCC Digital File Number: BPCDT-970617KF. Granted: May 28, 2004.

Note: Latitude and longitude coordinates shown are based on the North American Datum of 1927 (NAD 27) as currently required by the Mass Media Bureau of the FCC.

Multichannel TV Sound: Stereo only.

Satellite Earth Stations: Transmitter Harris; M/A-Corn, 3-meter Ku-band; BMS, 6-meter C-band; Andrew, 6-meter KC-band; Andrew, 7.3-meter C-band; M/A-Corn, Avantek receivers.

News Services: UPI, Conus, AP, ABC NewsOne.

Ownership: Hearst-Argyle Television Inc. (Group Owner).

Began Operation: September 17, 1957. Sale to present owner by Pulitzer Publishing Co. approved by FCC November 24, 1998 (Television Digest, Vol. 38:22, 48). Sale to Pulitzer Publishing Co. by Peter Klewit Sons' Inc. (publisher of Omaha World-Herald) approved by FCC February 26, 1976 (Vol. 15:45). Sale of newspaper and TV station began with transfer of newspaper and 45% of KETV in 1962 and was completed the following year when transfer of the remaining 55% of KETV was approved by FCC June 11, 1963 (Vol. 2:45, 3:23).

Represented (sales): Eagle Television Sales.

Represented (legal): Brooks, Pierce, McLendon, Humphrey & Leonard.

Personnel:

Joel Vilmenay, General Manager

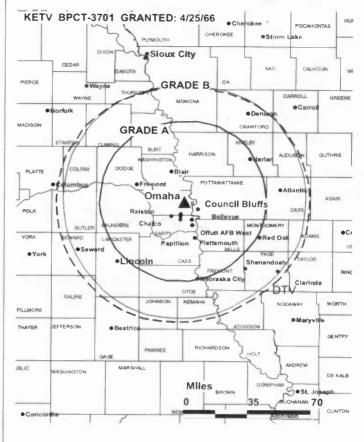
Paul Tranisi, Promotion Director.

Jerry Olson, Operations Manager.

Brian Sather, General Sales Manager.

Larry Forsgren, Local Sales Manager.

Rose Ann Shannon, News Director



© 2005 Warren Communications News

Warren Behrens, Chlef Engineer.

Rebecca Addison, Business Manager.

Highest 30 Sec. Rate: \$5000.

City of License: Omaha. Station DMA: Omaha, NE. Rank: 76.

GrandTotal	Cable	Non-cable	Total
	TV Households	TV Households	TV Households
Estimated Station Totals * Average Weekly Circulation (2004) Average Daily Circulation (2004)	408,620 269,854	128,570 69,487	537,190 339,341 168,204

Station DMA Total	Cable TV Households	Non-cable TV Households	Total TV Households
Estimated Station Totals * Average Weekly Circulation (2004) Average Daily Circulation (2004)	287,610 215,867	90,470 63,293	378,080 279,160 147,832

Other DMA Total	Cable	Non-cable	Total
	TV Households	TV Households	TV Households
Estimated Station Totals * Average Weekly Circulation (2004) Average Daily Circulation (2004)	121,010 53,987	38,100 6,194	159,110 60,181 20,372

^{*}Estimated station totals are sums of the Nielsen TV and Cable TV household estimates for each county In which the station registers viewing of more than 5% as per the Nielsen Survey Methods.

KETV-DT Ch. 20

Network Service: ABC.

Grantee: KETV Hearst-Argyle Television Inc., 888 7th Ave., New York, NY 10106.

Studio: 2665 Douglas St., Omaha, NE 69131-2699.

Mailing Address: 2665 Douglas St., Omaha, NE 69131-2699.

Phone: 402-345-7777. Fax: 402-978-8922.

E-mail: wbehrens@hearst.com

Web Site: http://www.theomahachannel.com

Technical Facilities: Authorized power: 700-kw visual, aural. Antenna: 1299-ft above

av. terrain, 1266-ft. above ground, 2428-ft. above sea level.

Latitude Longitude 41° 96° 18' 001'

32"

Note: Latitude and longitude coordinates shown are based on the North American Datum of 1927 (NAD 27) as currently required by the Mass Media Bureau of the FCC.

Ownership: Hearst-Argyle Television Inc. (Group Owner)

Began Operation: May 1, 2002. Station operating under Special Temporary Authority.

Represented (sales): Eagle Television Sales.

Represented (legal): Brooks, Pierce, McLendon, Humphrey & Leonard.

Represented (engineering): John F. X. Browne & Associates PC.

Personnel:

Joel Vilmenay, General Manager.

Paul Tranisi, Promotion Director.

Jerry Olson, Operations Manager.

Brian Sather, General Sales Manager.

Larry Forsgren, Local Sales Manager.

Rose Ann Shannon, News Director.

Warren Behrens, Chief Engineer.

Rebecca Addison, Business Manager.

City of License: Omaha. Station DMA: Omaha, NE. Rank: 76.

KMTV

Ch. 3

Network Service: CBS.

Licensee: Emmis TelevIsion License LLC, One Emmis Circle, 40 Monument Circle, Suite 700, Indianapolis, In 46204.

Studio: 10714 Mockingbird Dr., Omaha, NE 68127

Mailing Address: 10714 Mockingbird Dr., Omaha, NE 68127.

Phone: 402-592-3333. Fax: 402-597-7698.

E-mail: intouch@kmtv3.com
Web Site: http://www.kmtv3.com

Technical Facilities: Channel No. 3 (60-66 MHz). Authorized power: 100-kw visual, 20-kw aural. Antenna: 1370-ft above av. terrain, 1345-ft. above ground, 2549-ft.

above sea level

Latitude 41° 18' 25" Longitude 96° 01' 37"

Transmitter: 5400 N. 72nd St.

Digital Facilities: Channel No. 45 (656-662 MHz). Power: 1000-kw max. visual.

Antenna: 1396-ft above av. terrain, 1318-ft. abové ground.

 $\begin{array}{cccc} \text{Latitude} & 41^{\circ} & 18^{\dagger} & 24.6^{\circ} \\ \text{Longitude} & 96^{\circ} & 01^{\dagger} & 36.6^{\circ} \end{array}$

FCC Digital File Number: BPCDT-19991026ABT. Granted: October 31, 2000.

Note: Latitude and longitude coordinates shown are based on the North American Datum of 1927 (NAD 27) as currently required by the Mass Media Bureau of the FCC.

Multichannel TV Sound: Stereo only.

Satellite Earth Stations: Transmitter RCA; Harris, 3-meter C-band; AFC, 3.7-meter Ku-band; Scientific-Atlanta, 4.6-meter C-band; Andrew, 4.6-meter Ku-band; Scientific-Atlanta, 7-meter C-band; Scientific-Atlanta, M/A-Com, Harris, DX Communications receivers.

News Services: CBS Newspath, AP.

Ownership: Emmis Communications Corp. (Group Owner)

Began Operation: September 1, 1949. Sale to Lee Enterprises Inc. by May Broadcasting Co. approved by FCC November 7, 1986. Sale to present owner by Lee Enterprises Inc. approved by FCC September 27, 2000 (Television Digest, Vol. 40:20).

Represented (sales): Continental Television Sales.

Represented (legal): Wiley, Rein & Flelding.

Represented (engineering): David Steel & Associates Inc.

Personnel:

Jim McKernan, Vice President & General Manager,

Kelly Orr, Marketing Manager.

Tim Tschudin, Creative Services Director.

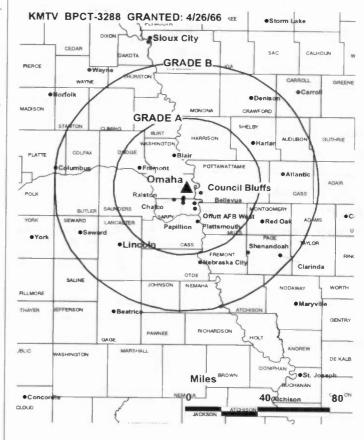
Conie McCully, Traffic Manager

Vicki White, Director of Sales.

Dan Hoffman, Local Sales Manager.

Jim Nelson, National Sales Manager.

Ken Dudzik, Director of News.



© 2005 Warren Communications News

Scot Krayenhagen, Director of Broadcast Operations.

Dennis Waggoner, Business Manager,

Paula Gustin, Executive Assistant & Human Resources Administrator.

Highest 30 Sec. Rate: \$1500.

GrandTotal

City of License: Omaha. Station DMA: Omaha, NE. Rank: 76.

Circulation © 2004 Nielsen. Coverage trased on Nielsen study.

TV Households	TV Households	TV Households
418,410 244,432	127,140 63,791	545,550 308,223 147,160
Cable TV Households	Non-cable TV Households	Total TV Households
287,610 203,869	90,470 58,280	378,080 262,149 132,468
Cable TV Households	Non-cable TV Households	Total TV Households
130,800 40,563	36,670 5,511	167,470 46,074 14,692
	Cable TV Households 287,610 203,869 Cable TV Households	Cable Non-cable TV Households 287,610 90,470 203,869 58,280 Cable TV Households TV Households TV Households 130,800 36,670

Cable

Non-cable

Total

^{*}Estimated station totals are sums of the Nielsen TV and Cable TV household estimates for each county in which the station registers viewing of more than 5% as per the Nielsen Survey Methods.

KMTV-DT Ch. 45

Network Service: CBS.

Grantee: Emmis Television License LLC, One Emmis Plaza, 40 Monument Circle, Suite 700, Indianapolis, IN 46204.

Studio: 10714 Mockingbird Dr., Omaha, NE 68127.

Mailing Address: 10714 Mockingbird Dr., Omaha, NE 68127.

Phone: 402-592-3333. Fax: 402-597-7698.

E-mail: intouch@kmtv3.com Web Site: http://www.kmtv3.com

Technical Facilities: Channel No. 45 (656-662 MHz). Authorized power: 1000-kw

max. visual. Antenna: 1396-ft above av. terrain, 1318-ft, above ground.

Latitude Longitude 96°

181

24.6" 011 36.6"

Note: Latitude and longitude coordinates shown are based on the North American Datum of 1927 (NAD 27) as currently required by the Mass Media Bureau of the FCC.

Ownership: Emmis Communications Corp. (Group Owner).

Began Operation: Station operating under Special Temporary Authority; no on-air date

Represented (sales): Continental Television Sales.

Personnel:

Jim McKernan, Vice President & General Manager.

Kelly Orr, Marketing Manager.

Tim Tschudin, Creative Services Director.

Conte McCully, Traffic Manager.

Vicki White, Director of Sales.

Dan Hoffman, Local Sales Manager.

Jim Nelson, National Sales Manager.

Ken Dudzik, Director of Sales.

Scot Krayenhagen, Director of Broadcast Operations.

Dennis Waggoner, Business Manager.

Paula Gustin, Executive Assistant & Human Resources Administrator.

City of License: Omaha. Station DMA: Omaha, NE. Rank: 76.

KPTM Ch. 42

Network Service: FOX.

Licensee: KPTM (TV) License LLC, 500 S. Chinowth Rd., Visalia, CA 93277.

Studio: 4625 Famam St., Omaha, NE 68132.

Mailing Address: 4625 Famam St., Omaha, NE 68132.

Phone: 402-558-4200. Fax: 402-554-4290.

E-mail: news42@kptm.com
Web Site: http://www.kptm.com

Technical Facilities: Channel No. 42 (638-644 MHz). Authorized power: 5000-kw max. visual, 500-kw aural. Antenna: 1559-ft above av. terrain, 1479-ft. above

ground, 2689-ft. above sea level.

Latitude 41° 04' 15' Longltude 96° 13' 30'

Holds CP for change to 1893-ft above av. terrain, 1814-ft. above ground, 3021-ft.

above sea level; BPCT-870902KE.

Transmitter: 19801 Pflug Rd., Springfield.

Digital Facilities: Channel No. 43 (644-650 MHz). Power: 360-kw max. visual. Antenna: 1883-ft above av. terrain, 1811-ft. above ground, 3024-ft. above sea level.

Latitude 41° 004' 15' Longitude 96° 13' 30'

FCC Digital File Number: BPCDT-19991101AGZ. Granted: January 24, 2001.

Note: Latitude and longitude coordinates shown are based on the North American Datum of 1927 (NAD 27) as currently required by the Mass Media Bureau of the FCC.

Multichannel TV Sound: Stereo and separate audio program.

Satellite Earth Stations: Transmitter Comark; AFC, 3.6-meter Ku-band; Harris, 6.1-meter C-band; M/A-Com, Harris receivers.

o. I-meter G-band, W/A-Gom, mains receivers.

LMA: Local marketing agreement with KXVO (W), Omaha.

Ownership: Pappas Telecasting Companies (Group Owner)

Began Operation: April 6, 1986.
Represented (sales): TeleRep Inc.

Represented (legal): Paul, Hastings, Janofsky & Walker LLP.

Represented (engineering): Smith & Fisher.

Personnel:

John Carpenter, Executive Vice President & Chief Executive Officer.

Randy Oswald, General Manager.

Donna Ridgley, Promotion Manager.

Rick Creager, Production Manager

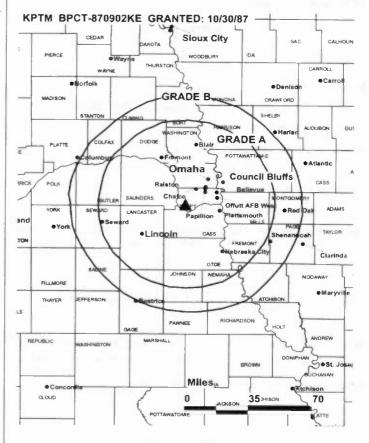
Shannon McIntosh, Traffic Manager.

Darrin T. McDonald, General Sales Manager.

Ed Zachary, Local Sales Manager.

Shane Beardslee, National Sales Manager.

Doug Crary, News Director.



© 2005 Warren Communications News

Richard Graham, Chief Engineer.

Patty Moore, Business Manager.

Darlene Goldsberry, Program Manager.

Highest 30 Sec. Rate: \$2300.

City of License: Omaha. Statlon DMA: Omaha, NE. Rank: 76.

GrandTotal	Cable	Non-cable	Total
	TV Households	TV Households	TV Households
Estimated Station Totals * Average Weekly Circulation (2004) Average Daily Circulation (2004)	404,700 219,071	137,670 54,243	542,370 273,314 109,758

Station DMA Total	Cable	Non-cable	Total
	TV Households	TV Households	TV Households
Estimated Station Totals * Average Weekly Circulation (2004) Average Daily Circulation (2004)	287,610 162,638	90,470 40,587	378,080 203,225 83,330

Other DMA Total	Cable	Non-cable	Total
	TV Households	TV Households	TV Households
Estimated Station Totals * Average Weekly Circulation (2004) Average Daily Circulation (2004)	117,090 56,433	47,200 13,656	164,290 70,089 26,428

^{*}Estimated station totals are sums of the Nielsen TV and Cable TV household estimates for each county in which the station registers viewing of more than 5% as per the Nielsen Survey Methods.

KPTM-DT Ch. 43

Network Service: FOX.

Grantee: KPTM (TV) License LLC, 500 S. Chinowth Rd., Visalia, CA 93277.

Studio: 4625 Farnam St., Omaha, NE 68132.

Mailing Address: 4625 Farnam St., Ornaha, NE 68132.

Phone: 402-558-4200. Fax: 402-554-4290.

E-mail: news42@kptm.com
Web Site: http://www.kptm.com

Technical Facilities: Channel No. 43 (644-650 MHz). Authorized power: 360-kw max. visual. Antenna: 1883-ft above av. terrain, 1811-ft. above ground, 3024-ft. above

sea level.

Latitude Longitude 41° 96° 004'

15" 30"

Requests modification of CP for change to 600-kw max. visual; lat. 41° 004' 14", long. 96° 13' 33", BMPCDT-20040609AAB.

Note: Latitude and longitude coordinates shown are based on the North American Datum of 1927 (NAD 27) as currently required by the Mass Media Bureau of the FCC.

Ownership: Pappas Telecasting Companies (Group Owner).

Began Dperation: Station operating under Special Temporary Authority; no on-air date

Represented (sales): TeleRep Inc.

Represented (legal): Paul, Hastings, Janofsky & Walker LLP.

Personnel:

John Carpenter, Executive Vice President & Chief Executive Officer

Randy Dswald, General Manager.

Donna Ridgley, Promotion Director.

Rick Creager, Production Manager.

Shannon McIntosh, Traffic Manager.

Darrin T. McDonald, General Sales Manager.

Ed Zachary, Local Sales Manager.

Shane Beardslee, National Sales Manager.

Doug Crary, News Director.

Richard Graham, Chief Engineer.

Patty Moorr, Business Manager.

Darlene Goldsberry, Program Manager.

City of License: Ornaha. Station DMA: Ornaha, NE. Rank: 76.

KXVO Ch. 15

Network Service: WBN

Licensee: Mitts Telecasting Co., 205 S. West St., Sulte A, Visalia, CA 93291

Studio: 4625 Farnam St., Omaha, NE 68132

Malling Address: 4625 Farnam St., Omaha, NE 68132.

Phone: 402-554-1500. Fax: 402-551-1515.

Web Site: http://www.kxvo.com

Technical Facilities: Channel No. 15 (476-482 MHz), Authorized power: 2529-kw max. visual. Antenna: 1280-ft above av. terrain, 1200-ft. above ground, 2410-ft.

above sea level.

410 04' Latitude 15" Longitude 96° 131

Holds CP for change to 5000-kw max, visual, 1817-ft above av. terrain, 1737-ft above ground, 2947-ft. above sea level; BMPCT-960625KG.

Transmitter: 19801 Pflug Rd., Sarpy County

Digital Facilities: Channel No. 38 (614-620 MHz). Power: 500-kw max. visual.

Antenna: 1740-ft above av. terrain, 1660-ft. above ground.

Latitude 410 Longitude 96

04 13

15 30

FCC Digital File Number: BPCDT-19991029ADQ. Granted: March 07, 2001

Note: Latitude and longitude coordinates shown are based on the North American Datum of 1927 (NAD 27) as currently required by the Mass Media Bureau of the FCC.

LMA: Local marketing agreement with KPTM (F), Omaha.

Ownership: Mitts Telecasting Co. (Group Owner)

Began Operation: June 10, 1995.

Represented (legal): Dow, Lohnes & Albertson PLLC.

Personnel:

John F. Carpenter, Executive Vice President & Chief Executive Officer.

Darren McDonald, Vice President & General Sales Manager

Randy Oswald, General Manager.

Donna Ridgley, Promotion & Creative Services Director.

Rick Creager, Production Manager.

Shannon McIntosh, Traffic Manager.

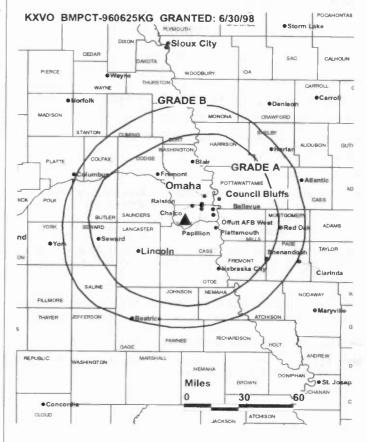
Ed Zachary, Local Sales Manager.

Shane Beardslee, National Sales Manager.

Richard Graham, Chief Engineer.

Patty Moore, Business Manager.

Darlene Goldsberry, Program Manager.



© 2005 Warren Communications News

Rates: On request.

City of License: Omaha. Station DMA: Omaha, NE. Rank: 76.

GrandTotal	Cable	Non-cable	Total
	TV Households	TV Households	TV Households
Estimated Station Totals * Average Weekly Circulation (2004) Average Daily Circulation (2004)	389,430 123,202	119,770 38,058	509,200 161,260 51,921
Station DMA Totał	Cable	Non-cable	Total
	TV Households	TV Households	TV Households
Estimated Station Totals * Average Weekly Circulation (2004) Average Daily Circulation (2004)	287,610 94,600	80,400 27,438	368,010 122,038 39,760
Other DMA Total	Cable	Non-cable	Total
	TV Households	TV Households	TV Households
Estimated Station Totals * Average Weekly Circulation (2004) Average Daily Circulation (2004)	101,820 28,602	39,370 10,620	141,190 39,222 12,161

^{*}Estimated station totals are sums of the Nielsen TV and Cable TV household estimates for each county in which the station registers viewing of more than 5% as per the Nielsen Survey Methods

KXVO-DT Ch. 38

Network Service: WBN.

Grantee: Mitts Telecasting Co., 205 S. West St., Suite A, Visalia, CA 93291.

Studio: 4625 Farnam St., Omaha, NE 68132-3222.

Mailing Address: 4625 Famam Dt., Omaha, NE 68132-3222.

Phone: 402-554-1500. Fax: 402-551-1515.

Web Site: http://www.locvo.com

Technical Facilities: Channel No. 38 (614-620 MHz). Authorized power: 500-kw max. visual. Antenna: 1740-ft above av. terrain, 1660-ft. above ground.

Latitude

Longitude 13 30'

Requests modification of CP for change to 600-kw visual, 1739-ft above av. terrain, 1660-ft. above ground, 2873-ft. above sea level; lat. 41° 004' 14", long. 96° 13' 33", BMPCDT-20040618AAW.

Note: Latitude and longitude coordinates shown are based on the North American Datum of 1927 (NAD 27) as currently required by the Mass Medla Bureau of the FCC.

Ownership: Mitts Telecasting Co. (Group Owner).

Began Operation: March 7, 2002. Standard Definition. Operating under Special Temporary Authority at 16.8-kw max. visual.

Represented (legal): Bryan Cave LLP.

Personnel:

John Carpenter, Executive Vice President & Chief Executive Officer.

Darren McDonald, Vice President & General Sales Manager.

Randy Oswald, General Manager.

Randy Oswald, General Manager.

Donna Ridgley, Promotion & Creative Services Director.

Rich Creager, Production Manager.

Shannon McIntosh, Traffic Manager.

Ed Zachary, Local Sales Manager.

Shane Beardslee, National Sales Manager.

Shane Beardslee, National Sales Manager.

Richard Graham, Chief Engineer.

Patty Moore, Business Manager.

Darlene Goldsberry, Program Manager.

City of License: Omaha. Station DMA: Omaha, NE. Rank: 76.

WOWT-DT Ch. 22

Network Service: NBC.

Grantee: Gray Television Licensee Inc., 3501 Farnam St., Omaha, NE 68131-3356.

Studio: 3501 Farnam St., Ornaha, NE 68131.

Mailing Address: 3501 Farnam St., Omaha, NE 68131-3356.

Phone: 402-346-6666. Fax: 402-233-7880.

E-mail: sixonline@wowt.com Web Site: http://www.wowt.com

Technical Facilities: Channel No. 22 (518-524 MHz). Authorized power: 982.1-kw max, visual. Antenna: 1371-ft above av. terrain, 1306-ft. above ground.

Latitude Longitude 96°

Note: Latitude and longitude coordinates shown are based on the North American Datum of 1927 (NAD 27) as currently required by the Mass Media Bureau of the FCC.

Ownership: Gray Television Inc. (Group Owner).

Began Operation: Station operating under Special Temporary Authority; no on-air date

Represented (legal): Wiley, Rein & Fielding.

Represented (sales): Continental Television Sales.

Personnel:

Frank Jonas, General Manager.

Don Felton, General & Local Sales Manager.

Brenda Constant, National Sales Manager.

John Clark, News Director.

Jay Nix, Chief Engineer.

Trish Gade-Jones, Controller.

Vic Richards, Promotion & Marketing Manager.

Gail Lee, Community Affairs Director.

City of License: Omaha. Station DMA: Omaha, NE. Rank: 76.

WOWT-TV (formerly WOW-TV) Ch. 6

Network Service: NBC

Licensee: Gray Television Licensee Inc., 3501 Famam St., Omaha, NE 68131-3356.

Studio: 3501 Farnam St., Omaha, NE 68131-3356

Mailing Address: 3501 Famam St., Omaha, NE 68131-3356

Phone: 402-346-6666. Fax: 402-233-7880

E-mail: sixonline@wowt.com Web Site: http://www.wowt.com

Technical Facilities: Channel No. 6 (82-88 MHz). Authorized power: 100-kw visual, 20-kw aural. Antenna: 1370-ft above av. terrain, 1343-ft. above ground, 2534-ft. above sea level

Latitude Longitude

969

181

37

Transmitter: 5800 N. 72nd St

Digital Facilities: Channel No. 22 (518-524 MHz). Power: 982.1-kw max. visual Antenna: 1371-ft above av. terrain, 1306-ft. above ground.

Latitude

18

37 969 Longitude

FCC Digital File Number: BPCDT-19991018AAS. Granted: February 22, 2001.

Note: Latitude and longitude coordinates shown are based on the North American Datum of 1927 (NAD 27) as currently required by the Mass Media Bureau of the FCC.

Multichannel TV Sound: Stereo only.

Satellite Earth Station: Transmitter RCA; Harris, 6.1-meter; Scientific-Atlanta, M/ A-Com, Harris receivers

NBC News Channel, National Weather Service, ESDI, CNN **News Services:** Newsource, AP.

Ownership: Gray Television Inc. (Group Owner).

Began Operation: August 29, 1949. Sale to present owner by Benedek Broadcasting Co. LLC approved by FCC August 29, 2002 (Television Digest, Vol. 42:14). Chronicle Publishing sold station to LIN Television, which then traded station to Benedek Broadcasting Co. LLC for WWLP, Springfield, MA. FCC approved deal March 23, 2000. Sale to Chronicle Publishing Inc. by Meredith Corp. approved by FCC May 20, 1975 (Vol. 15:6, 8). Sale to Meredith approved by FCC September 1951 (Vol. 7:32,

Represented (sales): Continental Television Sales.

Represented (legal): Wiley, Rein & Fielding.

Represented (engineering): du Treil, Lundin & Rackley.

Personnel:

Frank Jonas, General Manager.

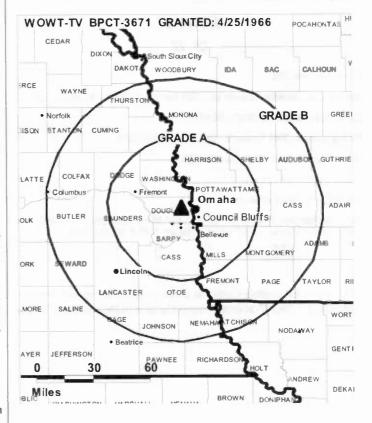
Don Felton, General & Local Sales Manager.

Brenda Constant, National Sales Manager.

John Clark, News Director.

Jay Nix, Chief Engineer

Trish Gade-Jones, Controller,



© 2005 Warren Communications News

Vic Richards, Promotion & Marketing Manager.

Gail Lee, Community Affairs Director

Rates: On request.

City of License: Omaha. Station DMA: Omaha, NE. Rank: 76.

GrandTotal	Cable	Non-cable	Total
	TV Households	TV Households	TV Households
Estimated Station Totals * Average Weekly Circulation (2004) Average Daily Circulation (2004)	416,370 293,221	138,170 80,933	554,540 374,154 202,618
Station DMA Total	Cable	Non-cable	Total
	TV Households	TV Households	TV Households
Estimated Station Totals * Average Weekly Circulation (2004) Average Daily Circulation (2004)	287,610 222,585	90,470 67,214	378,080 289,799 169,333
Other DMA Total	Cable	Non-cable	Total
	TV Households	TV Households	TV Households
Estimated Station Totals * Average Weekly Circulation (2004) Average Daily Circulation (2004)	128,760 70,636	47,700 13,719	176,460 84,355 33,285

^{*}Estimated station totals are sums of the Nielsen TV and Cable TV household estimates for each county in which the station registers viewing of more than 5% as per the Nielsen Survey Methods

KDUH-DT

Ch. 7

Network Service: ABC.

Grantee: Duhamel Broadcasting Enterprises, Box 1760, Rapid City, SD 57709-1760.

Studio: 1523 First Ave., Scottsbluff, NE 69361.

Mailing Address: Box 1529, Scottsbluff, NE 69361.

Phone: 308-632-3071. Fax: 308-632-3596.

E-mail: kduhv@actcom.net

Web Site: http://www.kduhtv.com

Longitude

Technical Facilities: Channel No. 7 (174-180 MHz). Authorized power: 32.4-kw visual. Antenna: 1942-ft above av. terrain, 1855-ft. above ground.

Latitude 42° 10' 21"

103°

Requests modification of CP for change to 32-kw visual, 1558-ft above av. terraln, 1445-ft. above ground, 5716-ft. above sea level; lat. 41° 50' 28", long. 103° 04' 07", BMPCDT-20030224AAW.

131

Note: Latitude and longitude coordinates shown are based on the North American Datum of 1927 (NAD 27) as currently required by the Mass Media Bureau of the FCC.

Ownership: Duhamel Broadcasting Enterprises (Group Owner).

Began Operation: Station operating under Special Temporary Authority; no on-air date

Represented (sales): Continental Television Sales.

Personnel:

Patrick Maag, General Manager & Local Sales Manager.

Jerry Deshong, Promotion Director.

Will Thomas, Production Manager.

Christine Schell, Traffic Manager.

Steve Duffy, General Sales Manager.

Sandi Craig, News Director.

Teddy Johnson, Director of Engineering.

City of License: Hay Springs, Station DMA: Rapid City, SD. Rank: 178.

KDUH-TV Ch. 4 (Affiliated with KOTA-TV, Rapid City, SD)

Network Service: ABC.

Licensee: Duhamel Broadcasting Enterprises, Box 1760, Rapid City, SD 57709.

Studio: 1523 First Ave., Scottsbluff, NE 69361.

Mailing Address: Box 1529, Scottsbluff, NE 69361.

Phone: 308-632-3071. Fax: 308-632-3596.

E-mail: kduhtv@actcom.net Web Site: http://www.kduhtv.com

Technical Facilities: Authorized nower: 100-kg

Technical Facilities: Authorized power: 100-kw visual, aural. Antenna: 1463-ft above av. terrain, 1350-ft. above ground, 5623-ft. above sea level.

Latitude 41° 50' 28" Longitude 103° 004' 27"

Digital Facilities: Channel No. 7 (174-180 MHz). Power: 32.4-kw vlsual. Antenna: 1942-ft above av. terrain, 1855-ft. above ground.

Latitude 42° 10' 21" Longitude 103° 13' 57"

FCC Digital File Number: BPCDT-20010206ABB. Granted: October 05, 2001.

Note: Latitude and longitude coordinates shown are based on the North American Datum of 1927 (NAD 27) as currently required by the Mass Media Bureau of the FCC.

Satellite Earth Stations: RCA Americom, Ku-band; Simulsat, 5-meter; Simulsat receivers.

News Services: AP, ABC NewsOne.

Ownership: Duhamel Broadcasting Enterprises (Group Owner).

Began Operation: February 20, 1958. Tower collapsed September 24, 2002. Station returned to air September 13, 2003.

Represented (sales): The Soderlund Co.

Represented (sales): Continental Television Sales.

Represented (legal): Shaw Pittman.

Represented (engineering): Vir James PC Broadcast Engineering.

Represented (engineering): Edward F. Lorentz & Associates.

Personnel:

Patrick Maag, General Manager & Local Sales Manager.

Jerry Deshong, Promotion Director.


Will Thomas, Production Manager

Christine Schell, Traffic Manager.

Steve Duffy, General Sales Manager.

Sandi Craig, News Director.

Teddy Johnson, Engineering Director.



© 2005 Warren Communications News

Rates: On request.

City of License: Hay Springs. Station DMA: Rapid City, SD. Rank: 178.

GrandTotal	Cable	Non-cable	Total
	TV Households	TV Households	TV Households
Estimated Station Totals * Average Weekly Circulation (2004) Average Daily Circulation (2004)	17,320 9,750	14,400 2,257	31,720 12,007 6,069

Station DMA Total	Cable	Non-cable	Total
	TV Households	TV Households	TV Households
Estimated Station Totals * Average Weekly Circulation (2004) Average Daily Circulation (2004)	2,440 613	1,280 284	3,720 897 473

Other DMA Total	Cable	Non-cable	Total
	TV Households	TV Households	TV Households
Estimated Station Totals * Average Weekly Circulation (2004) Average Daily Circulation (2004)	14,880 9,137	13,120 1,973	28,000 11,110 5,596

^{*}Estimated station totals are sums of the Nielsen TV and Cable TV household estimates for each county in which the station registers viewing of more than 5% as per the Nielsen Survey Methods.

KSTF-DT Ch. 29

Network Service: CBS.

Grantee: SagamoreHill Broadcasting of Wyoming/Northern Colorado LLC, 2 Embarcadero Center, 23rd Floor, San Francisco, CA 94111.

Studio: 3385 N. 10th St., Gering, NE 69341.

Mailing Address: 3385 N. 10th St., Gerlng, NE 69341.

Phone: 308-632-6107; 307-634-7755. Fax: 308-632-3470.

Technical Facilities: Channel No. 29 (560-566 MHz). Authorized power: 100-kw max.

visual. Antenna: 840-ft above av. terrain, 643-ft. above ground.

Latitude Longitude

103°

591 39

55"

Note: Latitude and longitude coordinates shown are based on the North American Datum of 1927 (NAD 27) as currently required by the Mass Media Bureau of the FCC.

Ownership: SagamoreHill Broadcasting LLC (Group Owner).

Began Operation: Station operating under Special Temporary Authority; no on-air date.

Represented (legal): Wiley, Rein & Fielding.

Personnel:

Joan Turner, General Manager.

Nathan Stoltman, Promotion & Creative Services Director.

Loretta Castro, Traffic Manager.

Keith Lindstrom, General & Local Sales Manager.

Rexanne Klass, News Director.

Tony Schaefer, Chief Engineer.

Beth Ellis, Business Manager.

Barbara Parenti, Program Director.

City of License: Scottsbluff. Station DMA: Cheyenne, WY-Scottsbluff, NE.

Rank: 195.

KSTF Ch. 10 (Satellite of KGWN, Cheyenne)

Network Service: CBS

Licensee: SagarmoreHill Broadcasting of Wyoming/Northern Colorado LLC, 2 Embarcadero Center, 23rd Floor, San Francisco, CA 94111.

Studio: 3385 N. 10th St., Gering, NE 69341

Mailing Address: 3385 N. 10th St., Gering, NE 69341

Phone: 308-632-6107; 307-634-7755. Fax: 308-632-3470

Technical Facilities: Channel No. 10 (192-198 MHz). Authorized power: 240-kw visual, 24-kw aural. Antenna: 840-ft above av. terrain, 674-ft. above ground, 5141-ft. above sea level.

Latitude 41° 59' 58" Longitude 103° 39' 55"

Transmitter: 9.5-ml. N of center of Scottsbluff.

Digital Facilities: Channel No. 29 (560-566 MHz). Power: 100-kw max. visual. Antenna: 840-ft above av. terrain, 643-ft. above ground.

Latitude 41° 59' 58' Longitude 103° 39' 55'

FCC Digital File Number: BPCDT-19991028ACU. Granted: March 10, 2000.

Note: Latitude and longitude coordinates shown are based on the North American Datum of 1927 (NAD 27) as currently required by the Mass Media Bureau of the FCC.

Satellite Earth Station: Transmitter RCA; RCA, 3.5-meter; RCA receivers.

News Service: AP.

Ownership: SagamoreHill Broadcasting LLC (Group Owner).

Began Operation: August 7, 1955. Sale to Lamb Enterprises by Frontier Broadcasting Co. (McCraken) approved by FCC July 6, 1972 (Television Digest, Vol. 11:47; 12:28). Sale to Burke Broadcasting by Lamb Enterprises approved by FCC October 14, 1983. Sale to Stauffer Communications by Burke Broadcasting approved by FCC July 8, 1986 (Vol. 26:13). Sale to Morris Communications by Stauffer Communications approved by FCC May 2, 1995. Sale to Benedek Broadcasting Co. LLC by Morris Communications approved by FCC April 12, 1996 (Vol. 35:49). Sale to Chelsey Broadcasting Co. LLC by Benedek Broadcasting Co. LLC approved by FCC August 29, 2002 (Vol. 42:14). Sale to present owner by Chelsey Broadcasting Co. LLC approved by FCC December 22, 2003.

Represented (sales): Petry Television Inc.

Represented (legal): Wiley, Rein & Fielding.

Personnel:

Joan Turner, General Manager,

Nathan Stoltman, Promotion & Creative Services Director.

Loretta Castro, Traffic Manager.

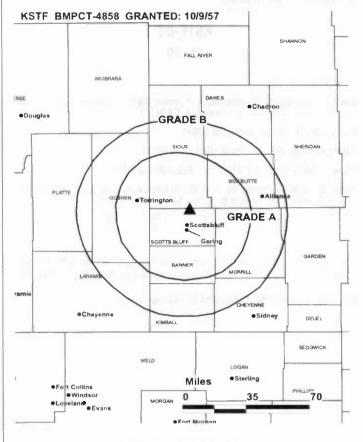
Keith Lindstrom, General & Local Sales Manager.

Roxanne Klass, News Director.

Tony Schaefer, Chief Engineer.

Beth Ellis, Business Manager.

Barbara Parenti, Program Director.



© 2005 Warren Communications News

Highest 30 Sec. Rate: \$65.

City of License: Scottsbluff. Station DMA: Cheyenne, WY-Scottsbluff, NE.

Rank: 195.

GrandTotal	Cable	Non-cable	Total
	TV Households	TV Households	TV Households
Estimated Statlon Totals * Average Weekly Circulation (2004) Average Daily Circulation (2004)	14,160 9,085	9,360 3,364	23,520 12,449 6,786

Station DMA Total	Cable	Non-cable	Total
	TV Households	TV Households	TV Households
Estimated Station Totals * Average Weekly Circulation (2004) Average Daily Circulation (2004)	13,370 8,333	6,610 2,758	19,980 11,091 6,124

Other DMA Total	Cable TV Households	Non-cable TV Households	Total TV Households
Estimated Station Totals * Average Weekly Circulation (2004) Average Daily Circulation (2004)	790 752	2,750 606	3,540 1,358 662

^{*}Estimated station totals are sums of the Nielsen TV and Cable TV household estimates for each county in which the station registers viewing of more than 5% as per the Nielsen Survey Methods.

KSNB-DT

Ch. 34

Network Service: FOX,

Grantee: Collins Broadcasting Co., 205 S. West St., Suite A, Visalia, CA 93291.

Studio: 1078 25 Rd, Axtell, NE 68924.

Mailing Address: Box 220, Keamey, NE 68848.

Phone: 209-625-4234; 308-743-2494. Fax: 308-743-2644.

Technical Facilities: Channel No. 34 (590-596 MHz). Authorized power: 1000-kw

max, visual. Antenna: 1034-ft above av. terrain, 967-ft, above ground.

Latitude Longitude 40° 97° 05' 55'

15"

Note: Latitude and longitude coordinates shown are based on the North American Datum of 1927 (NAD 27) as currently required by the Mass Media Bureau of the FCC.

Ownership: Colins Broadcasting Co. (Group Owner).

Began Operation: March 7, 2002. Standard Definition. Operating under Special Temporary Authority at 0.534-kw max, visual.

Personnel:

Steve Morris, Vice President & General Manager.

Anita Wragge, Promotion Director.

Mike Wallace, Production Manager.

Rokie Johnson, Traffic Manager.

Mark Baumert, News Director.

Jerry Fuehrer, Chief Engineer.

Cheryl Alkire, Business Manager.

Scott Swinson, Program Director.

City of License: Superior. Station DMA: Lincoln & Hastings-Keamey, NE. Rank: 103.

KSNB-TV Ch. 4 (Satellite of KTVG, Grand Island)

Network Service: FOX.

Licensee: Colins Broadcasting Co., 205 S. West St., Suite A, Visalia, CA 93291

Studio: 1078 25 Road, Axtell, NE 68924.

Mailing Address: Box 220, Keamey, NE 68848. Phone: 308-743-2494. Fax: 308-743-2644.

Technical Facilities: Channel No. 4 (66-72 MHz), Authorized power: 100-kw visual, 10-kw aural. Antenna: 1109-ft above av. terrain, 1040-ft. above ground, 2774-ft. above sea level

Latitude Longitude

Transmitter: 5-mi. NW of Superior

Digital Facilities: Channel No. 34 (590-596 MHz). Power: 1000-kw max. visual. Antenna: 1034-ft above av. terrain, 967-ft. above ground.

Latitude Longitude 979

FCC Digital File Number: BPCDT-19991004ABO. Granted: November 30, 1999.

Note: Latitude and longitude coordinates shown are based on the North American Datum of 1927 (NAD 27) as currently required by the Mass Media Bureau of the FCC.

Satellite Earth Station: Transmitter RCA; Prodelin, 5-meter; Standard Components receivers.

News Services: WSI, National Weather Service, Conus, AP, ABC NewsOne.

Ownership: Colins Broadcasting Co. (Group Owner).

Began Operation: October 1, 1965.

Represented (sales): Petry Television Inc.

Represented (engineering): Denny & Associates PC:

Personnel:

Steve Morris, Vice President & General Manager

Mike Wallace, Production Manager.

Roxle Johnson, Traffic Manager.

Anita Wragge, Public Affairs Director.

Mark Baumert, News Director.

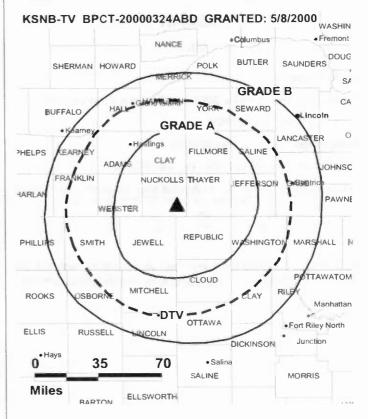
Jerry Fuehrer, Chief Engineer.

Tim Williams, Chief Operator.

Cheryl Alkire, Business Manager.

Scott Swinson, Program Director.

Rates: On request.



© 2005 Warren Communications News

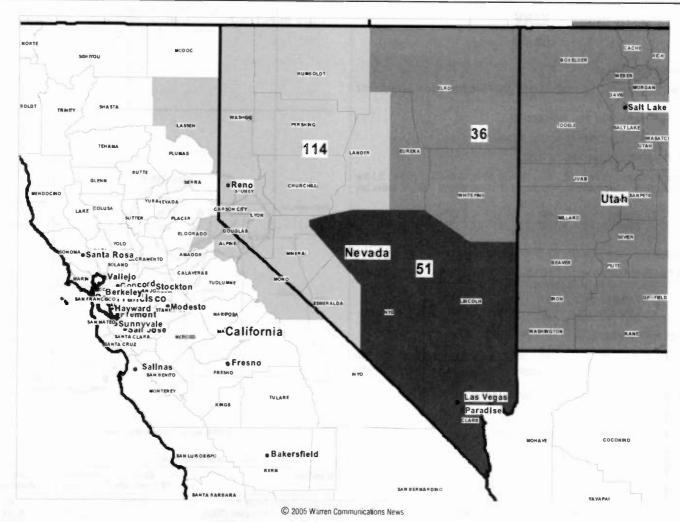
City of License: Superior. Station DMA: Lincoln & Hastings-Kearney, NE. Rank: 103.

GrandTotal	Cable	Non-cable	Total
	TV Households	TV Households	TV Households
Estimated Station Totals * Average Weekly Circulation (2004) Average Dally Circulation (2004)	136,940 21,168	44,270 6,985	181,210 28,153 7,454

Station DMA Total	Cable	Non-cable	Total
	TV Households	TV Households	TV Households
EstImated Station Totals * Average Weekly Circulation (2004) Average Daily Circulation (2004)	121,470 18,625	30,420 5,901	151,890 24,526 6,877

Other DMA Total	Cable	Non-cable	Total
	TV Households	TV Households	TV Households
Estimated Station Totals * Average Weekly Circulation (2004) Average Daily Circulation (2004)	15,470 2,543	13,850 1,084	29,320 3,627 577

^{*}Estimated station totals are sums of the Nielsen TV and Cable TV household estimates for each county in which the station registers viewing of more than 5% as per the Nielsen Survey Methods.



MARKET	NIELSEN DMA TV HOUSEHOLDS	RANK	
Salt Lake City, UT		36	
Las Vegas, NV.		51	
Reno, NV	246,700	114	

MARKET AREA COMMERCIAL STATIONS

KBJN (3); KCSG (4); KENV (10); KJZZ-DT (46); KJZZ-TV (14); KPNZ (24); KSL-DT (38); KSL-TV (5); KSTU-DT (28); KSTU (13); KTMW (20); KTVX-DT (Ch. 40); KTVX (4); KUPX-DT (28); KUPX (16); KUSG-DT (9); KUSG (12); KUTF-DT (3); KUTV-DT (34); KUVV (2); KUWB-DT (48); KUWB (30)

KBLR (39); KFBT-DT (29); KFBT (33); KINC-DT (16); KINC (15); KLAS-DT (7); KLAS-TV (8); KMCC (34); KTNV-DT (12); KTNV (13); KVBC-DT (2); KVBC (3); KVVU-DT (24); KVVU-TV (5); KVWB-DT (22); KVWB (21)

KAME-DT (22); KAME-TV (21); KOLO-DT (23); KOLO-TV (8); KREN-DT (26); KREN-TV (27); KRNV-DT (7); KRNV (4); KRXI-DT (44); KRXI-TV (11); KTVN-DT (13); KTVN (2); KWNV (7)

Nevada <u>Digital</u> Station Totals a	s of Decer	f December 1, 2		
	VHF	UHF	TOTAL	
Commercial Television	5	8	13	
Educational Television	1	1	2	
	6	9	15	

Nevada Analog Station Totals as of	Dece	mber 1	, 2004
	VHF	UHF	TOTAL
Commercial Television	11	7	18
Educational Television	2	0	2
	13	7	20

KENV Ch. 10

Network Service: NBC.

Licensee: Ruby Mountain Broadcasting Co., 1500 Foremaster Lane, Las Vegas, NV

89102

Studio: 1025 Chilton Circle, Elko, NV 89801.

Mailing Address: 1025 Chilton Circle, Elko, NV 89801.

Phone: 775-777-8500. Fax: 775-777-7758

Technical Facilities: Channel No. 10 (192-198 MHz). Authorized power: 3.1-kw visual. Antenna: 1850-ft above av. terraln, 66-ft. above ground, 7441-ft. above sea

level.

Latitude 40° 41' 53 Longitude 115° 54' 13

Transmitter: Grindstone Mountain, 12-mi. SW of Elko.

Digital Facilities: Channel No. 8 (180-186 MHz). Power: 3.1-kw visual. Antenna: 1827-ft above av. terrain, 43-ft. above ground.

Latitude 40° 41' 52.5" Longitude 115° 54' 13"

FCC Digital File Number: BPCDT-19991029AEC. Granted: February 22, 2001.

Note: Latitude and longitude coordinates shown are based on the North American Datum of 1927 (NAD 27) as currently required by the Mass Media Bureau of the FCC.

Ownership: Sunbelt Communications Co. (Group Owner).

Began Operation: March 25, 1997.

Represented (engineering): Hammett & Edison Inc.

Personnel:

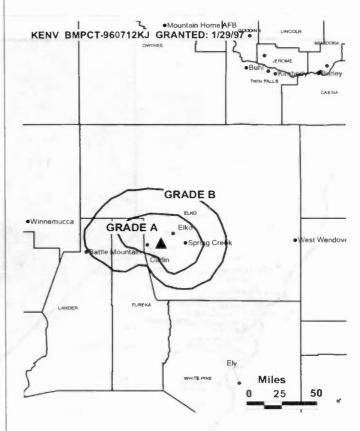
Steve Galvin, Chief Engineer.

Rates: On request.

City of License: Elko. Station DMA: Salt Lake City, UT. Rank: 36.

Television & Cable Factbook: ONLINE

For information, call 800-771-9202 www.factbookonline.com



© 2005 Warren Communications News

GrandTotal	Cable	Non-cable	Total
	TV Households	TV Households	TV Households
Estimated Station Totals * Average Weekly Circulation (2004) Average Dally Circulation (2004)	6,290 3,585	9,100 2,575	15,390 6,160 3,124

Station DMA Total	Cable	Non-cable	Total
	TV Households	TV Households	TV Households
Estimated Station Totals * Average Weekly Circulation (2004) Average Daily Circulation (2004)	6,290 3,585	9,100 2,575	15,390 6,160 3,124

 $^{^{\}rm n} \text{Estimated station totals are sums of the Nielsen TV and Cable TV household estimates for each county in which the station registers viewing of more than 5% as per the Nielsen Survey Methods.}$

KBJN

Ch. 3

(Satellite of KVBC, Las Vegas)

Network Service: NBC

Grantee: Valley Broadcasting Co., 1500 Foremaster Lane, Las Vegas, NV 89101.

Mailing Address: 417 W. Plumb Lane, Reno, NV 89509.

Phone: 775-786-7600.

Technical Facilities: Channel No. 3 (60-66 MHz). Authorized power: 100-kw visual. Antenna: 887-ft above av. terrain, 102-ft. above ground, 2421-ft. above sea level.

Latitude Longitude 39°

15'

Holds CP for change to 1.08-kw visual, 914-ft above av. terrain, 49-ft. above ground, 7959-ft. above sea level; lat. $39^{\circ}14'46"$, long. $114^{\circ}55'36"$, BMPCT-20010223ABJ.

Transmitter: Squaw Peak, approx. 1.2-mi. NW of Ely.

Note: Latitude and longitude coordinates shown are based on the North American Datum of 1927 (NAD 27) as currently required by the Mass Media Bureau of the FCC.

Ownership: Sunbelt Communications Co. (Group Owner).

Began Operation: July 9, 2001. Transfer of control from Kaleidoscope Foundation to Equity Broadcasting Corp. approved by FCC September 3, 1998. Sale to Harris Broadcasting Co. by Equity Broadcasting Corp. approved by FCC August 16, 1999. Sale to present owner by Harris Broadcasting Co. approved by FCC December 13, 2003.

City of License: Ely. Station DMA: Salt Lake City, UT. Rank: 36.

Nevada -- Henderson

KVVU-DT Ch. 24

Network Service: FOX.

Licensee: KVVU Broadcasting Corp., 1716 Locust St., Des Moines, IA 50309

Studio: 25 TV5 Dr., Henderson, NV 89014.

Mailing Address: 25 TV 5 Dr., Henderson, NV 89014.

Phone: 702-435-5555; 702-436-8256. Fax: 702-451-4220.

E-mail: sjudkins@kvvutv.com Web Site: http://www.kvvutv.com

Technical Facilities: Channel No. 24 (530-536 MHz). Authorized power: 86-kw visual, aural. Antenna: 1261-ft above av. terrain, 170-ft. above ground, 3529-ft. above sea level.

Latitude Longitude

Note: Latitude and longitude coordinates shown are based on the North American Datum of 1927 (NAD 27) as currently required by the Mass Media Bureau of the FCC.

Ownership: Meredith Corp. (Group Owner).

Began Operation: November 11, 2002. Standard Definition.

Represented (legal): Dow, Lohnes & Albertson PLLC.

Personnel:

Terri Peck, Director of Marketing & Creative Services.

Susan Lucas, Vice President & General Manager.

Gary Prager, Production Manager.

Tondi Hobaica, Research Director.

Denise Logue, Traffic Manager.

Jill Saarela, General Sales Manager

Troy Carlson, Local Sales Manager.

Todd Brown, Local Sales Manager.

Henry Krajewski, National Sales Manager.

Mark Neerman, News Director.

Jack Smith, Englneering Director.

Monte Wagner, Business Manager.

City of License: Henderson. Statlon DMA: Las Vegas, NV. Rank: 51.

KVVU-TV

Ch. 5

Network Service: FOX.

Licensee: KVVU Broadcasting Corp., 1716 Locust St., Des Moines, IA 50309

Studio: 25 TV5 Dr., Henderson, NV 89014.

Mailing Address: 25 TV5 Dr., Henderson, NV 89014.

Phone: 702-435-5555. Fax: 702-451-4220.

E-mail: 5newsdesk@kvou.com

Web Site: http://www.kvvutv.com

Technical Facilities: Channel No. 5 (76-82 MHz). Authorized power: 100-kw visual, 20-kw aural. Antenna: 1190-ft above av. terrain, 139-ft. above ground, 3499-ft.

above sea level.

Latitude 36° 00' 26' Longitude 115° 00' 23'

Transmitter: Black Mountain, 2-mi. SW of Henderson.

Digital Facilities: Channel No. 24 (530-536 MHz). Power: 86-kw visual, aural. Antenna: 1261-ft above av. terrain, 170-ft. above ground, 3529-ft. above sea level.

Latitude 36° 26' 26' 26' 26'

FCC Digital File Number: BPCDT-19991027ADC, Granted: August 29, 2001.

Note: Latitude and longitude coordinates shown are based on the North American Datum of 1927 (NAD 27) as currently required by the Mass Media Bureau of the FCC.

Multichannel TV Sound: Stereo only.

Satellite Earth Stations: Transmitter RCA; AFC, 3.5-meter Ku-band; Simulsat, 5-meter C-band; Standard Communications, M/A-Com receivers.

News Service: UPI.

Ownership: Meredith Corp. (Group Owner).

Began Operation: September 10, 1967. Sale to present owner by John W. Carson, et al., approved by FCC April 5, 1985 (Television Digest, Vol. 25:3). Sale to John W. Carson, et al., by William H. Hemstadt, et al., approved by FCC March 30, 1979 (Vol. 18:25, 19:14, 16). Sale to William H. Hemstadt, et al., approved by FCC September 1,1971. Sale to Levin-Townsend Enterprises by Chris Vanda approved by FCC May 1, 1969 (Vol. 9:18).

Represented (sales): TeleRep Inc.

Represented (legal): Dow, Lohnes & Albertson PLLC.

Personnel:

Susan Lucas, Vice President & General Manager.

Terri Peck, Director of Marketing & Creative Services.

Gary Prager, Production Manager.

Tondi Hobaica, Director of Research.

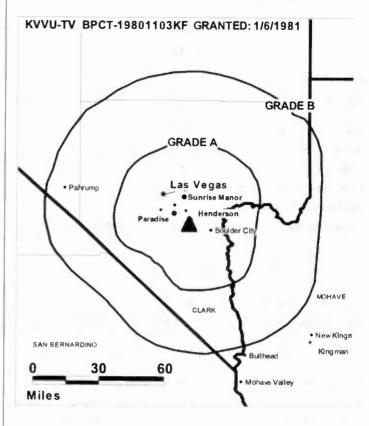
Denise Logue, Traffic Manager.

Jill Saarela, General Sales Manager.

Troy Carlson, Local Sales Manager.

Todd Brown, Local Sales Manager,

Henry Krajewski, National Sales Manager.



© 2005 Warren Communications News

Mark Neerman, News Director.

Jack Smith, Engineering Director.

Monte Wagner, Business Manager.

Rates: On request.

City of License: Henderson. Station DMA: Las Vegas, NV. Rank: 51.

GrandTotal	Cable	Non-cable	Total
	TV Households	TV Households	TV Households
Estimated Station Totals * Average Weekly Circulation (2004) Average Daily Circulation (2004)	479,660 261,178	1 61 ,600 80,093	641,260 341,271 137,795
Station OMA Total	Cable	Non-cable	Total
	TV Households	TV Households	TV Households
Estimated Station Totals * Average Weekly Circulation (2004) Average Daily Circulation (2004)	438,760 258,560	161,600 80,093	600,360 338,653 137,141
Other OMA Total	Cable	Non-cable	Total
	TV Households	TV Households	TV Households
Estimated Station Totals * Average Weekly Circulation (2004) Average Daily Circulation (2004)	40,900 2,618	0	40,900 2,618 654

^{*}Estimated station totals are sums of the Nielsen TV and Cable TV household estimates for each county in which the station registers viewing of more than 5% as per the Nielsen Survey Methods.

KFBT Ch. 33

Network Service: IND.

Licensee: Sinclair Communications Inc., 10760 Beaver Dam Rd., Cockeysville, MD 21030.

Studio: 3830 S. Jones Blvd., Las Vegas, NV 89103

Mailing Address: 3830 S. Jones Blvd., Las Vegas, NV 89103.

Phone: 702-873-0033; 702-382-2121. Fax: 702-873-1233

E-mail: rwelsbord@kfbt.sbgnet.com Web Site: http://www.kfbt33.com

Technical Facilities: Channel No. 33 (584-590 MHz). Authorized power: 1349-kw max. visual. Antenna: 1906-ft above av. terrain, 174-ft. above ground, 4494-ft. above sea level.

a level.

Latitude 35° 56' 44' Longitude 115° 02' 31'

Transmitter: 1,03-mi. NE of Black Mountain.

Digital Facilities: Channel No. 29 (560-566 MHz). Power: 1000-kw max. visual. Antenna: 1256-ft above av. terrain, 199-ft. above ground, 3539-ft. above sea level.

Latitude 36° 00' 28' Longitude 115° 00' 24'

FCC Digital File Number: BPCDT-19991101AKC. Granted: January 26, 2001.

Note: Latitude and longitude coordinates shown are based on the North American Datum of 1927 (NAD 27) as currently required by the Mass Media Bureau of the FCC.

Satellite Earth Station: Comtech, C-band; Harris receivers.

Ownership: Sinclair Broadcast Group Inc. (Group Owner).

Began Operation: August 1, 1989. Sale to ACME Television Holdings LLC by Channel 33 Inc. approved by FCC December 18, 1997. Sale to present owner by ACME approved by FCC February 23, 2000.

Represented (sales): Millennium Sales & Marketing

Personnel:

Rob Weisbord, General Manager

Eric Dahl, Promotion Director.

Maggy Leak, Traffic Manager.

Sonya Maxwell, Director of Sales & Station Manager.

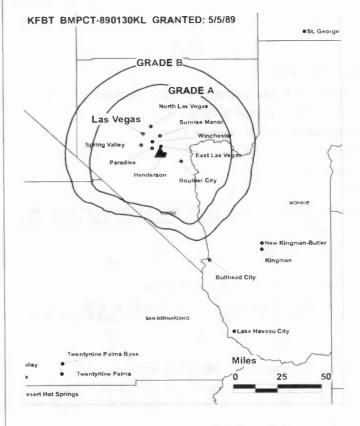
Christopher Cohen, General & National Sales Manager.

Tia Rongavill, Local Sales Manager.

Misti Morgan, Local Sales Manager.

Janet Noll, Local Sales Manager.

Greg Ferris, Chief Engineer.



© 2005 Warren Communications News

Kendra Stronoch, Business Manager.

Tina Miller, Program Director.

Highest 30 Sec. Rate: \$225.

City of License: Las Vegas, Station DMA: Las Vegas, NV. Rank: 51.

Circulation © 2004 Nielsen. Coverage based on Nielsen study.

GrandTotal	Cable	Non-cable	Total
	TV Households	TV Households	TV Households
Estimated Station Totals * Average Weekly Circulation (2004) Average Daily Circulation (2004)	436,460 85,983	149,040 27,125	585,500 113,108 34,544

Station OMA Total	Cable	Non-cable	Total
	TV Households	TV Households	TV Households
Estimated Station Totals * Average Weekly Circulation (2004) Average Daily Circulation (2004)	436,460 85,983	149,040 27,125	585,500 113,108 34,544

*Estimated station totals are sums of the Nielsen TV and Cable TV household estimates for each county in which the station registers viewing of more than 5% as per the Nielsen Survey Methods.

Nevada — Las Vegas

KFBT-DT Ch. 29

Network Service: IND.

Licensee: Channel 33 Inc., 10760 Beaver Dam Rd., Cockeysville, MD 21030.

Studio: 3830 S. Jones Blvd., Las Vegas, NV 89103.

Mailing Address: 3830 S. Jones Blvd., Las Vegas, NV 89103. Phone: 702-873-0033; 702-382-2121. Fax: 702-873-1233.

E-mail: rweisbord@kfbt.sbgnet.com Web Site: http://www.kfbt33.com

Technical Facilities: Channel No. 29 (560-566 MHz). Authorized power: 1000-kw max. visual. Antenna: 1256-ft above av. terrain, 199-ft. above ground, 3539-ft. above sea level.

Latitude Longitude

36°

00'

28

Note: Latitude and longitude coordinates shown are based on the North American Datum of 1927 (NAD 27) as currently required by the Mass Media Bureau of the FCC.

Ownership: Sinclair Broadcast Group Inc. (Group Owner).

Began Operation: Station operating; no on-air date.

Represented (sales): Millennium Sales & Marketing.

Personnel:

Rob Weisbord, General Manager.

Eric Dahl, Promotion Director.

Maggy Leak, Traffic Manager.

Sonya Maxwell, Station Manager & Director of Sales.

Christopher Cohen, General & National Sales Manager.

Janet Noll, Local Sales Manager.

Tia Rongavill, Local Sales Manager.

Misti Morgan, Local Sales Manager.

Greg Ferris, Chief Engineer.

Kendra Stronoch, Business Manager.

Tina Miller, Program Director.

City of License: Las Vegas. Station DMA: Las Vegas, NV. Rank: 51.

KINC Ch. 15

Network Service: UNV.

Licensee: Entravision Holdings LLC, 11900 Olympic Blvd., Suite 590, Los Angeles, CA 90064.

Studio: 500 Pilot Rd., Sulte D, Las Vegas, NV 89119.

Mailing Address: 500 Pilot Rd., Suite D, Las Vegas, NV 89119.

Phone: 702-434-0015. Fax: 702-434-2977.

Web Site: http://www.kinc-tv15.com

Technical Facilities: Channel No. 15 (476-482 MHz). Authorized power: 1145-kw max. visual. Antenna: 1850-ft above av. terrain, 125-ft. above ground, 4446-ft. above sea level.

Latitude 35° 56' 44" Longitude 115° 02' 31"

Transmitter: KFBT tower on Black Mountain

Digital Facilities: Channel No. 16 (482-488 MHz). Power: 200-kw max. visual. Antenna: 1872-ft above av. terraln, 125-ft. above ground.

Latitude 35° 56' 46" Longitude 115° 02' 34"

FCC Digital File Number: BPCDT-19991029ACP. Granted: November 24, 2000.

Note: Latitude and longitude coordinates shown are based on the North American Datum of 1927 (NAD 27) as currently required by the Mass Media Bureau of the FCC.

Ownership: Entravision Communications Corp. (Group Owner).

Began Operation: July 15, 1995 Represented (sales): Univision.

Represented (legal): Thompson, Hine & Flory.

Personnel:

Gabriel Quiroz, General Manager & Business Manager.

Aaron Thomas, Traffic Manager.

Tim Foster, General Sales Manager.

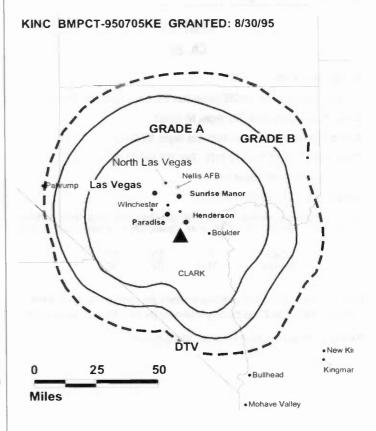
David Fish, National Sales Manager.

Juan Aviles, News Director.

John Garcia, Chief Englneer.

Highest 30 Sec. Rate: \$400.

City of License: Las Vegas. Station DMA: Las Vegas, NV. Rank: 51.



© 2005 Warren Communications News

GrandTotal	Cable TV Households	Non-cable TV Households	Total TV Households
Estimated Station Totals *	0	149,040	149,040
Average Weekly Circulation (2004) Average Daily Circulation (2004)	0	28,765	28,765 9,390
			7

Station DMA Total	Cable TV Households	Non-cable TV Households	Total TV Households
Estimated Station Totals *	0	149,040	149,040
Average Weekly Circulation (2004) Average Daily Circulation (2004)	0	28,765	28,765 9,390

^{*}Estimated station totals are sums of the Nielsen TV and Cable TV household estimates for each county in which the station registers viewing of more than 5% as per the Nielsen Survey Methods.

KINC-DT

Ch. 16

Network Service: UNV.

Grantee: Entravision Holdings LLC, 11900 Olympic Blvd., Suite 590, Los Angeles, CA 90064.

Studio: 500 Pilot Rd., Suite D, Las Vegas, NV 89119.

Malling Address: 500 Pilot Rd., Suite D, Las Vegas, NV 89119.

Phone: 702-434-0015. Fax: 702-434-0527.

Web Site: http://www.kinc-tv15.com

Technical Facilities: Channel No. 16 (482-488 MHz). Authorized power: 200-kw max. visual. Antenna: 1872-ft above av. terrain, 125-ft. above ground.

Latitude Longitude 35° 115°

56' 02'

Note: Latitude and longitude coordinates shown are based on the North American Datum of 1927 (NAD 27) as currently required by the Mass Media Bureau of the FCC.

Ownership: Entravision Communications Corp. (Group Owner).

Began Operation: Station operating under Special Temporary Authority; no on-air date

Personnel:

Gabriel Quiroz, General Manager & Business Manager.

Aaron Thomas, Traffic Manager.

Tim Foster, General Sales Manager.

David Fish, National Sales Manager.

Juan Aviles, News Director.

John Garcia, Chief Engineer.

City of License: Las Vegas. Station DMA: Las Vegas, NV. Rank: 51.

KLAS-DT

Ch. 7

Network Service: CBS

Licensee: KLAS Inc., 3228 Channel 8 Dr., Las Vegas, NV 89109.

Studio: 3228 Channel 8 Dr., Las Vegas, NV 89109 Mailing Address: Box 15047, Las Vegas, NV 89114.

Phone: 702-792-8888. Fax: 702-792-2977.

E-mail: eneilson@klastv.com Web Site: http://www.klastv.com

Technical Facilities: Channel No. 7 (174-180 MHz). Authorized power: 26.4-kw visual. Antenna: 1962-ft above av. terrain, 236-ft. above ground.

Latitude Longitude

115°

02'

33'

Transmitter: Black Mountain, 16 miles SE of Las Vegas.

Note: Latitude and longitude coordinates shown are based on the North American Datum of 1927 (NAD 27) as currently required by the Mass Media Bureau of the FCC.

Multichannel TV Sound: Stereo only.

Satellite Earth Stations: Transmitter Harris; Scientific-Atlanta, 4.6-meter C-band; DH Satellite, 5-meter Ku-band; Anixter, 5-meter C-band; Scientific-Atlanta, 7meter C-band; Microdyne, 7-meter C-band; Microdyne receivers.

SNG Mobile Dish: SatCom, 2.4-meter Ku-band.

News Services: UPI, NIWS, Conus, AP.

Ownership: Landmark Communications Inc. (Group Owner).

Began Operation: April 1, 2000.

Represented (sales): Continental Television Sales.

Personnel:

Emily Neilson, President & General Manager.

Lee Minard, Promotion Director.

Brenda Coburn, Traffic Manager.

Russell Garcia, Studio Operations Technician.

Linda Bonnici, Vice President of Sales.

Michael Watkins, General Sales Manager.

Dan Schwarz, Local Sales Manager.

Tamara Chase, National Sales Manager.

Bob Stoldal, Vice President of News Operations.

Doug Kramer, Chief Engineer.

Kathy Kramer, Research & Program Director.

Rates: On request.

City of License: Las Vegas. Station DMA: Las Vegas, NV. Rank: 51.

KLAS-TV Ch. 8

Network Service: CBS.

Licensee: Landmark Television Inc., 3228 Channel 8 Dr., Las Vegas, NV 89109

Studio: 3228 Channel 8 Dr., Las Vegas, NV 89109.

Mailing Address: Box 15047, Las Vegas, NV 89114.

Phone: 702-792-8888. Fax: 702-792-2977.

E-mail: eneilson@klastv.com
Web Site: http://www.klastv.com

Technical Facilities: Channel No. 8 (180-186 MHz). Authorized power: 316-kw max. & 288-kw horizontal visual, 63.2-kw & 57.5-kw horizontal aural. Antenna: 2000-ft above av. terrain, 271-ft. above ground, 4606-ft. above sea level.

Latitude 35° 56' 44' Longitude 115° 02' 33'

Transmitter: Black Mountain, 7-mi. from Henderson.

Digital Facilities: Channel No. 7 (174-180 MHz). Power: 26.4-kw visual. Antenna: 1962-ft above av. terrain, 236-ft. above ground.

Latitude 35° 56' 44" Longitude 115° 02' 33"

FCC Digital File Number: BMPCDT-20000203AAJ. Granted: April 04, 2000.

Note: Latitude and longitude coordinates shown are based on the North American Datum of 1927 (NAD 27) as currently required by the Mass Media Bureau of the FCC.

Satellite Earth Stations: Transmitter Harris; Scientific-Atlanta, 4.6-meter C-band; DH Satellite, 5-meter Ku-band; Anixter, 5-meter C-band; Scientific-Atlanta, 7-meter C-band; Microdyne, 7-meter C-band; Microdyne receivers.

SNG Mobile Dish: SatCom, 2.4-meter Ku-band.

News Services: UPI, NIWS, Conus, AP.

Ownership: Landmark Communications Inc. (Group Owner).

Began Operation: July 8, 1953. Sale to Hughes Tool Co. by H. M. Greenspun and Las Vegas Sun approved by FCC February 14, 1968 (Television Digest, Vol. 8:8, 9). Sale to present owner by the estate of Howard R. Hughes approved by FCC May 15, 1978 (Vol. 18:7).

Represented (sales): Continental Television Sales.

Represented (legal): Hogan & Hartson LLP.

Personnel:

Emily Nellson, President & General Manager.

Lee Minard, Promotions Director.

Brenda Coburn, Traffic Manager.

Russell Garcia, Studio Operations Technician.

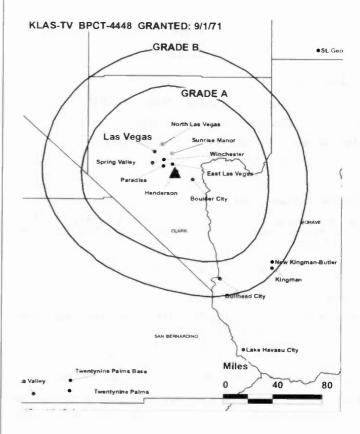
Michael Watkins, General Sales Manager,

Linda Bonnici, Vice President of Sales.

Dan Schwarz, Local Sales Manager.

Tamara Chase, National Sales Manager.

Bob Stoldal, Vice President of News Operations.



© 2005 Warren Communications News

Terry Agresti, Chief Engineer.

Kathy Kramer, Program & Research Director.

Rates: On request.

City of License: Las Vegas. Station DMA: Las Vegas, NV. Rank: 51.

Circulation © 2004 Nielsen. Coverage based on Nielsen study.

Grandiotal	TV Households	TV Households	Total TV Households
Estimated Station Totals * Average Weekly Circulation (2004) Average Dally Circulation (2004)	438,760 317,802	188,790 95,351	627,550 413,153 216,740
Station DMA Total	Cable TV Households	Non-cable TV Households	Total TV Households
Estimated Station Totals * Average Weekly Circulation (2004) Average Daily Circulation (2004)	438,760 317,802	161,600 93,040	600,360 410,842 216,359
Other DMA Tetal	0.11	M- 11	

Non achie

Other DMA Total	Cable TV Households	Non-cable TV Households	Total TV Households
Estimated Station Totals *	0	27,190	27,190
Average Weekly Circulation (2004) Average Daily Circulation (2004)	0	2,311	2,311 381

^{*}Estimated station totals are sums of the Nielsen TV and Cable TV household estimates for each county in which the station registers viewing of more than 5% as per the Nielsen Survey Methods.

KTNV Ch. 13

Network Service: ABC.

Licensee: Journal Broadcast Corp., Box 693, Milwaukee, WI 53201.

Studio: 3355 S. Valley View Blvd., Las Vegas, NV 89102.

Mailing Address: 3355 S. Valley View Blvd., Las Vegas, NV 89102.

Phone: 702-876-1313. Fax: 702-871-1961. E-mail: oswald@journalbroadcastgroup.com

Web Site: http://www.ktnv.com

Technical Facilities: Channel No. 13 (210-216 MHz). Authorized power: 316-kw visual, 15.8-kw aural. Antenna: 2000-ft above av. terrain, 268-ft. above ground, 4603-ft. above sea level.

J attaced

Latitude 35° 56' 45' Longitude 115° 00' 35

Transmitter: 15.1-mi. SSE of Las Vegas, Black Mountain.

Digital Facilities: Channel No. 12 (204-210 MHz). Power: 16-kw visual. Antenna: 2001-ft above av. terrain, 227-ft. above ground.

Latitude 35° Longitude 115°

FCC Digital File Number: BPCDT-19991101AKE. Granted: March 09, 2001

Note: Latitude and longitude coordinates shown are based on the North American Datum of 1927 (NAD 27) as currently required by the Mass Media Bureau of the FCC.

Multichannel TV Sound: Stereo only.

Satellite Earth Stations: Transmitter Harris; RCA, 3-meter Ku-band; DX Antenna, 3-meter C-band; Andrew, 4.5-meter C-band; Microdyne, 5-meter C-band; Andrew, 7-meter C-band; Standard Electronics, Scientific-Atlanta, RCA, DX Engineering, Avantek receivers.

News Services: AP, ABC NewsOne.

Ownership: Journal Communications Inc. (Group Owner).

Began Operation: May 4, 1956. Sale to Adelson group by Albert Zugsmith interests approved by FCC November 20, 1957 (Television Digest, Vol. 13:34, 42, 47). Sale to Nevada Broadcasters Fund Inc. by Mervyn L. & Nathan Adelson and Irwin A. Molasky approved by FCC November 5, 1959 (Vol. 15:42, 45). Interim authorization granted August 9, 1967 to Ch. 13 of Las Vegas Inc. CP granted to Talmac Inc. April 16, 1969 (Vol. 9:15). Positive control by Williams Family Group approved by FCC July 11, 1974. Sale to present owner approved by FCC June 29, 1979 (Vol. 19:8).

Represented (sales):

Represented (legal): Crowell & Moring LLP.

Personnel:

Jim Prather, General Manager.

Steven South, General Sales Manager.


Angela Smith, Local Sales Manager.

Rosllyn Smith, National Sales Manager.

Denise Clodjeaux, News Director.

Terry Cooper, Business Manager.

Maria Shea, Program Director.



© 2005 Warren Communications News

Jim Koonce, Marketing & Promotion Director

Greg Rogers, Technical Operations Manager.

Ron Adair, Engineering & Operations Director.

Rates: On request.

City of License: Las Vegas, Station DMA: Las Vegas, NV. Rank: 51.

Circulation © 2004 Nielsen. Coverage based on Nielsen study.

GrandTotal	Cable TV Households	Non-cable TV Households	Total TV Households
Estimated Station Totals * Average Weekly Circulation (2004) Average Daily Circulation (2004)	459,470 265,691	161,600 81,346	621,070 347,037 144,080

Station OMA Total	Cable	Non-cable	Total
	TV Households	TV Households	TV Households
Estimated Station Totals * Average Weekly Circulation (2004) Average Daily Circulation (2004)	438,760 263,12 3	161,600 81,346	600,360 344,469 143,811

ı	Other OMA Total	Cable TV Households	Non-cable TV Households	Total TV Households
	Estimated Station Totals * Average Weekly Circulation (2004) Average Dally Circulation (2004)	20,710 2,568	0	20,710 2,568 269

*Estimated station totals are sums of the Nielsen TV and Cable TV household estimates for each county in which the station registers viewing of more than 5% as per the Nielsen Survey Methods.

KTNV-DT Ch. 12

Network Service: ABC.

Licensee: Journal Broadcast Corp., 3355 S. Valley View Blvd., Las Vegas, NV 89102.

Studio: 3355 S. Valley View Blvd., Las Vegas, NV 89102.

Mailing Address: 3355 Valley View Blvd., Las Vegas, NV 89102.

Phone: 702-876-1313. Fax: 702-817-1961. E-mail: adair@journalbroadcastgroup.com

Web Site: http://www.ktnv.com

Technical Facilities: Channel No. 12 (204-210 MHz). Authorized power: 16-kw visual. Antenna: 2001-ft above av. terrain, 227-ft. above ground.

Latitude Longitude

35° 115°

Note: Latitude and longitude coordinates shown are based on the North American Datum of 1927 (NAD 27) as currently required by the Mass Media Bureau of the FCC. Ownership: Journal Communications Inc. (Group Owner).

Began Operation: Station operating; no on-air date.

Jim Prather, Vice President & General Manager.

Ron Adair, Broadcast Operations & Engineering Director.

Steven Smith, General Sales Manager.

Angela Smith, Local Sales Manager.

Denise Clodjeaux, News Director.

Terry Cooper, Business Manager.

Maria Shea, Program Director.

Jim Koonce, Marketing & Promotion Director.

Greg Rogers, Technical Operations Manager.

Rosilyn Smith, National Sales Manager.

City of License: Las Vegas. Station DMA: Las Vegas, NV. Rank: 51.

KVBC

Ch. 3

(Operates satellite KBJN, Ely)

Network Service: NBC

Licensee: Valley Broadcasting Co., Box 44169, Las Vegas, NV 89116.

Studio: 1500 Foremaster Lane, Las Vegas, NV 89101 Mailing Address: Box 44169, Las Vegas, NV 89116.

Phone: 702-642-3333. Fax: 702-657-5455.

E-mail: ggreenberg@kvbc.com Web Site: http://www.kvbc.com

Technical Facilities: Channel No. 3 (60-66 MHz). Authorized power: 100-kw visual, 17.4-kw aural. Antenna: 1275-ft above av. terrain, 257-ft. above ground, 3594-ft.

above sea level

Latitude 36° 00' 30" Longitude 115° 00' 20"

Holds CP for change to 1266-ft above av. terrain, 230-ft. above ground, 3547-ft. above sea level; lat. 36° 00' 31", long. 115° 00' 17", BPCT-20020405ABI.

Transmitter: Black Mountain.

Digital Facilities: Channel No. 2 (54-60 MHz). Power: 27.7-kw visual. Antenna: 1260-ft above av. terrain, 203-ft. above ground, 3540-ft. above sea level.

Latitude 36° 00' 30' Longitude 115° 00' 20'

FCC Digital File Number: BPCDT-990617KE. Granted: November 24, 2000.

Note: Latitude and longitude coordinates shown are based on the North American Datum of 1927 (NAD 27) as currently required by the Mass Media Bureau of the FCC.

Multichannel TV Sound: Stereo only.

Satellite Earth Stations: Transmitter RCA; Andrew, 2.4-meter Ku-band; Paracom, 3.1-meter C-band; Prodelin, 5-meter C-band; Pinzone, DX Englneering receivers.

News Services: NBC News Channel, CNN Newsource, AP.

Ownership: Sunbelt Communications Co. (Group Owner)

Began Operation: January 23, 1955. Donrey Inc. lost license (Television Digest, Vol. 18:46; 19:19, 32). Began operation under present ownership September 30, 1979.

Represented (sales): Blair Television.

Represented (legal): Dow, Lohnes & Albertson PLLC.

Personnel:

Gene R. Greenberg, Vice President & General Manager.

Dale Wyman, Promotion Manager.

Pam Sewel, Traffic Manager.

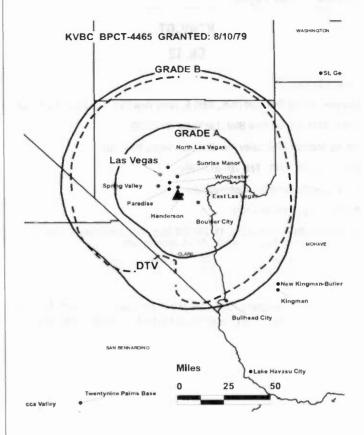
Paul Heine, Corporate Resource Director.

Leslie Fox Priest, Local Marketing Director.

Joanne Nasby, National Marketing Director.

Jamie loos, News Director.

Mark Guranlk, Chief Engineer.



© 2005 Warren Communications News

Shelly Goings, Business Manager.

Judy Reich, Program & Community Affairs Director.

Rates: On request.

City of License: Las Vegas. Station DMA: Las Vegas, NV. Rank: 51.

GrandTotal	Cable	Non-cable	Total
	TV Households	TV Households	TV Households
Estimated Station Totals * Average Weekly Circulation (2004) Average Dally Circulation (2004)	500,370 330,540	169,130 89,026	669,500 419,566 227,671

Station DMA Total	Cable	Non-cable	Total
	TV Households	TV Households	TV Households
Estimated Station Totals * Average Weekly Circulation (2004) Average Daily Circulation (2004)	438,760 319,201	161,600 88,604	600,360 407,805 224,867

Other DMA Total	Cable	Non-cable	Total
	TV Households	TV Households	TV Households
Estimated Station Totals * Average Weekly Circulation (2004) Average Daily Circulation (2004)	61,610 11,339	7,530 422	69,140 11,761 2,804

^{*}Estimated station totals are sums of the Nielsen TV and Cable TV household estimates for each county in which the station registers viewing of more than 5% as per the Nielsen Survey Methods.

KVBC-DT Ch. 2

Network Service: NBC.

Grantee: Valley Broadcasting Co., Box 44169, Las Vegas, NV 89116.

Studio: 1500 Foremaster Lane, Las Vegas, NV 89101. Mailing Address: Box 44169, Las Vegas, NV 89116.

Phone: 702-642-3333. Fax: 702-657-5455.

E-mail: ggreenberg@kvbc.com Web Site: http://www.kvbc.com

Technical Facilities: Channel No. 2 (54-60 MHz). Authorized power: 27.7-kw visual. Antenna: 1260-ft above av. terrain, 203-ft. above ground, 3540-ft. above sea level.

Latitude Longitude 36° 115° 00'

30" 20"

Transmitter: Section 25, T22S, R62E; Henderson.

Note: Latitude and longitude coordinates shown are based on the North American Datum of 1927 (NAD 27) as currently required by the Mass Media Bureau of the FCC.

Ownership: Sunbelt Communications Co. (Group Owner).

Began Operation: October 22, 2002. Operating under Special Temporary Authority at 10-kw visual.

Represented (sales): Blair Television.

Personnel:

Gene R. Greenberg, Vice President, General Manager.

Dale Wyman, Promotion Manager.

Pam Sewel, Traffic Manager.

Paul Heine, Corporate Resource Director.

Leslie Fox Priest, Local Marketing Director.

Joanne Nasby, National Marketing Director.

Jamie loos, News Director.

Mark Guranik, Chief Engineer.

Shelly Goings, Business Manager.

Judy Reich, Program & Continuity Affairs Director.

City of License: Las Vegas. Station DMA: Las Vegas, NV. Rank: 51.

KVWB Ch. 21

Network Service: WBN.

Licensee: KUPN Licensee LLC, 10706 Beaver Dam Rd., Cockeysville, MD 21030.

Studio: 3830 S. Jones Blvd., Las Vegas, NV 89103

Mailing Address: 3830 S. Jones Blvd., Las Vegas, NV 89103.

Phone: 702-382-2121. Fax: 702-382-1351.

E-mail: edahl@kvwb.sbgnet.com

Web Site: http://www.wblasvegas.com

Technical Facilities: Channel No. 21 (512-518 MHz), Authorized power: 2570-kw max. visual. Antenna: 1207-ft above av. terrain, 150-ft. above ground, 3491-ft. above sea level.

> 001 28" Latitude 36° Longitude 00' 24"

Transmitter: Off State Rte. 146, Henderson.

Digital Facilities: Channel No. 22 (518-524 MHz). Power: 630-kw max. visual Antenna: 1207-ft above av. terraln, 150-ft. above ground.

Latitude Longitude 115°

FCC Digital File Number: BPCDT-19991014ABL. Granted: November 24, 2000.

Note: Latitude and longitude coordinates shown are based on the North American Datum of 1927 (NAD 27) as currently required by the Mass Media Bureau of the FCC.

Multichannel TV Sound: Stereo and separate audio program.

Satellite Earth Stations: Transmitter Townsend; M/A-Com, 3.2-meter Ku-band; DX Engineering, 3.2-meter C-band; ChannelMaster, 3.2-meter C-band; Comtech, 5-meter C-band; Pinzone, M/A-Com, DX Engineering, ChannelMaster receivers.

Ownership: Sinclair Broadcast Group Inc. (Group Owner).

Began Operation: July 31, 1984.

Represented (sales): Millennium Sales & Marketing.

Represented (legal): Shaw Pittman.

Represented (engineering): Carl T. Jones Corp.

Personnel:

Rob Weisbord, General Manager.

Eric Dahl, Promotion Director.

Maggy Leak, Traffic Manager.

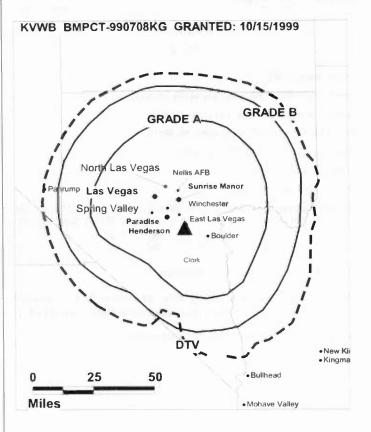
Sonia Maxwell, Station Manager & Sales Director.

Christopher Cohen, General & National Sales Manager.

Janet Noll, Local Sales Manager.

Tia RongavIII, Local Sales Manager.

Misti Morgan, Local Sales Manager.



© 2005 Warren Communications News

Greg Ferris, Chief Engineer.

Kendra Stronoch, Business Manager.

Tina Miller, Program Director

Average Dally Circulation (2004)

Rates: On request.

City of License: Las Vegas. Station DMA: Las Vegas, NV. Rank: 51.

GrandTotal	Cable	Non-cable	Total
	TV Households	TV Households	TV Households
Estimated Station Totals * Average Weekly Circulation (2004) Average Daily Circulation (2004)	438,760 151,698	161,600 53,628	600,360 205,326 71,330
Station OMA Total	Cable	Non-cable	Total
	TV Households	TV Households	TV Households

^{*}Estimated station totals are sums of the Nielsen TV and Cable TV household estimates for each county in which the station registers viewing of more than 5% as per the Nielsen Survey Methods.

KVWB-DT

Ch. 22

Network Service: WBN.

Licensee: KUPN Licensee LLC, 10706 Beaver Dam Rd., Cockeysville, MD 21030.

Studio: 3830 S. Jones Blvd., Las Vegas, NV 89103.

Mailing Address: 3830 S. Jones Blvd., Las Vegas, NV 89103.

Phone: 702-382-2121. Fax: 702-382-1351.

E-mail: edahl@kvwb.sbgnet.com

Web Site: http://www.wblasvegas.com

Technical Facilities: Channel No. 22 (518-524 MHz). Authorized power: 630-kw max.

visual. Antenna: 1207-ft above av. terrain, 150-ft. above ground.

Latitude Longitude 36° 115°

00'

28"

Note: Latitude and longitude coordinates shown are based on the North American Datum of 1927 (NAD 27) as currently required by the Mass Media Bureau of the FCC.

Ownership: Sinclair Broadcast Group Inc. (Group Owner).

Began Operation: Station operating; no on-air date.

Represented (sales): Millennium Sales & Marketing.

Personnel:

Rob Weisbord, General Manager.

Eric Dahl, Promotions Director.

Maggy Leak, Traffic Manager.

Sonia Maxwell, Station Manager & Sales Director.

Christopher Cohen, General & National Sales Manager.

Janet Noll, Local Sales Manager.

Tia Rongavill, Local Sales Manager.

Misti Morgan, Local Sales Manager.

Greg Ferris, Chief Engineer.

Kendra Stronoch, Business Manager.

Tina Miller, Program Director.

City of License: Las Vegas, Station DMA: Las Vegas, NV. Rank: 51.

KMCC

Ch. 34

Network Service: NBC.

Grantee: Mojave Broadcasting Co., 455 Capitol Mall, Sulte 604, Sacramento, CA 95814.

Studio: 3100 S. Needles Hwy., Suite 1700, Laughlin, NV 89029.

Mailing Address: 3100 S. Needles Hwy., Suite 1700, Laughlin, NV 89029.

Phone: 702-298-2222. Fax: 702-298-3495.

Technical Facilities: Channel No. 34 (590-596 MHz). Authorized power: 416-kw max. visual, aural. Antenna: -207-ft above av. terrain, 270-ft. above ground, 1507-ft. above sea level.

Latitude 35° 10' 008" Longitude 114° 38' 009"

Transmitter: Near Crossman Peak, 8.6-mi. ENE of Havasu City.

Digital Facilities: Channel No. 32 (578-584 MHz). Power: 1000-kw max. visual, aural. Antenna: 1991-ft above av. terrain, 1191-ft. above ground, 5403-ft. above sea level.

Latitude 35° 39' 007" Longitude 114° 18' 42"

FCC Digital File Number: BPCDT-20000907AGF. Granted: May 14, 2004.

Note: Latitude and longitude coordinates shown are based on the North American Datum of 1927 (NAD 27) as currently required by the Mass Media Bureau of the FCC.

Ownership: Mojave Broadcasting Co. (Group Owner).

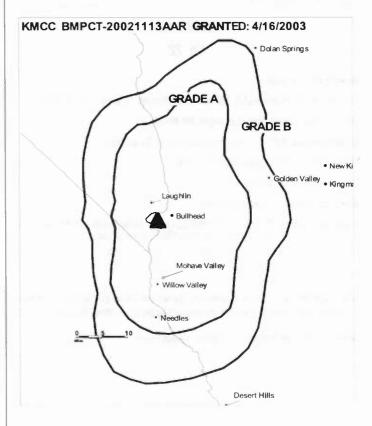
Began Operation: March 29, 2004. Sale to Cranston II LLC approved by FCC October 14, 2004, but not yet consummated.

Represented (legal): Wiley, Rein & Fielding.

Represented (engineering): DuTreil, Lundin & Rackley.

Personnel:

Bruce Clark, General Manager.



© 2005 Warren Communications News

Lynn Clark, Administrative Assistant.

Frank Haynes, Chief Engineer.

City of License: Laughlin. Station DMA: Las Vegas, NV. Rank: 51.

KBLR Ch. 39

Network Service: TMO.

Licensee: Summit Media LP, 7032 Valley Nails, Las Vegas, NV 89101.

Studio: 5000 W. Oakey, Suite B-2, Las Vegas, NV 89146.

Mailing Address: 5000 W. Oakey, Suite B-2, Las Vegas, NV 89146.

Phone: 702-258-0039. Fax: 702-258-0556 E-mail: webmaster@telemundo39.com

Web Site: http://www.telemundo39.com

Technical Facilities: Channel No. 39 (320-626 MHz), Authorized power: 1330-kw max. visual. Antenna: 1204-ft above av. terrain, 223-ft. above ground, 3481-ft. above sea level.

Latitude 36° 00' 31' Longitude 115° 00' 22'

Holds CP for change to 2800-kw max. visual; BPCT-950607KE.

Transmitter: Black Mountain communications site, near Henderson, Clark County.

Digital Facilities: Channel No. 40 (626-632 MHz), Power: 200-kw max. visual. Antenna: 1171-ft above av. terrain, 213-ft. above ground, 3442-ft. above sea level.

Latitude 36° 00' 36' Longitude 115° 00' 20'

FCC Digital File Number: BMPCDT-20000501AEX. Granted: February 05, 2001.

Note: Latitude and longitude coordinates shown are based on the North American Datum of 1927 (NAD 27) as currently required by the Mass Media Bureau of the FCC.

Satellite Earth Station: Transmitter Acrodyne; Midwest Communications, KC-band; Drake receivers.

Ownership: Summit Media LP (Group Owner).

Began Operation: April 1, 1989. Left air August 1, 1992; resumed operation March 1, 1994 following sale to present owner by Rose Communications, approved by FCC August 25, 1993.

Represented (sales): Telemundo Network Sales.
Represented (legal): Rosenman & Colin LLP.

Represented (engineering): Cavell, Mertz & Davis Inc.

Personnel:

Scott Gentry, General Manager.

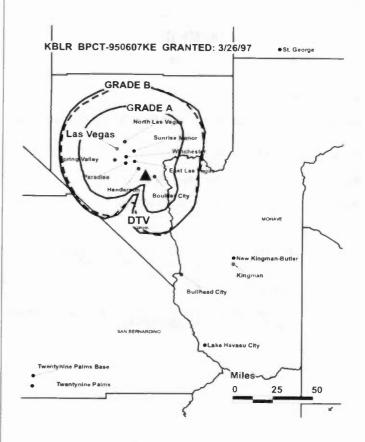
Ellen Walker, Local Sales Manager.

Bill George, National Sales Manager.

Erik Pugh, Chief Engineer.

Brett Gentry, Production Manager.

Betina Bair, Office Manager.



© 2005 Warren Communications News

Andrea Gail, Public Affairs.

Elizabeth Quirarte, Traffic Manager.

Highest 30 Sec. Rate: \$225.

City of License: Paradise. Station DMA: Las Vegas, NV. Rank: 51.

GrandTotal	Cable TV Households	Non-cable TV Households	Total TV Households
Estimated Station Totals * Average Weekly Circulation (2004) Average Daily Circulation (2004)	0	149,040 19,673	149,040 19,673 4,471
Station OMA Total	0-14	Man and the	

Station OMA Total	Cable TV Households	Non-cable TV Households	Total TV Households
Estimated Station Totals *	0	149.040	149.040
Average Weekly Circulation (2004) Average Daily Circulation (2004)	0	19,673	19,673 4,471

^{*}Estimated station totals are sums of the Nielsen TV and Cable TV household estimates for each county in which the station registers viewing of more than 5% as per the Nielsen Survey Methods.

KAME-DT

Ch. 22

Network Service: UPN.

Licensee: Broadcast Development Corp., 1888 Emory St., 2nd Floor, Atlanta, GA

30318.

Studio: 4920 Brookside Court, Reno, NV 89502.

Mailing Address: 4920 Brookside Court, Reno, NV 89502.

Phone: 775-856-2121. Fax: 775-856-2100; 775-856-1101.

E-mail: ray.stofer@cox.com

Technical Facilities: Channel No. 22 (518-524 MHz). Authorized power: 53.7-kw

max. visual. Antenna: 577-ft above av. terrain, 82-ft. above ground.

Latitude Longitude

39° 119° 351

003

Requests CP for change to 897-kw max. visual, 571-ft above av. terrain, 82-ft. above ground, 5548-ft. above sea level; BPCDT-20040803AAS.

Note: Latitude and longitude coordinates shown are based on the North American Datum of 1927 (NAD 27) as currently required by the Mass Media Bureau of the FCC.

Ownership: Broadcast Development Corp. (Group Owner).

Began Operation: May 17, 2002. Standard Definition.

Personnel:

Marty Ozer, President & General Manager.

Steve Halliwell, Promotion Director & Production Manager.

Tracey Wells, Traffic Manager.

Steve Cummings, General Sales Manager.

Kelley Coulter, Local Sales Manager.

Amie Chapman, National Sales Manager.

Ray Stofer, Chief Engineer.

Ray Lucky, Business Manager.

City of License: Reno. Station DMA: Reno, NV. Rank: 114.

KAME-TV Ch. 21

Network Service: UPN.

Licensee: Broadcast Development Corp., 1888 Emory St., Third Floor, Bldg. 2, Atlanta, GA 30318.

Studio: 4920 Brookside Court, Reno. NV 89502.

Mailing Address: 4920 Brookside Court, Reno, NV 89502

Phone: 775-856-2121. Fax: 775-856-2100.

E-mail: ray.stofer@cox.com

Technical Facilities: Channel No. 21 (512-518 MHz). Authorized power: 631-kw visual, 63.1-kw aural. Antenna: 620-ft above av. terrain, 152-ft. above ground,

5625-ft. above sea level.

Latitude 39° 35' 03.5" Longitude 119° 47' 51"

Transmitter: E Knob of Red Peak, 4-ml, N of Reno.

Digital Facilities: Channel No. 22 (518-524 MHz). Power: 53.7-kw max. visual. Antenna: 577-ft above av. terrain, 82-ft. above ground.

Latitude 39° 35' 003" Longitude 119° 47' 51"

FCC Digital File Number: BMPCDT-20020206AAU, Granted: July 27, 2001.

Note: Latitude and longitude coordinates shown are based on the North American Datum of 1927 (NAD 27) as currently required by the Mass Media Bureau of the FCC.

Multichannel TV Sound: Stereo and separate audio program.

Satellite Earth Stations: Transmitter Harris; Prodelin, 2.2-meter KC-band; Andrew, 4.5-meter KC-band; Scientific-Atlanta, 7-meter C-band; Scientific-Atlanta, Agile Omni receivers.

LMA: Local marketing agreement with KRXI (F), Reno.

Ownership: Broadcast Development Corp. (Group Owner).

Began Operation: October 11, 1981. Represented (sales): TeleRep Inc.

Represented (legal): Goldberg, Godles, Wlener & Wright.

Personnel:

Marty Ozer, President & General Manager.

Steve Halliwell, Promotion Director & Production Manager.

Tracey Wells, Traffic Manager.

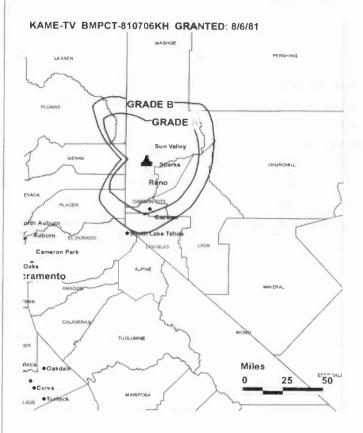
Steve Cummings, General Sales Manager.

Kelley Coulter, Local Sales Manager.

Amie Chapman, National Sales Manager.

Ray Stofer, Chief Engineer.

Ray Lucky, Business Manager.



© 2005 Warren Communications News

Highest 30 Sec. Rate: \$1200.

ConnetTotal

City of License: Reno. Station DMA: Reno. NV. Rank: 114.

	TV Households	Non-cable TV Households	Total TV Households
Estimated Station Totals * Average Weekly Circulation (2004) Average Dally Circulation (2004)	148,920 44,989	90,250 18,421	239,170 63,410 19,410
Station OMA Total	Cable TV Households	Non-cable TV Households	Total TV Households

	TV Households	TV Households	TV Households
Estimated Station Totals * Average Weekly Circulation (2004) Average Daily Circulation (2004)	148,920 44,989	81,150 16,983	230,070 61,972 19,228
Other OMA Total	Cable	Non-cable	Total

Other OMA Total	Cable TV Households	Non-cable TV Households	Total TV Households
Estimated Station Totals *	0	9,100	9.100
Average Weekly Circulation (2004) Average Daily Circulation (2004)	Ó	1,438	1,438 182

 $^{^{\}circ}$ Estimated station totals are sums of the Nielsen TV and Cable TV household estimates for each county in which the station registers viewing of more than 5% as per the Nielsen Survey Methods.

KOLO-DT Ch. 23

Network Service: ABC.

Licensee: Gray Television Licensee Inc., 4850 Ampere Dr., Reno, NV 89502.

Studio: 4850 Ampere Dr., Reno, NV 89502.

Mailing Address: Box 10000, Reno, NV 89510.

Phone: 775-858-8888. Fax: 775-858-8855.

E-mail: matt.james@kolotv.com

Web Site: http://www.kolotv.com

Technical Facilities: Channel No. 9 (186-192 MHz). Authorized power: 15.6-kw visual. Antenna: 2930-ft above av. terrain, 88-ft. above ground, 9757-ft. above sea

level.

Latitude 39° 18' 49" Longitude 119° 53' 000"

Note: Latitude and longitude coordinates shown are based on the North American Datum of 1927 (NAD 27) as currently required by the Mass Media Bureau of the FCC. Ownership: Gray Television Inc. (Group Owner).

Began Operation: March 1, 2004.

Represented (legal): Wiley, Rein & Fielding.

Represented (sales): Blair Television.

Personnel:

Matt James, vice President, General Manager & Station Manager.

Dan Martin, Promotion & Marketing Director.

Frank Leto, Creative Services Manager.

Kathy Easly, Traffic Manager.

Matt Eldridge, General & National Sales Manager.

Dan Watkins, Local Sales Manager.

Jack Bowe, News Director.

Mac McShane, Chief Engineer.

Donna Mayo, Business Manager.

City of License: Reno. Station DMA: Reno, NV. Rank: 114.

KOLO-TV

Ch. 8

Network Service: ABC.

Licensee: Gray Television Licensee Inc., 4850 Ampere Dr., Reno, NV 89502.

Studio: 4850 Ampere Dr., Reno, NV 89502.

Mailing Address: Box 10000, Reno, NV 89510.

Phone: 775-858-8888. Fax: 775-858-8855.

E-mail: matt.james@kolotv.com Web Site: http://www.kolotv.com

Technical Facilities: Channel No. 8 (180-186 MHz). Authorized power: 151-kw visual, 30.2-kw aural. Antenna: 2930-ft above av. terrain, 120-ft. above ground, 9789-ft.

above sea level.

Latitude 39° 18' 49" Longitude 119° 53' 00"

Transmitter: Slide Mountain, Washoe County.

Digital Facilities: Channel No. 9 (186-192 MHz). Power: 15.6-kw visual. Antenna: 2930-ft above av. terrain, 88-ft. above ground, 9757-ft. above sea level.

Latitude 39° 18' 49° Longitude 119° 53' 000'

Note: Latitude and longitude coordinates shown are based on the North American Datum of 1927 (NAD 27) as currently required by the Mass Media Bureau of the FCC.

Satellite Earth Statlons: Transmitter Harris; GE, 3-meter Ku-band; Andrew, 4.5-meter C-band; Andrew, 7.3-meter C-band; Standard Components, Avantek, Andrew receivers.

News Services: Conus, AP, ABC NewsOne.

Ownership: Gray Television Inc. (Group Owner).

Began Operation: September 26, 1953. Sale to present owner by Smith Broadcasting

Group Inc. approved by FCC December 10, 2002.

Represented (sales): Blair Television.

Represented (legal): Wiley, Rein & Fielding.

Represented (engineering): Hammett & Edison Inc.

Personnel:

Matt James, President, General Manager & Station Manager.

Dan Martin, Promotion & Marketing Director.

Frank Leto, Creative Services Manager.

Kathy Easly, Traffic Director.

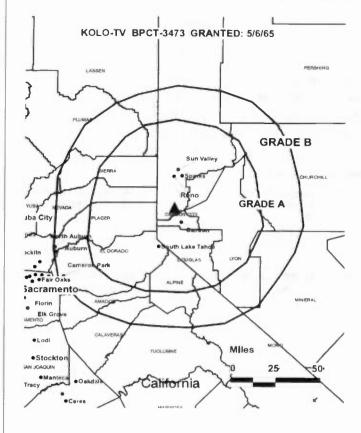
Matt Eldredge, General & National Sales Manager.

Dan Watkins, Local Sales Manager.

Jack Bowe. News Director.

Mac McShane, Chief Engineer,

Donna Mayo, Business Manager.



© 2005 Warren Communications News

Highest 30 Sec. Rate: \$4000.

City of License: Reno. Station DMA: Reno, NV. Rank: 114.

Grandiotai	TV Households	TV Households	Total TV Households
Estimated Station Totals * Average Weekly Circulation (2004) Average Daily Circulation (2004)	176,930 108,640	93,710 44,100	270,640 152,740 81,239
Station DMA Total	Cable	Non-cable	Total

Station DMA Total	Cable TV Households	Non-cable TV Households	Total TV Households
Estimated Station Totals * Average Weekly Circulation (2004) Average Daily Circulation (2004)	150,780 104,813	82,120 42,204	232,900 147,017 78,675

Other DMA Total	Cable	Non-cable	Total
	TV Households	TV Households	TV Households
Estimated Station Totals * Average Weekly Circulation (2004) Average Dally Circulation (2004)	26,150 3,827	11,590 1,896	37,740 5,723 2,564

^{*}Estimated station totals are sums of the Nielsen TV and Cable TV household estimates for each county in which the station registers viewing of more than 5% as per the Nielsen Survey Methods.

KREN-DT Ch. 26

Network Service: WBN.

Grantee: Pappas Telecasting of Nevada, 500 S. Chinowth Rd., Visalia, CA 93277.

Studio: 940 Matley Lane, Suite 15, Reno, NV 89502.

Mailing Address: 940 Matley Lane, Suite 15, Reno, NV 89502.

Phone: 775-333-2727. Fax: 775-327-6827.

Web Site: http://www.kren.com

Technical Facilities: Channel No. 26 (542-548 MHz). Authorized power: 1000-kw max. visual. Antenna: 2933-ft above av. terrain, 108-ft. above ground, 9754-ft.

above sea level.

Latitude 39° 18' 47" Longitude 119° 52' 59"

Note: Latitude and longitude coordinates shown are based on the North American Datum of 1927 (NAD 27) as currently required by the Mass Media Bureau of the FCC. Ownership: Pappas Telecasting Companies (Group Owner).

Began Operation: Station operating under Special Temporary Authority; no on-air date

Personnel:

Leo Ramos, General Manager.

Diane Bird, Promotion Director.

Miriam Carbajal, Traffic Manager.

Barry Poles, Local Sales Manager.

Adolpho Segure, News Director.

James Ocon, Chief Engineer.

Tina Graham, Business Manager.

Lupe Jimenez, Program Director.

City of License: Reno. Station DMA: Reno, NV. Rank: 114.

KREN-TV Ch. 27

Network Service: WBN.

Licensee: Reno License LLC, 500 S. Chlnowth Rd., Visalia, CA 93277.

Studio: 940 Matley Lane, Suite 15, Reno, NV 89502.

Mailing Address: 940 Matley Lane, Suite 15, Reno, NV 89502.

Phone: 775-333-2727. Fax: 775-327-6827.

Web Site: http://www.kren.com

Technical Facilities: Channel No. 27 (548-554 MHz). Authorized power: 1820-kw max. visual, 182-kw aural. Antenna: 2925-ft above av. terrain, 107-ft. above ground, 9754-ft. above sea level.

Latitude 39° 18' Longitude 119° 521 59"

Requests CP for change to 2600-kw max. visual, 2933-ft above av. terrain, 108-ft. above ground, 9754-ft. above sea level; BPCT-20040507AAV.

Holds CP for change to 2630-kw max, visual; BPCT-960122KE,

Transmitter: Peak of Slide Mountain, 15-mi. SSW of Reno.

Digital Facilities: Channel No. 26 (542-548 MHz). Power: 1000-kw max. visual. Antenna: 2933-ft above av. terrain, 108-ft. above ground, 9754-ft. above sea level.

Latitude 39° 47" Longitude 119° 52 59"

FCC Digital File Number: BPCDT-990924AAT. Granted: January 11, 2001.

Note: Latitude and longitude coordinates shown are based on the North American Datum of 1927 (NAD 27) as currently required by the Mass Media Bureau of the FCC.

Satellite Earth Stations: Scientific-Atlanta, 5-meter C-band; M/A-Com, 5-meter Ku-band.

Ownership: Pappas Telecasting Companies (Group Owner).

Began Operation: October 8, 1986. Represented (sales): TeleRep Inc.

Represented (legal): Fletcher, Heald & Hildreth PLC.

Represented (engineering): Cecil Lynch.

Personnel:

Leo Ramos, General Manager.

Diane Bird, Promotion Director.

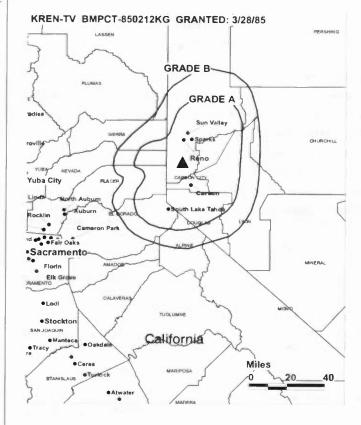
Miriam Carbajal, Traffic Manager.

Barry Poles, Local Sales Manager.

Aldolpho Segure, News Director

James Ocon, Chief Engineer.

Tina Graham, Business Manager.



© 2005 Warren Communications News

Lupe Jimenez, Program Manager.

Highest 30 Sec. Rate: \$150.

City of License: Reno. Station DMA: Reno. NV. Rank: 114.

Gran dT otal	Cable	Non-cable	Total
	TV Households	TV Households	TV Households
Estimated Station Totals * Average Weekly Clrculation (2004) Average Daily Clrculation (2004)	148,920 41,722	61,990 8,173	210,910 49,895 14,145

Station OMA Total	Cable	Non-cable	Total
	TV Households	TV Households	TV Households
Estimated Station Totals * Average Weekly Circulation (2004) Average Dally Circulation (2004)	148,920 41,722	61,990 8,173	210,910 49,895 14,145

^{*}Estimated station totals are sums of the Nielsen TV and Cable TV household estimates for each county in which the station registers viewing of more than 5% as per the Nielsen Survey Methods.

KRNV Ch. 4

Network Service: NBC.

Licensee: Sierra Broadcasting Co., 1500 Foremaster Lane, Las Vegas, NV 89101.

Studio: 1790 Vassar St., Reno, NV 89502.

Mailing Address: Box 7160, Reno, NV 89510-7160.

Phone: 775-322-4444. Fax: 775-785-1200.

E-mail: sales@kmv.com

Web Site: http://www.krnv.com

Technical Facilities: Channel No. 4 (66-72 MHz). Authorized power: 17.04-kw visual, 3.44-kw aural. Antenna: 420-ft above av. terrain, 92-ft. above ground, 5539-ft. above sea level.

Latitude 39° 35' 03' Longitude 119° 48' 06'

Holds CP for change to 100-kw visual, 436-ft above av. terrain, 89-ft. above ground, 5535-ft. above sea level; BPCT-960111LK.

Transmitter: Red Peak, 4-mi. N of Reno Post Office.

Digital Facilities: Channel No. 7 (174-180 MHz). Power: 16.1-kw visual. Antenna: 2884-ft above av. terrain, 184-ft. above ground, 9741-ft. above sea level.

Latitude 39° 18' 57" Longitude 119° 53' 002"

Note: Latitude and longitude coordinates shown are based on the North American Datum of 1927 (NAD 27) as currently required by the Mass Media Bureau of the FCC.

Satellite Earth Stations: Transmitter RCA; Harris, 3-meter Ku-band; Scientific-Atlanta, 4.5-meter KC-band; Harris, 6-meter Ku-band; Scientific-Atlanta, Harris receivers.

SNG Mobile Dish: 2.4-meter Ku-band.

News Services: NBC News Channel. AP

Ownership: Sunbelt Communications Co. (Group Owner)

Began Operation: September 30, 1962.

Represented (sales): Petry Television Inc.

Personnel:

Ralph Toddre, Executive Vice President & General Manager.

Meredity Newnham, Marketing Specialist.

Barbara Monroy, Traffic Manager.

Mary Beth Farrel, Station Manager.

John Finkbohner, Operations Manager.

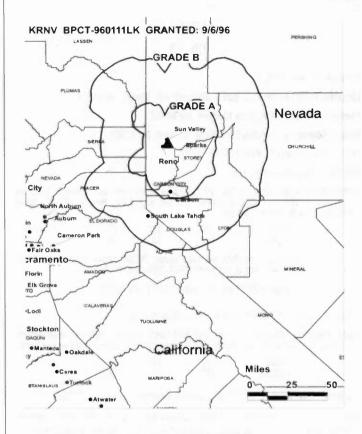
Mike West, Director of Sales.

Patrick Fisher, National Sales Manager.

Jon Killoran, News Director.

Steve Galvin, Chief Engineer.

Carrle Walker, Business Manager.



© 2005 Warren Communications News

Tom Crist, Program Director & Production Supervisor.

Rates: On request.

GrandTotal

City of License: Reno. Station DMA: Reno. NV. Rank: 114.

Circulation © 2004 Nielsen. Coverage based on Nielsen study

	TV Households	TV Households	TV Households
Estimated Station Totals * Average Weekly Circulation (2004) Average Daily Circulation (2004)	151,220 110,810	82,120 40,706	233,340 151,516 76,017
Station OMA Total	Cable TV Households	Non-cable TV Households	Total TV Households
Estimated Station Totals * Average Weekly Circulation (2004) Average Daily Circulation (2004)	148,920 110,281	82,120 40,706	231,040 150,987 75,987
Other OMA Total	Cable TV Households	Non-cable TV Households	Total TV Households
Estimated Station Totals * Average Weekly Circulation (2004) Average Daily Circulation (2004)	2,300 529	0	2,300 529 30

Cable

Non-cable

Total

^{*}Estimated station totals are sums of the Nielsen TV and Cable TV household estimates for each county in which the station registers viewing of more than 5% as per the Nielsen Survey Methods.

KRNV-DT Ch. 7

Network Service: NBC.

Licensee: Sierra Broadcasting Co., 1500 Foremaster Lane, Las Vegas, NV 89101.

Studio: 1790 Vassar St., Reno, NV 89502.

Mailing Address: Box 7160, Reno, NV 89510-7160.

Phone: 775-322-4444. Fax: 775-785-1200.

E-mail: sales@kmv.com

Web Site: http://www.kmv.com

Technical Facilities: Channel No. 7 (174-180 MHz). Authorized power: 16.1-kw vlsual. Antenna: 2884-ft above av. terraln, 184-ft. above ground, 9741-ft. above sea

evel.

Latitude 39° 18' 57" Longitude 119° 53' 002"

Note: Latitude and longitude coordinates shown are based on the North American Datum of 1927 (NAD 27) as currently required by the Mass Media Bureau of the FCC.

Ownership: Sunbelt Communications Co. (Group Owner)

Began Operation: Station operating under Special Temporary Authority; no on-air date

Represented (sales): Petry Television Inc.

Personnel:

Ralph Toddre, Executive Vice President & General Manager.

Meredith Newnham, Marketing Specialist.

Barbara Monroy, Traffic Manager.

Mary Beth Farrel, Station Manager.

John Finkbohner, Operations Manager.

Mike West, Director of Sales.

Patrick Fisher, National Sales Manager.

Jon Killoran, News Director.

Steve Galvin, Chief Engineer.

Carrie Walker, Business Manager.

Tom Crist, Program Director & Production Supervisor.

City of License: Reno. Station DMA: Reno, NV. Rank: 114.

KRXI-DT Ch. 44

Network Service: FOX.

Grantee: KTVU Partnership, 4920 Brookside Ct., Reno, NV 89502.

Studio: 4920 Brookside Court, Reno, NV 89502.

Mailing Address: 4920 Brookside Court, Reno, NV 89502.

Phone: 775-856-2121. Fax: 775-856-1101.

E-mail: steve.halliwell@cox.com Web Site: http://www.foxreno.com

Technical Facilities: Channel No. 44 (650-656 MHz). Authorized power: 1000-kw max. visual. Antenna: 2743-ft above av. terrain, 121-ft. above ground.

Latitude Longitude 119°

Note: Latitude and longitude coordinates shown are based on the North American Datum of 1927 (NAD 27) as currently required by the Mass Media Bureau of the FCC. Ownership: Cox Enterprises Inc. (Group Owner).

Began Operation: Station operating under Special Temporary Authority; no on-air date

Represented (sales): TeleRep Inc.

Personnel:

Marty Ozer, President & General Manager.

Steve Halliwell, Promotion Director & Production Manager.

Tracy Wells, Traffic Manager.

Steve Cummings, General Sales Manager.

Kelly Coulter, Local Sales Manager.

Amie Chapman, National Sales Manager.

Mike Arnold, Chief Engineer.

Ray Lucky, Business Manager.

Alex Cabobongan, Program Manager.

City of License: Reno. Station DMA: Reno, NV. Rank: 114.

KRXI-TV Ch. 11

Network Service: FOX.

Licensee: KTVU Partnership, 4920 Brookside Court, Reno, NV 89502.

Studio: 4920 Brookside Court, Reno, NV 89502.

Mailing Address: 4920 Brookside Court, Reno, NV 89502.

Phone: 775-856-2121. Fax: 775-856-1101.

E-mail: steve.halliwell@cox.com

Web Site: http://www.foxreno.com

Technical Facilities: Channel No. 11 (198-204 MHz). Authorized power: 178-kw visual, 17.8-kw aural. Antenna: 2802-ft above av. terrain, 175-ft. above ground,

8402-ft. above sea level.

Latitude 39° 35' 23' Longitude 119° 55' 37'

Transmitter: Peavine Peak, 8.5-mi. NW of Reno.

Digital Facilities: Channel No. 44 (650-656 MHz), Power: 1000-kw max. visual. Antenna: 2743-ft above av. terrain, 121-ft. above ground.

Latitude 39° 35' 23 Longitude 119° 55' 37

FCC Digital File Number: BPCDT-19991101AFQ. Granted: January 26, 2001.

Note: Latitude and longitude coordinates shown are based on the North American Datum of 1927 (NAD 27) as currently required by the Mass Media Bureau of the FCC.

LMA: Local marketing agreement with KAME-TV (U), Reno.

Ownership: Cox Enterprises Inc. (Group Owner).

Began Operation: September 1, 1995. Transfer to present owner by Nevada Television Corp. approved by FCC April 4, 1997.

Represented (sales): TeleRep Inc.

Represented (legal): Dow, Lohnes & Albertson PLLC

Represented (engineering): Denny & Associates PC.

Personnel:

Marty Ozer, President & General Manager.

Steve Halliwell, Promotion Director & Production Manager.

Tracy Wells, Traffic Manager.

Steve Cummings, General Sales Manager.

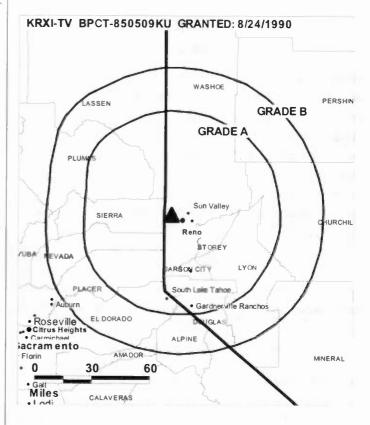
Kelly Coulter, Local Sales Manager.

Amie Chapman, National Sales Manager.

Mike Arnold, Chief Engineer.

Ray Lucky, Business Manager.

Ales Cabobongan, Program Manager.



© 2005 Warren Communications News

Highest 30 Sec. Rate: \$7500.

GrandTotal

City of License: Reno. Station DMA: Reno, NV. Rank: 114.

Circulation © 2004 Nielsen. Coverage based on Nielsen study.

	TV Households	TV Households	TV Households
Estimated Station Totals * Average Weekly Circulation (2004) Average Daily Circulation (2004)	156,960 78,980	91,220 38,049	248,180 117,029 44,860
Station DMA Total	Cable TV Households	Non-cable TV Households	Total TV Households
Estimated Station Totals * Average Weekly Circulation (2004) Average Daily Circulation (2004)	150,780 78,545	82,120 36,093	232,900 114,638 44,546
Other DMA Total	Cable TV Households	Non-cable TV Households	Total TV Households
Estimated Station Totals * Average Weekly Circulation (2004) Average Dally Circulation (2004)	6,180 435	9,100 1,956	15,280 2,391 314

Cable

Non-cable

Total

^{*}Estimated station totals are sums of the Nielsen TV and Cable TV household estimates for each county in which the station registers viewing of more than 5% as per the Nielsen Survey Methods.

KTVN Ch. 2

Network Service: CBS.

Licensee: Sarkes Tarzlan Inc., Box 7220, Reno, NV 89510.

Studio: 4925 Energy Way, Reno, NV 89502.

Mailing Address: Box 7220, Reno, NV 89510.

Phone: 775-858-2222. Fax: 775-861-4298.

E-mail: ktvri@ktvn.com

Web Site: http://www.ktvn.com

Technical Facilities: Channel No. 2 (54-60 MHz). Authorized power: 89.1-kw visual, 8.9-kw aural. Antenna: 2152-ft above av. terrain, 151-ft. above ground, 7569-ft. above sea level.

Latitude 39° 15' 29' Longitude 119° 42' 37'

Transmitter: McClellan Peak, approx. 12-mi. at a bearing of 1650 from Reno.

Digital Facilities: Channel No. 13 (210-216 MHz). Power: 12.7-kw & 16.1-kw horizontal visual. Antenna: 2874-ft above av. terrain, 174-ft. above ground, 9731-ft. above sea level.

Latitude 39° 18' 57' Longitude 119° 53' 02'

FCC Oigital File Number: BMPCDT-20000926ANY. Granted: October 09, 2002.

Note: Latitude and longitude coordinates shown are based on the North American Datum of 1927 (NAD 27) as currently required by the Mass Medla Bureau of the FCC.

Satellite Earth Stations: Transmitter Harris; Scientific-Atlanta, 4.6-meter C-band; Andrew, 4.6-meter Ku-band; Superior, 6-meter KC-band; Scientific-Atlanta, 7-meter C-band; Standard Components, Scientific-Atlanta, Andrew receivers.

SNG Mobile Dish: 4.6-meter Ku-band.

News Services: CNN Newsource, AP.

Ownership: Sarkes Tarzian Inc. (Group Owner).

Began Operation: June 4, 1967. Sale to present owner by Lee D. Hirshland, et al., approved by FCC August 13, 1980 (Television Digest, Vol. 19:44).

Represented (sales): Continental Television Sales.

Represented (legal): Leventhal, Senter & Lerman PLLC.

Represented (engineering): Benard Segal.

Personnel:

Lawson Fox, General Manager.

Tanya Soule, Marketing Director.

Michelle Loftin, Promotion Manager.

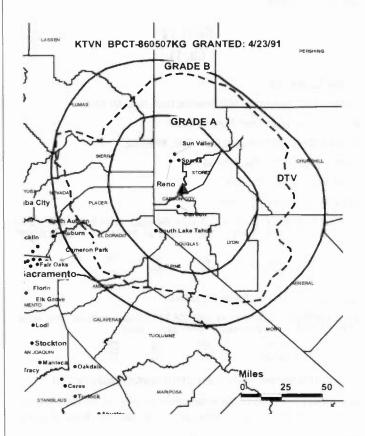
Brent Richard, Production Manager.

Al Richards, Operations & Engineering Director.

John Richardson, General Sales Manager.

Sharon Faque, Local & National Sales Manager.

Glna Martini, News Director,



© 2005 Warren Communications News

Lynne Hartung, Controller.

Pat Hall, Program & Traffic Manager.

Rates: On request.

City of License: Reno. Station DMA: Reno, NV. Rank: 114.

GrandTotal	Cable	Non-cable	Total
	TV Households	TV Households	TV Households
Estimated Station Totals * Average Weekly Circulation (2004) Average Daily Circulation (2004)	157,510 112,003	91,220 41,275	248,730 153,278 72,978

Station DMA Total	Cable	Non-cable	Total
	TV Households	TV Households	TV Households
Estimated Station Totals * Average Weekly Circulation (2004) Average Daily Circulation (2004)	148,920 109,128	82,120 39,200	231,040 148,328 71,195

Other DMA Total	Cable	Non-cable	Total
	TV Households	TV Households	TV Households
Estimated Station Totals * Average Weekly Circulation (2004) Average Daily Circulation (2004)	8,590 2,875	9,100 2,075	17,690 4,950 1,783

^{*}Estimated station totals are sums of the Nielsen TV and Cable TV household estimates for each county in which the station registers viewing of more than 5% as per the Nielsen Survey Methods.

KTVN-DT Ch. 13

Network Service: CBS.

Licensee: Sarkes Tarzlan Inc., Box 62, Bloomington, IN 47402.

Studio: 4925 Energy Way, Reno, NV 89502. Mailing Address: Box 7220, Reno, NV 89510. Phone: 775-858-2222. Fax: 775-861-4298.

E-mail: ktvn@ktvn.com

Web Site: http://www.ktvn.com

Technical Facilities: Channel No. 13 (210-216 MHz). Authorized power: 12.7-kw & 16.1-kw horizontal visual. Antenna: 2874-ft above av. terrain, 174-ft, above ground, 9731-ft. above sea level.

Latitude Longitude

Transmitter: Slide Mountain, approx. 12-mi. at a bearing of 1950 from Reno.

Note: Latitude and longitude coordinates shown are based on the North American Datum of 1927 (NAD 27) as currently required by the Mass Media Bureau of the FCC.

Multichannel TV Sound: Stereo only.

SNG Mobile Oish: BAF, 2.5-meter Ku-band.

News Service: AP

Ownership: Sarkes Tarzian Inc. (Group Owner) Began Operation: Station operating; no on-air date.

Represented (sales): Continental Television Sales.

Represented (legal): Leventhal, Senter & Lerman PLLC.

Represented (engineering): Denny & Associates PC

Personnel:

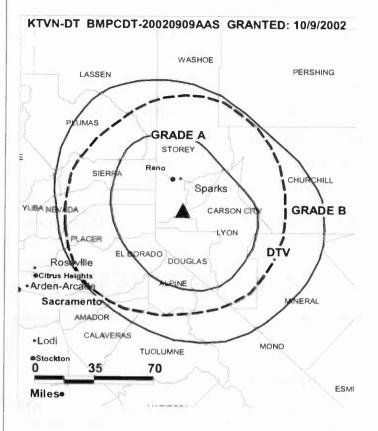
Lawson Fox, General Manager.

Tanya Soule, Marketing Director.

Michelle Loftin, Promotion Director.

Brent Richard, Production Manager.

Al Richards, Operations Manager & Chief Engineer



© 2005 Warren Communications News

John Richardson, General Sales Manager.

Sharon Faque, Local & National Sales Manager.

Gina Martini, News Director.

Lynne Hartung, Controller.

Pat Hall, Program & Traffic Manager.

City of License: Reno. Station DMA: Reno. NV. Rank: 114.

KWNV

Ch. 7

Network Service: NBC

Licensee: Sierra Broadcasting Co., 1500 Foremaster Lane, Las Vegas, NV 89101.

Studio: 1790 Vasser St., Reno, NV 89101.

Mailing Address: 1500 Foremaster Lane, Las Vegas, NV 89101.

Phone: 702-642-3333. Fax: 702-657-3423.

Technical Facilities: Channel No. 7 (174-180 MHz). Authorized power: 0.9-kw visual. Antenna: 2132-ft above av. terrain, 36-ft. above ground, 6762-ft. above sea level.

Latitude Longitude .

41°

00' 41 45' 50

Holds CP for change to 2.6-kw visual, 2133-ft above av. terrain, 41-ft. above ground, 6767-ft. above sea level; lat. 41° 00' 41° , long. 117° 45' 59", BMPCT-19991029AFB.

Digital Facilities: Channel No. 12 (204-210 MHz). Power: 2.6-kw visual. Antenna: 2133-ft above av. terrain, 41-ft. above ground.

Latitude Longitude 41° 117° 00' 45'

41" 59"

FCC Digital File Number: BPCDT-19991029AEB. Granted: March 30, 2000.

Note: Latitude and longitude coordinates shown are based on the North American Datum of 1927 (NAD 27) as currently required by the Mass Media Bureau of the FCC.

Ownership: Sierra Broadcasting Co. (Group Owner).

Began Operation: July 1, 1998. Sale to present owner by Sunbelt Broadcasting Co. approved by FCC October 15, 1998.

Represented (engineering): Hammett & Edison Inc.

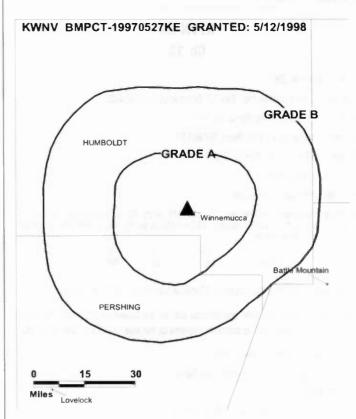
Personnel:

Ralph Toddre, General Manager.

Steve Galvan, Chief Engineer.

Rates: On request.

City of License: Winnemucca. Station DMA: Reno, NV. Rank: 114.



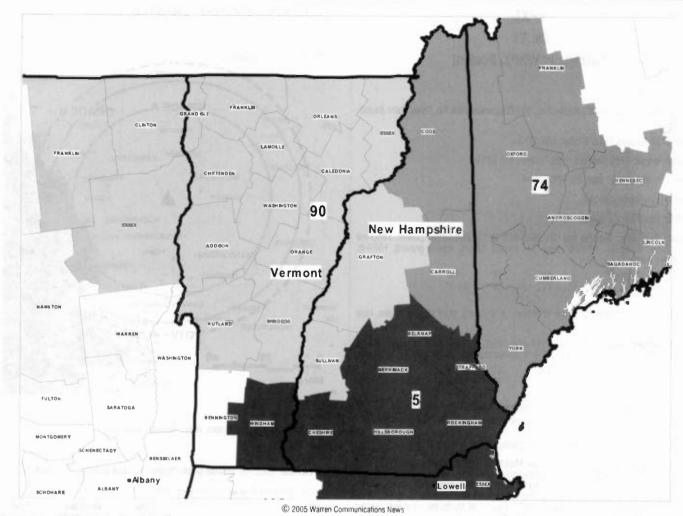
© 2005 Warren Communications News

Circulation © 2004 Nielsen. Coverage based on Nielsen study

GrandTotal	Cable TV Households	Non-cable TV Households	Total TV Households
Estimated Station Totals *	0	2,990	2,990
Average Weekly Circulation (2004) Average Daily Circulation (2004)	0	1,005	1,005 260

Station OMA Total	Cable TV Households	Non-cable TV Households	Total TV Households
Estimated Station Totals * Average Weekly Circulation (2004)	0	2,990 1,005	2;990 1,005
Average Weekly Circulation (2004) Average Daily Circulation (2004)			260

^{*}Estimated station totals are sums of the Nielsen TV and Cable TV household estimates for each county in which the station registers viewing of more than 5% as per the Nielsen Survey Methods.



MARKET	NIELSEN DMA TV HOUSEHOLDS	RANK
Boston, MA-Manchester, NH		5
Portland-Auburn, ME	409,060	74
Burlington, VT-Plattsburgh, NY	329,200	90

New Hampshire Digital Station Totals as of December 1, 2004

	VHF	UHF	TOTAL
Commercial Television	0	3	3
Educational Television	0	3	3
	0	6	6

MARKET AREA COMMERCIAL STATIONS

WBPX (68); WBZ-DT (30); WBZ-TV (4); WCVB-DT (20); WCVB-TV (5); WDPX-DT (40); WDPX (58); WFXT-DT (31); WFXT (25); WHDH-DT (42); WHDH-TV (7); WLVI-DT (41); WLVI-TV (56); WMFP (62); WMUR-DT (59); WMUR-TV (9); WNDS-DT (35); WNDS (50); WNEU-DT (34); WNEU (60); WPXG (21); WSBK-DT (39); WSBK-TV (38); WUNI (27); WUTF-DT (23); WUTF-TV (66); WWDP-DT (52); WWDP (46) WCSH-DT (44); WCSH (6); WGME-DT (38); WGME-TV (13); WMTW-DT (46); WMTW-TV (42); WDST (42); WDST (42); WDST (43); WGME-TV (13); WMTW-DT (46); WMTW-TV (8); WPFO (23); WPME (35); WPXT (51) WCAX-TV (3); WFFF-TV (44); WNNE-DT (25); WNNE (31); WPTZ-DT (14); WPTZ (5);

WVNY (22)

New Hampshire Analog Station Totals as of December 1, 2004

	VHF	UHF	TOTAL
Commercial Television	1	3	4
Educational Television	1	2	3
	2	5	7

WPXG Ch. 21

(Satellite of WBPX, Boston)

Network Service: PAX

Licensee: Paxson Boston-68 License Inc., 601 Clearwater Park Rd., West Palm Beach, FL 33401.

Studio: 1120 Soldiers Field, Boston, MA 02134.

Mailing Address: 1120 Soldiers Field, Boston, MA 02134.

Phone: 617-787-6868. Fax: 617-787-4114.

E-mail: robertgilbert@pax.net
Web Site: http://www.pax.net

Technical Facilities: Channel No. 21 (512-518 MHz). Authorized power: 1860-kw max. visual. Antenna: 1049-ft above av. terrain, 180-ft. above ground, 1594-ft.

above sea level.

Latitude 43° 11' 14" Longitude 71° 19' 11.5"

Transmitter: Fort Mountain, 2.68-mi. S of Hwy. 4, 2.72-mi. W of Pleasant Lake, near Goss.

Digital Facilities: Channel No. 33 (584-590 MHz). Power: 100-kw max. visual. Antenna: 1129-ft above av. terrain, 259-ft. above ground, 1669-ft. above sea level.

Latitude 43° 11' 004 Longitude 71° 19' 12

Note: Latitude and longitude coordinates shown are based on the North American Datum of 1927 (NAD 27) as currently required by the Mass Media Bureau of the FCC.

Ownership: Paxson Communications Corp. (Group Owner).

Began Operation: April 16, 1984. Left air March 31, 1989. Sale by NHTV 21 Inc. (John Gikas & Frances D. Shaine) approved by FCC September 14, 1984 (Television Digest, Vol. 24:33). Sale to New England Television (Wilson Hickman), approved by FCC June 23, 1992. Sale to Boston U. Communications Inc. approved by FCC June 19, 1995. Returned to air September 1, 1995. Sale to DP Media Inc., and subsequent purchase by present owner, approved by FCC May 2, 2000.

Personnel:

Robert Gilbert, Vice President & General Manager.

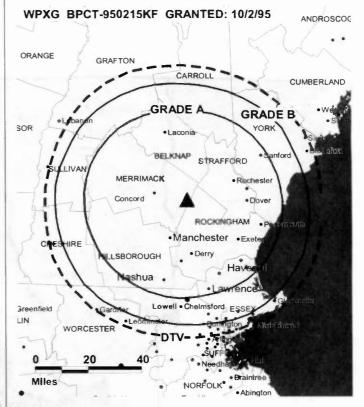
Rich Mentel, Chief Engineer.

Scott Banske, Traffic Manager.

Bill Maraglia, Business Manager.

Mike Snow, Public Affairs Director.

Rates: On request



© 2005 Warren Communications News

City of License: Concord. Station DMA: Boston, MA-Manchester, NH. Rank: 5.

GrandTotal	Cable	Non-cable	Total
	TV Households	TV Households	TV Households
Estimated Station Totals * Average Weekly Circulation (2004) Average Daily Circulation (2004)	296,090 57,025	13,880 5,604	309,970 62,629 18,032
Station DMA Total	Cable	Non-cable	Total
	TV Households	TV Households	TV Households
Estimated Station Totals * Average Weekly Circulation (2004) Average Daily Circulation (2004)	296,090 57,025	13,880 5,604	309,970 62,629 18,032

^{*}Estimated station totals are sums of the Nielsen TV and Cable TV household estimates for each county in which the station registers viewing of more than 5% as per the Nielsen Survey Methods.

WNDS Ch. 50

Network Service: IND

Licensee: ShootingStar Broadcasting of New England LLC, 3606 Camino de la Cumbre. Sherman Oaks, CA 91423.

Studio: 50 Television Place, Derry, NH 03038.

Mailing Address: 50 Television Place, Derry, NH 03038

Phone: 603-434-8850. Fax: 603-434-8627.

E-mail: pniekamp@wnds.com Web Site: http://www.wnds.com

Technical Facilities: Channel No. 50 (686-692 MHz). Authorized power: 5000-kw max. visual, 500-kw aural. Antenna: 702-ft above av. terrain, 499-ft. above ground,

983-ft. above sea level.

Latitude Longitude

Transmitter: Trigate Rd. on Merrill Hill, Hudson.

Digital Facilities: Channel No. 35 (596-602 MHz). Power: 96.1-kw max. visual. Antenna: 700-ft above av. terrain, 472-ft. above ground.

> Latitude Longitude

FCC Digital File Number: BPCDT-19991101AKG. Granted: June 04, 2001.

Note: Latitude and longitude coordinates shown are based on the North American Datum of 1927 (NAD 27) as currently required by the Mass Media Bureau of the FCC.

Ownership: ShootingStar Broadcasting of New England LLC (Group Owner).

Began Operation: September 12, 1983. Sale to present owner by CTV of Derry Inc. approved by FCC July 21, 2004.

Represented (legal): Leventhal, Senter & Lerman PLLC.

Personnel:

Dianne Sutter, General Manager.

Pat Niekamp, Director of Sales.

Pat McLaughlin, General Sales Manager.

Tom Loy, Local & Regional Sales Manager

Dave Alcorta, National Sales Manager.

Paul Hunter, Chief Engineer.

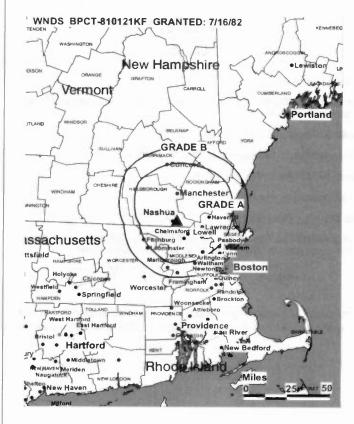
Gene Steinberg, Program Director & Chief Creative Officer.

Alicia Doucette, Marketing & Promotion Director.

Rob Fay, Production Manager.

Rates: On request.

City of License: Derry. Station DMA: Boston, MA-Manchester, NH. Rank: 5.



© 2005 Warren Communications News

Circulation © 2004 Nielsen. Coverage based on Nielsen study.

GrandTotal	Cable TV Households	Non-cable TV Households	Total TV Households
Estimated Station Totals * Average Weekly Circulation (2004) Average Daily Circulation (2004)	1,921,550 415,712	95,170 13,361	2,016,720 429,073 93,712
Station DMA Total	Cable TV Households	Non-cable TV Households	Total TV Households
Estimated Station Totals * Average Weekly Circulation (2004) Average Daily Circulation (2004)	1,910,600 414,639	95,170 13,361	2,005,770 428,000 93,548
Other OMA Total	Cable	Non-cable	Total

Other OMA Total		Cable	Non-cable	Total	
		TV Households	TV Households	TV Households	
	Estimated Station Totals * Average Weekly Circulation (2004) Average Dally Circulation (2004)	10,950 1,073	0	10,950 1,073 164	

^{*}Estimated station totals are sums of the Nielsen TV and Cable TV household estimates for each county in which the station registers viewing of more than 5% as per the Nielsen Survey Methods

WNDS-DT

Ch. 35

Network Service: IND.

Grantee: ShootingStar Broadcasting of New England LLC, 3606 Camino de la Cumbre, Sherman Oaks, CA 91423.

Studio: 50 Television Place, Derry, NH 03038.

Mailing Address: 50 Television Place, Derry, NH 03038-1451.

Phone: 603-434-8850. Fax: 603-434-8627.

E-mail: pniekamp@wnds.com

Web Site: http://www.wnds.com

Technical Facilities: Channel No. 35 (596-602 MHz). Authorized power: 96.1-kw

max. visual. Antenna: 700-ft above av. terrain, 472-ft. above ground.

Latitude Longitude

23

37"

Note: Latitude and longitude coordinates shown are based on the North American Datum of 1927 (NAD 27) as currently required by the Mass Media Bureau of the FCC.

Ownership: ShootingStar Broadcasting of New England LLC (Group Owner).

Began Operation: November 1, 2002. Standard Definition. Operating under Special Temporary Authority at 7.3-kw max. visual.

Represented (legal): Leventhal, Senter & Lerman PLLC.

Personnel:

Dianne Sutter, General Manager.

Pat Niekamp, Director of Sales.

Pat McLaughlin, General Sales Manager

Tom Loy, Local & Regional Sales Manager

Dave Alcorta, National Sales Manager.

Paul Hunter, Chief Engineer.

Gene Steinberg, Program Director & Chief Creative Officer.

Alicia Doucette, Marketing & Promotion Director.

Roy Fay, Production Manager.

City of License: Derry. Station DMA: Boston, MA-Manchester, NH. Rank: 5.

WMUR-DT Ch. 59

Network Service: ABC.

Licensee: Hearst-Argyle Properties Inc., 888 7th Ave., New York, NY 10106.

Studio: 100 S. Commercial St., Manchester, NH 03101.

Mailing Address: Box 9, Manchester, NH 03105

Phone: 603-669-9999; 800-257-5151. Fax: 603-641-9042.

E-mail: jbartlett@thewmurchannel.com
Web Site: http://www.thewmurchannel.com

Technical Facilities: Channel No. 59 (740-746 MHz). Authorized power: 537-kw max. visual. Antenna: 1001-ft above av. terrain, 167-ft. above ground, 1457-ft. above sea

level.

Latitude 42° 59' 02 Longitude 71° 35' 24

Transmitter: Summit of Mount Uncanoonuc, Goffstown, Hillsborough County.

Note: Latitude and longitude coordinates shown are based on the North American Datum of 1927 (NAD 27) as currently required by the Mass Media Bureau of the FCC.

Ownership: Hearst-Argyle Television Inc. (Group Owner).

Began Operation: November 1, 1998.

Represented (sales): Eagle Television Sales.

Personnel:

Jeff Bartlett, President & General Manager.

Steve Reardon, Production Manager.

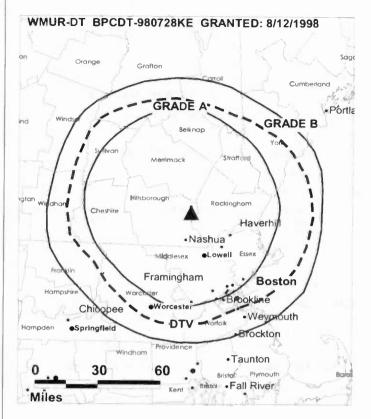
Glorla Spence, Finance Director.

Gerry McGavick, General Sales Manager.

Mike Taffaro, National Sales Manager.

Jennifer Crompton, News Director.

Stefan Hadl, Chief Engineer.



© 2005 Warren Communications News

Linda Wilkins, Controller.

Rates: On request.

City of License: Manchester. Station DMA: Boston, MA-Manchester, NH. Rank: 5.

WMUR-TV Ch. 9

Network Service: ABC

Licensee: Hearst-Argyle Properties Inc., 888 7th Ave., New York, NY 10106.

Studio: 100 S. Commercial St., Manchester, NH 03105.

Mailing Address: Box 9, Manchester, NH 03105.

Phone: 603-669-9999; 800-257-5151. Fax: 603-641-9042.

E-mail: jbartlett@thewmurchannel.com

Web Site: http://www.thewmurchannel.com

Technical Facilities: Channel No. 9 (186-192 MHz). Authorized power: 282-kw visual, 33.5-kw aural. Antenna: 1030-ft above av. terrain, 227-ft. above ground, 1513-ft.

above sea level.

Latitude 42° 58' 59" Longitude 71° 35' 19"

Transmitter: Goffstown.

Digital Facilities: Channel No. 59 (740-746 MHz). Power: 537-kw max. visual. Antenna: 1001-ft above av. terrain, 167-ft. above ground, 1457-ft. above sea level.

Latitude 42° 59' 02" Longitude 71° 35' 24"

FCC Digital File Number: BPCDT-980720KE. Granted: August 12, 1998

Note: Latitude and longitude coordinates shown are based on the North American Datum of 1927 (NAD 27) as currently required by the Mass Media Bureau of the FCC.

Multichannel TV Sound: Stereo and separate audio program.

Satellite Earth Stations: Vertex, 4-meter C-band; Vertex, 4.5-meter Ku-band; Andrew, 4.5-meter Ku-band; Andrew, 7.3-meter C-band; Standard Components, M/A-Com, Andrew receivers.

News Services: CNN Newsource, AP, ABC NewsOne.

Ownership: Hearst-Argyle Television Inc. (Group Owner).

Began Operation: March 28, 1954. Transfer from estate of Francis P. Murphy approved by FCC February 3, 1959 (Television Digest, Vol. 14:15; 15:2, 6). Sale to Imes Communications by Richard Eaton Estate approved by FCC July 22, 1981. Sale to present owner by Imes Communications approved by FCC November 3, 2000 (Vol. 40:37).

Represented (sales): Eagle Television Sales.

Personnel:

Jeff Bartlett, President & General Manager.

Steve Reardon, Production Manager.

Gloria Spence, Finance Director.

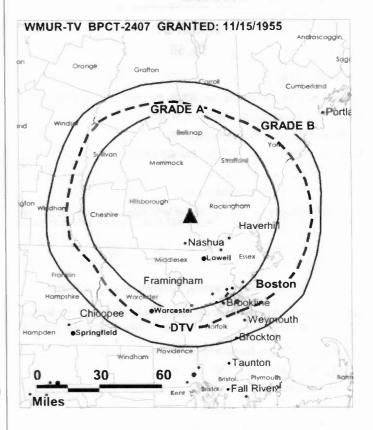
Gerry McGavick, General Sales Manager.

Mike Taffaro, National Sales Manager

Jennifer Crompton, News Director.

Stefan Hadl, Chief Engineer.

Linda Wilkins, Controller,



© 2005 Warren Communications News

Rates: On request.

City of License: Manchester. Station DMA: Boston, MA-Manchester, NH. Rank: 5.

GrandTotal	Cable	Non-cable	Total
	TV Households	TV Households	TV Households
Estimated Station Totals * Average Weekly Circulation (2004) Average Daily Circulation (2004)	637,720 249,265	251,290 55,123	889,010 304,388 143,293
Station DMA Total	Cable	Non-cable	Total
	TV Households	TV Households	TV Households
Estimated Station Totals * Average Weekly Circulation (2004) Average Daily Circulation (2004)	569,670 218,169	209,530 49,740	779,200 267,909 121,980
Other DMA Total	Cable	Non-cable	Total
	TV Households	TV Households	TV Households
Estimated Station Totals * Average Weekly Circulation (2004) Average Daily Circulation (2004)	68,050 31,096	41,760 5,383	109,810 36,479 21,313

^{*}Estimated station totals are sums of the Nielsen TV and Cable TV household estimates for each county in which the station registers viewing of more than 5% as per the Nielsen Survey Methods.

New Hampshire — Merrimack

WNEU

Ch. 60

Network Service: TMO.

Licensee: NBC Telemundo License Co., c/o NBC Inc., 1299 Pennsylvania Ave. NW,

Washington, DC 20004.

Studio: One Sundial Ave., Suite 501, Manchester, NH 03103.

Mailing Address: One Sundial Ave., Suite 501, Manchester, NH 03103.

Phone: 603-647-6060.

E-mall: wneu@comcast.net

Technical Facilities: Authorized power: 5000-kw max. visual. Antenna: 1010-ft above av. terrain, 138-ft. above ground, 1463-ft. above sea level.

Latitude Longitude

35'

Requests CP for change to 961-ft above av. terrain, 89-ft. above ground, 1414-ft. above sea level; BPCT-20020123AAE.

Digital Facilities: Channel No. 34 (590-596 MHz). Power: 80-kw max. visual. Antenna: 961-ft above av. terrain, 89-ft. above ground.

Longitude

351

20"

FCC Digital File Number: BPCDT-19990930AAX. Granted: April 24, 2001

Note: Latitude and longitude coordinates shown are based on the North American Datum of 1927 (NAD 27) as currently required by the Mass Media Bureau of the FCC.

Satellite Earth Stations: Transmitter Comark; ChannelMaster, 3.1-meter C-band; Comtech, 3.8-meter Ku-band; Comtech, 3.8-meter C-band; Vertex, 4.6-meter Ku-band; Sony receivers.

Ownership: NBC Universal (Group Owner).

Began Operation: August 14, 1987. Sale to present owner by Paxson Communications Corp. approved by FCC October 22, 2002. Sale to Paxson Communications Corp. by Paugus Televislon Inc. approved by FCC March 29, 1995.

Represented (legal): Davis Wright Tremaine LLP.

Personnel:

Donna Sill, Station Administrator.

Dave Raymond, Chief Engineer,

Highest 30 Sec. Rate: \$700.

City of License: Merrimack. Station DMA: Boston, MA-Manchester, NH. Rank: 5.

Circulation © 2004 Nielsen, Coverage based on Nielsen study,

GrandTotal	Cable TV Households	Non-cable TV Households	Total TV Households	
Estimated Station Totals * Average Weekly Circulation (2004) Average Daily Circulation (2004)	284,580 16,882	0	284,580 16,882 3,856	
Station OMA Total	Cable	Non-cable	Total	

			0,000	
Station OMA Total	Cable TV Households	Non-cable TV Households	Total TV Households	
Estimated Station Totals * Average Weekly Circulation (2004) Average Daily Circulation (2004)	284,580 16,882	0	284,580 16,882 3,856	

*Estimated station totals are sums of the Nielsen TV and Cable TV household estimates for each county in which the station registers viewing of more than 5% as per the Nielsen Survey Methods.

New Hampshire - Merrimack

WNEU-DT

Ch. 34

Network Service: TMO.

Licensee: NBC Telemundo License Co., c/o NBC Inc., 1299 Pennsylvania Ave. NW, Washington, DC 20004.

Studio: One Sundial Ave., Suite 501, Manchester, NH 03103.

Mailing Address: One Sundial Ave., Suite 501, Manchester, NH 03103.

Phone: 603-647-6060.

E-mail: wneu@comcast.net

Technical Facilities: Channel No. 34 (590-596 MHz). Authorized power: 80-kw max. visual. Antenna: 961-ft above av. terrain, 89-ft. above ground.

Latitude Longitude 42° 71° 59' 35' 02" 20"

Note: Latitude and longitude coordinates shown are based on the North American Datum of 1927 (NAD 27) as currently required by the Mass Media Bureau of the FCC.

Ownership: NBC Universal (Group Owner).

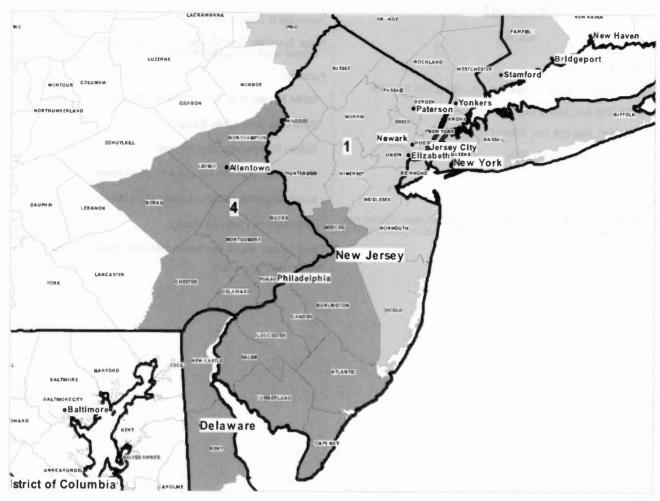
Began Operation: October 25, 2002. Standard Definition.

Personnel:

Donna Sill, Station Administrator & Operations Mananger.

David Raymond, Chief Engineer.

City of License: Merrimack. Station DMA: Boston, MA-Manchester, NH. Rank: 5.



© 2005	Warren	Communications	News
--------	--------	----------------	------

MARKET	NIELSEN DMA TV HOUSEHOLDS	RANK
New York, NY	7,355,710	1
Philadelphia, PA	2,919,410	4

MARKET AREA COMMERCIAL STATIONS

WABC-DT (45); WABC-TV (7); WCBS-DT (56); WCBS-TV (2); WFTY-DT (23); WFTY-TV (67); WFUT (68); WLNY-DT (57); WLNY (55); WMBC-DT (18); WMBC-TV (63); WNBC-DT (28); WNBC (4); WNJU (47); WNYW-DT (44); WNYW (5); WPIX-DT (33); WPIX (11); WPXN-TV (31); WRNN-DT (48); WSAH (43); WTBY-DT (27); WTBY-TV (54); WWOR-TV (9); WXTV-DT (40); WXTV (41)

KYW-DT (26); KYW-TV (3); WBPH-TV (60); WCAU-DT (67); WCAU (10); WFMZ-DT (46); WFMZ-TV (69); WGTW (48); WMCN-DT (44); WMGM-TV (40); WPHL-DT (54); WPHL-TV (17); WPPX-DT (31); WPPX (61); WPSG-DT (32); WPSG (57); WPVI-DT (64); WPVI-TV (6); WTVE-DT (25); WTVE (51); WTXF-DT (42); WTXF-TV (29); WUVP-DT (66); WUVP-TV (65); WWSI-DT (49); WWSI (62)

New Jersey <i>Digital</i> Station Totals as	of Dec	ember	1, 2004
	VHF	UHF	TOTAL
Commercial Television	0	4	4
Educational Television	0	5	5
	0	9	9

New Jersey Analog Station Totals as of December 1, 20			1, 2004
	VHF	UHF	TOTAL
Commercial Television	0	5	5
Educational Television	0	5	5
	0	10	10

WMCN-DT

Ch. 44

Network Service: IND.

Grantee: Lenfest Broadcasting LLC, 19 New York Ave., Atlantic City, NJ 08401.

Studio: 19 S. New York Ave., Atlantic City, NJ 08401.

Malling Address: 19 S. New York Ave., Atlantic City, NJ 08401.

Phone: 609-441-1120. Fax: 609-441-9559.

E-mail: contact@wmcn.tv

Web Site: http://www.wmcn.tv

Technical Facilities: Channel No. 44 (650-656 MHz). Authorized power: 200-kw max. visual, aural. Antenna: 922-ft above av. terrain, 906-ft. above ground, 1017-ft.

above sea level.

Latitude 39° 43' 41" Longitude 74° 50' 39" Note: Latitude and longitude coordinates shown are based on the North American Datum of 1927 (NAD 27) as currently required by the Mass Media Bureau of the FCC.

Ownership: H. Chase Lenfest.

Began Operation: June 12, 2002. Operating under Special Temporary Authority at reduced height. Analog operations ceased 2002/12/13.

Personnel:

Robert M. Lund, Vice President & General Manager.

Steve Cass, General Sales Manager.

Volislav Radosavijevic, Chief Engineer.

Mark Chesterton, Traffic Manager & Program Director.

Kate S. Wigginton, Marketing & Public Affairs Manager.

Justin LeFevre, Production Manager.

City of License: Atlantic City. Station DMA: Philadelphia, PA. Rank: 4.

WWSI

Ch. 62

Network Service: TMO

Licensee: Hispanic Broadcasters of Philadelphia LLC, 2919 W. 17th Ave., Suite 211. Longmont, CO 80503.

Studio: 1341 N. Delaware Ave., No. 408, Philadelphia, PA 19125.

Mailing Address: 1341 N. Delaware Ave., No. 408, Philadelphia, PA 19125.

Phone: 215-634-8862. Fax: 215-425-2683.

E-mail: wwsi@wwsi-tv.com

Web Site: http://www.wwsi-tv.com

Technical Facilities: Channel No. 62 (758-764 MHz). Authorized power: 5000-kw max. visual. Antenna: 996-ft above av. terrain, 948-ft, above ground, 1013-ft. above sea level.

> 15 Longitude 74° 59"

Holds CP for change to 972-ft above av. terrain, 970-ft. above ground, 1005-ft. above sea level; lat. 39° 37' 53", long. 74° 21' 12", BMPCT-990921AAM.

Transmitter: 1476-ft. SE of Stage Rd. & Otis Borg Rd. Intersection.

Digital Facilities: Channel No. 49 (680-686 MHz). Power: 130-kw max. visual. Antenna: 972-ft above av. terrain, 970-ft. above ground.

> Latitude Longitude

FCC Digital File Number: BPCDT-19991019ABE. Granted: January 17, 2002.

Note: Latitude and longitude coordinates shown are based on the North American Datum of 1927 (NAD 27) as currently required by the Mass Media Bureau of the FCC.

Ownership: Garden State Communications (Group Owner); Council Tree Communications (Group Owner)

Began Operation: January 17, 2001. Transfer of 75% interest to Council Tree Communications by Garden State Communications approved by FCC March 8, 2000

Represented (legal): Vinson & Elkins LLP.

Represented (engineering): Lechman & Johnson Inc.

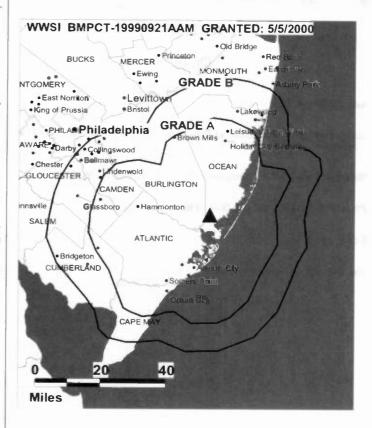
Personnel:

Uriel Rendon, General Manager.

Dennis Buell, Chief Engineer.

Hector Torres, Marketing Director

Rates: On request.



© 2005 Warren Communications News

City of License: Atlantic City. Station DMA: Philadelphia, PA. Rank: 4.

GrandTotal	Cable	Non-cable	Total
	TV Households	TV Households	TV Households
Estimated Station Totals * Average Weekly Circulation (2004) Average Dally Circulation (2004)	42,730 4,871	0	42,730 4,871 2,906
Station OMA Total	Cable	Non-cable	Total
	TV Households	TV Households	TV Households
Estimated Station Totals * Average Weekly Circulation (2004) Average Daily Circulation (2004)	42,730 4,871	0	42,730 4,871 2,906

Estimated station totals are sums of the Nielsen TV and Cable TV household estimates for each county in which the station registers viewing of more than 5% as per the Nielsen Survey Methods

WWSI-DT

Ch. 49

Network Service: TMO.

Licensee: Hispanic Broadcasters of Philadelphia LLC, 2919 17th Ave., Suite 211, Longmont, CO 80503.

Mailing Address: 1341 N. Delaware Ave., Suite 408, Philadelphia, PA 19125.

Phone: 215-634-8862; 609-449-0049. Fax: 215-425-2083.

E-mail: wwsi@wwsi-tv.com

Web Site: http://www.wwsi-tv.com

Technical Facilities: Channel No. 49 (680-686 MHz). Authorized power: 130-kw max. visual. Antenna: 972-ft above av. terraln, 970-ft, above ground.

> Latitude Longitude

Note: Latitude and longitude coordinates shown are based on the North American Datum of 1927 (NAD 27) as currently required by the Mass Media Bureau of the FCC.

Ownership: Garden State Communications (Group Owner); Council Tree Communications (Group Owner).

Began Operation: November 1, 2002. High Definition.

Represented (legal): Vinson & Elkins LLP.

Personnel:

Uriel Rendon, General Manager.

City of License: Atlantic City. Statlon DMA: Philadelphia, PA. Rank: 4.

WNJU Ch. 47

Network Service: TMO.

Licensee: NBC Telemundo License Co., c/o NBC Inc., 1299 Pennsylvania Ave. NW, Washington, DC 20004.

Studio: 2200 Fletcher Ave., Fort Lee, NJ 07024.

Sales Office: 1775 Broadway, 3rd Floor, New York, NY 10019.

Mailing Address: 2200 Fletcher Ave., Fort Lee, NJ 07024.

Phone: 201-288-5550; 201-969-4247. Fax: 201-288-0129

E-mail: correo@noticiero47.com

Web Site: http://www.noticlero47.com

Technical Facilities: Channel No. 47 (668-674 MHz). Authorized power: 4570-kw max. visual. Antenna: 1508-ft above av. terrain, 1549-ft. above ground, 1561-ft.

above sea level.

Latitude 40° 42' 43" Longitude 74° 00' 49"

Holds CP for change to 4000-kw max. visual, 1503-ft above av. terrain, 1529-ft. above ground, 1542-ft. above sea level; BPCT-19991028AAN.

Digital Facilities: Channel No. 36 (602-608 MHz). Power; 832-kw max. vlsual. Antenna: 1137-ft above av. terrain, 1330-ft. above ground.

Latitude 40° 44' 54" Longitude 73° 59' 10"

FCC Digital File Number: BPCDT-19991004ABJ. Granted: September 24, 2002.

Note: Latitude and longitude coordinates shown are based on the North American Datum of 1927 (NAD 27) as currently required by the Mass Media Bureau of the FCC.

Satellite Earth Station: Transmitter Harris; Miralite, 3.7-meter C-band; Scientific-Atlanta, M/A-Com receivers.

News Services: UPI, CNN Newsource, AP. Ownership: NBC Universal (Group Owner).

Began Operation: May 16, 1965.

Represented (sales): Telemundo Network Sales.
Represented (legal): Hogan & Hartson LLP.

Represented (engineering): Hammett & Edison Inc.

Personnel:

Manuel Martinez, General Manager.

Sylvia Santiago, Operations Manager.

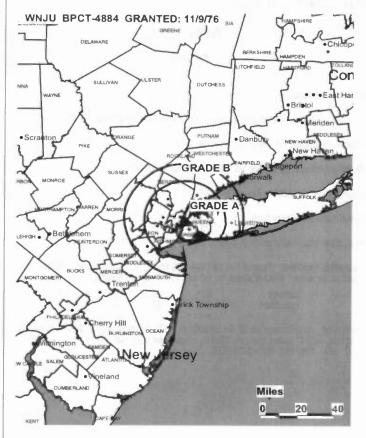
Jose Pagan, General Sales Manager.

Michael Velazquez, Local Sales Manager.

Rick Schwartz, National Sales Manager.

Hugo Balta, News Director.

Bill Mierisch, Engineering Director.



© 2005 Warren Communications News

Morris Marotta, Vice President, Finance.

Isabel Martin, Marketing Director.

Manolo Oliva-Garcia, Public Affairs Director.

Highest 30 Sec. Rate: \$8000.

City of License: Linden. Station DMA: New York, NY. Rank: 1.

GrandTotal	Cable TV Households	Non-cable TV Households	Total TV Households
Estimated Station Totals * Average Weekly Circulation (2004) Average Daily Circulation (2004)	2,887,600 275,477	836,360 103,503	3,723,960 378,980 218,547
Station DMA Total	Cable	Non-cable	Total
	I V Mousenoias	TV Households	TV Households

^{*}Estimated station totals are sums of the Nielsen TV and Cable TV household estimates for each county in which the station registers viewing of more than 5% as per the Nielsen Survey Methods.

WMBC-DT

Ch. 18

Network Service: IND.

Grantee: Mountain Broadcasting Corp., 99 Clinton Rd., West Caldwell, NJ 07006.

Studio: 99 Clinton Rd., West Caldwell, NJ 07006.

Mailing Address: 99 Clinton Rd, West Caldwell, NJ 07006.

Phone: 973-852-0300. Fax: 973-852-0377.

E-mail: Info@wmbctv.com

Web Site: http://www.wmbctv.com

Technical Facilities: Channel No. 18 (494-500 MHz). Authorized power: 95-kw max. visual. Antenna: 1093-ft above av. terraln, 724-ft. above ground.

Latitude Longitude 41° 74° 00' 35

43° 32°

Requests modification of CP for change to 1000-kw max. visual, 820-ft above av. terrain, 633-ft. above ground, 1027-ft. above sea level; lat. 40° 51' 53", long. 74° 12' 003", BMPCDT-20040722ADG. Note: Latitude and longitude coordinates shown are based on the North American Datum of 1927 (NAD 27) as currently required by the Mass Media Bureau of the FCC.

News Service: Pathfire.

Ownership: Mountain Broadcasting Corp. (Group Owner).

Began Operation: April 3, 2003. Operating under Special Temporary Authority at 0.23-kw max. visual.

Personnel:

Joon S. Joo. President

Sun Young Joo, Chairman.

Victor Joo, General Manager & Sales Manager.

Hansen Lau, News Director & Program Director.

Joe Rivera, Chief Engineer.

Thomas Cha, Business Manager.

Sooji Park, Finance Manager.

Sue Orangeo, Traffic Manager.

City of License: Newton. Station DMA: New York, NY. Rank: 1.

WMBC-TV Ch. 63

Network Service: IND.

Licensee: Mountain Broadcasting Corp., 500 Weldon Rd., Box 985, Lake Hopatcong, NJ 07849-0156.

Studio: 99 Clinton Rd., West Caldwell, NJ 07006-6601

Mailing Address: 99 Clinton Rd., West Caldwell, NJ 07006-6601.

Phone: 973-852-0300. Fax: 973-808-5516.

E-mail: Info@wmbctv.com

Web Site: http://www.wmbctv.com

Technical Facilities: Channel No. 63 (764-770 MHz). Authorized power: 2190-kw max. visual. Antenna: 732-ft above av. terrain, 253-ft. above ground, 1591-ft. above sea level.

Latitude 41° 00' 36" Longitude 74° 35' 39"

Holds CP for change to 5000-kw max. visual, 1142-ft above av. terrain, 673-ft. above ground, 1998-ft. above sea level; lat. 41° 00' 43", long. 74° 35' 32", BPCT-980126KH.

Transmitter: Weldon Rd., 2.8-mi. SE of Sparta.

Digital Facilities: Channel No. 18 (494-500 MHz). Power: 95-kw max, visual. Antenna: 1093-ft above av. terrain, 724-ft. above ground.

Latitude 41° 00' 43 Longitude 74° 35' 32

FCC Digital File Number: BPCDT-19991029AFC. Granted: June 01, 2001

Note: Latitude and longitude coordinates shown are based on the North American Datum of 1927 (NAD 27) as currently required by the Mass Media Bureau of the FCC.

Satellite Earth Station: Transmitter Comark; Comtech, 5-meter KC-band.

Ownership: Mountain Broadcasting Corp. (Group Owner).

Began Operation: April 26, 1993.

Represented (legal): Fleischman & Walsh LLP.

Represented (engineering): du Treil, Lundin & Rackley Inc.

Personnel:

Sun Young Joo, Chairman.

Joon Joo, President.

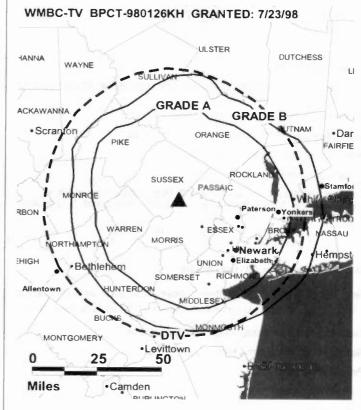
Victor Joo, General Manager & Sales Manager.

Hansen Lau, News & Program Director.

Joe Rivera, Chief Englneer.

Thomas Cha, Business Manager.

Sooji Park, Finance Manager.



© 2005 Warren Communications News

Sue Orangeo, Traffic Manager.

Rates: On request.

City of License: Newton. Station DMA: New York, NY. Rank: 1.

Cable TV Households	Non-cable TV Households	Total TV Households
54,380 2,719	25,400 2,540	79,780 5,259 1,233
	TV Households 54,380	TV Households TV Households 54,380 25,400

Station OMA Total	Cable	Non-cable	Total
	TV Households	TV Households	TV Households
Estimated Station Totals * Average Weekly Circulation (2004) Average Daily Circulation (2004)	54,380 2,719	25,400 2,540	79,780 5,259 1,233

^{*}Estimated station totals are sums of the Nielsen TV and Cable TV household estimates for each county in which the station registers viewing of more than 5% as per the Nielsen Survey Methods.

WUVP-DT Ch. 66

Network Service: UNV.

Licensee: Station Group Prtshp. of Vineland, 42nd Floor, 152 W. 57th St., c/o Julius Genachowski, New York, NY 10019.

Studio: 4449 N. Delsea Dr., Newfield,, NJ 08344.

Mailing Address: 4449 N. Delsea Dr., Newfield, NJ 08344.

Phone: 856-691-6565. Fax: 856-691-2483.

E-mail: eortiz@univision.net

Technical Facilities: Channel No. 66 (782-788 MHz). Authorized power: 500-kw max. visual. Antenna: 1299-ft above av. terrain, 1220-ft, above ground, 1512-ft. above sea level.

Latitude 40° 02' 30' Longitude 75° 14' 11'

Transmitter: Church Ave. Rd., N of Chew Rd.

Note: Latitude and longitude coordinates shown are based on the North American Datum of 1927 (NAD 27) as currently required by the Mass Media Bureau of the FCC.

Ownership: Univision Communications Inc. (Group Owner)

Represented (legal): Hogan & Hartson LLP.

Personnel:

Diana Bald, General Manager.

Chris Loftin, Traffic Manager.

Elizabeth Sanchez, Traffic Coordinator.

Ed Tabian, Maintenance Engineer.

Bob Webb, General Sales Manager.

Ken Nanus, National Sales Manager.

Eddy Petrosky, Local Sales Manager.

Josue Duarte, Promotions & Production Manager.

Erica Ortiz, Marketing & Communications Coordinator.

Aida Rosario, Community Relations Manager.



© 2005 Warren Communications News

John Skelnik, Chief Engineer.

Chuck Datz, Assistant Chief Engineer

Robin Rusinski, Business Manager.

Susan Tharp, Staff Accountant.

City of License: Vineland. Station DMA: Philadelphia, PA. Rank: 4.

WUVP-TV

(formerly WUVP)

Ch. 65

Network Service: UNV.

Licensee: Univision Partnership of Vineland, 1999 Avenue of the Stars, Suite 3050

Los Angeles, CA 90067.

Studio: 4449 N. Delsea Dr., Newfield, NJ 08344.

Malling Address: 4449 N. Delsea Dr., Newfield, NJ 08344.

Phone: 856-691-6565. Fax: 856-691-2483.

E-mail: eortiz@univision.net

Technical Facilities: Channel No. 65 (776-782 MHz). Authorized power: 4070-kw max. visual. Antenna: 1299-ft above av. terrain, 1220-ft. above ground, 1512-ft. above sea level.

> 400 002 30" Longitude 75° 14 11"

Transmitter: 400-405 Domino Lane.

Digital Facilities: Channel No. 66 (782-788 MHz). Power: 500-kw max. visual. Antenna: 1299-ft above av. terrain, 1220-ft. above ground, 1512-ft. above sea level.

> 40° 021 30" 14 Longitude 75° 11"

Note: Latitude and longitude coordinates shown are based on the North American Datum of 1927 (NAD 27) as currently required by the Mass Media Bureau of the FCC.

Satellite Earth Stations: AFC, 3.7-meter Ku-band; Paraclipse, 4.6-meter C-band; Standard Communications, M/A-Com receivers.

Ownership: Univision Communications Inc. (Group Owner)

Began Operation: July 21, 1981. Sale to present owner by USA Broadcasting approved by FCC May 21, 2001. Sale to USA Broadcasting by Press Broadcasting Co. approved by FCC December 1986 Television Digest, Vol. 26:52). Sale to Press Broadcasting Co. by Trustee in Bankruptcy approved by FCC April 30, 1985.

Represented (legal): Hogan & Hartson LLP.

Personnel:

Diana Bald, General Manager.

Chris Loftin, Traffic Manager

Elizabeth Sanchez, Traffic Coordinator.

Ed Tabian, Maintenance Engineer.

Bob Webb, General Sales Manager

Ken Nanus, National Sales Manager.

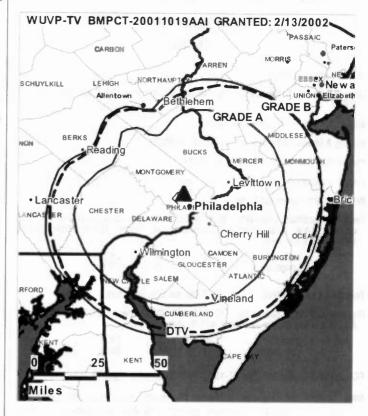
Eddy Petrosky, General Sales Manager.

Josue Duarte, Promotions & Production Manager

Erica Ortiz, Marketing & Communications Coordinator

Aida Rosario, Community Relations Manager.

John Skelnik, Chief Engineer



© 2005 Warren Communications News

Chuck Datz, Assistant Chief Engineer

Robin Rusinski, Business Manager

Susan Tharp, Staff Accountant

Rates: On request.

GrandTotal

City of License: Vineland. Station DMA: Philadelphia, PA. Rank: 4,

Circulation © 2004 Nielsen. Coverage based on Nielsen study

	TV Households	TV Households	TV Households
Estimated Station Totals * Average Weekly Circulation (2004) Average Daily Circulation (2004)	135,000 11,896	46,720 3,377	181,720 15,273 10,389
Station OMA Total	Cable TV Households	Non-cable TV Households	Total TV Households
Estimated Station Totals * Average Weekly Circulation (2004) Average Dally Circulation (2004)	135,000 11,896	46,720 3,377	181,720 15,273 10,389

Cable

Non-cable

Total

^{*}Estimated station totals are sums of the Nielsen TV and Cable TV household estimates for each county in which the station registers viewing of more than 5% as per the Nielsen Survey Methods.

WMGM-TV Ch. 40

Network Service: NBC

Licensee: Access1. New Jersey License Co., 505 8th Ave., 9th Floor, New York, NY

10018

Studio: 1601 New Rd., Linwood, NJ 08221.

Mailing Address: 1601 New Rd., Linwood, NJ 08221

Phone: 609-927-4440. Fax: 609-927-7014.

E-mail: gm@nbc40.net

Web Site: http://www.nbc40.net

Technical Facilities: Channel No. 40 (626-632 MHz). Authorized power: 740-kw max. visual, 174-kw aural. Antenna: 420-ft above av. terrain, 426-ft. above ground,

430-ft. above sea level.

Latitude 28" 56" Longitude

Transmitter: Avalon Blvd., 2.7-mi. W of Sea Isle City, Swainton.

Digital Facilities: Channel No. 36 (602-608 MHz). Power: 200-kw max. visual.

56

Antenna: 420-ft above av. terrain, 425-ft. above ground.

Longitude 74° 45

FCC Digital File Number: BPCDT-19991029AFH. Granted: April 09, 2001.

Note: Latitude and longitude coordinates shown are based on the North American Datum of 1927 (NAD 27) as currently required by the Mass Media Bureau of the FCC.

Multichannel TV Sound: Stereo only.

Satellite Earth Station: ChannelMaster,

News Service: NBC News Channel.

Ownership: Access.1 Communications Corp

Began Operation: January 25, 1966. Sale to South Jersey Radio Inc. by William C. Wotring Jr., et al., approved by FCC February 25, 1981. Involuntary transfer of control from Howard L. Green, voting trustee to Estates of Howard L. Green & Donald M. Simmons Jr. approved by FCC December 2, 2002. Sale to present owner by South Jersey Radio Inc. approved by FCC 2003.

Represented (legal): Rubin, Winston, Diercks, Harris & Cooke LLP.

Represented (engineering): Lohnes & Culver.

Personnel:

Ron Smith, General Manager.

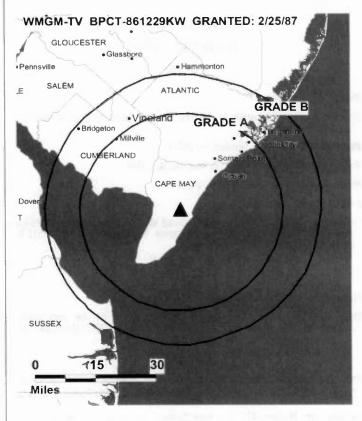
Willie Munns, Production Manager.

Kathi Bauder, Traffic Manager.

John Ford, General Sales Manager.

Harvey Cox, News Director.

Frank Polisano, Chief Engineer.



© 2005 Warren Communications News

Terri Cowan, Business Manager.

Average Weekly Circulation (2004)

Average Daily Circulation (2004)

Julie Mulhall, Program & Promotion Director.

Rates: On request.

City of License: Wildwood. Station DMA: Philadelphia, PA. Rank: 4.

Circulation © 2004 Nielsen. Coverage based on Nielsen study.

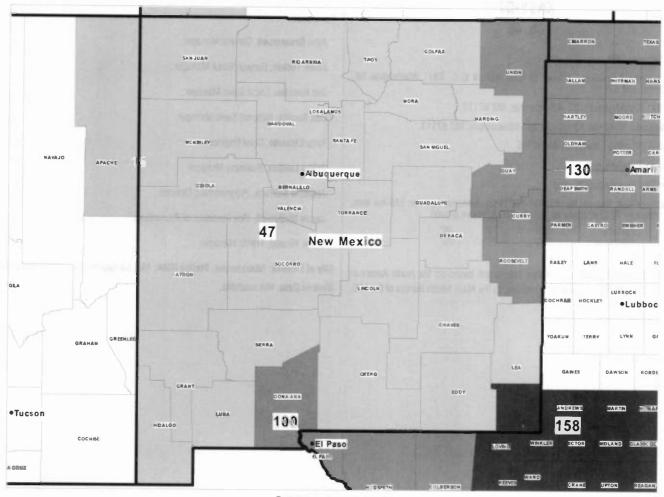
Grand Iolai	TV Households	TV Households	TV Households
Estimated Station Totals * Average Weekly Circulation (2004) Average Daily Circulation (2004)	176,090 59,748	0	176,090 59,748 21,582
Station DMA Total	Cable Non-ca TV Households TV House		Total TV Households
Estimated Station Totals *	176,090	0	176,090

*Estimated station totals are sums of the Nielsen TV and Cable TV household estimates for each county in which the station registers viewing of more than 5% as per the Nielsen Survey Methods.

59,748

59,748

21.582



©	2005	Warren	Communications	News	
---	------	--------	----------------	------	--

MARKET	NIELSEN DMA TV HOUSEHOLDS	RANK	MARKET AREA COMMERCIAL STATIONS
Albuquerque-Santa Fe, NM		47	KASA-DT (27); KASA-TV (2); KASY-DT (45); KASY-TV (50); KBIM-DT (41); KBIM-TV (10); KCHF (11); KHFT (29); KLUZ-TV (41); KNAT-DT (24); KNAT (23); KOAT-DT (21); KOAT-TV (7); KOB-DT (26); KOB-TV (4); KOBF-DT (17); KOBF (12); KOBG-TV (6); KOBR-DT (38); KOBR (8); KOCT (6); KOVT-DT (12); KOVT (10); KREZ-DT (15); KREZ-TV (6); KRPV (27); KROE-DT (16); KROE (13); KTEL-TV (25); KTFQ-TV (14); KTLL-TV (33); KWBO-DT (29); KWBO (19)
El Paso, TX-Las Cruces, NM		100	KDBC-TV (4); KFÓX-DT (15); KFOX-TV (14); KÍNT-TV (26); KTDO-DT (47); KTDO (48); KTFN (65); KTSM-TV (9); KVIA-DT (17); KVIA-TV (7); XEJ-TV (5); XEPM-TV (2); XHIJ-TV (44)
Amarillo, TX	190,120	130	KAMR-DT (42); KAMR-TV (4); KCIT-DT (15); KCIT (14); KFDA-DT (9); KFDA-TV (10); KPTF (18); KVIH-DT (20); KVIH-TV (12); KVII-DT (23); KVII-TV (7)
Odessa-Midland, TX	135,450	158	KMID-DT (26); KMID (2); KMLM (42); KOSA-DT (31); KOSA-TV (7); KPEJ (24); KPXK (30); KUPB (18); KWAB-TV (4); KWES-DT (15); KWES-TV (9)

New Mexico Digital Station Totals as of December 1, 2004				
	VHF	UHF	TOTAL	
Commercial Television	1	12	13	
Educational Television	0	4	4	

16

17

New Mexico Analog Station Totals a	as of December 1, 200			
	VHF	UHF	TOTAL	
Commercial Television	12	9	21	
Educational Television	2	2	4	
	14	11	25	

New Mexico — Albuquerque

KASY-DT Ch. 45

Network Service: UPN.

Licensee: Acme Television Licenses of New Mexico LLC, 8341 Washington NE,

Albuquerque, NM 87113.

Studio: 8341 Washington St. NE, Albuquerque, NM 87113.

Mailing Address: 8341 Washington St. NE, Albuquerque, NM 87113.

Phone: 505-797-1919. Fax: 505-344-1145.

E-mail: ktucker@kwbq.com

Web Site: http://www.upn50tv.com

Technical Facilities: Channel No. 45 (656-662 MHz). Authorized power: 245-kw max. visual. Antenna: 4222-ft above av. terrain, 220-ft. above ground.

Latitude Longitude 106°

Note: Latitude and longitude coordinates shown are based on the North American Datum of 1927 (NAD 27) as currently required by the Mass Media Bureau of the FCC.

Ownership: ACME Communications Inc. (Group Owner).

Began Operation: June 1, 2003. Standard Definition.

Personnel:

John Greenwood, General Manager.

Kevin Tucker, General Sales Manager.

Joe Houston, Local Sales Manager.

Dan Buchta, National Sales Manager.

Tony Liparoto, Chief Engineer.

Jason Luellen, Business Manager.

Judiesin Baldwin, Programming Director.

Jamie McDowell, Vice President of Promotions.

Steve Wruski, Traffic Manager.

City of License: Albuquerque. Station DMA: Albuquerque-Santa Fe, NM. Rank: 47.

KASY-TV Ch. 50

Network Service: UPN.

Licensee: ACME Television Licenses of New Mexico LLC, 8341 Washington NE, Albuquerque, NM 87113.

Albuquerque, MIN 07 113.

Studio: 8341 Washington NE, Albuquerque, NM 87113.

Mailing Address: 8341 Washington NE, Albuquerque, NM 87113.

Phone: 505-797-1919. Fax: 505-344-1145.

E-mail: ktucker@kwbq.com

Web Site: http://www.upn50tv.com

Technical Facilities: Channel No. 50 (686-692 MHz). Authorized power: 1399-kw max. visual. Antenna: 4222-ft above av. terrain, 220-ft. above ground, 10829-ft. above sea level.

Latitude 35° 12' 48" Longitude 106° 27' 00"

Transmitter: to Sandia Crest

Digital Facilities: Channel No. 45 (656-662 MHz). Power: 245-kw max. visual. Antenna: 4222-ft above av. terrain, 220-ft. above ground.

Latitude 35° 12' 48' Longitude 106° 27' 00'

FCC Digital File Number: BMPCDT-20011102AAG. Granted: December 14, 2001.

Note: Latitude and longitude coordinates shown are based on the North American Datum of 1927 (NAD 27) as currently required by the Mass Media Bureau of the FCC.

Ownership: ACME Communications Inc. (Group Owner).

Began Operation: October 6, 1995. Sale to present owner by Ramar Communications II Ltd. approved by FCC June 18, 1999. ACME Communications Inc. went public September 30, 1999.

Represented (legal): Leventhal, Senter & Lerman PLLC.

Personnel:

John Greenwood, General Manager

Kevin Tucker, General Sales Manager.

Dan Buchta, Local Sales Manager.

Joe Houston, Local Sales Manager.

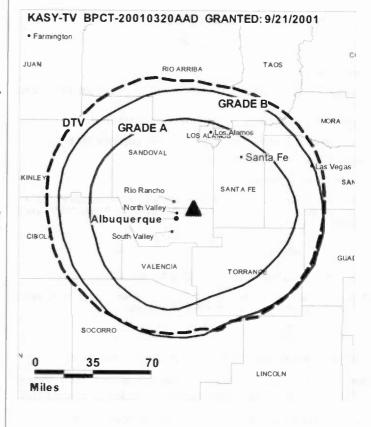
Tony Liparoto, Chief Engineer.

Jamie McDowell, Vice President, Promotions.

Judiesin Baldwin, Program Director.

Jason Luellen, Business Manager.

Steve Wroski, Traffic Manager.



© 2005 Warren Communications News

Rates: On request.

City of License: Albuquerque. Station DMA: Albuquerque-Santa Fe, NM. Rank: 47.

GrandTotal	Cable	Non-cable	Total
	TV Households	TV Households	TV Households
Estimated Station Totals * Average Weekly Circulation (2004) Average Daily Circulation (2004)	271,420 68,613	256,350 57,706	527,770 126,319 39,616

Station DMA Total	Cable	Non-cable	Total
	TV Households	TV Households	TV Households
Estimated Station Totals * Average Weekly Circulation (2004) Average Dally Circulation (2004)	271,420 68,613	256,350 57,706	527,770 126,319 39,616

[&]quot;Estimated station totals are sums of the Nielsen TV and Cable TV household estimates for each county in which the station registers viewing of more than 5% as per the Nielsen Survey Methods.

KLUZ-TV Ch. 41

Network Service: UNV.

Licensee: Entravision Holdings LLC, 11900 Olympic Blvd., Suite 590, Los Angeles, CA 90064.

Studio: 2725 Broadbent Pkwy. NE, Suite F, Albuquerque, NM 87107.

Mailing Address: 2725 Broadbent Pkwy. NE, Suite F, Albuquerque, NM 87107.

Phone: 505-344-5589. Fax: 505-344-8714.

E-mail: lhernandez@entravision.com

Technical Facilities: Channel No. 41 (632-638 MHz). Authorized power; 1200-kw max. visual, 58.9-kw aural. Antenna: 4121-ft above av. terrain, 118-ft. above ground, 10758-ft. above sea level.

Latitude Longitude

35° 106° 12' 26'

41" 56"

Transmitter: Sandia Crest, approx. 30-mi. NE of Albuquerque.

Digital Facilities: Channel No. 42 (638-644 MHz). Power: 321-kw max. visual. Antenna: 4140-ft above av. terrain, 125-ft. above ground.

Latitude Longitude 35° 106° 12' 26'

FCC Digital File Number: BMPCDT-20000501AET. Granted: February 05, 2001.

Note: Latitude and longitude coordinates shown are based on the North American Datum of 1927 (NAD 27) as currently required by the Mass Media Bureau of the FCC.

Satellite Earth Station: Transmitter Comark; Scientific-Atlanta, 5-meter.

Ownership: Entravision Communications Corp. (Group Owner).

Began Operation: September 5, 1987.

Represented (sales): Univision.

Represented (legal): Thompson, Hine & Flory LLP.

Represented (engineering): JP Associates.

Personnel:

Margarita Wilder, General Manager & General & Local Sales Manager.

Delia J. Montoya, Promotion Coordinator.

Jonathan Montes, Production Manager.

Gretchen Young, Research Analyst.

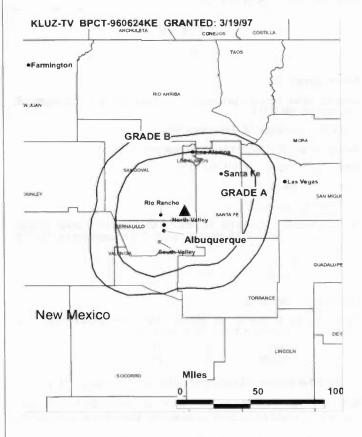
Carmen Rockwell, Office Manager.

Kambiz Victory, Chief Englneer.

Annmarie Salazar, Controller.

Adrienna Valcreau, Program Director & Traffic Manager.

Rates: On request.



© 2005 Warren Communications News

City of License: Albuquerque. Station DMA: Albuquerque-Santa Fe, NM. Rank: 47.

GrandTotal	Cable	Non-cable	Total
	TV Households	TV Households	TV Households
Estimated Station Totals * Average Weekly Circulation (2004) Average Daily Circulation (2004)	144,120 14,456	142,790 15,800	286,910 30,256 14,308

Station DMA Total	Cable	Non-cable	Total
	TV Households	TV Households	TV Households
Estimated Station Totals * Average Weekly Circulation (2004) Average Daily Circulation (2004)	139,570 13,972	142,790 15,800	282,360 29,772 14,144

Other DMA Total	Cable	Non-cable	Total
	TV Households	TV Households	TV Households
Estimated Station Totals * Average Weekly Circulation (2004) Average Daily Circulation (2004)	4,550 484	0	4,550 484 164

^{*}Estimated station totals are sums of the Nielsen TV and Cable TV household estimates for each county in which the station registers viewing of more than 5% as per the Nielsen Survey Methods.

New Mexico - Albuquerque

KNAT-DT

Ch. 24

Network Service: TBN.

Grantee: Trinity Broadcasting Network Inc., 2442 Michelle Dr., Tustin, CA 92780.

Studio: 1510 Coors Rd. NW, Albequerque, NM 87121.

Mailing Address: 1510 Coors Rd. NW, Albequerque, NM 87121.

Phone: 505-836-6585. Fax: 505-831-8725.

E-mail: knat@xc.org

Web Site: http://www.aatv.org/knat/

Technical Facilities: Channel No. 24 (530-536 MHz). Authorized power: 200-kw max. visual. Antenna: 4078-ft above av. terraln, 59-ft. above ground.

Latitude 35° 12' 5-Longitude 106° 27' 00

Note: Latitude and longitude coordinates shown are based on the North American Datum of 1927 (NAD 27) as currently required by the Mass Media Bureau of the FCC.

Ownership: Trinity Broadcasting Network Inc. (Group Owner).

Began Operation: Station operating under Special Temporary Authority; no on-air date

Personnel:

Gary Pratz, Production Manager.

Cynthia Mansfield, Station Manager.

Ben Miller, Chief Engineer.

City of License: Albuquerque. Station DMA: Albuquerque-Santa Fe, NM. Rank: 47.

New Mexico - Albuquerque

KNAT Ch. 23

Network Service: TBN.

Licensee: Trinity Broadcasting Network Inc., 2442 Michelle Dr., Tustin, CA 92780.

Studio: 1510 Coors Blvd. NW, Albuquerque, NM 87121-1152.

Mailing Address: 1510 Coors Blvd. NW, Alboquirque, NM 87121.

Phone: 505-836-6585. Fax: 505-831-8725.

E-mail: knat@xc.org

Web Site: http://www.aatv.org/knat/

Technical Facilities: Channel No. 23 (524-530 MHz), Authorized power: 1191-kw max. & 387-kw horizontal visual, 119.1-kw & 38.7-kw horizontal aural. Antenna: 4130-ft above av. terrain, 136-ft. above ground, 10748-ft. above sea level.

Latitude 35° 12' 54" Longitude 106° 27' 02"

Transmitter: Sandla Crest, Cibola National Forest.

Digital Facilities: Channel No. 24 (530-536 MHz). Power: 200-kw max. visual. Antenna: 4078-ft above av. terrain, 59-ft. above ground.

Latitude 35° 12' 54' Longitude 106° 27' 02'

FCC Digital File Number: BPCDT-19991101AHW. Granted: March 07, 2001

Note: Latitude and longitude coordinates shown are based on the North American Datum of 1927 (NAD 27) as currently required by the Mass Media Bureau of the FCC.

Multichannel TV Sound: Separate audio program.

Satellite Earth Stations: Transmitter Philips; Harris, 6-meter C-band; Scientific-Atlanta, 7-meter C-band.

Ownership: Trinity Broadcasting Network Inc. (Group Owner).

Began Operation: August 10, 1975. Sale to present owner by All American TV Inc. approved by FCC May 8, 2000. Sale to All American TV Inc. by Trinity Broadcasting Network approved by FCC November 6, 1989. Sale to Trinity by John Carson, et al., approved by FCC December 4, 1985. Sale to Carson group by Eddie L. Pena, et al., approved by FCC July 23, 1982. Station left air in 1985 (Television Digest, Vol. 25:24). Later resumed operation.

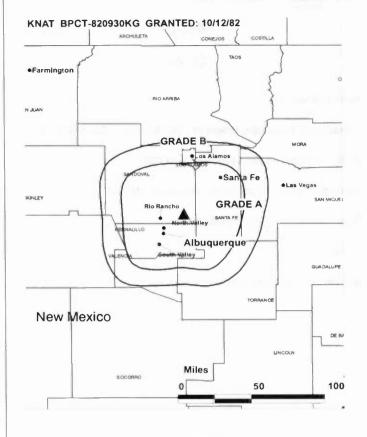
Personnel:

Gary Pratz, Production Manager.

Cynthia Mansfield, Station Manager.

Ben Miller, Chief Englneer.

Highest 30 Sec. Rate: \$25.



© 2005 Warren Communications News

City of License: Albuquerque. Station DMA: Albuquerque-Santa Fe, NM. Rank: 47.

GrandTotal	Cable	Non-cable	Total
	TV Households	TV Households	TV Households
Estimated Station Totals * Average Weekly Circulation (2004) Average Daily Circulation (2004)	6,690 368	3,580 265	10,270 633 141

Station DMA Total	Cable	Non-cable	Total
	TV Households	TV Households	TV Households
Estimated Station Totals * Average Weekly Circulation (2004) Average Daily Circulation (2004)	6,690 368	3,580 265	10,270 633 141

^{*}Estimated station totals are sums of the Nielsen TV and Cable TV household estimates for each county in which the station registers viewing of more than 5% as per the Nielsen Survey Methods.

New Mexico — Albuquerque

KOAT-DT Ch. 21

Network Service: ABC

Grantee: KOAT Hearst-Argyle Television Inc., 888 7th Ave., New York, NY 10106.

Studio: 3801 Carlisle Blvd. NE, Albuquerque, NM 87125.

Malling Address: Box 25982, Albuquerque, NM 87125.

Phone: 505-884-7777. Fax: 505-884-6282.

E-mail: dbrown @hearst.com

Web Site: http://www.thenewmexicochannel.com

Technical Facilities: Channel No. 21 (512-518 MHz). Authorized power: 280-kw max.

visual. Antenna: 4078-ft above av. terrain, 79-ft. above ground.

Latitude Longitude

35° 106°

0

12'

53" 001"

Note: Latitude and longitude coordinates shown are based on the North American Datum of 1927 (NAD 27) as currently required by the Mass Media Bureau of the FCC.

Ownership: Hearst-Argyle Television Inc. (Group Owner).

Began Operation: May 1, 2002. Standard and High Definition. Operating under Special under Special Temporary Authority at 140-kw max. vlsual.

Represented (sales): Eagle Television Sales.

Represented (legal): Verner, Lilpfert, Bernhard, McPherson & Hand,.

Represented (engineering): John F. X. Browne & Associates PC.

Personnel:

Mary Lynn Roper, President & General Manager.

Brian Bouloy, Production Manager.

Jennifer Krisco, Creative Services Director.

Debbie Apodaca, Traffic Manager.

Laura Hargis, General Sales Manager.

Frank Montoya, Local Sales Manager.

Melissa Coburn, National Sales Manager.

Sue Stephens, News Director.

Andrew Vrees, Assistant News Director.

Dan Brown, Chief Engineer.

John Sylvester, Business Manager.

John Trambley, Program Director.

City of License: Albuquerque. Station DMA: Albuquerque-Santa Fe, NM. Rank: 47.

KOAT-TV (formerly KOAP-TV)

Ch. 7

(Operates satellites KOCT, Carlsbad; KOVT, Silver City)

Network Service: ABC.

Licensee: KOAT Hearst-Argyle Television Inc., 888 7th Ave., New York, NY 10106.

Studio: 3801 Carlisle Blvd. NE, Albuquerque, NM 87107.

Mailing Address: Box 25982, Albuquerque, NM 87125.

Phone: 505-884-7777. Fax: 505-884-6282.

E-mail: dbrown@hearst.com

Web Site: http://www.thenewmexicochannel.com

Technical Facilities: Channel No. 7 (174-180 MHz). Authorized power: 87.1-kw visual, 19.4-kw aural. Antenna: 4239-ft above av. terraln, 262-ft. above ground, 10827-ft. above sea level.

Latitude 35° 12' 53" Longitude 106° 27' 01"

Transmitter: 14.5-mi. NE of Albuquerque

Digital Facilities: Channel No. 21 (512-518 MHz). Power: 280-kw max. visual. Antenna: 4078-ft above av. terraln, 79-ft. above ground.

Latitude 35° 12' 53 Longitude 106° 27' 001

Note: Latitude and longitude coordinates shown are based on the North American Datum of 1927 (NAD 27) as currently required by the Mass Media Bureau of the FCC.

Satellite Earth Stations: Transmitter Harris, Vertex, 4.7-meter; Harris, 6.1-meter; Andrew, 9.3-meter; Andrew, 4.5-meter; Standard Components, M/A-Com, Harris, Avantek receivers.

News Services: UPI, CNN Newsource, AP, ABC NewsOne.

Ownership: Hearst-Argyle Television Inc. (Group Owner).

Began Operation: September 28, 1953. Sale to present owner by Pulitzer Publishing Co. approved by FCC November 24, 1998 (Television Digest, Vol. 38:22, 48). Sale to Pulitzer Publishing Co. by WGAL Television Inc. approved by FCC May 7, 1969 (Vol. 9:19). Sale by Alvarado Television Co. Inc. approved by FCC January 23, 1963. Merger with KVOA-TV Tucson, approved by FCC September 30, 1959 (Vol. 15:34, 40). Sale to Clinton McKinnon by A. M. Caldwell, Walter Stiles and associates approved by FCC February 6, 1957 (Vol. 12:51; 13:6).

Represented (sales): Eagle Television Sales

Represented (legal): Brooks, Pierce, McLendon, Humphrey & Leonard.

Represented (engineering): Denny & Associates PC

Personnel:

Mary Lynn Roper, President & General Manager.

Brian Bouloy, Production Manager.

Jennifer Krisco, Creative Services Director.

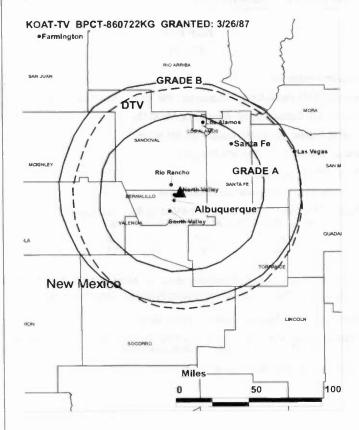
Debbie Apodaca, Traffic Manager.

Laura Hargis, General Sales Manager.

Frank Montoya, Local Sales Manager.

Melissa Coburn, National Sales Manager.

Sue Stephens, News Director.



© 2005 Warren Communications News

Andrew Vrees, Assistant News Director.

Dan Brown, Chief Engineer.

John Sylvester, Business Manager.

John Trambley, Program Director.

Highest 30 Sec. Rate: \$2500.

City of License: Albuquerque. Station DMA: Albuquerque-Santa Fe, NM. Rank: 47.

GrandTotal	Cable	Non-cable	Total
	TV Households	TV Households	TV Households
Estimated Station Totals * Average Weekly Circulation (2004) Average Daily Circulation (2004)	343,510 208,395	297,880 168,450	641,390 376,845 195,435

Station OMA Total	Cable	Non-cable	Total
	TV Households	TV Households	TV Households
Estimated Station Totals * Average Weekly Circulation (2004) Average Daily Circulation (2004)	301,780 204,083	292,760 167,183	594,540 371,266 193,922

Other OMA Total	Cable	Non-cable	Total
	TV Households	TV Households	TV Households
Estimated Station Totals * Average Weekly Circulation (2004) Average Daily Circulation (2004)	41,730 4,312	5,120 1,267	46,850 5,579 1,513

^{*}Estimated station totals are sums of the Nielsen TV and Cable TV household estimates for each county in which the station registers viewing of more than 5% as per the Nielsen Survey Methods.

New Mexico — Albuquerque

KOB-DT

Ch. 26

Network Service: NBC.

Grantee: KOB-TV LLC, 4 Broadcast Plaza SW, Albuquerque, NM 87104.

Studio: 4 Broadcast Plaza SW, Albuquerque, NM 87104.

Mailing Address: Box 1351, Albuquerque, NM 87103.

Phone: 505-243-4411. Fax: 505-764-2522.

E-mail: sraybon@kobtv.com

Web Site: http://www.kobtv.com

Technical Facilities: Channel No. 26 (542-548 MHz). Authorized power: 290-kw max. visual. Antenna: 4140-ft above av. terrain, 79-ft. above ground, 10732-ft. above sea

level.

Latitude 35° 12' 42" Longitude 106° 26' 57"

Transmitter: Sandia Crest.

Note: Latitude and longitude coordinates shown are based on the North American Datum of 1927 (NAD 27) as currently required by the Mass Media Bureau of the FCC.

Ownership: Hubbard Broadcasting Inc. (Group Owner).

Began Operation: August 2, 2002. Standard Definition. under Special Temporary Authority at 80-kw max. visual.

Represented (sales): Petry Television Inc.

Personnel:

Girard Demarest, Promotion Director.

Bernadette Himeur, Traffic Manager.

Susan Connor, Station Manager.

Mike Burgess, Vice President & General Manager.

Barbara Wagener, General Sales Manager.

Sue Raybon, Local Sales Manager.

Jerry Danziger, Vice Chairman.

Sean Anker, Chlef Engineer & Production Manager.

Dru Felt, Business Manager.

Juanita Garay, Program Coordinator.

City of License: Albuquerque. Station DMA: Albuquerque-Santa Fe, NM. Rank: 47.

KOB-TV

Ch. 4

(Operates satellites KOBG-TV, Silver City; KOBR, Roswell; **KOBF**, Farmington)

Network Service: NBC

Licensee: KOB-TV LLC, 3415 University Ave., St. Paul, MN 55114.

Studio: 4 Broadcast Plaza SW, Albuquerque, NM 87104. Mailing Address: Box 1351, Albuquerque, NM 87103.

Phone: 505-243-4411. Fax: 505-764-2522

E-mail: sravbon@kobtv.com Web Site: http://www.kobtv.com

Technical Facilities: Channel No. 4 (66-72 MHz). Authorized power: 27-kw visual, 2.7-kw aural. Antenna: 4200-ft above av. terrain, 183-ft. above ground, 10833-ft.

above sea level.

359 12 Latitude 26 1069 Longitude

Transmitter: Sandia Crest.

Digital Facilities: Channel No. 26 (542-548 MHz). Power: 290-kw max. visual Antenna: 4140-ft above av. terrain, 79-ft. above ground, 10732-ft. above sea level.

359 121 Latitude 106 26 57" Longitude

Note: Latitude and longitude coordinates shown are based on the North American Datum of 1927 (NAD 27) as currently required by the Mass Media Bureau of the FCC.

Multichannel TV Sound: Stereo only.

Satellite Earth Stations: Transmitter RCA; Andrew, 2.4-meter Ku-band; RCA Americom, 4.6-meter Ku-band; Sclentific-Atlanta, 5-meter C-band; Satellite Technology, 5.5-meter Ku-band; Harris, 6.2-meter Ku-band; Scientific-Atlanta, Harris receivers

SNG Mobile Dish: Hubcom, Ku-band,

News Services: NOAA, NIWS, NBC News Channel, Conus, AP

Ownership: Hubbard Broadcasting Inc. (Group Owner)

Began Operation: November 29, 1948. Sale to present owner by Wayne Coy & Time Inc. approved by FCC March 13, 1957 (Television Digest, Vol. 13:2, 11). Sale to Wayne Coy & Time Inc. by T. H. Pepperday approved by FCC 1952 (Vol. 8:9, 16, 17,

Represented (sales): Petry Television Inc.

Represented (legal): Fletcher, Heald & Hildreth PLC

Represented (engineering): du Treil, Lundin & Rackley Inc.

Personnel:

Girard Demarest, Promotion Manager.

Bernadette Himeur, Traffic Manager.

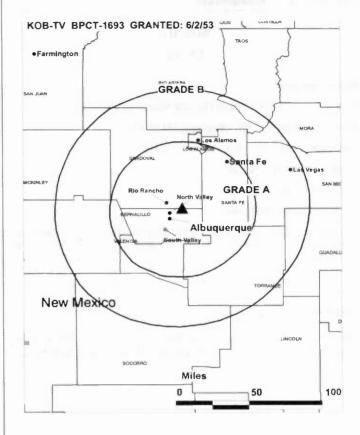
Susan Connor, Station Manager

Barbara Wagener, General Sales Manager.

Mike Burgess, Vice President & General Manager.

Sue Raybon, Local Sales Manager.

Jerry Danziger, Vice Chairman.



© 2005 Warren Communications News

Sean Anker, Engineering & Production Manager.

Dru Felt, Business Manager.

Juanita Garay, Program Coordinator

Rates: On request.

City of License: Albuquerque. Station DMA: Albuquerque-Santa Fe, NM. Rank: 47.

GrandTotal	Cable TV Households	Non-cable TV Households	Total TV Households
Estimated Station Totals * Average Weekly Circulation (2004) Average Daily Circulation (2004)	209,170 145,899	327,400 157,785	536,570 303,684 150,118
Station DMA Total	Cable TV Households	Non-cable	Total TV Households

	TV Households	TV Households	TV Households
Estimated Station Totals * Average Weekly Circulation (2004) Average Daily Circulation (2004)	207,870 145,159	292,760 154,662	500,630 299,821 148,914
Oakar Dada Tadal	Cablo	Man aabla	Total

Other DMA Total	Cable	Non-cable	Total
	TV Households	TV Households	TV Households
Estimated Station Totals * Average Weekly Circulation (2004) Average Daily Circulation (2004)	1,300 740	34,640 3,123	35,940 3,863 1,204

^{*}Estimated station totals are sums of the Nielsen TV and Cable TV household estimates for each county in which the station registers viewing of more than 5% as per the Nielsen Survey Methods.

KRQE

Ch. 13

(Operates satellites KREZ-TV, Durango; KBIM-TV, Roswell)

Network Service: CBS

Licensee: Emmis Television License LLC, One Emmis Plaza, 40 Monument Circle, Suite 700, Indianapolis, In 46204.

Studio: 13 Broadcast Plaza S.W., Albuquerque, NM 87104.

Mailing Address: 13 Broadcast Plaza S.W., Albuquerque, NM 87104.

Phone: 505-243-2285. Fax: 505-248-1464.

E-mail: krqe@krqe.com
Web Site: http://www.krqe.com

Technical Facilities: Channel No. 13 (210-216 MHz). Authorized power: 89.1-kw visual, 8.98-kw aural. Antenna: 4180-ft above av. terrain, 143-ft. above ground, 10791-ft. above sea level.

Latitude 35° 12' 40 Longitude 106° 26' 57

Requests CP for change to 88.3-kw max. visual, 4222-ft above av. terrain, 177-ft. above ground, 10827-ft. above sea level; BPCT-950802KE.

Transmitter: Sandia Crest.

Digital Facilities: Channel No. 16 (482-488 MHz), Power: 55-kw max. visual. Antenna: 4167-ft above av. terrain, 130-ft. above ground.

Latitude 35° 12' 40" Longitude 106° 26' 57"

Note: Latitude and longitude coordinates shown are based on the North American Datum of 1927 (NAD 27) as currently required by the Mass Media Bureau of the FCC.

Multichannel TV Sound: Stereo and separate audio program.

Satellite Earth Statlons: Transmitter Harris; Scientific-Atlanta, 4.2-meter Kuband; Microdyne, 5-meter C-band; Scientific-Atlanta, 7-meter C-band; Scientific-Atlanta, Microdyne, M/A-Com receivers.

News Service: AP.

Ownership: Emmis Communications Corp. (Group Owner).

Began Operation: October 4, 1953. Sale to New Mexico Broadcasting Co. by estate of Goldie Hebenstreit approved by FCC June 5, 1984. Transfer of control to Lee Enterprises Inc. approved by FCC September 16, 1991. Sale to present owner by Lee Enterprises Inc. approved by FCC September 27, 2000 (Television Digest, Vol. 40:20).

Represented (sales): Harrington, Righter & Parsons Inc.

Represented (legal): Reed, Smith, Shaw & McClay.

Personnel:

William Anderson, General Manager.

Parker Harms, Promotion Director.

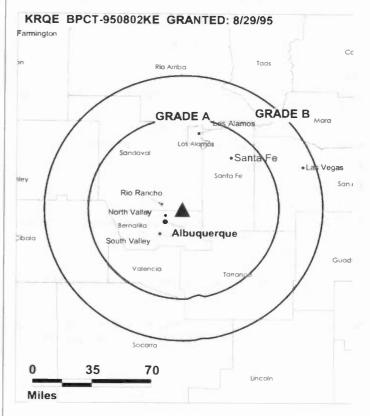
Pat Gonzales, Traffic Manager.

Arnie Routson, General Sales Manager.

Kim Smith, Local Sales Manager.

Mary Lou Davis, National Sales Manager.

Michelle Donaldson, News Director



© 2005 Warren Communications News

Frank Lilley, Engineering Director.

Bill Worden, Business Manager.

Frank Woskofs, Program & Production Manager.

Highest 30 Sec. Rate: \$10,000.

City of License: Albuquerque. Station DMA: Albuquerque-Santa Fe, NM. Rank: 47.

GrandTotal	Cable	Non-cable	Total
	TV Households	TV Households	TV Households
Estimated Station Totals * Average Weekly Circulation (2004) Average Dally Circulation (2004)	228,960 152,801	297,880 158,686	526,840 311,487 158,933
Station DMA Total	Cable	Non-cable	Total
	TV Households	TV Households	TV Households
Estimated Station Totals * Average Weekly Circulation (2004) Average Daily Circulation (2004)	227,660 152,174	292,760 157,637	520,420 309,811 158,282
Other DMA Total	Cable	Non-cable	Total
	TV Households	TV Households	TV Households
Estimated Station Totals * Average Weekly Circulation (2004)	1,300	5,120	6,420
	627	1,049	1,676

^{*}Estimated station totals are sums of the Nielsen TV and Cable TV household estimates for each county in which the station registers viewing of more than 5% as per the Nielsen Survey Methods.

New Mexico — Albuquerque

KRQE-DT Ch. 16

Network Service: CBS.

Licensee: Emmis Television License LLC, One Emmis Plaza, 40 Monument Circle,

Suite 700, Indianapolis, In 46204.

Studio: 13 Broadcast Plaza SW, Albuquerque, NM 87104.

Mailing Address: 13 Broadcast Plaza SW, Albuquerque, NM 87104.

Phone: 505-243-2285. Fax: 505-248-1464.

E-mail: krqe@krqe.com

Web Site: http://www.krqe.com

Technical Facilities: Channel No. 16 (482-488 MHz). Authorized power: 55-kw max.

visual. Antenna: 4167-ft above av. terrain, 130-ft. above ground.

Latitude Longitude

35° 106°

40° 57°

Holds CP for change to 75-kw max. visual, 4160-ft above av. terrain, 130-ft. above ground; BMPCDT-20020319AAC.

Note: Latitude and longitude coordinates shown are based on the North American Datum of 1927 (NAD 27) as currently required by the Mass Media Bureau of the FCC.

Ownership: Emmis Communications Corp. (Group Owner).

Began Operation: May 31, 2002. High Definition.

Represented (sales): Continental Television Sales.

Personnel:

William Anderson, General Manager.

Parker Harms, Promotion Director.

Pat Gonzales, Traffic Manager.

Arnie Routson, General Sales Manager.

Kim Smith, Local Sales Manager.

Mary Lou Davis, National Sales Manager.

Michelle Donaldson, News Director.

Frank Lilley, Engineering Director.

Bill Worden, Business Manager.

Frank Woskofs, Program & Production Manager.

City of License: Albuquerque. Station DMA: Albuquerque-Santa Fe, NM. Rank: 47.

KTFQ-TV

(formerly KTFQ)

Ch. 14

Network Service: TEL.

Licensee: Telefutura Albuquerque LLC, 1999 Avenue of the Stars, Suite 3050, Los Angeles, CA 90067.

Studio: 211 Montano Rd. NW, Suite A, Albuquerque, NM 87107.

Mailing Address: 211 Montano Rd. NW, Suite A, Albuquerque, NM 87107.

Phone: 505-345-0014. Fax: 505-345-4217.

Technical Facilities: Channel No. 14 (470-476 MHz). Authorized power: 5000-kw max. visual. Antenna: 1234-ft above av. terrain, 1014-ft. above ground, 7014-ft. above sea level.

Latitude 35° 24' 44' Longitude 106° 43' 32'

Transmitter: 6.2-mi. N 680 to Santa Ana Pueblo.

Note: Latitude and longitude coordinates shown are based on the North American Datum of 1927 (NAD 27) as currently required by the Mass Media Bureau of the FCC.

Ownership: Univision Communications Inc. (Group Owner).

Began Operation: April 28, 1999. Sale to present owner by Paxson Communications Corp. approved by FCC May 2, 2003.

Represented (legal): Shaw Pittman.

Represented (engineering): John F. X. Browne & Associates PC.

Personnel:

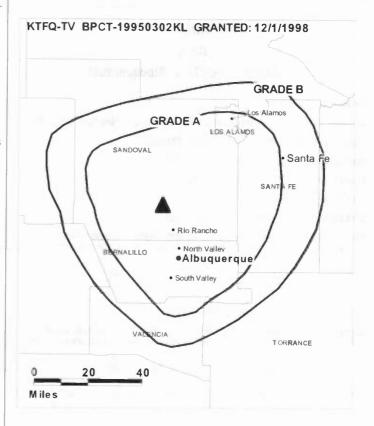
Barb Wagoner, General Sales Manager.

Jennifer Fisk, Business Manager.

Kathy Salazar, Local Sales Manager.

Rates: On request.

City of License: Albuquerque. Station DMA: Albuquerque-Santa Fe, NM. Rank: 47.



© 2005 Warren Communications News

GrandTotal	Cable TV Households	Non-cable TV Households	Total TV Households
Estimated Station Totals * Average Weekly Circulation (2004) Average Daily Circulation (2004)	19,680 1,297	111,520 8,183	131,200 9,480 2,628
Station OMA Total	Cable	Non-cable	Total

Station OMA Total	Cable	Non-cable	Total
	TV Households	TV Households	TV Households
Estimated Station Totals * Average Weekly Circulation (2004) Average Daily Circulation (2004)	19,680 1,297	111,520 8,183	131,200 9,480 2,628

^{*}Estimated station totals are sums of the Nielsen TV and Cable TV household estimates for each county in which the station registers viewing of more than 5% as per the Nielsen Survey Methods.

KOCT Ch. 6

(Satellite of KOAT-TV, Albuquerque)

Network Service: ABC

Licensee: KOAT Hearst-Argyle Television Inc., 888 7th Ave., New York, NY 10106.

Studio: 3801 Carlisle Blvd. NE, Albuquerque, NM 87107 Mailing Address: Box 25982, Albuquerque, NM 87125.

Phone: 505-884-7777. Fax: 505-884-6282

E-mail: dbrown @hearst.com

Web Site: http://www.thenewmexicochannel.com

Technical Facilities: Channel No. 6 (82-88 MHz). Authorized power: 100-kw visual, 10-kw aural. Antenna: 1200-ft above av. terrain, 1047-ft. above ground, 4758-ft. above sea level.

Latitude 32° 47' 39 Longitude 104° 12' 27

Transmitter: 12-ml. E of Artesia on Rte. 82

Digital Facilities: Channel No. 19 (500-506 MHz). Power: 912-kw max. visual, aural. Antenna: 1093-ft above av. terrain, 906-ft. above ground, 4616-ft. above sea level.

Latitude 32° 47' 38 Longitude 104° 12' 29

Note: Latitude and longitude coordinates shown are based on the North American Datum of 1927 (NAD 27) as currently required by the Mass Media Bureau of the FCC.

Multichannel TV Sound: Stereo only.

News Services: UPI, CNN Newsource, AP, ABC NewsOne.

Ownership: Hearst-Argyle Television Inc. (Group Owner).

Began Operation: August 24, 1956. Sale to present owner by Pulitzer Publishing Co. approved by FCC November 24, 1998 (Television Digest, Vol. 38:22, 48). Sale to Pulitzer Publishing Co. by March Media Inc. approved by FCC December 18, 1992. Sale to March Media by John B. Walton Jr. approved by FCC February 24, 1976. Sale to Walton by John Deme approved by FCC September 7, 1966 (Vol. 6:22, 37). Sale to Deme (Voice of the Caverns Inc.) by Edward P. Talbott & associates approved by FCC June 19, 1963 (Vol. 3:9, 25). Transfer of control by Nancy H. Battison to Talbott group approved by FCC February 20, 1958 (Vol. 14:2, 8).

Represented (sales): Eagle.

Represented (legal): Brooks, Pierce, McLendon, Humphrey & Leonard.

Personnel:

Mary Lynn Roper, President & General Manager.

Brian Bouloy, Production Manager.

Jennifer Krisco, Creative Services Director.

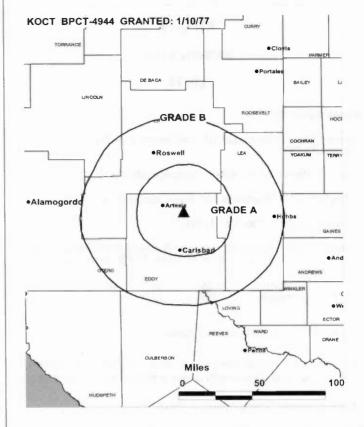
Debbie Apodaca, Traffic Manager.

Laura Hargis, General Sales Manager.

Frank Montoya, Local Sales Manager

Melissa Coburn, National Sales Manager.

Sue Stephens, News Director.



© 2005 Warren Communications News

Andrew Vrees, Assistant News Director.

Dan Brown, Chief Engineer.

John Sylvester, Business Manager.

John Trambley, Program Director.

Rates: On request.

City of License: Carlsbad. Station DMA: Albuquerque-Santa Fe, NM. Rank: 47.

GrandTotal	Cable	Non-cable	Total
	TV Households	TV Households	TV Households
Estimated Station Totals * Average Weekly Circulation (2004) Average Daily Circulation (2004)	13,310 8,146	12,840 1,689	26,150 9,835 4,043
Station OMA Total	Cable	Non-cable	Total
	TV Households	TV Households	TV Households

TV Households TV Households TV Households TV Households

Estimated Station Totals * 13,310 12,840 26,150

Average Weekly Circulation (2004) 8,146 1,689 9,835

Average Dally Circulation (2004) 4,043

^{*}Estimated station totals are sums of the Nielsen TV and Cable TV household estimates for each county in which the station registers viewing of more than 5% as per the Nielsen Survey Methods.

KTEL-TV

Ch. 25

(Satellite of KTEL-LP, Albuquerque)

Network Service: TMO.

Licensee: Ramar Communications II Ltd., 9800 University Ave., Lubbock, TX 79452.

Studio: 2400 Monroe NE, Albuquerque, NM 87110.

Malling Address: Box 30068, Albuquerque, NM 87190.

Phone: 505-884-5353. Fax: 505-889-8390.

E-mail: raymoran@prodigy.net

Web Site: http://www.telemundo.com

Technical Facilities: Channel No. 25 (536-542 MHz), Authorized power: 100-kw max. visual. Antenna: 439-ft above av. terrain, 400-ft. above ground, 3576-ft. above sea level

Latitude 32° 26' 09 Longitude 104° 11' 14

Requests CP for change to 113-kw max. visual, 440-ft above av. terrain, 400-ft. above ground, 3576-ft. above sea level; BPCT-20040416AAB.

Transmitter: 3-mi. E of Carlsbad.

Note: Latitude and longitude coordinates shown are based on the North American Datum of 1927 (NAD 27) as currently required by the Mass Media Bureau of the FCC.

Ownership: Ramar Communications II Ltd. (Group Owner).

Began Operation: Sale to present owner by Roger L. Mills approved by FCC August 10, 1999

Personnel:

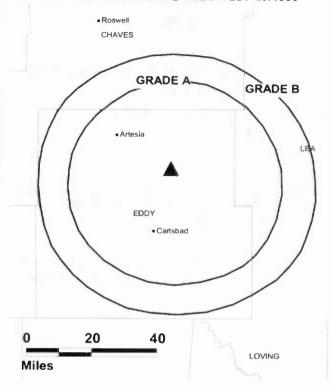
Gabriel Zabala, General Manager.

Ray Moran, Chief Engineer.

Rates: On request.

City of License: Carlsbad. Station DMA: Albuquerque-Santa Fe, NM. Rank: 47.

KTEL-TV BMPCT-981221KE GRANTED: 4/7/1999



© 2005 Warren Communications News

GrandTotal	Cable TV Households	Non-cable TV Households	Total TV Households
Estimated Station Totals *	41,140	0	41,140
Average Weekly Circulation (2004) Average Dally Circulation (2004)	4,317	0	4,317 1,150

Station OMA Total	Cable	Non-cable	Total
	TV Households	TV Households	TV Households
Estimated Statlon Totals * Average Weekly Circulation (2004) Average Daily Circulation (2004)	41,140 4,317	0	41,140 4,317 1,150

^{*}Esbimated station totals are sums of the Nielsen TV and Cable TV household estimates for each county in which the station registers viewing of more than 5% as per the Nielsen Survey Methods.

KVIH-DT Ch. 20

Network Service: ABC

Grantee: NVG-Amarillo LLC, 3455 Peachtree Rd. NE, Suite 711, Atlanta, GA 30326.

Studio: One Broadcast Center, Amarillo, TX 79101.

Mailing Address: One Broadcast Center, Amarillo, TX 79101.

Phone: 806-373-1787. Fax: 806-371-7329.

E-mail: pronews7@kvii.com
Web Site: http://www.kvii.com

Technical Facilities: Channel No. 20 (506-512 MHz). Authorized power: 1000-kw

max. visual. Antenna: 591-ft above av. terrain, 604-ft, above ground.

Latitude Longitude 34° 103° 11'

11' 34 16' 46

Note: Latitude and longitude coordinates shown are based on the North American Datum of 1927 (NAD 27) as currently required by the Mass Media Bureau of the FCC.

Ownership: New Vision Group LLC (Group Owner).

Began Operation: April 11, 2002. Operating under Special Temporary Authority at 0.26-kw max. visual.

Represented (legal): Drinker Biddle & Reath LLP.

Personnel:

Lynn Fairbanks, President, General Manager & General Sales Manager.

Lisa Schmidt, Production Manager & Creative Services Director.

Margaret Burris, Traffic Manager.

Dusty Green, Operations Manager & News Director.

Connie Mosley, Local Sales Manager.

William R. Canady, Engineering Director.

Laura Lane, Business Manager.

Paula Harris, Program Director.

City of License: Clovis. Station DMA: Amarillo, TX. Rank: 130.

KVIH-TV Ch. 12 (Satellite of KVII, Amarillo)

Network Service: ABC

Licensee: NVG-Amarillo LLC, 3455 Peachtree Rd. NE, Suite 711, Atlanta, GA 30326.

Studio: One Broadcast Center, Amarillo, TX 79101-4328.

Mailing Address: One Broadcast Center, Amarillo, TX 79101-4328.

Phone: 806-373-1787. Fax: 806-371-7329.

E-mail: pronews7@kvii.com Web Site: http://www.kvii.com

Technical Facilitles: Channel No. 12 (204-210 MHz). Authorized power: 178-kw visual, 3.5-kw aural. Antenna: 670-ft above av. terraln, 719-ft. above ground, 4749-ft. above sea level.

l atituda 2/10

Latitude 34° 11' 34" Longitude 103° 16' 44"

Transmitter: 3.4-mi. ENE of center of Portales, 0.55-ml. NE of State Rte. 88.

Digital Facilities: Channel No. 20 (506-512 MHz). Power: 1000-kw max, visual. Antenna: 591-ft above av. terrain, 604-ft. above ground.

Latitude 34° 11' 34' Longitude 103° 16' 46'

FCC Digital File Number: BPCDT-19991029ACE. Granted: November 06, 2000.

Note: Latitude and longitude coordinates shown are based on the North American Datum of 1927 (NAD 27) as currently required by the Mass Media Bureau of the FCC.

Dwnership: New Vision Group LLC (Group Owner).

Began Dperation: December 2, 1956. Sale to present owner by Marsh Media Inc. approved by FCC October 25, 2002. Sale to Marsh Media Inc. by McAlister Television Enterprises approved by FCC July 28, 1986 (Television Digest, Vol. 26:31). Sale to McAlister Television Enterprises by Melvin L. Wheeler approved by FCC March 23, 1979. Sale to Wheeler by Bass Broadcasting approved by FCC October 5, 1976. Sale to Bass by Marshall Enterprises Inc. approved by FCC January 22, 1964. Sale to Marshall Enterprises by Texas-New Mexico Broadcasting Co. approved by FCC November 15, 1961. Sale to Texas-New Mexico Broadcasting Co. by Frank Lesley & Mae Strauss approved by FCC October 22, 1959 (Vol. 15:38, 43).

Represented (sales): Katz Television.

Represented (legal): Drinker Biddle & Reath LLP.

Represented (engineering): Smith & Fisher.

Personnel:

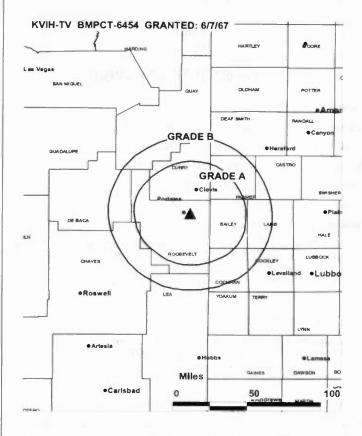
Lynn Fairbanks, President, General Manager & General Sales Manager.

Lisa Schmidt, Production Manager & Creative Services Director.

Margaret Burris, Traffic Manager.

Dusty Green, Operations Manager & News Director.

Connie Mosley, Local Sales Manager.



© 2005 Warren Communications News

William R. Canady, Engineering Director.

Laura Lane, Business Manager.

Paula Harris, Program Director.

Rates: On request.

City of License: Clovis. Station DMA: Amarillo, TX, Rank: 130.

GrandTotal	Cable TV Households	Non-cable TV Households	Total TV Households
Estimated Station Totals * Average Weekly Circulation (2004) Average Daily Circulation (2004)	14,290 8,436	12,230 1,251	26,520 9,687 4,279

Station OMA Total	Cable	Non-cable	Total
	TV Households	TV Households	TV Households
Estimated Station Totals * Average Weekly Circulation (2004) Average Daily Circulation (2004)	14,290 8,436	12,230 1,251	26,520 9,687 4,279

^{*}Estimated station totals are sums of the Nielsen TV and Cable TV household estimates for each county in which the station registers viewing of more than 5% as per the Nielsen Survey Methods.

KOBF Ch. 12

(Satellite of KOB-TV, Albuquerque)

Network Service: NBC.

Licensee: KOB-TV LLC, 3415 University Ave., St. Paul, MN 55114.

Studio: 825 W. Broadway, Farmington, NM 87401

Mailing Address: 825 W. Broadway, Farmington, NM 87401

Phone: 505-326-1141. Fax: 505-327-5196

E-mail: newsroom@kobftv.com Web Site: http://www.kobftv.com

Technical Facilities: Channel No. 12 (204-210 MHz). Authorized power: 316-kw visual, 31.6-kw aural. Antenna: 410-ft above av. terrain, 209-ft. above ground, 6049-ft. above sea level.

13' Longitude 108°

Transmitter: 2-mi. SSW of Farmington on Hwy. 371.

Digital Facilities: Channel No. 17 (488-494 MHz). Power: 290-kw max. visual. Antenna: 335-ft above av. terraln, 102-ft. above ground.

Latitude 108° 13' Longitude

FCC Digital File Number: BPCDT-19991028AEJ. Granted: March 07, 2000.

Note: Latitude and longitude coordinates shown are based on the North American Datum of 1927 (NAD 27) as currently required by the Mass Media Bureau of the FCC.

Satellite Earth Station: Transmitter RCA; RCA Americom, Ku-band; Avcom receivers

News Services: NBC News Channel, Conus, AP.

Ownership: Hubbard Broadcasting Inc. (Group Owner)

Began Operation: October 20, 1972. Sale to present owner by Stephen Adams, et al., approved by FCC July 27, 1983. Sale to Adams by John R. Catsis, et al., approved by FCC January 30, 1981. Sale by Gerald R. Proctor, et al., approved by FCC January 26, 1977.

Represented (sales): Petry Television Inc.

Represented (legal): Fletcher, Heald & Hildreth PLC

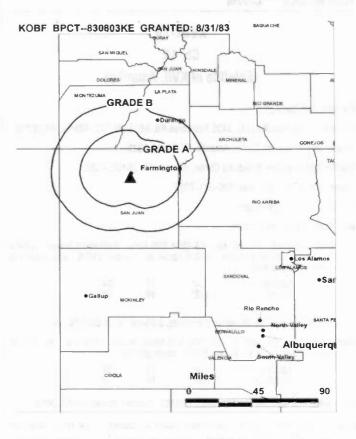
Personnel:

Steve Henderson, General Manager.

George Thomas, Production Manager.

Don Vaughn, Director of Operations & Salés

Scott Michlin, News Director



© 2005 Warren Communications News

Dan Harlin, Chief Engineer

Highest 30 Sec. Rate: \$425.

City of License: Farmington, Station DMA: Albuquerque-Santa Fe, NM. Rank: 47.

GrandTotal	Cable	Non-cable	Total
	TV Households	TV Households	TV Households
Estimated Station Totals * Average Weekly Circulation (2004) Average Daily Circulation (2004)	53,400 39,417	26,790 7,869	80,190 47,286 22,567

Station OMA Total	Cable	Non-cable	Total
	TV Households	TV Households	TV Households
Estimated Station Totals * Average Weekly Circulation (2004) Average Daily Circulation (2004)	53,400 39,417	26,790 7,869	80,190 47,286 22,567

^{*}Estimated station totals are sums of the Nielsen TV and Cable TV household estimates for each county in which the station registers viewing of more than 5% as per the Nielsen Survey Methods

New Mexico — Farmington

KOBF-DT Ch. 17

Network Service: NBC.

Licensee: KOB-TV LLC, 825 W. Broadway, Farmington, NM 87401.

Studio: 825 W. Broadway, Farmington, NM 87401.

Mailing Address: 825 W. Broadway, Farmington, NM 87401.

Phone: 505-326-1141. Fax: 505-327-5196.

E-mail: newsroom@kobftv.com
Web Site: http://www.kobftv.com

Technical Facilities: Channel No. 17 (488-494 MHz). Authorized power: 290-kw max.

visual. Antenna: 335-ft above av. terrain, 102-ft. above ground.

Latitude Longitude 36° 108° 41' 13'

143"

Note: Latitude and longitude coordinates shown are based on the North American Datum of 1927 (NAD 27) as currently required by the Mass Media Bureau of the FCC.

Ownership: Hubbard Broadcasting Inc. (Group Owner).

Began Operation: May 1, 2003. Standard Definition. Operating under Special Temporary Authority at 10-kw max. visual.

Personnel

Steve Henderson, General Manager.

George Thomas, Production Manager.

Don Vaugh, Director of Operations & Sales.

Scott Michlin, News Director.

Dan Harlin, Chief Engineer.

City of License: Farmington. Station DMA: Albuquerque-Santa Fe, NM, Rank: 47.

KHFT Ch. 29

(Satellite of KUPT-LP, Lubbock)

Network Service: UPN.

Licensee: Ramar Communications II Ltd., 9800 University Ave., Lubbock, TX 79423.

Studio: 2401 N. Jefferson St., Hobbs, NM 88240.

Mailing Address: 2401 N. Jefferson St., Hobbs, NM 88240.

Phone: 505-392-2929. Fax: 505-767-9421.

E-mail: xhfox@riogrande.net.mx Web Site: http://www.upn.com

Technical Facilities: Channel No. 29 (560-566 MHz). Authorized power: 750-kw visual. Antenna: 552-ft above av. terrain, 502-ft. above ground, 4121-ft. above sea

level.

Latitude 32° 43' 28' Longitude 103° 05' 46'

Transmitter: 2.9-ml. E of Hobbs on Marland Dr.

Digital Facilities: Channel No. 16 (482-488 MHz). Power: 50-kw max. visual, aural. Antenna: 528-ft above av. terrain, 489-ft. above ground, 4107-ft. above sea level.

Latitude 32° 43' 28' Longitude 103° 005' 46'

Note: Latitude and longitude coordinates shown are based on the North American Datum of 1927 (NAD 27) as currently required by the Mass Medla Bureau of the FCC.

Ownership: Ramar Communications II Ltd. (Group Owner).

Began Operation: February 1, 1989. Sale to Broadcast Services of the Southwest Inc. by Hobbs Family Television approved by FCC May 3, 1996. Sale to present owner by Broadcast Services of the Southwest Inc. approved by FCC June 4, 1997.

Represented (legal): Leventhal, Senter & Lerman PLLC.

Personnel:

Daniel Myers, General Manager.

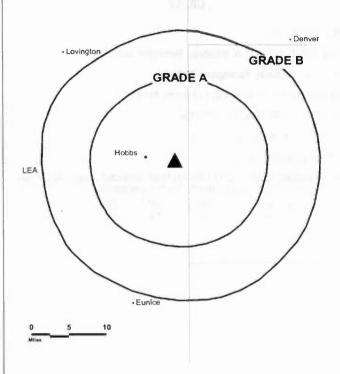
Tom Wimberly, Chief Engineer.

Bridget Kirkland, Program Director.

Rates: On request.

City of License: Hobbs. Station DMA: Albuquerque-Santa Fe, NM. Rank: 47.

KHFT BMPCT-860610KE GRANTED: 7/29/86



© 2005 Warren Communications News

GrandTotal	Cable	Non-cable	Total
	TV Households	TV Households	TV Households
Estimated Station Totals * Average Weekly Circulation (2004) Average Daily Circulation (2004)	13,910 1,989	3,430 360	17,340 2,349 555

Station OMA Total	Cable	Non-cable	Total
	TV Households	TV Households	TV Households
Estimated Station Totals * Average Weekly Circulation (2004) Average Daily Circulation (2004)	13,910 1,989	3,430 360	17,340 2,349 555

^{*}Estimated station totals are sums of the Nielsen TV and Cable TV household estimates for each county in which the station registers viewing of more than 5% as per the Nielsen Survey Methods.

KTDO (formerly KTYO)

Ch. 48

Network Service: TMO.

Licensee: Council Tree Communications VI LP, 2919 W. 17th Ave., Suite 211, Longmont, CO 80503.

Studio: 10033 Camegie Ave., El Paso, TX 79925.

Mailing Address: 10033 Camegle Ave., El Paso, TX 79925.

Phone: 915-591-9595. Fax: 915-591-9896

Technical Facilities: Channel No. 48 (674-680 MHz). Authorized power: 5000-kw max. visual. Antenna: 440-ft above av. terrain, 469-ft. above ground, 4590-ft. above sea level.

Latitude 32° 02' 30" Longitude 106° 27' 41"

Transmitter: 9-mi. ENE of Anthony, 3-mi. E of Rte. 213.

Digital Facilities: Channel No. 47 (668-674 MHz). Power: 52.5-kw max. visual. Antenna: 430-ft above av. terrain, 469-ft. above ground, 4590-ft. above sea level.

Latitude 32° 02' 30" Longitude 106° 27' 41"

FCC Digital File Number: BPCDT-990709LE. Granted: August 24, 2001.

Note: Latitude and longitude coordinates shown are based on the North American Datum of 1927 (NAD 27) as currently required by the Mass Media Bureau of the FCC.

Satellite Earth Statlons: Transmitter Astron; Agile Omni, 3-meter KC-band; Simulsat, 5-meter KC-band; Standard Agile Omni, Microdyne receivers.

Ownership: Council Tree Communications (Group Owner).

Began Operation: November 18, 1984. Sale to Roy E. Henderson by Logan D. Matthews & associates approved by FCC August 6, 1987. Sale to Southwestem Broadcasting Co. by Lynn Dubois, Receiver, approved by FCC November 29, 1989. Sale to Two If By Sea Broadcasting Corp. by Southwestern Broadcasting Inc. dismissed by FCC July 2, 1992. Sale to Lee Enterprises Inc. by Southwestern Broadcasting Inc. approved by FCC February 26, 1993. Sale to present owner by Lee Enterprises Inc. approved by FCC April 27, 2001. Sale to ZGS El Paso Inc. approved by FCC September 13, 2004, but not yet consummated.

Represented (sales): Telemundo Network Sales.

Personnel:

Michelle Lugan, General Manager.

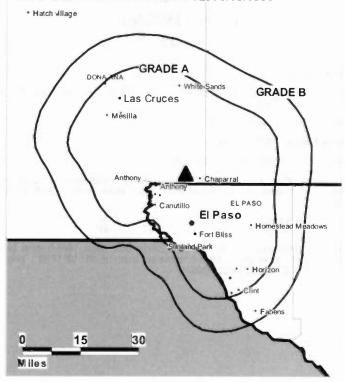
Monique Diaz, Promotion Director.

Don Webb, Production Manager

Elias Ventanilla, Chief Engineer.

Jaime Martinez, Chief Engineer.

KTDO BMPCT-900514KF GRANTED: 6/13/1990



© 2005 Warren Communications News

Highest 30 Sec. Rate: \$80.

City of License: Las Cruces. Station DMA: El Paso, TX-Las Cruces, NM. Rank: 100.

GrandTotal	Cable TV Households	Non-cable TV Households	Total TV Households
Estimated Station Totals * Average Weekly Circulation (2004) Average Daily Circulation (2004)	123,460 14,198	121,200 9,066	244,660 23,264 9,160
Station DMA Total	Cable	Non-cable	Total

Station DMA Total	Cable TV Households	Non-cable TV Households	Total TV Households
Estimated Station Totals * Average Weekly Circulation (2004) Average Daily Circulation (2004)	123,460 14,198	121,200 9,066	244,660 23,264 9,160

^{*}Estimated station totals are sums of the Nielsen TV and Cable TV household estimates for each county in which the station registers viewing of more than 5% as per the Nielsen Survey Methods.

KTDO-DT (formerly KMAZ-DT)

Ch. 47

Network Service: TMO.

Licensee: Council Tree Communications VI LP, 2919 W. 17th Ave., Suite 211, Longmont, CO 80503.

Studio: 10033 Camegie Ave., El Paso, TX 79925.

Mailing Address: 10033 Camegie Ave., El Paso, TX 79925

Phone: 915-591-9595. Fax: 915-591-9896.

Technical Facilities: Channel No. 47 (668-674 MHz). Authorized power: 52.5-kw max. visual. Antenna: 430-ft above av. terrain, 469-ft. above ground, 4590-ft. above

sea level.

Latitude Longitude

106°

30"

Requests modification of CP for change to 200-kw max. visual, 1846-ft above av. terrain, 288-ft. above ground, 5918-ft. above sea level; lat. 31° 48' 17.60", long. 106° 28' 58.10", BMPCDT-20040803ABF.

Transmitter: 9-mi. ENE of Anthony, 0.31-mi. E of Rte. 213.

Note: Latitude and longitude coordinates shown are based on the North American Datum of 1927 (NAD 27) as currently required by the Mass Media Bureau of the FCC.

Ownership: Council Tree Communications (Group Owner).

Began Operation: Station operating; no on-air date.

Represented (engineering): Cavell, Mertz & Davis Inc.

Personnel:

Michelle Lugan, General Manager.

Monique Diaz, Promotion Director.

Don Webb, Production Manager.

Elias Ventanilla, Chief Engineer.

Jaime Martinez, Chief Engineer.

City of License: Las Cruces. Station DMA: El Paso, TX-Las Cruces, NM. Rank: 100.

KBIM-DT

Ch. 41

Network Service: CBS.

Grantee: Emmis Television License LLC, One Emmis Plaza, 40 Monument Circle, Suite

700, Indianapolis, IN 46204.

Studio: 214 N. Main St., Roswell, NM 88201.

Mailing Address: Box 910, Roswell, NM 88202-0910.

Phone: 505-622-2120. Fax: 505-623-6606.

E-mail: askkimb@kbimtv.com

Web Site: http://www.kbimtv.com

Technical Facilities: Channel No. 41 (632-638 MHz). Authorized power: 50-kw max. visual. Antenna: 88-ft above av. terrain, 100-ft. above ground.

Latitude Longitude

33° 104°

20"

Note: Latitude and longitude coordinates shown are based on the North American Datum of 1927 (NAD 27) as currently required by the Mass Media Bureau of the FCC.

Ownership: Emmis Communications Corp. (Group Owner).

Began Operation: April 2, 2003. Standard Definition. Operating under Special Temporary Authority at 6.8-kw max. visual.

Represented (sales): Katz American Television.

Personnel:

Gene Munsey, General Manager.

Marcus Damberger, Chief Engineer.

Kim Stecklein, News Director.

Deana Pennington, Web Site Manager.

Richard Estrada, Production Manager.

City of License: Roswell. Station DMA: Albuquerque-Santa Fe, NM. Rank: 47.

KBIM-TV Ch. 10 (Satellite of KRQE, Albuquerque)

Network Service: CBS.

Licensee: Emmls Television License LLC, One Emmis Plaza, 40 Monument Circle, Suite 700, Indianapolls, IN 46204.

Studio: 214 N. Main St., Roswell, NM 88201.

Mailing Address: Box 910, Roswell, NM 88202-0910.

Phone: 505-622-2120. Fax: 505-623-6606.

E-mall: askkbim@kbimtv.com

Web Site: http://www.kbimtv.com

Technical Facilities: Channel No. 10 (192-198 MHz). Authorized power: 316-kw visual, 40.7-kw aural. Antenna: 2000-ft above av. terrain, 1839-ft. above ground, 6263-ft. above sea level.

-II. above sea ievei.

Latitude Longitude 33° 103° 03'

20"

Transmitter: 29.5-mi. E of Hagerman.

Digital Facilities: Channel No. 41 (632-638 MHz). Power: 50-kw max. visual. Antenna: 88-ft above av. terrain, 100-ft. above ground.

Latitude Longitude 33°

l' 0

FCC Digital File Number: BPCDT-19991029AGU. Granted: July 10, 2001.

Note: Latitude and longitude coordinates shown are based on the North American Datum of 1927 (NAD 27) as currently required by the Mass Media Bureau of the FCC.

Satellite Earth Stations: Transmitter Harris; AFC, 3.7-meter Ku-band; Scientific-Atlanta, 4.6-meter C-band; Scientific-Atlanta, 7-meter C-band; Scientific-Atlanta, M/A-Com receivers.

News Services: CBS Newspath, AP.

Ownership: Emmis Communications Corp. (Group Owner).

Began Operation: February 23, 1966.

Represented (sales): Katz American Television.

Personnel:

Gene Munsey, Station Manager.

Marcus Damberger, Chief Englneer.

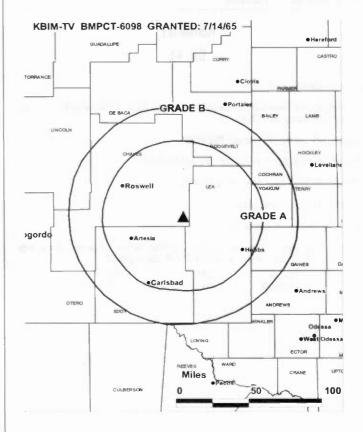
Kim Stecklein, News Director.

Deana Pennington, Web Site Manager.

Richard Estrada, Production Manager

Highest 30 Sec. Rate: \$450.

City of License: Roswell. Station DMA: Albuquerque-Santa Fe, NM. Rank: 47.



© 2005 Warren Communications News

Circulation © 2004 Nielsen. Coverage based on Nielsen study

GrandTotal	Cable	Non-cable	Total
	TV Households	TV Households	TV Households
Estimated Station Totals * Average Weekly Circulation (2004) Average Daily Circulation (2004)	74,860 46,034	38,820 15,364	113,680 61,398 32,469

Station DMA Total	Cable	Non-cable	Total
	TV Households	TV Households	TV Households
Estimated Station Totals * Average Weekly Circulation (2004) Average Daily Circulation (2004)	58,460 37,729	27,100 10,884	85,560 48,613 26,849

Other DMA Total	Cable	Non-cable	Total
	TV Households	TV Households	TV Households
Estimated Station Totals * Average Weekly Circulation (2004) Average Daily Circulation (2004)	16,400 8,305	11,720 4,480	28,120 12,785 5,620

 $^{^{\}circ}$ Estimated statlon totals are sums of the Nielsen TV and Cable TV household estimates for each county in which the station registers viewing of more than 5% as per the Nielsen Survey Methods.

KOBR

Ch. 8

(Satellite of KOB-TV, Albuquerque)

Network Service: NBC

Licensee: Stanley S. Hubbard Revocable Trust, 3415 University Ave., St. Paul, MN

Studio: 124 E. 4th St., Roswell, NM 88201.

Mailing Address: 124 E. 4th St., Roswell, NM 88201

Phone: 505-625-8888. Fax: 505-625-8866

E-mail: kobr@dfn.com

Web Site: http://www.kobtv.com

Technical Facilities: Channel No. 8 (180-186 MHz). Authorized power: 316-kw visual, aural. Antenna: 1749-ft above av. terrain, 1542-ft. above ground, 6010-ft. above

sea level

Latitude Longitude

Digital Facilities: Channel No. 38 (614-620 MHz), Power: 820-kw max, visual, Antenna: 1637-ft above av. terrain, 1542-ft, above ground, 6010-ft, above sea level.

> Latitude 22 103 Longitude 46 12

FCC Digital File Number: BPCDT-19991029AEY. Granted: October 18, 2004.

Note: Latitude and longitude coordinates shown are based on the North American Datum of 1927 (NAD 27) as currently required by the Mass Media Bureau of the FCC.

Multichannel TV Sound: Stereo only

Satellite Earth Stations: Transmitter Harris; Andrew, 2.5-meter Ku-band; DH Satellite, 4.2-meter KC-band; RCA Americom, 4.5-meter Ku-band.

News Services: NBC News Channel, Conus. AP

Ownership: Hubbard Broadcasting Inc. (Group Owner).

Began Operation: June 24, 1953. Sale to present owner by Caprock Telecasting approved by FCC June 19, 1985. Sale to Caprock Telecasting by Bryant Radio & Television Inc. approved by FCC May 26, 1971. Sale to Bryant by John A. Bamett estate approved by FCC March 3, 1968.

Represented (sales): Petry Television Inc.

Represented (legal): Fletcher, Heald & Hildreth.

Represented (engineering): du Treil, Lundin & Rackley.

Personnel:

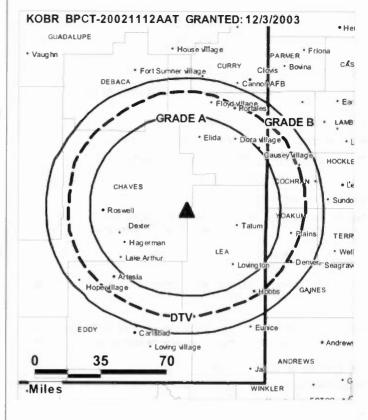
Steve Henderson, General Manager.

Jason Jensen, Production Manager.

Lee Cook, Director of Sales & Operaations.

Scott Michlin, News Director

Highest 30 Sec. Rate: \$900.



© 2005 Warren Communications News

City of License: Roswell, Station DMA; Albuquerque-Santa Fe, NM, Rank; 47,

GrandTotal	Cable TV Households	Non-cable TV Households	Total TV Households
Estimated Station Totals * Average Weekly Circulation (2004) Average Daily Circulation (2004)	71,930 42,694	43,460 13,167	115,390 55,861 26,897
Station DMA Total	Cable TV Households	Non-cable	Total TV Households

Station DMA Total	Cable	Non-cable	Total
	TV Households	TV Households	TV Households
Estimated Station Totals * Average Weekly Circulation (2004) Average Daily Circulation (2004)	58,460 34,877	31,250 9,475	89,710 44,352 20,840

Other DMA Total	Cable	Non-cable	Total
	TV Households	TV Households	TV Households
Estimated Station Totals * Average Weekly Circulation (2004) Average Daily Circulation (2004)	13,470 7,817	12,210 3,692	25,680 11,509 6,057

^{*}Estimated station totals are sums of the Nielsen TV and Cable TV household estimates for each county in which the station registers viewing of more than 5% as per the Nielsen Survey Methods

KOBR-DT Ch. 38

Network Service: NBC.

Grantee: Stanley S. Hubbard Revocable Trust, 3415 University Ave., St. Paul, MN

55114.

Studio: 124 E. 4th St., Roswell, NM 88201.

Mailing Address: 3415 University Ave., St. Paul, MN 55114.
Phone: 505-625-8888; 561-646-5555. Fax: 505-625-8866.

E-mail: kobr@kfu.com; kobtv@kobtv.com

Web Site: http://www.kobtv.com

Technical Facilities: Channel No. 38 (614-620 MHz). Authorized power: 820-kw max. visual. Antenna: 1637-ft above av. terrain, 1542-ft. above ground, 6010-ft. above av. terrain, 1542-ft.

sea level.

Latitude 33° 22' 31" Longitude 103° 46' 12"

Holds CP for change to 1637-ft above av. terrain, 1430-ft. above ground, 5899-ft. above sea level; BMPCDT-20040923AFR.

Note: Latitude and longitude coordinates shown are based on the North American Datum of 1927 (NAD 27) as currently required by the Mass Media Bureau of the FCC.

Ownership: Hubbard Broadcasting Inc.

Began Operation: February 25, 2002. Standard Definition. Operating under Special Temporary Authority at 59-kw max. visual.

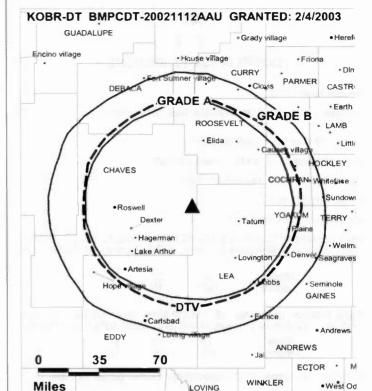
Personnel:

Steve Henderson, General Manager.

Jason Jensen, Production Manager.

Lee Cook, Director of Sales and Operations.

Scott Michlin, News Director.



© 2005 Warren Communications News

City of License: Roswell. Station OMA: Albuquerque-Santa Fe, NM. Rank: 47. Nielsen Oata: Not available.

A-1380

KRPV

Ch. 27

Network Service: IND.

Licensee: Prime Time Christian Broadcasting Inc., Box 61000, Midland, TX 79711-

1000.

Studio: 2606 S. Main, Roswell, NM 88201.

Mailing Address: Box 7708, Midland, TX 79708.

Phone: 432-563-0420. Fax: 432-563-1736.

E-mail: studio@ptcbglc.com

Web Site: http://www.ptcbglc.com

Technical Facilities: Channel No. 27 (548-554 MHz). Authorized power: 871-kw max. visual, 87-kw aural. Antenna: 441-ft above av. terrain, 500-ft. above ground, 4007-ft. above sea level.

Latitude 33° 24' 58' Longitude 104° 33' 59'

Holds CP for change to 472-kw max. visual, 399-ft above av. terrain, 269-ft. above ground, 3989-ft. above sea level; lat. 33° 23' 49.80", long. 104° 22' 34.30", BMPCT-20040402AAM.

Transmitter: 1901 N. Moore.

Digital Facilities: Channel No. 28 (554-560 MHz). Power: 50-kw max, visual. Antenna: 377-ft above av. terrain, 459-ft. above ground.

Latitude 33° 24' 58 Longitude 104° 33' 59

FCC Digital File Number: BPCDT-19991018ABL. Granted: July 17, 2001.

Note: Latitude and longitude coordinates shown are based on the North American Datum of 1927 (NAD 27) as currently required by the Mass Media Bureau of the FCC.

Satellite Earth Stations: Transmitter Townsend; Winegard, 3-meter C-band; Prodelin, 4-meter C-band; Microdyne, Drexel receivers.

Ownership: Prime Time Christian Broadcasting Inc. (Group Owner).

Began Operation: September 9, 1986.

Personnel:

Albert O. Cooper, President & General Manager,

David Whitley, Traffic Manager.

Amy Posey, Operations & Sales Manager.

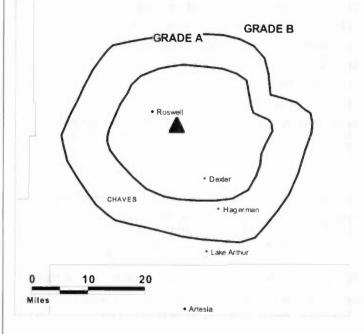
Matt Montgomery, Chief Engineer.

Tommie Cooper, Program Director.

Rates: On request.

City of License: Roswell. Station DMA: Albuquerque-Santa Fe, NM. Rank: 47.

KRPV BMPCT-20040402AAM GRANTED: 7/7/2004



© 2005 Warren Communications News

Gran dT otal	Cable	Non-cable	Total
	TV Households	TV Households	TV Households
Estimated Station Totals * Average Weekly Circulation (2004) Average Dally Circulation (2004)	13,310 1,091	370 27	13,680 1,118 217

Station DMA Total	Cable	Non-cable	Total
	TV Households	TV Households	TV Households
Estimated Station Totals * Average Weekly Circulation (2004) Average Daily Circulation (2004)	13,310 1,091	0	13,310 1,091 213

Other DMA Total	Cable TV Households	Non-cable TV Households	Total TV Households
Estimated Station Totals *	0	370	370
Average Weekly Circulation (2004) Average Daily Circulation (2004)	0	27	27 4

^{*}Estimated station totals are sums of the Nielsen TV and Cable TV household estimates for each county in which the station registers viewing of more than 5% as per the Nielsen Survey Methods.

KCHF Ch. 11

Network Service: IND.

Licensee: Son Broadcasting Inc., Box 4668, Albuquerque, NM 87196.

Studio: 27556 I-25 E. Frontage Rd., Santa Fe, NM 87508

Mailing Address: 27556 I-25 E. Frontage Rd, Santa Fe, NM 87508.

Phone: 505-473-1111. Fax: 505-474-4998.

E-mail: kchf@kchf.com

Web Site: http://www.kchf.com

Technical Facilities: Channel No. 11 (198-204 MHz). Authorized power: 316-kw visual. Antenna: 1995-ft above av. terrain, 272-ft. above ground, 10118-ft. above sea level.

Latitude 35° 46' Longitude 106° 31'

Transmitter: No Name Mountain Electronics Site, 9.3-mi. E of Jemez Springs.

Digital Facilities: Channel No. 10 (192-198 MHz). Power: 30-kw visual. Antenna: 1995-ft above av. terrain, 272-ft. above ground.

Latitude 35° 46' 48.9" Longitude 106° 31' 33.9"

FCC Digital File Number: BPCDT-19991029ACR. Granted: November 06, 2000.

Note: Latitude and longitude coordinates shown are based on the North American Datum of 1927 (NAD 27) as currently required by the Mass Media Bureau of the FCC.

Satellite Earth Station: Paraclipse, 3-meter; GLR receivers.

Ownership: Son Broadcasting Inc. (Group Owner)

Began Operation: January 21, 1984.

Represented (engineering): RJ Communications.

Personnel:

Blackie Gonzalez, General Manager.

Michelle Garcia, Traffic Manager,

Annette M. Garcia, Promotion & Marketing Manager.

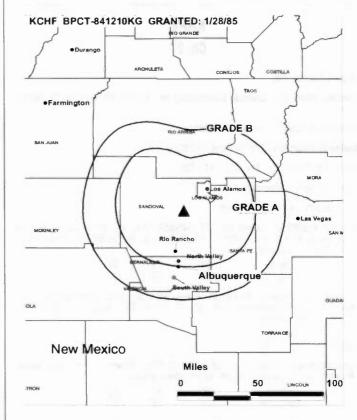
Leo Lesaco, National Sales Director.

Rob Ramseyer, Chief Engineer.

Vickie A. Archibeque, Business Manager.

Mary Kay Gonzalez, Program Director & Production Manager.

Highest 30 Sec. Rate: \$200.



© 2005 Warren Communications News

City of License: Santa Fe. Station DMA: Albuquerque-Santa Fe, NM. Rank: 47,

GrandTotal	Cable TV Households	Non-cable TV Households	Total TV Households
Estimated Station Totals * Average Weekly Circulation (2004) Average Daily Circulation (2004)	4,900 314	0	4,900 314 59
Average Daily Orichiation (2004)			

Station OMA Total	Cable TV Households	Non-cable TV Households	Total TV Households
Estimated Station Totals *	4,900	0	4,900
Average Weekly Circulation (2004) Average Daily Circulation (2004)	314	0	314 59

^{*}Estimated station totals are sums of the Nielsen TV and Cable TV household estimates for each county in which the station registers viewing of more than 5% as per the Nielsen Survey Methods.

KWBQ Ch. 19

Network Service: WBN.

Licensee: ACME TV Licenses of New Mexico LLC, 650 Town Center Dr., Suite 850,

Costa Mesa, CA 92626.

Studio: 8341 Washington St. NE, Albuquerque, NM 87113.

Mailing Address: 8341 Washington St. NE, Albuquerque, NM 87113.

Phone: 505-797-1919. Fax: 505-344-1145.

E-mail: promotions@wb19tv.com Web Site: http://www.wb19tv.com/

Technical Facilities: Channel No. 19 (500-506 MHz). Authorized power: 5000-kw max. visual. Antenna: 1973-ft above av. terrain, 224-ft. above ground, 10104-ft. above sea level.

Latitude

Latitude Longitude 35° 106° 46' 31'

Holds CP for change to 1422-kw max, visual, 4183-ft above av. terrain, 180-ft. above ground, 10791-ft. above sea level; lat. 35° 12' 48", long. 106° 27' 00", transmitter to Sandia Crest. BPCT-20010322ABL.

Transmitter: No Name Mountain, Santa Fe National Forest.

Digital Facilities: Channel No. 29 (560-566 MHz). Power: 245-kw visual. Antenna: 4183-ft above av. terrain, 180-ft. above ground.

Latitude Longitude 35° 106° 12'

48" 00"

Note: Latitude and longitude coordinates shown are based on the North American Datum of 1927 (NAD 27) as currently required by the Mass Media Bureau of the FCC.

Ownership: ACME Communications Inc. (Group Owner).

Began Operation: March 5, 1999. Sale to Ramar Communications II Ltd. approved by FCC June 18, 1999 but never consummated. ACME Communications Inc. went public September 30, 1999.

Represented (engineering): John F. X. Browne & Associates PC.

Personnel

John Greenwood, General Manager.

Jamie McDowell, Creative Services Director.

Steve Wroski, Traffic Manager.

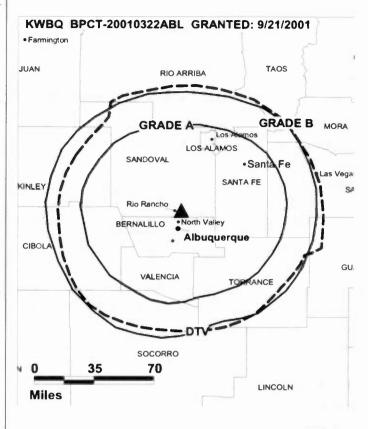
Kevin Tucker, General & National Sales Manager.

Joe Houston, Local Sales Manager.

Dan Buchta, Local Sales Manager,

Anthony Liparoto, Chief Engineer.

Jason Luellen, Business Manager.



© 2005 Warren Communications News

Judiesin Baldwin, Programming Manager.

Rates: On request.

City of License: Santa Fe. Station DMA: Albuquerque-Santa Fe, NM. Rank: 47.

GrandTotal	Cable	Non-cable	Total
	TV Households	TV Households	TV Households
Estimated Station Totals * Average Weekly Circulation (2004) Average Dally Circulation (2004)	266,780 74,376	274,190 73,268	540,97 0 147,644 51,712

Station OMA Total	Cable	Non-cable	Total
	TV Households	TV Households	TV Households
Estimated Station Totals * Average Weekly Circulation (2004) Average Daily Circulation (2004)	266,780 74,376	274,190 73,268	540,97 0 147,644 51,712

^{*}Estimated station totals are sums of the Nielsen TV and Cable TV household estimates for each county in which the station registers viewing of more than 5% as per the Nielsen Survey Methods.

KWBQ-DT Ch. 29

Network Service: WBN.

Licensee: ACME Television Licenses of New Mexico LLC, 4100 Hawkins NE, Santa

Fe, NM 87109.

Studio: 8341 Washington St. NE, Albuquerque, NM 87113.

Malling Address: 8341 Washington St. NE, Albuquerque, NM 87113.

Phone: 505-797-1919. Fax: 505-344-1145.

E-mail: promotions@wb19tv.com Web Site: http://www.wb19tv.com

Technical Facilities: Channel No. 29 (560-566 MHz). Authorized power: 245-kw

visual. Antenna: 4183-ft above av. terrain, 180-ft. above ground.

Latitude Longitude 106°

48 00"

Note: Latitude and longitude coordinates shown are based on the North American Datum of 1927 (NAD 27) as currently required by the Mass Media Bureau of the FCC.

Ownership: ACME Communications Inc. (Group Owner).

Began Operation: Station operating; no on-air date.

Personnel:

John Greenwood, General Manager.

Jamie McDowell, Creative Services Director.

Steve Wroski, Traffic Manager.

Kevin Tucker, General & National Sales Manager.

Dan Buchta, Local Sales Manager.

Joe Houston, Local Sales Manager.

Tony Liparoto, Chief Engineer.

Jason Luellen, Business Manager.

KWBQ-DT BMPCDT-20010323AAU GRANTED: 2/27/2002 RIO ARRIBA • Farmington COLFAX SAN ILIAN GRADE B GRADE A LOS ALARDAS SANDOVAL · San SANTA FE KINLEY Rio Rancho GUEL Albuquerque BERNALILLO CIBOLA GU ALUPE VALENCIA DEBAC SOCORRO CATRON LINCOLN 90 CHAVE Miles SIERRA

© 2005 Warren Communications News

Judiesin Baldwin, Programming Director.

City of License: Santa Fe. Station DMA: Albuquerque-Santa Fe, NM. Rank: 47.

KASA-DT Ch. 27

Network Service: FOX.

Grantee: Raycom National License Subsidiary LLC, 201 Monroe St., 20th Floor, RSA

Tower, Montgomery, AL 36104.

Studio: 1377 University Blvd. NE, Albuquerque, NM 87102.

Mailing Address: 1377 University Blvd. NE, Albuquerque, NM 87102.

Phone: 505-246-2222. Fax: 505-766-7605

E-mail: kasa@kasa.com

Web Site: http://www.kasa.com

Technical Facilities: Channel No. 27 (548-554 MHz). Authorized power: 255-kw max. vlsual. Antenna: 4193-ft above av. terrain, 180-ft. above ground, 10794-ft. above

sea level.

Latitude Longitude 35° 106° 12'

50" 001"

Transmitter: Sandla Crest, Bernalilio County.

Note: Latitude and longitude coordinates shown are based on the North American Datum of 1927 (NAD 27) as currently required by the Mass Media Bureau of the FCC.

Ownership: Raycom Media Inc. (Group Owner)

Began Operation: April 28, 2002. Operating under Special Temporary Authority at

210-kw max. visual.

Represented (sales): TeleRep Inc.

Represented (legal): Covington & Burling.

Personnel:

Eric B. Steffens, President & General Manager.

Mark Gardner, Operations Director.

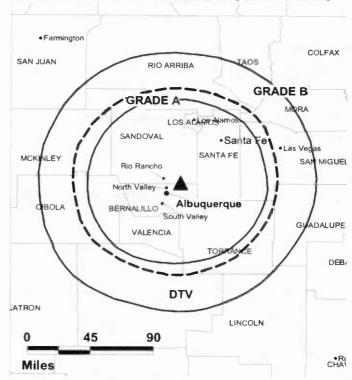
Rosalie Drake, General Sales Manager.

Lisa Girard, Local Sales Manager.

Kathy Iskow, National Sales Manager.

Dudley Bullock, Chief Engineer.

KASA-DT BMPCDT-20030318ABE GRANTED: 6/6/2003



© 2005 Warren Communications News

Marsha Pollaro, Program Director

Brian Anderson, Promotions Director.

Anne Crowe, Traffic Manager.

Anne Canfield, Human Resources Director.

City of License: Santa Fe. Station DMA: Albuquerque-Santa Fe, NM. Rank: 47.

KASA-TV Ch. 2

Network Service: FOX.

Licensee: Raycom National License Subsidiary LLC, 201 Monroe St., 20th Floor, RSA

Tower, Montgomery, AL 36104

Studio: 1377 University Blvd. NE, Albuquerque, NM 87102.

Malling Address: 1377 University Blvd. NE, Albuquerque, NM 87102.

Phone: 505-246-2222. Fax: 505-766-7705.

E-mail: kasa@kasa.com

Web Site: http://www.kasa.com

Technical Facilities: Channel No. 2 (54-60 MHz). Authorized power: 28.2-kw visual, 2.8-kw aural. Antenna: 4182-ft above av. terrain, 148-ft, above ground, 10768-ft. above sea level

Latitude

Longitude

Transmitter: Sandia Crest, Bernalillo County.

Digital Facilities: Channel No. 27 (548-554 MHz). Power: 255-kw max. vlsual. Antenna: 4193-ft above av. terrain, 180-ft. above ground, 10794-ft. above sea level.

Latitude

50" 001"

Longitude

106°

FCC Digital File Number: BPCDT-990222KF. Granted: August 28, 2001

Note: Latitude and longitude coordinates shown are based on the North American Datum of 1927 (NAD 27) as currently required by the Mass Media Bureau of the FCC.

Multichannel TV Sound: Stereo and separate audio program.

Satellite Earth Stations: Transmitter Larcan; Vertex, 5-meter Ku-band; Simulsat, 5-meter KC-band; Scientific-Atlanta, 5-meter C-band; Prodelin, 5-meter C-band; Wegener, Standard Components receivers.

Ownership: Raycom Media Inc. (Group Owner)

Began Operation: May 8, 1981. Sale to present owner by Belo Corp. approved by FCC September 2, 1999 (Television Digest, Vol. 39:27, 45). Sale to Belo Corp. approved by FCC February 28, 1997 (Vol. 37:9). Sale to KGSW-TV Inc. (Providence Journal Broadcasting) by Coronado Communications Co. approved by FCC December 22, 1992. Began operation as KASA-TV, Ch. 2 on April 5, 1993. Suspended operation September 6, 1992 pending grant of assignment to KGSW-TV. Sale to Coronado Communications Co. approved by FCC March 7, 1988. Sale to Channel 2 Associates by New Mexico Media Co. approved by FCC February 29, 1984.

Represented (sales): TeleRep Inc.

Represented (legal): Wiley, Rein & Fielding.

Represented (engineering): Smith & Fisher.

Personnel:

Eric Steffens, President & General Manager.

Mark Gardner, Operations Director.

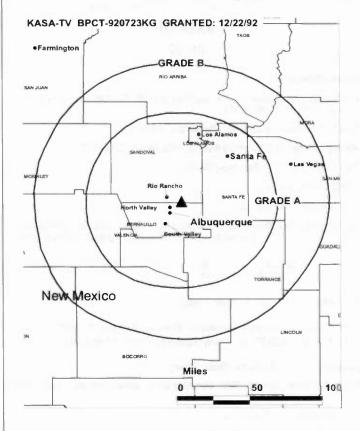
Rosalie Drake, General Sales Manager.

Lisa Girard, Local Sales Manager.

Kathy Iskow, National Sales Manager.

Dudley Bullock, Chief Engineer.

Marsha Pollaro, Program Director.



© 2005 Warren Communications News

Brian Anderson, Promotions Director.

Anne Crowe, Traffic Manager.

Allen Canfield, Human Resources Director

Rates: On request.

City of License: Santa Fe. Station DMA: Albuquerque-Santa Fe, NM. Rank: 47.

GrandTotal	Cable	Non-cable	Total
	TV Households	TV Households	TV Households
Estimated Station Totals * Average Weekly Circulation (2004) Average Daily Circulation (2004)	323,390 153,627	305,380 129,685	628,770 283,312 107,909

Station DMA Total	Cable	Non-cable	Total
	TV Households	TV Households	TV Households
Estimated Station Totals * Average Weekly Circulation (2004) Average Daily Circulation (2004)	320,140 152,925	292,760 128,250	612,900 281,175 107,511

Other DMA Total	Cable	Non-cable	Total
	TV Households	TV Households	TV Households
Estimated Station Totals * Average Weekly Circulation (2004) Average Daily Circulation (2004)	3,250 702	12,620 1,435	15,870 2,137 398

^{*}Estimated station totals are sums of the Nielsen TV and Cable TV household estimates for each county in which the station registers viewing of more than 5% as per the Nielsen Survey Methods

KOBG-TV

Ch. 6

(Satellite of KOB-TV, Albuquerque)

Network Service: NBC

Licensee: KOB-TV LLC, 3415 University Ave., St. Paul, MN 55114.

Studio: 4 Broadcast Plaza SW, Albuquerque, NM 87104. Mailing Address: Box 1351, Albuquerque, NM 87103.

Phone: 505-243-4411. Fax: 505-764-2522.

E-mail: sraybon@kobtv.com Web Site: http://www.kobtv.com

Technical Facilities: Channel No. 6 (82-88 MHz). Authorized power: 6-kw visual. Antenna: 1647-ft above av. terrain, 190-ft. above ground, 8291-ft. above sea level.

Latitude 32° 51' 49 Longitude 108° 14' 27

Transmitter: Pinos Altos Mountain.

Note: Latitude and longitude coordinates shown are based on the North American Datum of 1927 (NAD 27) as currently required by the Mass Media Bureau of the FCC.

Ownership: Hubbard Broadcasting Inc. (Group Owner).

Represented (sales): Petry Television Inc.

Represented (legal): Fletcher, Heald & Hildreth PLC.

Represented (engineering): du Treil, Lundin & Rackley Inc.

Personnel:

Mike Burgess, Vice President & General Manager.

Girard Demarest, Promotion Manager.

Bernadette Himeur, Traffic Manager.

Susan Connor, Station Manager.

Barbara Wagener, General Sales Manager.

Sue Raybon, Local Sales Manager.

Jerry Danziger, Vice Chairman.

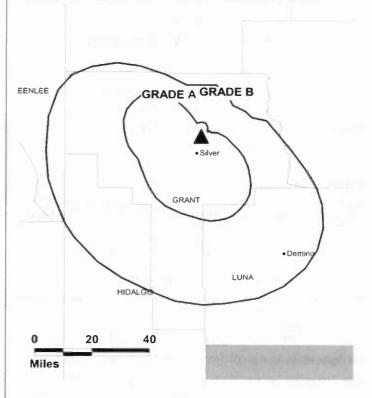
Sean Anker, Chief Engineer & Production Manager.

Dru Felt, Business Manager.

Juanita Garay, Program Coordinator.

Rates: On request.

KOBG-TV BMPCT-20000908ABV GRANTED: 4/4/01



© 2005 Warren Communications News

City of License: Silver City. Station DMA: Albuquerque-Santa Fe, NM. Rank: 47.

GrandTotal	Cable TV Households	Non-cable TV Households	Total TV Households	
Estimated Station Totals * Average Weekly Circulation (2004) Average Daily Circulation (2004)	5,050 2,111	6,680 2,759	11,730 4,870 2,264	
Station DMA Total	Cable TV Households	Non-cable TV Households	Total TV Households	
Estimated Station Totals * Average Weekly Circulation (2004) Average Daily Circulation (2004)	5,050 2,111	6,680 2,759	11,730 4,870 2,264	

^{*}Estimated station totals are sums of the Nielsen TV and Cable TV household estimates for each county in which the station registers viewing of more than 5% as per the Nielsen Survey Methods.

KOVT Ch. 10 (Satellite of KOAT-TV, Albuquerque)

Network Service: ABC.

Licensee: KOAT Hearst-Argyle Television Inc., 888 7th Ave, New York, NY 10106.

Studio: 3801 Carlisle Blvd. NE, Albuquerque, NM 87107.

Mailing Address: Box 25982, Albuquerque, NM 87125.

Phone: 505-884-7777. Fax: 505-884-6282.

E-mail: dbrown@hearst.com

Web Site: http://www.thenewmexicochannel.com

Technical Facilities: Channel No. 10 (192-198 MHz). Authorized power: 8.71-kw visual, 0.87-kw aural. Antenna: 1590-ft above av. terrain, 111-ft. above ground, 8226-ft. above sea level.

Latitude 32° 51' 46' Longitude 108° 14' 28'

Transmitter: Pinos Altos Mountain, 1.2-mi. W of Pinos Altos.

Digital Facilities: Channel No. 12 (204-210 MHz). Power: 62-kw visual. Antenna: 1591-ft above av. terrain, 112-ft. above ground.

Latitude 32° 51' 46" Longitude 108° 14' 28"

FCC Digital File Number: BPCDT-19991101AEO. Granted: September 28, 2001.

Note: Latitude and longitude coordinates shown are based on the North American Datum of 1927 (NAD 27) as currently required by the Mass Media Bureau of the FCC.

Multichannel TV Sound: Stereo only.

News Services: UPI, CNN Newsource, AP, ABC NewsOne.

Ownership: Hearst-Argyle Television Inc. (Group Owner).

Began Operation: September 10, 1987. Represented (sales): Eagle Television.

Represented (legal): Brooks, Pierce, McLendon, Humphrey & Leonard.

Represented (engineering): Denny & Associates PC.

Personnel:

Mary Lynn Roper, President & General Manager.

Brian Bouloy, Production Manager.

Jennifer Krisco, Creative Services Director.

Debbie Apodaca, Traffic Manager.

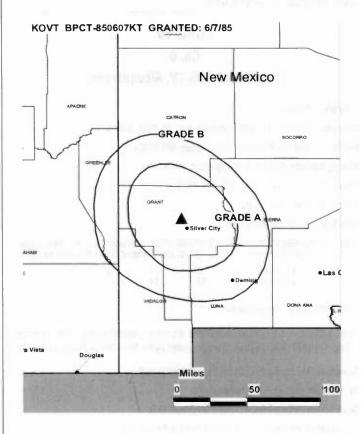
Laura Hargis, General Sales Manager.

Frank Montoya, Local Sales Manager.

Melissa Coburn, National Sales Manager.

Sue Stephens, News Director.

Andrew Vrees, Assistant News Director.



© 2005 Warren Communications News

Dan Brown, Chief Engineer.

John Sylvester, Business Manager.

John Trambley, Program Director.

Rates: On request.

City of License: Silver City. Station DMA: Albuquerque-Santa Fe, NM. Rank: 47.

GrandTotal	Cable	Non-cable	Total
	TV Households	TV Households	TV Households
Estimated Station Totals * Average Weekly Circulation (2004) Average Daily Circulation (2004)	5,050 3,505	6,680 2,886	11,730 6,391 4,082

Station OMA Total	Cable	Non-cable	Total
	TV Households	TV Households	TV Households
Estimated Station Totals * Average Weekly Circulation (2004) Average Daily Circulation (2004)	5,050 3,505	6,680 2,886	11,730 6,391 4,082

^{*}Estimated station totals are sums of the Nielsen TV and Cable TV household estimates for each county in which the station registers viewing of more than 5% as per the Nielsen Survey Methods.

New Mexico — Silver City

KOVT-DT Ch. 12

Network Service: ABC.

Grantee: KOAT Hearst-Argyle Television Inc., 3801 Carlisle NE, Albuquerque, NM

87107.

Studio: 3801 Carlisle NE, Albuquerque, NM 87107.

Mailing Address: Box 25982, Albuquerque, NM 87125.

Phone: 505-884-7777. Fax: 505-884-6282.

E-mail: dbrown@hearst.com

Web Site: http://www.thenewmexicochannel.com

Technical Facilities: Channel No. 12 (204-210 MHz). Authorized power: 62-kw visual.

Antenna: 1591-ft above av. terrain, 112-ft. above ground.

Latitude Longitude

32° 108°

28"

Note: Latitude and longitude coordinates shown are based on the North American Datum of 1927 (NAD 27) as currently required by the Mass Media Bureau of the FCC.

Ownership: Hearst-Argyle Television Inc. (Group Owner).

Began Operation: Station operating under Special Temporary Authority; no on-air date

Personnel:

Mary Lynn Roper, President & General Manager.

Brian Bouloy, Production Manager.

Jennifer Krisco, Creative Services Director.

Debbie Apodaca, Traffic Manager.

Laura Hargia, General Sales Manager.

Frank Montoy, Local Sales Manager.

Melissa Coburn, National Sales Manager.

Sue Stephens, News Director.

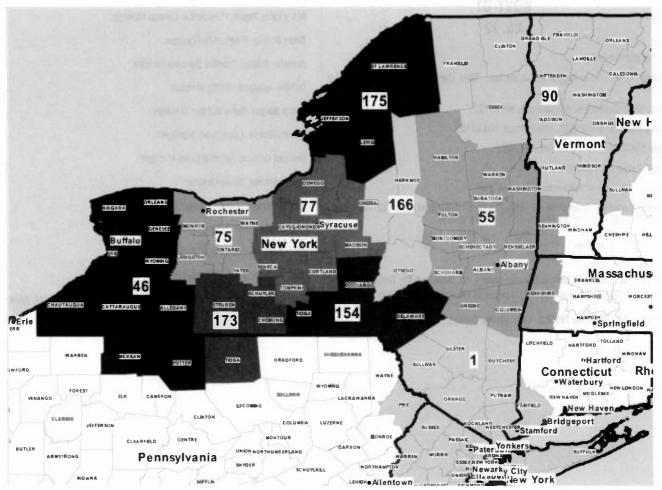
Andrew Vrees, Assistant News Director.

Dan Brown, Chief Engineer.

John Sylvester, Business Manager.

John Trambley, Program Director.

City of License: Silver City. Station OMA: Albuquerque-Santa Fe, NM. Rank: 47.



© 2005 Warren Communications News

MARKET TV	NIELSEN DMA HOUSEHOLDS	RANK	MARKET AREA COMMERCIAL STATIONS
New York, NY	7,355,710	1	WABC-DT (45); WABC-TV (7); WCBS-DT (56); WCBS-TV (2); WFTY-DT (23); WFTY-TV (67); WFUT (68); WLNY-DT (57); WLNY (55); WMBC-DT (18); WMBC-TV (63); WMBC-DT (28); WMBC (4); WNJU (47); WNYW-DT (44); WNYW (5); WPIX-DT (33); WPIX (11); WPXN-TV (31); WRNN-DT (48); WSAH (43); WTBY-DT (27); WTBY-TV (54); WWOR-TV (9); WXTV-DT (40); WXTV (41)
Buffalo, NY	651,970	46	WGRZ-DT (33); WGRZ-TV (2); WIVB-DT (39); WIVB-TV (4); WKBW-TV (7); WNGS (67); WNLO-DT (32); WNLO (23); WNYB (26); WNYO-TV (49); WPXJ-TV (51); WUTV (29)
Albany-Schenectady-Troy, NY	555,640	55	WCDC-DT (36); WCDC (19); WEWB (45); WNYA (51); WNYT-DT (12); WNYT (13); WRGB-DT (39); WRGB (6); WTEN (10); WXXA-TV (23); WYPX (55)
Rochester, NY	396,880	75	WHEC-DT (58); WHEC-TV (10); WOKR-DT (59); WOKR (13); WROC-DT (45); WROC-TV (8); WUHF (31)
Syracuse, NY	395,400	77	WIXT-TV (9); WNYI (52); WNYS-TV (43); WSPX-TV (56); WSTM-DT (54); WSTM-TV (3); WSYT-DT (19); WSYT (68); WTVH (5)
Burlington, VT-Plattsburgh, NY	329,200	90	WCAX-TV (3); WFFF-TV (44); WNNE-DT (25); WNNE (31); WPTZ-DT (14); WPTZ (5); WVNY (22)
Binghamton, NY	141,350	154	WBNG-DT (7); WBNG-TV (12); WICZ-TV (40); WIVT (34)
Utica, NY	106,690	166	WFXV (33); WKTV (2); WUTR-DT (30); WUTR (20)
Elmira (Coming), NY	98,270	173	WENY-TV (36); WETM-TV (18); WYDC-DT (50); WYDC (48)
Watertown, NY	94,390	175	WWNY-DT (35); WWNY-TV (7); WWTI-DT (21); WWTI (50)

New York <u>Digital</u> Station Totals as of December 1, 2004					
	VHF	UHF	TOTAL		
Commercial Television	2	24	26		
Educational Television	0	8	8		
	2	32	34		

New York Analog Station Totals as of December 1, 2004				
	VHF	UHF	TOTAL	
Commercial Television	22	28	50	
Educational Television	1	11	12	
	23	39	62	

Ch. 10

(Operates satellite WCDC, Adams)

Network Service: ABC.

Licensee: Young Broadcasting of Albany Inc., 599 Lexington Ave., 47th Floor, New York, NY 10022

Studio: 341 Northern Blvd., Albany, NY 12204.

Mailing Address: 341 Northern Blvd., Albany, NY 12204.

Phone: 518-436-4822. Fax: 518-426-4792.

E-mail: bob.peterson@wten.com Web Site: http://www.abc10.com

Technical Facilities: Channel No. 10 (192-198 MHz). Authorized power: 200-kw visual, 20-kw aural. Antenna: 1000-ft above av. terrain, 275-ft. above ground, 1805-ft. above sea level.

Latitude Longitude

Transmitter: Beaver Dam Rd., Helderberg Mountain, New Scotland.

Digital Facilities: Channel No. 26 (542-548 MHz). Power: 950-kw max. visual, aural. Antenna: 1017-ft above av. terrain, 269-ft. above ground, 1798-ft. above sea level.

Longitude

FCC Digital File Number: BPCDT-19991027ABZ. Granted: August 16, 2004.

Note: Latitude and longitude coordinates shown are based on the North American Datum of 1927 (NAD 27) as currently required by the Mass Media Bureau of the FCC.

Satellite Earth Stations: Transmitter RCA; Andrew, 4.5-meter C-band; Vertex, 4.6-meter Ku-band; Andrew, 7.3-meter C-band; Harris, 9-meter C-band; M A-Com, Harris, Avantek receivers.

News Services: Weather Services Inc., Sports News Satellite, CNN Newsource, AP,

Ownership: Young Broadcasting Inc. (Group Owner)

Began Operation: October 14, 1953. As WROW-RV, sale of 83.4% to Lowell Thomas-Frank Smith group approved by FCC November 3, 1954 (Television Digest, Vol. 10:42, 45). Station switched from Ch. 41 and changed call letters to WCDA December 1, 1957 (Vol. 13:49). Sale by Capital Cities Broadcasting approved by FCC February 24, 1971 (Vol. 10:17; 11:9). Sale to Knight-Ridder by John B. Poole, et al., approved by FCC December 21, 1977 (Vol. 17:26). Sale to Young Broadcasting by Knight-Ridder approved by FCC August 24, 1989 (Vol. 29:13).

Represented (sales): Adam Young Inc.

Represented (legal): Wiley, Rein & Fielding.

Represented (engineering): Smith & Fisher.

Personnel:

Rene LaSpina, General Manager,

Connie Scott, Business Manager.

Vera Hope, General Sales Manager.

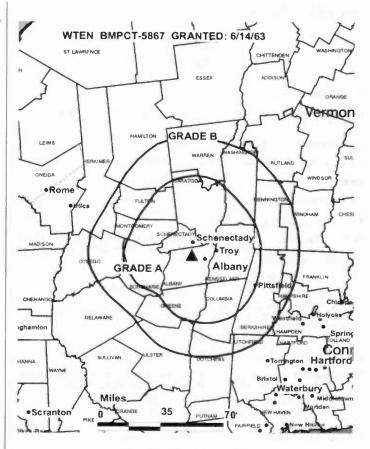
Linda Scutari, Local Sales Manager.

Mike Bruno, National Sales Manager

Rob Puglisi, News Director.

Susan Eve LeClair, Public Service Coordinator,

Skeeter Lansing, Chief Engineer.



© 2005 Warren Communications News

Terry Kowalski, Marketing & Promotions Director.

Lynn Riley, Production Manager.

Jason Pallante, Senior Promotion Producer & Internet Director

Dan Murphy, Sports Director.

Rates: On request.

City of License: Albany. Station DMA: Albany-Schenectady-Troy, NY. Rank: 55.

GrandTotal	Cable	Non-cable	Total
	TV Households	TV Households	TV Households
Estimated Station Totals * Average Weekly Circulation (2004) Average Daily Circulation (2004)	501,150 285,355	174,050 61,435	675,200 346,790 174,772
Station DMA Total	Cable	Non-cable	Total
	TV Households	TV Households	TV Households
Estimated Station Totals * Average Weekly Circulation (2004) Average Daily Circulation (2004)	430,350 274,862	109,860 56,257	540,210 331,119 168,829
Other DMA Total	Cable	Non-cable	Total
	TV Households	TV Households	TV Households
Estimated Station Totals * Average Weekly Circulation (2004) Average Daily Circulation (2004)	70,800 10,493	64,190 5,178	134,990 15,671 5,943

^{*}Estimated station totals are sums of the Nielsen TV and Cable TV household estimates for each county in which the station registers viewing of more than 5% as per the Nielsen Survey Methods

WXXA-TV Ch. 23

Network Service: FOX

Licensee: Clear Channel Radio Licenses Inc., 200 Concord Plaza, Suite 600, San

Antonio, TX 78216.

Studio: 28 Corporate Circle, Albany, NY 12203

Mailing Address: 28 Corporate Circle, Albany, NY 12203.

Phone: 518-862-2323. Fax: 518-862-0865.

E-mail: jeffwhitson@clearchannel.com Web Site: http://www.fox23news.com

Technical Facilities: Channel No. 23 (524-530 MHz), Authorized power: 3020-kw visual, 302-kw aural. Antenna: 1200-ft above av. terrain, 465-ft. above ground,

2119-ft. above sea level.

371 Latitude 46 Longitude

Holds CP for change to 3675-kw max. visual, 1191-ft above av. terrain, 421-ft. above ground, 2066-ft. above sea level; lat. 42° 37' 00", long. 74° 00' 45", BPCT-20010418AAC.

Transmitter; Camp Pinnacle Rd., New Scotland

Digital Facilities: Channel No. 7 (174-180 MHz), Power: 10-kw visual. Antenna: 1424-ft above av. terrain, 489-ft. above ground, 2270-ft. above sea level.

Latitude 42° nnn Longitude 38

FCC Digital File Number: BPCDT-19991027ABR. (pending)

Note: Latitude and longitude coordinates shown are based on the North American Datum of 1927 (NAD 27) as currently required by the Mass Media Bureau of the FCC.

Multichannel TV Sound: Stereo only

Satellite Earth Stations: Transmitter Townsend; AFC, 3.7-meter Ku-band; Andrew, 4.5-meter C-band; Andrew, 7-meter C-band; Andrew receivers.

Ownership: Clear Channel Communications Inc. (Group Owner)

Began Operation: July 30, 1982. Sale to Heritage Broadcasting Group by James D. Boaz, et al., approved by FCC September 12, 1986 (Television Digest, Vol. 26:30). Sale to Clear Channel Television by Heritage Broadcasting Group approved by FCC November 22, 1994 (Vol. 34:38).

Represented (sales): Millennium Sales & Marketing

Represented (legal): Kenneth E. Wyker.

Personnel:

Jeffrey Whitson, President & General Manager.

Keith Moran, Marketing Director,

Joanne LaPorta, Promotion Director.

Ardelle Hirsch, Public Affairs Director.

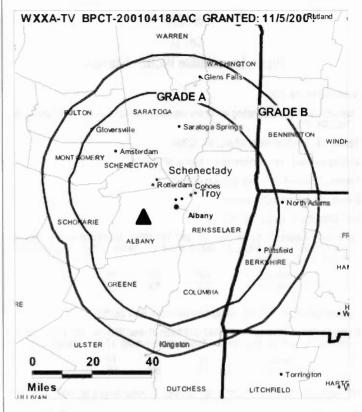
Art Hunsinger, Operations Manager.

Chuck Hunt, Sales Director.

Bob Hess, Local Sales Manager.

Dan Scher, National Sales Manager,

Gene Ross, News Director.



© 2005 Warren Communications News

Sargent Cathrall, Chief Engineer.

Christine Fico, Business Manager

Paul Pelliccia, Program Director.

Rates: On request.

City of License: Albany, Station DMA: Albany-Schenectady-Troy, NY, Rank: 55.

GrandTotal	Cable TV Households	Non-cable TV Households	Total TV Households
Estimated Station Totals * Average Weekly Circulation (2004) Average Daily Circulation (2004)	430,350 217,144	130,740 37,461	561,090 254,605 96,126
Station DMA Total	Cable	Non-cable	Total

Station DMA Total	Cable	Non-cable	Total
	TV Households	TV Households	TV Households
Estimated Station Totals * Average Weekly Circulation (2004) Average Daily Circulation (2004)	430,350 217,144	106,280 35,807	536,630 252,951 96,044

	Other DMA Total	Cable TV Households	Non-cable TV Households	Total TV Households
ļ	Estimated Station Totals *	0	24,460	24,460
ı	Average Weekly Circulation (2004) Average Daily Circulation (2004)	0	1,654	1,654 82

^{*}Estimated station totals are sums of the Nielsen TV and Cable TV household estimates for each county in which the station registers viewing of more than 5% as per the Nielsen Survey Methods

WEWB-TV Ch. 45

Network Service: WBN.

Licensee: WEWB LLC, 75 William T. Morrissey Blvd., Boston, MA 02125.

Studio: 14 Corporate Woods Blvd., Suite 201, Albany, NY 12211.

Mailing Address: 14 Corporate Woods Blvd., Suite 201, Albany, NY 12211.

Phone: 518-431-3150. Fax: 518-431-3155.

E-mail: dhoward@tribune.com
Web Site: http://www.wb45.com

Technical Facilities: Channel No. 45 (656-662 MHz). Authorized power: 2950-kw max. visual, 295-kw aural. Antenna: 1110-ft above av. terrain, 151-ft. above

ground, 1961-ft. above sea level.

Latitude 42° 37' Longitude 74° 00'

Holds CP for change fo 1355-ft above av. terrain, 413-ft. above ground, 2195-ft. above sea level; lat. 42° 37' 31", long. 74° 00' 38", BPCT-20020213AAL.

Transmitter: 0.2-mi. W of Pinnacle Rd., approx.1-mi. S of intersection with Beaver Dam Rd.

Digital Facilities: Channel No. 43 (644-650 MHz). Power: 676-kw max. visual. Antenna: 1355-ft above av. terrain, 413-ft. above ground, 2194-ft, above sea level.

Latitude 42° 37' 31' Longitude 74° 000' 38'

FCC Digital File Number: BPCDT-990830AAW. (pending)

Note: Latitude and longitude coordinates shown are based on the North American Datum of 1927 (NAD 27) as currently required by the Mass Media Bureau of the FCC.

Satellite Earth Stations: Transmitter RCA; Comtech, 3.8-meter; Andrew, 10-meter; Standard Agile Omni, Scientific-Atlanta receivers.

Ownership: Tribune Broadcasting Co. (Group Owner).

Began Operation: December 3, 1984. Originally commercial station WUSV. Transfer of control to U. Bertram Ellis Jr. approved by FCC July 3, 1986 but not consummated. Sale by Union Street Video Inc., Debtor-in-Possession, to WMHT Educational Telecommunications approved by FCC July 24, 1987 (Television Digest, Vol 27:22). Suspended operation July 31, 1991. Resumed operation September 27, 1993. Sale to Sinclair Communications Inc. and subsequent operation as a commercial station approved by FCC December 30, 1998; but application was later withdrawn. Sale to present owner by WMHT Educational Telecommunications and subsequent operation as a commercial station approved by FCC September 3, 1999 (Vol. 39:22).

Personnel:

Diane Howard, Vice President & General Manager.

Rob Croteau, Local & Regional Sales Manager.

Joe Whalen, National Sales Manager.

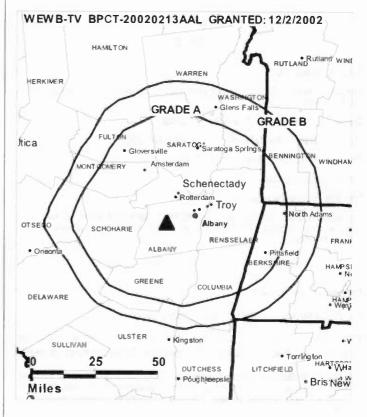
Franco LaPietra, Chief Engineer.

Thomas Pappas, Finance Director.

Steven Ratner, Creative Services & Program Director.

Lisa Henderson, Marketing & Public Relations Director.

Christine Boisvert, Director of Sales Development



© 2005 Warren Communications News

Ruth Stroman, Traffic Manager.

Jennifer Coletti, Human Resources Director.

City of License: Schenectady. Station DMA: Albany-Schenectady-Troy, NY.

Rank: 55

GrandTotal

Circulation © 2004 Nielsen. Coverage based on Nielsen study

TV Households	TV Households	TV Households
439,800 116,537	99,250 21,739	539,050 138,276 41,642
Cable TV Households	Non-cable TV Households	Total TV Households
430,350 115,790	92,020 21,370	522,370 137,160 41,500
Cable TV Households	Non-cable TV Households	Total TV Households
9,450 747	7,230 369	16,680 1,116 142
	439,800 116,537 Cable TV Households 430,350 115,790 Cable TV Households 9,450	Cable Non-cable TV Households 430,350 92,020 115,790 21,370 Cable TV Households TV Households TV Households TV Households 9,450 7,230

Cable

Non-cable

Total

^{*}Estimated station totals are sums of the Nielsen TV and Cable TV household estimates for each county in which the station registers viewing of more than 5% as per the Nielsen Survey Methods.

New York - Albany-Schenectady-Troy

WRGB Ch. 6

Network Service: CBS

Licensee: Freedom Broadcasting of New York Licensee LLC, 1400 Balltown Rd., Schenectady, NY 12309.

Studio: 1400 Balltown Rd., Niskayana, NY 12309.

Mailing Address: 1400 Balltown Rd., Niskayana, NY 12309.

Phone: 518-346-6666. Fax: 518-346-6249.

E-mail: tlong@wrgb.com

Web Site: http://www.wrgb.com

Technical Facilities: Channel No. 6 (82-88 MHz). Authorized power: 93-kw visual, 11-kw aural. Antenna: 1020-ft above av. terrain, 314-ft. above ground, 1830-ft. above sea level.

Latitude 42° 38' 12' Longitude 73° 59' 45'

Transmitter: New Scotland.

FCC Digital File Number: BPCDT-19991029ADH. (pending).

Note: Latitude and longitude coordinates shown are based on the North American Datum of 1927 (NAD 27) as currently required by the Mass Media Bureau of the FCC.

Satellite Earth Stations: Transmitter Harris; Scientific-Atlanta, 4.5-meter Ku-band; Scientific-Atlanta, 4.5-meter C-band; Radiation Systems Inc., 5-meter KC-band; Scientific-Atlanta, 7-meter C-band; Standard Components, Scientific-Atlanta receivers

SNG Mobile Dish: Vertex, 2.4-meter Ku-band.

News Services: CNN Newsource, CBS Newspath, AP.

Ownership: Freedom Communications Holdings Inc. (Group Owner).

Began Operation: December 1, 1947. Originally began as experimental station WGY in 1928; on air since November 6, 1939. Sale to Unicom Inc. by General Electric Broadcasting Co. approved by FCC June 30, 1983 (Television Digest, Vol. 22:48; 23:18). Sale to Freedom Broadcasting Inc. approved by FCC January 6, 1986 (Vol. 25:31, 44). Sale to present owner by Freedom Broadcasting Inc. approved by FCC April 1, 2004.

Represented (sales): TeleRep Inc.

Represented (legal): Latham & Watkins.

Represented (engineering): du Treil, Lundin & Rackley Inc.

Personnel:

Bob Furlong, Vice President, General Manager & Program Director.

Tim Pennings, Promotion Director.

Margaret Holmes, Production Manager.

Lisa Jackson, Creative Services Manager.

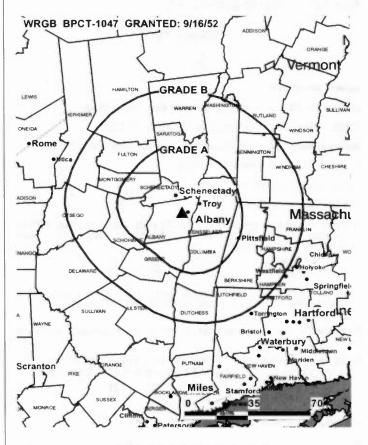
Karen Olmstead, Traffic Manager.

Matt Sames, General Sales Manager.

Bob Hewitt, National Sales Manager.

Beau Duffy, News Director.

Fred Lass, Engineering Director.



© 2005 Warren Communications News

Joe Rosemarino, Business Manager.

Rates: On request.

City of License: Schenectady. Station DMA: Albany-Schenectady-Troy, NY.

Rank: 55

	TV Households	TV Households	TV Households
Estimated Station Totals * Average Weekly Circulation (2004) Average Daily Circulation (2004)	613,050 338,963	161,170 66,697	774,220 405,660 210,346
Station DMA Total	Cable TV Households	Non-cable TV Households	Total TV Households
Estimated Station Totals * Average Weekly Circulation (2004) Average Daily Circulation (2004)	430,350 311,338	109,860 61,417	540,210 372,755 197,115
Other DMA Total	Cable	Non-cable	Total

Other DMA Total	Cable	Non-cable	Total
	TV Households	TV Households	TV Households
Estimated Station Totals * Average Weekly Circulation (2004) Average Daily Circulation (2004)	182,700 27,625	51,310 5,280	234,010 32,905 13,231

^{*}Estimated station totals are sums of the Nielsen TV and Cable TV household estimates for each county in which the station registers viewing of more than 5% as per the Nielsen Survey Methods.

WRGB-DT

Ch. 39

Network Service: CBS

Grantee: Freedom Broadcasting of New York Licensee LLC, 1400 Balltown Rd.,

Schenectady, NY 12309.

Studio: 1400 Balltown Road, Niskayana, NY 12309.

Mailing Address: 1400 Balltown Rd., Schenectady, NY 12309.

Phone: 518-346-6666. Fax: 518-346-6249.

E-mail: tlong@wrgb.com

Web Site: http://www.wrgb.com

Technical Facilities: Channel No. 39 (320-626 MHz). Authorized power: 746-kw max. visual. Antenna: 1398-ft above av. terrain, 456-ft. above ground.

Longitude

Note: Latitude and longitude coordinates shown are based on the North American Datum of 1927 (NAD 27) as currently required by the Mass Media Bureau of the FCC.

Ownership: Freedom Communications Holdings Inc.

Began Operation: Station operating under Special Temporary Authority; no on-air date

Represented (sales): TeleRep Inc.

Represented (legal): Latham & Watkins.

Personnel:

Bob Furlong, Vice President, General Manager & Program Director.

Tim Pennings, Promotion Director.

Margaret Holmes, Production Manager.

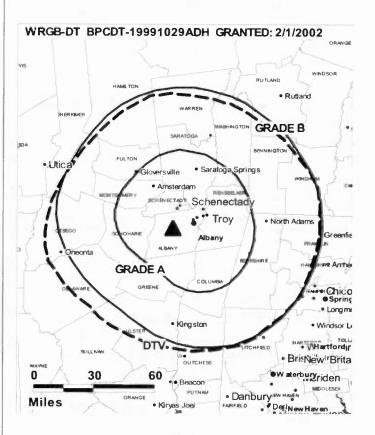
Lisa Jackson, Creative Services Manager.

Karen Olmstead, Traffic Manager.

Matt Sames, General Sales Manager.

Bob Hewitt, National Sales Manager.

Beau Duffy, News Director.



© 2005 Warren Communications News

Fred Lass, Engineering Director.

Joe Rosemarino, Business Manager.

City of License: Schenectady. Station DMA: Albany-Schenectady-Troy, NY.

Rank: 55.

Ch. 13

Network Service: NBC

Licensee: Hubbard Broadcasting Inc., 3415 University Ave., St. Paul, MN 55114.

Studio: 15 N. Pearl St., Albany, NY 12204. Mailing Address: Box 4035, Albany, NY 12204, Phone: 518-436-4791. Fax: 518-436-8524

E-mail: comments@wnyt.com Web Site: http://www.wnyt.com/

Technical Facilities: Channel No. 13 (210-216 MHz). Authorized power: 174-kw visual, 20.3-kw aural. Antenna: 1170-ft above av. terrain, 738-ft. above ground,

1688-ft. above sea level.

Latitude Longitude

08"

Transmitter: Bald Mountain, Brunswick,

FCC Digital File Number: BPCDT-20010328AAX. (pending)

Note: Latitude and longitude coordinates shown are based on the North American Datum of 1927 (NAD 27) as currently required by the Mass Media Bureau of the FCC.

Multichannel TV Sound: Stereo and separate audio program.

Satellite Earth Stations: Transmitter Harris; RCA, 3.6-meter Ku-band; Harris, 6.1meter Ku-band; Scientific-Atlanta, 7-meter C-band; Scientific-Atlanta, M/A-Com, Harris receivers

SNG Mobile Dish: BAF 450B, 2.4-meter Ku-band.

News Services: NBC News Channel, Conus, CNN Newsource, AP.

Ownership: Hubbard Broadcasting Inc. (Group Owner)

Began Operation: February 19, 1954. Left air January 31, 1955. Resumed operation June 15, 1956, Stanley Warner Corp. having acquired 100% control by buying out Col. Harry Wilder group (Television Digest, Vol. 12:24). Transfer of control to Glen Alden Corp. approved by FCC December 22, 1967. Purchased by Sonderling Broadcasting Corp. January 1, 1969. Merger of Sonderling into Viacom approved by FCC November 6, 1979 (Vol. 18:12, 25, 41; 19:46). Sale to HubbardBroadcasting Inc. by Viacom approved by FCC September 19, 1996 (Vol. 36:35).

Represented (sales): Petry Television Inc.

Personnel:

Stephen P. Baboulis, General Manager

Tony McManus, Sales Director.

George DeGonzague, Local Sales Manager.

Debbie Reynolds, National Sales Manager.

S. Paul Conti Jr., News Director.

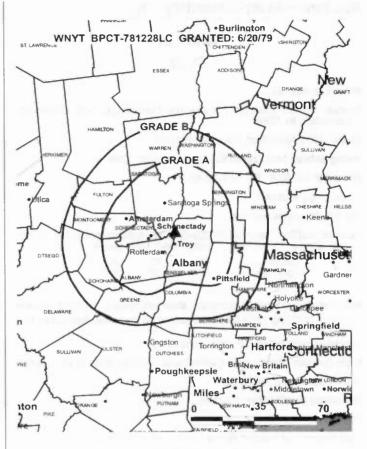
Richard E. Klein, Chief Engineer.

Tom Blau, Accounting Manager

Maryann Ryan, Special Promotions & Program Director.

Steve Robbins, Production Director.

Rob Madeo. Creative Services Director.



© 2005 Warren Communications News

Stacy Nguyen, Traffic Manager

Rates: On request.

City of License: Albany. Station DMA: Albany-Schenectady-Troy, NY. Rank: 55

GrandTotal	Cable	Non-cable	Total
	TV Households	TV Households	TV Households
Estimated Station Totals * Average Weekly Circulation (2004) Average Dally Circulation (2004)	484,730 328,197	136,220 60,632	620,950 388,829 223,593
Station DMA Total	Cable	Non-cable	Total
	TV Households	TV Households	TV Households
Estimated Station Totals * Average Weekly Circulation (2004) Average Dally Circulation (2004)	430,350 324,989	109,860 59,031	540,210 384,020 221,902
Other DMA Total	Cable	Non-cable	Total
	TV Households	TV Households	TV Households
Estimated Station Totals * Average Weekly Circulation (2004) Average Daily Circulation (2004)	54,380 3,208	26,360 1,601	80,740 4,809 1,691

^{*}Estirnated station totals are sums of the Nielsen TV and Cable TV household estimates for each county in which the station registers viewing of more than 5% as per the Nielsen Survey Methods

WNYT-DT

Ch. 12

Network Service: NBC.

Licensee: Hubbard Broadcasting Inc., 3415 University Ave., St. Paul, MN 55114.

Studio: 15 N. Pearl St., Albany, NY 12204 Mailing Address: Box 4035, Albany, NY 12204. Phone: 518-436-4791. Fax: 518-436-8524.

E-mail: comments@wnyt.com Web Site: http://www.wnyt.com

Technical Facilities: Channel No. 12 (204-210 MHz). Authorized power: 9.1-kw visual. Antenna: 1430-ft above av. terraln, 489-ft. above ground, 2270-ft. above sea

level

Latitude Longitude

Note: Latitude and longitude coordinates shown are based on the North American Datum of 1927 (NAD 27) as currently required by the Mass Media Bureau of the FCC.

Ownership: Hubbard Broadcasting Inc. (Group Owner) Began Operation: Station operating; no on-air date

Represented (sales): Petry Television Inc.

Personnel:

Stephen P. Baboulis, General Manager.

Tony McManus, Sales Director.

George DeGonzague, Local Sales Manager.

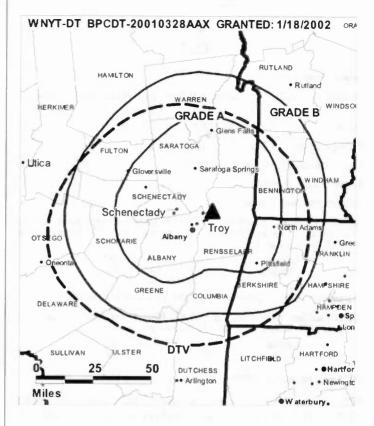
Debbie Reynolds, National Sales Manager.

S. Paul Conti, Jr., News Director.

Richard E. Klein, Chief Engineer.

Tom Blau, Accounting Manager.

Maryann Ryan, Special Promotion and Program Director.



© 2005 Warren Communications News

Steve Robbins, Production Director.

Rob Madeo. Creative Services Director.

Stacy Nguyen, Traffic Manager.

City of License: Albany. Station DMA: Albany-Schenectady-Troy, NY. Rank: 55.

WYPX Ch. 55

Network Service: PAX.

Licensee: Paxson Albany License Inc., 601 Clearwater Park Rd., West Palm Beach, FL 33401

Studio: 15 N. Pearl St., Albany, NY 12204.

Mailing Address: 15 N. Pearl St., Albany, NY 12204.

Phone: 518-436-4264. Fax: 518-436-1019.

E-mail: cushkow@wnyt.com Web Site: http://www.pax.net

Technical Facilities: Channel No. 55 (716-722 MHz). Authorized power: 5000-kw max. visual, 500-kw aural. Antenna: 731-ft above av. terrain, 720-ft. above ground, 1472-ft. above sea level.

Latitude Longitude

Transmitter: 0.1-mi. N of Montgomery County line, 0.4-mi. E of Hwy. 30, Perth.

Digital Facilities: Channel No. 50 (686-692 MHz). Power: 450-kw max. visual. Antenna: 679-ft above av. terrain, 675-ft. above ground.

> Latitude Longitude

42° 74°

FCC Digital File Number: BPCDT-19990924AAR. Granted: March 02, 2001.

Note: Latitude and longitude coordinates shown are based on the North American Datum of 1927 (NAD 27) as currently required by the Mass Media Bureau of the FCC.

Satellite Earth Station: Transmitter TTC; Paraclipse, 3.5-meter; M/A-Com receivers

Ownership: Paxson Communications Corp. (Group Owner).

Began Operation: December 14, 1987.

Personnel:

Charmaine Ushkow, General Manager.

Laura Dubossarsky, Business Manager.

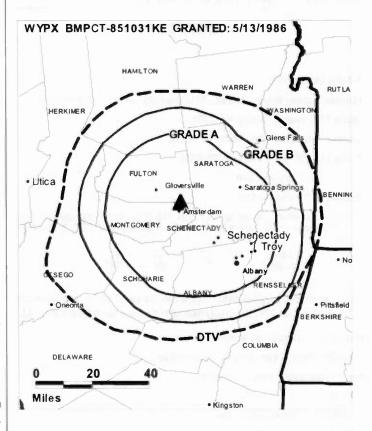
Claude Pine, Chief Engineer.

Renee Osterlitz, Traffic Manager.

Tony McManus, General Sales Manager.

Rates: On request.

City of License: Amsterdam. Station DMA: Albany-Schenectady-Troy, NY. Rank: 55.



© 2005 Warren Communications News

Circulation © 2004 Nielsen, Coverage based on Nielsen study

GrandTotal	Cable	Non-cable	Total
	TV Households	TV Households	TV Households
Estimated Station Totals * Average Weekly Circulation (2004) Average Daily Circulation (2004)	401,710 39,175	9,060 1,756	410,770 40,931 9,898

Station DMA Total	Cable	Non-cable	Total
	TV Households	TV Households	TV Households
Estimated Station Totals * Average Weekly Circulation (2004) Average Daily Circulation (2004)	401,710 39,175	9,060 1,756	410,770 40,931 9,898

^{*}Estimated station totals are surns of the Nielsen TV and Cable TV household estimates for each county in which the station registers viewing of more than 5% as per the Nielsen Survey Methods.

WPXJ-TV Ch. 51

Network Service: PAX.

Licensee: Paxson Buffalo License Inc., 601 Clearwater Park Rd., West Palm Beach, FL 33401.

TL 33401.

Studio: 259 Delaware Ave., Buffalo, NY 14202.

Mailing Address: 259 Delaware Ave., Buffalo, NY 14202.

Phone: 716-849-1818. Fax: 716-852-8288.

E-mail: barbaralipka@pax.net

Web Site: http://www.paxtv.com

Technical Facilities: Channel No. 51 (692-698 MHz). Authorized power: 4200-kw max. visual. Antenna: 909-ft above av. terrain, 974-ft, above ground, 1923-ft. above

sea level.

Latitude 42° 53' 42' Longitude 78° 00' 56'

Transmitter: Approx. 0.6-mi. SW of Roger & Perry Rds. intersection, N of Pavillion.

Digital Facilities: Channel No. 53 (704-710 MHz). Power: 800-kw max. vlsual. Antenna: 915-ft above av. terraln, 981-ft. above ground, 1932-ft. above sea level.

Latitude 42° 53' 42 Longitude 78° 00' 56

FCC Digital File Number: BPCDT-990326KE. (pending).

Note: Latitude and longitude coordinates shown are based on the North American Datum of 1927 (NAD 27) as currently required by the Mass Media Bureau of the FCC.

LMA: Local marketing agreement with WGRZ-TV (N), Buffalo.

Ownership: Paxson Communications Corp. (Group Owner).

Began Operation: September 1, 1998. Sale of permit from Fant Broadcasting Co. LLC to present owner approved by FCC July 15, 1997.

Represented (legal): Dow, Lohnes & Albertson PLLC.

Represented (engineering): duTreil, Lundin & Rackley Inc.

Personnel:

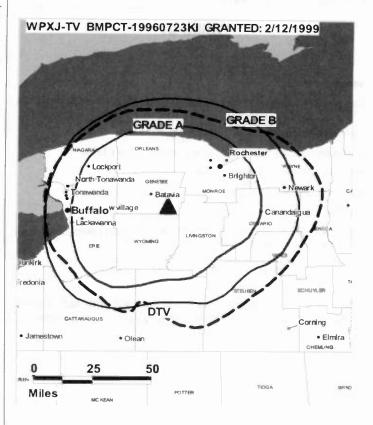
Jim Toellner, General Manager.

Don Angelo, Local Sales Manager.

Barb Lipka, Business Manager.

Lisa Stapley, Traffic Manager.

City of License: Batavia, Station DMA: Buffalo, NY, Rank: 46.



© 2005 Warren Communications News

GrandTotal	Cable	Non-cable	Total
	TV Households	TV Households	TV Households
Estimated Station Totals * Average Weekly Circulation (2004) Average Daily Circulation (2004)	434,750 46,072	83,890 8,238	518,640 54,310 12,705

Station OMA Total	Cable	Non-cable	Total
	TV Households	TV Households	TV Households
Estimated Station Totals * Average Weekly Circulation (2004) Average Daily Circulation (2004)	421,180 45,326	20,500 4,361	441,680 49,687 12,137

Other OMA Total	Cable	Non-cable	Total
	TV Households	TV Households	TV Households
Estimated Station Totals * Average Weekly Circulation (2004) Average Daily Circulation (2004)	13,570 746	63,390 3,877	76,960 4,623 568

^{*}Estimated station totals are sums of the Nielsen TV and Cable TV household estimates for each county in which the station registers viewing of more than 5% as per the Nielsen Survey Methods.

New York — Binghamton

WBNG-DT Ch. 7

Network Service: CBS.

Licensee: SJL Northeast License Subsidiary LLC, 633 Picacho Lane, Montecito, CA

93108.

Studio: 560 Columbia Dr., Suite 1, Johnson City, NY 13790.

Mailing Address: 560 Columbia Dr., Suite 1, Johnson City, NY 13790.

Phone: 607-729-8812. Fax: 607-797-6211.

E-mail: jmcnamara@wbngtv.com Web Site: http://www.wbng.com

Technical Facilities: Channel No. 7 (174-180 MHz). Authorized power: 25-kw visual.

Antenna: 1211-ft above av. terrain, 751-ft. above ground.

Latitude Longitude 42°

03,

i

Note: Latitude and longitude coordinates shown are based on the North American Datum of 1927 (NAD 27) as currently required by the Mass Media Bureau of the FCC.

Ownership: SJL Communications LP (Group Owner).

Began Operation: September 9, 2003.

Represented (sales): TeleRep Inc.

Personnel:

Joseph McNamara, General Manager.

Bob Krummenacher, Local Sales Manager.

Denise Edmister, National Sales Manager.

Greg Catlin, News Director.

Michael Calkins, Chief Engineer.

Richard Steika, Business Manager.

Kate Garger, Program Director.

Aki Peterson, Creative Services Director & Production Manager.

Janet Heatherman, Traffic Manager.

City of License: Binghamton. Station DMA: Binghamton, NY. Rank: 154.

WBNG-TV Ch. 12

Network Service: CBS.

Licensee: SJL Northeast License Subsidiary, 633 Picacho Lane, Montecito, CA 93108.

Studio: 560 Columbia Dr., Suite 1, Johnson City, NY 13790.

Mailing Address: 560 Columbia Dr., Suite 1, Johnson City, NY 13790.

Phone: 607-729-8812. Fax: 607-797-6211.

E-mail: jmcnamara@wbngtv.com Web Site: http://www.wbng.com

Technical Facilities: Channel No. 12 (204-210 MHz). Authorized power: 168-kw visual, 18-kw aural. Antenna: 1210-ft above av. terrain, 789-ft. above ground,

2554-ft. above sea level.

Latitude 42° 03' 33' Longltude 75° 57' 06'

Transmitter: Ingraham Hill Rd.

Digital Facilities: Channel No. 7 (174-180 MHz). Power: 25-kw visual. Antenna: 1211-ft above av. terrain, 751-ft. above ground.

Latituda 420

Latitude 42° 03' 31 Longitude 75° 57' 06

FCC Digital File Number: BPCDT-19991029AFF. (pending).

Note: Latitude and longitude coordinates shown are based on the North American Datum of 1927 (NAD 27) as currently required by the Mass Media Bureau of the FCC.

Satellite Earth Stations: Transmitter Harris; AFC, 3,7-meter Ku-band; Scientific-Atlanta, 4.5-meter C-band; Scientific-Atlanta, 7-meter C-band; Scientific-Atlanta, M/A-Com receivers.

News Services: CNN Newsource, CBS Newspath, AP.

Ownership: SJL Communications LP (Group Owner).

Began Operation: December 1, 1949. Sale to present owner by Gateway Communications Inc. approved by FCC October 27, 2000. Sale to Gateway Communications Inc. by Triangle Publications approved by FCC September 20, 1972 (Television Digest, Vol. 11:50; 12:39). Previous sale to Triangle by John C. Clark interests approved by FCC May 4, 1955 (Vol. 11:11, 19).

Represented (sales): TeleRep Inc.

Represented (engineering): Bryan Cave LLP.

Personnel:

Joseph McNamara, General Manager.

Bob Krummenacker, Local Sales Manager.

Penise Edmister, National Sales Manager.

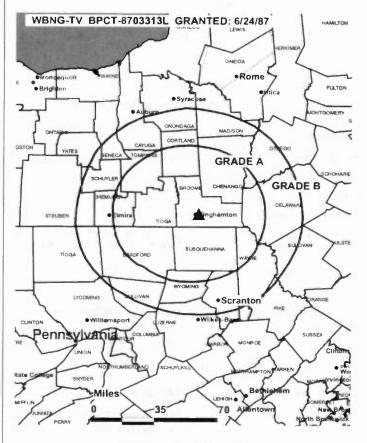
eg Catlin, News Director.

ael Calkins, Chief Engineer.

ard Steika, Business Manager.

Garger, Program Director

'eterson, Creative Services Director & Production Manager.



© 2005 Warren Communications News

Janet Heatherman, Traffic Manager

Highest 30 Sec. Rate: \$3500

City of License: Binghamton. Station DMA: Binghamton, NY. Rank: 154.

GrandTotal	Cable	Non-cable	Total
	TV Households	TV Households	TV Households
Estimated Station Totals * Average Weekly Circulation (2004) Average Dally Circulation (2004)	280,230 157,788	104,120 26,036	384,350 183,824 104,846

Station DMA Total	Cable	Non-cable	Total
	TV Households	TV Households	TV Households
Estimated Station Totals * Average Weekly Circulation (2004) Average Daily Circulation (2004)	104,350 84,249	34,840 15,299	139,190 99,548 65,337

Other DMA Total	Cable	Non-cable	Total
	TV Households	TV Households	TV Households
Estimated Station Totals * Average Weekly Circulation (2004) Average Dally Circulation (2004)	175,880 73,539	69,280 10,737	245,160 84,276 39,509

^{*}Estimated station totals are sums of the Nielsen TV and Cable TV household estimates for each county in which the station registers viewing of more than 5% as per the Nielsen Survey Methods.

WICZ-TV Ch. 40

Network Service: FOX.

Licensee: Stainless Broadcasting LP, 2193 Association Dr., Suite 300, Okemos, MI 48864

Studio: 4600 Vestal Pkwy. E, Vestal, NY 13850.

Mailing Address: 4600 Vestal Pkwy. E., Vestal, NY 13850.

Phone: 607-770-4040. Fax: 607-798-7950.

E-mail: fox40@wicz.com

Web Site: http://www.wicz.com/

Technical Facilities: Channel No. 40 (626-632 MHz). Authorized power: 468.3-kw max. vlsual, 37-kw aural. Antenna: 1230-ft above av. terraln, 930-ft. above ground, 2555-ft. above sea level.

Latitude 42° 03' 22" Longitude 75° 56' 39"

Transmitter: Ingraham Hill Rd., approx. 4.5-ml. SW of center of Binghamton.

Digital Facilities: Channel No. 8 (180-186 MHz), Power: 15-kw visual. Antenna: 1217-ft above av. terrain, 886-ft. above ground.

Latitude 42° 03' 22" Longitude 75° 56' 39"

FCC Digital File Number: BPCDT-19991021AAQ. Granted: January 16, 2001

Note: Latitude and longitude coordinates shown are based on the North American Datum of 1927 (NAD 27) as currently required by the Mass Media Bureau of the FCC.

Multichannel TV Sound: Stereo only

Satellite Earth Station: Transmitter Acrodyne; Scientific-Atlanta, 4.6-meter; Scientific-Atlanta, Harris receivers.

Ownership: Northwest Broadcasting LP (Group Owner).

Began Operation: November 1, 1957. Sale to present owner by Stainless Enterprises of Pennsylvania approved by FCC July 15, 1997. Sale to Stainless Enterprises of Pennsylvania by Binghamton Press (Gannett) approved by FCC February 22, 1971 (Television Digest, Vol. 10:31).

Represented (sales): Continental Television Sales.

Represented (legal): Leventhal, Senter & Lerman PLLC.

Personnel:

Shelley Ege, President.

John Leet, General Manager.

Kent Garret, Station & News Director.

Wayne Gordon, General Sales Manager.

Tony McMahon, National Sales Manager.

Steve Miller, Chief Engineer.

Susan Graves, Business Manager.

Vernon Rowlands, Program & Promotion Director.



© 2005 Warren Communications News

Marianne McGoff, Traffic Manager.

Highest 30 Sec. Rate: \$1500.

City of License: Binghamton. Station DMA: Binghamton, NY. Rank: 154.

GrandTotal	Cable	Non-cable	Total
	TV Households	TV Households	TV Households
Estimated Station Totals * Average Weekly Circulation (2004) Average Daily Circulation (2004)	166,710 67,693	52,200 8,389	218,910 76,082 25,635

Station DMA Total	Cable	Non-cable	Total
	TV Households	TV Households	TV Households
Estimated Statlon Totals * Average Weekly Circulation (2004) Average Daily Circulation (2004)	104,350 54,141	26,720 6,230	131,070 60,371 21,476

Other DMA Total	Cable	Non-cable	Total
	TV Households	TV Households	TV Househ
Estimated Station Totals * Average Weekly Circulation (2004)	62,360	25,480	87,8
	13,552	2,159	15,7
Average Daily Circulation (2004)			4,

^{*}Estimated station totals are sums of the Nielsen TV and Cable TV household estimates for each county if the station registers viewing of more than 5% as per the Nielsen Survey Methods.

WPXJ-TV Ch. 51

Network Service: PAX.

Licensee: Paxson Buffalo License Inc., 601 Clearwater Park Rd., West Palm Beach, FL 33401.

Studio: 259 Delaware Ave., Buffalo, NY 14202.

Mailing Address: 259 Delaware Ave., Buffalo, NY 14202.

Phone: 716-849-1818. Fax: 716-852-8288.

E-mail: barbaralipka@pax.net

Web Site: http://www.paxtv.com

Technical Facilities: Channel No. 51 (692-698 MHz), Authorized power: 4200-kw max. visual. Antenna: 909-ft above av. terrain, 974-ft. above ground, 1923-ft. above

sea level.

Latitude 42° 53' 42" Longitude 78° 00' 56"

Transmitter: Approx. 0.6-mi. SW of Roger & Perry Rds. intersection, N of Pavillion.

Digital Facilities: Channel No. 53 (704-710 MHz). Power: 800-kw max. visual. Antenna: 915-ft above av. terrain, 981-ft. above ground, 1932-ft. above sea level.

Latitude Longitude ° 53'

42" 56"

FCC Digital File Number: BPCDT-990326KE. (pending).

Note: Latitude and longitude coordinates shown are based on the North American Datum of 1927 (NAD 27) as currently required by the Mass Media Bureau of the FCC.

LMA: Local marketing agreement with WGRZ-TV (N), Buffalo.

Ownership: Paxson Communications Corp. (Group Owner).

Began Operation: September 1, 1998. Sale of permit from Fant Broadcasting Co. LLC to present owner approved by FCC July 15, 1997.

Represented (legal): Dow, Lohnes & Albertson PLLC.

Represented (engineering): duTrell, Lundin & Rackley Inc.

Personnel:

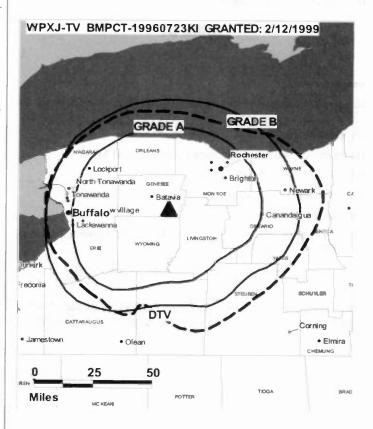
Jim Toeliner, General Manager.

Don Angelo, Local Sales Manager.

Barb Lipka, Business Manager.

Lisa Stapley, Traffic Manager.

City of License: Batavia. Station DMA: Buffalo, NY. Rank: 46.



© 2005 Warren Communications News

GrandTotal	Cable	Non-cable	Total
	TV Households	TV Households	TV Households
Estimated Station Totals * Average Weekly Circulation (2004) Average Daily Circulation (2004)	434,750 46,072	83,890 8,238	518,640 54,310 12,705

Station DMA Total	Cable TV Households	Non-cable TV Households	Total TV Households
Estimated Station Totals * Average Weekly Circulation (2004) Average Dally Circulation (2004)	421,180 45,326	20,500 4,361	441,680 49,687 12,137

Other DMA Total	Cable	Non-cable	Total
	TV Households	TV Households	TV Households
Estimated Station Totals * Average Weekly Circulation (2004) Average Daily Circulation (2004)	13,570 746	63,390 3,877	76,960 4,623 568

^{*}Estimated station totals are sums of the Nielsen TV and Cable TV household estimates for each county in which the station registers viewing of more than 5% as per the Nielsen Survey Methods.

New York — Binghamton

WBNG-DT Ch. 7

Network Service: CBS.

Licensee: SJL Northeast License Subsidiary LLC, 633 Picacho Lane, Montecito, CA

93108

Studio: 560 Columbia Dr., Suite 1, Johnson City, NY 13790.

Mailing Address: 560 Columbia Dr., Suite 1, Johnson City, NY 13790.

Phone: 607-729-8812. Fax: 607-797-6211.

E-mail: jmcnamara@wbngtv.com Web Site: http://www.wbng.com

Technical Facilities: Channel No. 7 (174-180 MHz). Authorized power: 25-kw visual.

Antenna: 1211-ft above av. terrain, 751-ft. above ground.

Latitude Longitude 42° 75° 03'

3' 31" 7' 06"

Note: Latitude and longitude coordinates shown are based on the North American Datum of 1927 (NAD 27) as currently required by the Mass Medla Bureau of the FCC.

Dwnership: SJL Communications LP (Group Owner).

Began Operation: September 9, 2003.

Represented (sales): TeleRep Inc.

Personnel:

Joseph McNamara, General Manager.

Bob Krummenacher, Local Sales Manager.

Denise Edmister, National Sales Manager.

Greg Catlin, News Director.

Michael Calkins, Chief Engineer.

Richard Steika, Business Manager.

Kate Garger, Program Director.

Aki Peterson, Creative Services Director & Production Manager.

Janet Heatherman, Traffic Manager.

City of License: Binghamton. Station DMA: Binghamton, NY. Rank: 154.

WBNG-TV Ch. 12

Network Service: CBS

Licensee: SJL Northeast License Subsidiary, 633 Picacho Lane, Montecito, CA 93108

Studio: 560 Columbia Dr, Suite 1, Johnson City, NY 13790

Mailing Address: 560 Columbia Dr., Suite 1, Johnson City, NY 13790.

Phone: 607-729-8812. Fax: 607-797-6211.

E-mail: jmcnamara@wbngtv.com Web Site: http://www.wbng.com

Technical Facilities: Channel No. 12 (204-210 MHz). Authorized power: 168-kw visual, 18-kw aural. Antenna: 1210-ft above av. terrain, 789-ft. above ground,

2554-ft. above sea level.

Latitude Longitude

Transmitter: Ingraham Hill Rd.

Digital Facilities: Channel No. 7 (174-180 MHz). Power: 25-kw visual. Antenna. 1211-ft above av. terrain, 751-ft. above ground.

Latitude Longitude

75°

FCC Digital File Number: BPCDT-19991029AFF. (pending)

Note: Latitude and longitude coordinates shown are based on the North American Datum of 1927 (NAD 27) as currently required by the Mass Media Bureau of the FCC.

Satellite Earth Stations: Transmitter Harris; AFC, 3.7-meter Ku-band; Scientific-Atlanta, 4.5-meter C-band; Scientific-Atlanta, 7-meter C-band; Scientific-Atlanta, M/A-Com receivers.

News Services: CNN Newsource, CBS Newspath, AP.

Ownership: SJL Communications LP (Group Owner)

Began Operation: December 1, 1949. Sale to present owner by Gateway Communications Inc. approved by FCC October 27, 2000. Sale to Gateway Communications Inc. by Triangle Publications approved by FCC September 20, 1972 (Television Digest, Vol. 11:50; 12:39). Previous sale to Triangle by John C. Clark interests approved by FCC May 4, 1955 (Vol. 11:11, 19).

Represented (sales): TeleRep Inc.

Represented (engineering): Bryan Cave LLP.

Personnel:

Joseph McNamara, General Manager.

Bob Krummenacker, Local Sales Manager.

Penise Edmister, National Sales Manager.

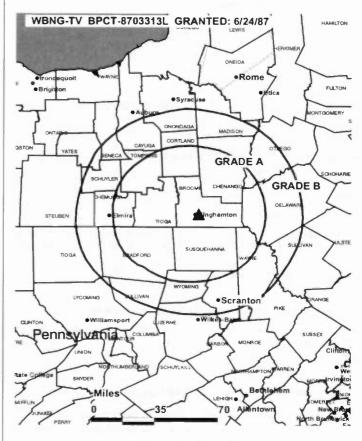
Grag Catlin, News Director.

Michael Calkins, Chief Engineer.

Richard Steika, Business Manager.

Kate Garger, Program Director.

Aki Peterson, Creative Services Director & Production Manager.



© 2005 Warren Communications News

Janet Heatherman, Traffic Manager.

Highest 30 Sec. Rate: \$3500.

Average Daily Circulation (2004)

City of License: Binghamton. Station DMA: Binghamton, NY. Rank: 154.

Circulation © 2004 Nielsen, Coverage based on Nielsen study

GrandTotal	Cable	Non-cable	Total
	TV Households	TV Households	TV Households
Estimated Station Totals * Average Weekly Circulation (2004) Average Daily Circulation (2004)	280,230 157,788	104,120 26,036	384,350 183,824 104,846
Station DMA Total	Cable	Non-cable	Total
	TV Households	TV Households	TV Households
Estimated Station Totals * Average Weekly Circulation (2004) Average Daily Circulation (2004)	104,350 84,249	34,840 15,299	139,190 99,548 65,337
Other DMA Total	Cable	Non-cable	Total
	TV Households	TV Households	TV Households
Estimated Station Totals * Average Weekly Circulation (2004)	175,880	69,280	245,160
	73,539	10,737	84,276

^{*}Estimated station totals are sums of the Nielsen TV and Cable TV household estimates for each county in which the station registers viewing of more than 5% as per the Nielsen Survey Methods.

39,509

WICZ-TV Ch. 40

Network Service: FOX.

Licensee: Stainless Broadcasting LP, 2193 Association Dr., Suite 300, Okemos, MI 48864.

Studio: 4600 Vestal Pkwy. E, Vestal, NY 13850.

Mailing Address: 4600 Vestal Pkwy. E., Vestal, NY 13850.

Phone: 607-770-4040. Fax: 607-798-7950.

E-mail: fox40@wicz.com

Web Site: http://www.wicz.com/

Technical Facilities: Channel No. 40 (626-632 MHz). Authorized power: 468.3-kw max. visual, 37-kw aural. Antenna: 1230-ft above av. terraln, 930-ft. above ground, 2555-ft. above sea level.

Latitude 42° 03' 22' Longitude 75° 56' 39'

Transmitter: Ingraham Hill Rd., approx. 4.5-mi. SW of center of Binghamton.

Digital Facilities: Channel No. 8 (180-186 MHz). Power: 15-kw visual. Antenna: 1217-ft above av. terrain, 886-ft. above ground.

Latitude 42° 03' 22" Longitude 75° 56' 39"

FCC Digital File Number: BPCDT-19991021AAQ. Granted: January 16, 2001.

Note: Latitude and longitude coordinates shown are based on the North American Datum of 1927 (NAD 27) as currently required by the Mass Media Bureau of the FCC.

Multichannel TV Sound: Stereo only.

Satellite Earth Statlon: Transmitter Acrodyne; Scientific-Atlanta, 4.6-meter; Scientific-Atlanta, Harris receivers.

Ownership: Northwest Broadcasting LP (Group Owner).

Began Operation: November 1, 1957. Sale to present owner by Stainless Enterprises of Pennsylvania approved by FCC July 15, 1997. Sale to Stainless Enterprises of Pennsylvania by Binghamton Press (Gannett) approved by FCC February 22, 1971 (Television Digest, Vol. 10:31).

Represented (sales): Continental Television Sales.

Represented (legal): Leventhal, Senter & Lerman PLLC.

Personnel:

Shelley Ege, President.

John Leet, General Manager.

Kent Garret, Station & News Director.

Wayne Gordon, General Sales Manager.

Tony McMahon, National Sales Manager

Steve Miller, Chief Engineer.

Susan Graves, Business Manager.

Vernon Rowlands, Program & Promotion Director.



© 2005 Warren Communications News

Marianne McGoff, Traffic Manager

Highest 30 Sec. Rate: \$1500.

Estimated Station Totals *

Average Weekly Circulation (2004)

Average Daily Circulation (2004)

City of License: Binghamton. Station DMA: Binghamton, NY. Rank: 154.

Circulation © 2004 Nielsen. Coverage based on Nielsen study.

GrandTotal	Cable	Non-cable	Total
	TV Households	TV Households	TV Households
Estimated Statlon Totals * Average Weekly Circulation (2004) Average Daily Circulation (2004)	166,710 67,693	52,200 8,389	218,910 76,082 25,635
Station DMA Total	Cable	Non-cable	Total
	TV Households	TV Households	TV Households
Estimated Station Totals * Average Weekly Circulation (2004) Average Daily Circulation (2004)	104,350 54,141	26,720 6,230	131,070 60,371 21,476
Other DMA Total	Cable	Non-cable	Total r
	TV Households	TV Households	TV Households

^{*}Estimated station totals are sums of the Nielsen TV and Cable TV household estimates for each county is which the station registers viewing of more than 5% as per the Nielsen Survey Methods.

62,360

13,552

25,480

2,159

87,840

15,711

4.159

WIVT Ch. 34

Network Service: ABC

Licensee: Central NY News Inc., 1155 Connecticut Ave. NW, c/o Rubin, Winston, Suite 600, Washington, DC 20036.

Studio: 203 Ingraham Hill Rd., Binghamton, NY 13903.

Mailing Address: 203 Ingraham Hill Rd., Binghamton, NY 13903.

Phone: 607-723-7464. Fax: 607-723-1034. E-mail: newschannel34@newschannel34.com

Web Site: http://www.newschannel34.com

Technical Facilities: Channel No. 34 (590-596 MHz). Authorized power: 2820-kw max. visual. Antenna: 928-ft above av. terrain, 528-ft. above ground, 2218-ft. above sea level.

> Latitude 031 39" Longitude 36

Digital Facilities: Channel No. 4 (66-72 MHz). Power: 1.5-kw visual, aural. Antenna: 863-ft above av. terrain, 486-ft. above ground, 2155-ft. above sea level.

> Latitude Longitude

FCC Digital File Number: BPCDT-19991101AGJ. Granted: December 03, 2003.

Note: Latitude and longitude coordinates shown are based on the North American Datum of 1927 (NAD 27) as currently required by the Mass Media Bureau of the FCC.

Satellite Earth Stations: Transmitter Comark; RCA, 3-meter Ku-band; Harris, 3-meter Ku-band; Scientific-Atlanta, 4-meter C-band; Comtech, 4-meter C band; Andrew, 4.5-meter C-band; Scientific-Atlanta, Microwave Assoc., Drake, Avantek receivers

News Service: AP

LMA: Local marketing agreement with WETM-TV (N), Elmira-Coming.

Ownership: Clear Channel Communications Inc. (Group Owner).

Began Operation: November 24, 1962. Transfer of control to Arthur, Hessen and Lazare by Alfred E. Anscomb (53.13%) and James E. Greeley (10.4%) approved by FCC August 17, 1966 (Television Digest, Vol. 6:34). Sale to Pinnacle Communications Inc. approved by FCC August 7, 1978. Sale to Citadel Communications approved by FCC August 6, 1986. Sale to US Broadcast Group approved by FCC January 23, 1996 (Vol. 35:35). Sale to The Ackerley Group by US Broadcast Group approved by FCC July 29, 1998. In stock swap, Clear Channel Broadcasting Inc. acquired The Ackerley Group. FCC approved deal May 29, 2002 (Vol. 41:42, 42:22).

Represented (sales): Blair Television.

Represented (legal): Rubin, Winston, Diercks, Harris & Cooke LLP.

Personnel:

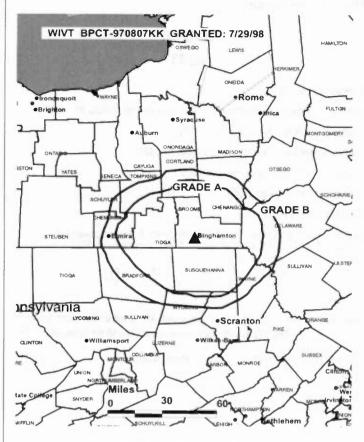
John Birchall, Vice President & General Manager.

Lisa Lovell-Avers, News Director.

John King, Chief Engineer.

Jim LaVasser, Promotion & Program Director.

Kelly Webb, Traffic Manager.



© 2005 Warren Communications News

Highest 30 Sec. Rate: \$1750.

City of License: Blinghamton, Station DMA: Binghamton, NY, Rank: 154.

Circulation © 2004 Nielsen. Coverage based on Nielsen study

GrandTotal	Cable	Non-cable	Totał
	TV Households	TV Households	TV Households
Estimated Station Totals * Average Weekly Circulation (2004) Average Daily Circulation (2004)	143,620 64,177	49,400 7,575	193,020 71,752 29,852
Station OMA Total	Cable	Non-cable	Total
	TV Households	TV Households	TV Households
Estimated Station Totals * Average Weekly Circulation (2004) Average Daily Circulation (2004)	104,350 58,077	26,720 6,082	131,070 64,159 26,882
Other DMA Total	Cable	Non-cable	Total
	TV Households	TV Households	TV Households
Estimated Station Totals * Average Weekly Circulation (2004) Average Daily Circulation (2004)	39,270 6,100	22,680 1,493	61,950 7,593 2,970

^{*}Estimated station totals are sums of the Nielsen TV and Cable TV household estimates for each county in which the station registers viewing of more than 5% as per the Nielsen Survey Methods,

WGRZ-DT

Ch. 33

Network Service: NBC.

Grantee: Multimedia Entertainment Inc., 259 Delaware Ave., Buffalo, NY 14202.

Studio: 259 Delaware Ave, Buffalo, NY 14202.

Mailing Address: 259 Delaware Ave., Buffalo, NY 14202.

Phone: 716-849-2222. Fax: 716-849-7600.

E-mail: webmaster@wgrz.com Web Site: http://www.wgrz.com

Technical Facilities: Channel No. 33 (584-590 MHz). Authorized power: 480-kw max. visual. Antenna: 968-ft above av. terrain, 874-ft. above ground, 2227-ft. above sea

level.

Latitude 42° 43' 07' Longitude 78° 33' 47'

Note: Latitude and longitude coordinates shown are based on the North American Datum of 1927 (NAD 27) as currently required by the Mass Media Bureau of the FCC.

Ownership: Gannett Broadcasting Group (Group Owner).

Began Operation: August 1, 2002. High Definition. Operating under Special Temporary Authority at 240-kw max. visual.

Represented (sales): Blair Television.

Personnel:

Joe Toellner, President & General Manager.

Bill Shepard, General Sales Manager.

Don Angelo, Local Sales Manager.

David Luka, National Sales Manager.

Ellen Crooke, News Director.

Boomer Connell, Production Manager & Chief Engineer.

Patty Krzeminiski, Business Manager.

Paulette Harris, Program Administrator.

Alisse Sikes, Marketing Director.

Michael Morano, Research Director.

Marilyn Peranova, Traffic Manager.

City of License: Buffalo. Station DMA: Buffalo, NY. Rank: 46.

WGRZ-TV Ch. 2

Network Service: NBC

Licensee: Multimedia Entertainment Inc., 1100 Wilson Blvd., Arlington, VA 22234.

Studio: 259 Delaware Ave., Buffalo, NY 14202.

Mailing Address: 259 Delaware Ave., Buffalo, NY 14202.

Phone: 716-849-2222. Fax: 716-849-7600.

E-mail: webmaster@wgrz.com Web Site: http://www.wgrz.com

Technical Facilities: Channel No. 2 (54-60 MHz). Authorized power: 100-kw visual, 20-kw aural. Antenna: 1314-ft above av. terrain, 958-ft. above ground, 2310-ft. above sea level.

> Latitude 431 06 Longitude 78° 331 48"

Holds CP for change to 93.3-kw visual, 1019-ft above av. terrain, 925-ft. above ground, 2278-ft. above sea level; lat. 42° 43' 07", long. 78° 33' 48", BPCT-20020429AAI.

Digital Facilities: Channel No. 33 (584-590 MHz). Power: 480-kw max. visual. Antenna: 968-ft above av. terrain, 874-ft. above ground, 2227-ft. above sea level.

Longitude

FCC Digital File Number: BPCDT-19991020ABG. Granted: May 28, 2002.

Note: Latitude and longitude coordinates shown are based on the North American Datum of 1927 (NAD 27) as currently required by the Mass Media Bureau of the FCC.

Multichannel TV Sound: Stereo only.

Satellite Earth Stations: Transmitter Harris; Harris, 3-meter Ku-band; Harris, 6-meter Ku-band; Harris, 9-meter C-band; Harris receivers.

News Services: NBC News Channel, AP

LMA: Local marketing agreement with WPXJ (X), Batavia. Ownership: Gannett Broadcasting Group (Group Owner).

Began Operation: August 14, 1954. Sale to Taft by Transcontinent Television Corp. approved by FCC February 19, 1964 (Television Digest, Vol 3:15, 16, 31; 4:8). Sale to General Cinema Corp. by Taft Broadcasting in exchange for WCIX(TV) Ch.6, Miaml, FL approved by FCC February 24, 1983. Sale to Robert N. Smith, William S. Reyner, George D. Lilly, et al., approved by FCC July 31, 1986 (Vol. 26:13; 40). Sale to Tak Communications Inc. approved by FCC June 24, 1988 (Vol. 28:19). Sale to Michael Eskridge approved by FCC January 27, 1993. License reassigned in 1994. Sale to Argyle Television Inc. approved by FCC April 20, 1995 (Vol. 35:9, 44). Swap with WZZM-TV, Grand Rapids for Gannett Broadcasting Group's KOCO-TV, Oklahoma City & WLWT, Cincinnati approved by FCC January 27, 1997 (Vol. 36:49; 37:5, 6).

Represented (sales): Blair Television.

Represented (legal): Reed, Smith, Shaw & McClay.

Personnel:

Jim Toellner, President & General Manager.

Bill Shepard, General Sales Manager.

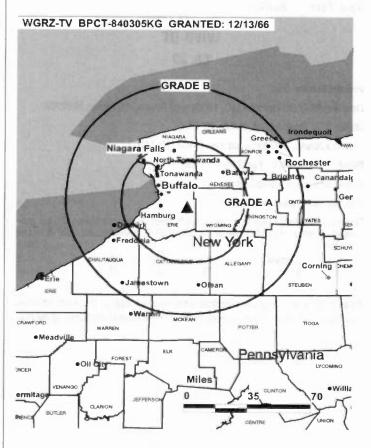
Don Angelo, Local Sales Manager.

David Luka, National Sales Manager.

Ellen Crooke, News Director.

Boomer Connell, Chief Engineering & Production Manager.

Patty Krzeminiski, Business Manager.



© 2005 Warren Communications News

Paulette Harris, Program Administrator.

Alisse Sikes, Marketing Manager,

Michael Morano, Research Director,

Marilyn Perranova, Traffic Manager

Highest 30 Sec. Rate: \$3000.

City of License: Buffalo. Station DMA: Buffalo, NY. Rank: 46.

Circulation © 2004 Nielsen. Coverage based on Nielsen study,			
GrandTotal	Cable TV Households	Non-cable TV Households	Total TV Households
Estimated Station Totals * Average Weekly Circulation (2004) Average Daily Circulation (2004)	497,910 364,922	174,920 102,563	672,830 467,485 249,804
Station DMA Total	Cable TV Households	Non-cable TV Households	Total TV Households
Estimated Station Totals * Average Weekly Circulation (2004) Average Daily Circulation (2004)	473,000 359,389	174,920 102,563	647,920 461,952 248,361
Other DMA Total	Cable TV Households	Non-cable TV Households	Total TV Households
Estimated Station Totals * Average Weekly Circulation (2004) Average Daily Circulation (2004)	24,910 5,533	0	24,910 5,533 1,443

^{*}Estimated station totals are sums of the Nielsen TV and Cable TV household estimates for each county in which the station registers viewing of more than 5% as per the Nielsen Survey Method:

WIVB-DT Ch. 39

Network Service: CBS.

Licensee: WIVB Broadcasting LLC, 4 Richmond Square, Providence, RI 02906.

Studio: 2077 Elmwood Ave, Buffalo, NY 14207.

Mailing Address: 2077 Elmwood Ave., Buffalo, NY 14207.

Phone: 716-874-4410. Fax: 716-879-4896.

E-mail: john.merrill@wivb.com Web Site: http://www.wivb.com

Technical Facilities: Channel No. 39 (320-626 MHz). Authorized power: 790-kw max. visual. Antenna: 1368-ft above av. terrain, 1027-ft. above ground, 2667-ft. above

sea level.

Latitude 42° 39' 33' Longitude 78° 37' 33'

Note: Latitude and longitude coordinates shown are based on the North American Datum of 1927 (NAD 27) as currently required by the Mass Media Bureau of the FCC.

Ownership: LIN TV Corp. (Group Owner).

Began Operation: June 9, 2002. Standard Definition.

Represented (sales): Blair Television.

Personnel:

Chris Musial, President & General Manager.

John Merrill, Engineering Director.

Nancy Kenney, Business Manager.

Diane Breen, Program Coordinator.

Daniel Myers, Marketing & Promotion Director.

Diana Threet, Traffic Manager.

Ann Minarchi, New Media Director.

Carol Wolter, Public Relations Director.

City of License: Buffalo. Station DMA: Buffalo, NY. Rank: 46.

WIVB-TV Ch. 4

Network Service: CBS.

Licensee: WIVB Broadcasting LLC, 4 Richmond Square, Providence, RI 02906.

Studio: 2077 Elmwood Ave., Buffalo, NY 14207.

Mailing Address: 2077 Elmwood Ave., Buffalo, NY 14207.

Phone: 716-874-4410. Fax: 716-879-4896.

E-mall: john.merrill@wivb.com Web Site: http://www.wivb.com

Technical Facilities: Channel No. 4 (66-72 MHz). Authorized power: 80-kw visual. Antenna: 1299-ft above av. terraln, 958-ft. above ground, 2598-ft. above sea level.

Latitude 42° 39' 33" Longltude 78° 37' 33"

Transmitter: Colden.

Digital Facilities: Channel No. 39 (320-626 MHz). Power: 790-kw max. visual. Antenna: 1368-ft above av. terrain, 1027-ft, above ground, 2667-ft. above sea level.

Latitude 42° 39' 33" Longitude 78° 37' 33"

FCC Digital File Number: BPCDT-19991025ACW. Granted: May 03, 2002.

Note: Latitude and longitude coordinates shown are based on the North American Datum of 1927 (NAD 27) as currently required by the Mass Media Bureau of the FCC.

Multichannel TV Sound: Stereo only.

Satellite Earth Stations: Transmitter RCA; Microwave General, 6-meter C-band; Microdyne, 7-meter C-band; Scientific-Atlanta, 10-meter C-band; Scientific-Atlanta, Microdyne receivers.

News Services: UPI, Sportsticker, AP. Ownership: LIN TV Corp. (Group Owner)

Began Operation: May 14, 1948. Sale to Howard Publications Inc. by Buffalo Evening News approved by FCC September 16, 1977 (Television Digest, Vol. 17:22). Sale to King World Productions approved by FCC October 13, 1988 (Vol. 28:26). Sale to present owner by FCC August 7, 1995 (Vol. 35:23). Sale of controlling interest in LIN from AT&T to Hicks, Muse, Tate & Furst approved by FCC March 2, 1998 (Vol. 37:33, 42; 38:2, 10). Sale to Chancellor Media Corp. cancelled (Vol. 38:28; 39:12).

Represented (sales): Blair Television.

Personnel:

Chris Musial, President & General Manager.

John Merrill, Engineering Director.

Nancy Kenney, Business Manager.

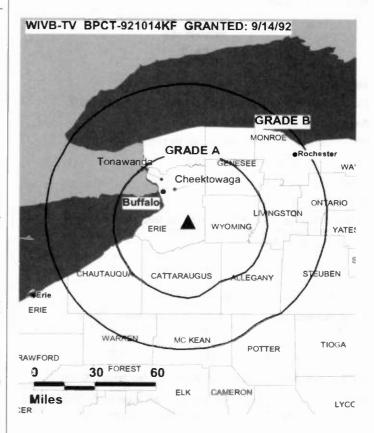
Diane Breen, Program Coordinator.

Daniel Myers, Marketing & Promotions Director.

Diana Threet, Traffic Manager,

Ann Minarchi, New Media Director.

Carrol Wolter, Public Relations Director.



© 2005 Warren Communications News

Rates: On request.

City of License: Buffalo, Station DMA; Buffalo, NY, Rank: 46.

Circulation © 2004 Nielsen. Coverage based on Nielsen study

Cable TV Households	Non-cable TV Households	Total TV Households
511,680 393,811	189,740 118,660	701,420 512,471 302,918
Cable TV Households	Non-cable TV Households	Total TV Households
473,000 384,348	174,920 117,044	647,920 501,392 298,976
Cable TV Households	Non-cable TV Households	Total TV Households
38,680 9,463	14,820 1,616	53,500 11,079 3,942
	TV Households 511,680 393,811 Cable TV Households 473,000 384,348 Cable TV Households 38,680	TV Households TV Households 511,680 189,740 393,811 118,660 Cable TV Households TV Households 473,000 174,920 384,348 117,044 Cable TV Households TV Households TV Households TV Households 38,680 14,820

^{*}Estimated station totals are sums of the Nielsen TV and Cable TV household estimates for each county in which the station registers viewing of more than 5% as per the Nielsen Survey Methods

WKBW-TV Ch. 7

Network Service: ABC.

Licensee: WKBW-TV Inc., 767 3rd Ave., 28th Floor, New York, NY 10017.

Studio: 7 Broadcast Plaza, Buffalo, NY 14202.

Mailing Address: 7 Broadcast Plaza, Buffalo, NY 14202.

Phone: 716-845-6100. Fax: 716-842-1855.

E-mail: ransomb@wkbw.com
Web Site: http://www.wkbw.com

Technical Facilitles: Channel No. 7 (174-180 MHz). Authorized power: 91.2-kw visual, 18.2-kw aural. Antenna: 1420-ft above av. terraln, 1076-ft. above ground,

2808-ft. above sea level.

Latitude 42° 38' 15" Longitude 78° 37' 12"

Transmitter: E of Center St., Colden.

Digital Facilities: Channel No. 38 (614-620 MHz). Power: 723-kw max. visual Antenna: 1421-ft above av. terrain, 1037-ft. above ground, 2772-ft. above sea level

Latitude 42° 38' 14.8 Longitude 78° 37' 11.9'

FCC Digital File Number: BPCDT-19991025ABI, Granted: January 16, 2001.

Note: Latitude and longitude coordinates shown are based on the North American Datum of 1927 (NAD 27) as currently required by the Mass Media Bureau of the FCC.

Multichannel TV Sound: Stereo only.

Satellite Earth Station: Harris, 9-meter; Harris receivers.

News Services: CNN Newsource, AP.

Dwnership: Granite Broadcasting Corp. (Group Owner).

Began Operation: November 30, 1958. Sale to present owner by Queen City III LP approved by FCC June 7, 1995 (Television Digest, Vol. 35:18). Sale to Queen City III LP by Capital Cities Communications Inc. approved by FCC November 14, 1985 (Vol. 25:30, 32).

Represented (sales): TeleRep Inc.

Personnel:

Bill Ransom, President & General Manager.

Michael R. Nurse, General Sales Manager

Marty Shimmel, Local Sales Manager.

Doug Bradley, National Sales Manager.

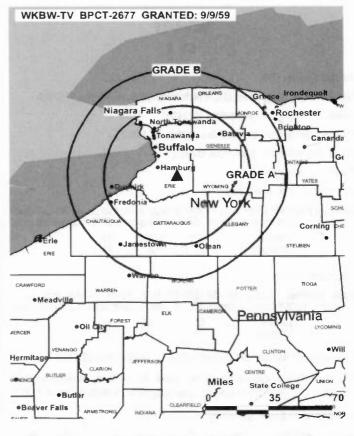
Bill Payer, News Director.

Harry Morton, Chief Engineer.

Ken Koller, Business Manager.

John DiSciullo, Program & Promotion Director.

Lauren Galletta, Research Director.



© 2005 Warren Communications News

Debbie Morrison, Traffic Manager.

Rates: On request.

City of License: Buffalo. Station DMA: Buffalo, NY. Rank: 46.

Circulation © 2004 Nielsen. Coverage based on Nielsen study.

GrandTotal	Cable	Non-cable	Total
	TV Households	TV Households	TV Households
Estimated Station Totals * Average Weekly Circulation (2004) Average Daily Circulation (2004)	511,680 358,887	180,870 106,361	692,550 465,248 244,125

Station DMA Total	Cable	Non-cable	Total
	TV Households	TV Households	TV Households
Estimated Station Totals * Average Weekly Circulation (2004) Average Daily Circulation (2004)	473,000 352,831	174,920 106,0 2 2	647,920 458,853 241,842

Other DMA Total	Cable	Non-cable	Total
	TV Households	TV Households	TV Households
Estimated Statlon Totals * Average Weekly Circulation (2004) Average Daily Circulation (2004)	38,680 6,056	5,950 339	44,630 6,395 2,283

^{*}Estimated station totals are sums of the Nielsen TV and Cable TV household estimates for each county in which the station registers viewing of more than 5% as per the Nielsen Survey Methods.

WNLO Ch. 23

Network Service: UPN.

Licensee: WIVB Broadcasting LLC, 4 Richmond Square, Suite 200, Providence, RI

02906

Studio: 2077 Elmwood Ave., Buffalo, WN 14207.

Mailing Address: 2077 Elmwood Ave., Buffalo, NY 14207.

Phone: 716-874-4410. Fax: 716-879-4896.

E-mail: john.merrill@wlvb.com Web Site: http://www.wlvb.com

Technical Facilities: Channel No. 23 (524-530 MHz). Authorized power: 955-kw max. visual, 95.7-kw aural. Antenna: 1030-ft above av. terrain, 1040-ft. above ground,

1617-ft. above sea level.

Latitude 43° 01' 48" Longitude 78° 55' 15"

Transmitter: 0.6-mi. NNE of intersection of Whitehaven & Harvey Rds., Grand Island.

Digital Facilities: Channel No. 32 (578-584 MHz). Power: 1000-kw max. visual. Antenna: 1030-ft above av. terrain, 1040-ft. above ground, 1617-ft. above sea level.

Latitude 43° 001' 48" Longitude 78° 55' 15"

FCC Digital File Number: BPEDT-2000501AHU. Granted: April 02, 2003.

Note: Latitude and longitude coordinates shown are based on the North American Datum of 1927 (NAD 27) as currently required by the Mass Media Bureau of the FCC.

Satellite Earth Station: Transmitter GE; Andrew, 10-meter C-band; Standard Communications, Scientific-Atlanta receivers.

AM Affiliate: WNED, 970 kHz.

FM Affiliate: WNED-FM, 105 kw, 94.5 MHz (No. 233), 710-ft.

News Services: UPI, AP.

Ownership: LIN TV Corp. (Group Owner).

Began Operation: May 13, 1987.

Represented (sales): Blair Television.

Represented (legal): Schwartz, Woods & Miller.

Personnel:

Chris Musial, General Manager.

Jacquie Caruoso, Local Sales Manager.

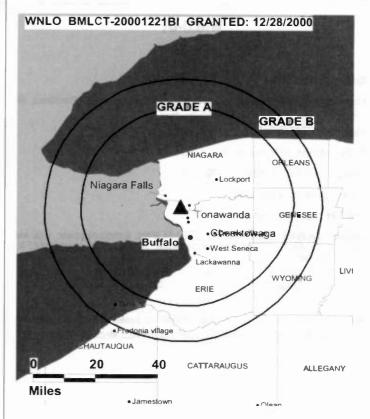
Tad O'Rourke, National Sales Manager.

John Merrill, Engineering Director.

Nancy Kenney, Business Manager.

Diane Breen, Program Coordinator.

Daniel Myers, Marketing & Promotion Director.



© 2005 Warren Communications News

Diana Threet, Traffic Manager.

Anne Minarchl, New Media Director.

Carrol Wolter, Public Relations Director.

City of License: Buffalo. Station DMA: Buffalo, NY. Rank: 46.

Circulation © 2004 Nielsen. Coverage based on Nielsen study.

GrandTotal	Cable TV Households	Non-cable TV Households	Total TV Households
Estimated Station Totals * Average Weekly Circulation (2004) Average Daily Circulation (2004)	409,920 98,169	167,800 40,777	577,720 138,946 45,119
Station OMA Total	Cable	Non-cable	Total

Station OMA Total	Cable	Non-cable	Total
	TV Households	TV Households	TV Households
Estimated Station Totals * Average Weekly Circulation (2004) Average Daily Circulation (2004)	409, 9 20 98,169	167,800 40,777	577,720 138,946 45,119

^{*}Estimated station totals are sums of the Nielsen TV and Cable TV household estimates for each county in which the station registers viewing of more than 5% as per the Nielsen Survey Methods.

WNLO-DT Ch. 32

Network Service: UPN.

Licensee: WIVB Broadcasting LLC, 4 Richmond Square, Suite 200, Providence, RI

02906.

Studio: 2077 Elmwood Ave, Buffalo, NY 14207.

Mailing Address: 2077 Elmwood Ave., Buffalo, NY 14207.

Phone: 716-874-4410. Fax: 716-879-4896.

E-mail: john.merrjll@wivb.com
Web Site: http://www.wnlo.com

Technical Facilities: Channel No. 32 (578-584 MHz). Authorized power: 1000-kw max. visual. Antenna: 1030-ft above av. terrain, 1040-ft. above ground, 1617-ft.

above sea level.

Latitude 43° 001' 48" Longitude 78° 55' 15"

Note: Latitude and longitude coordinates shown are based on the North American Datum of 1927 (NAD 27) as currently required by the Mass Media Bureau of the FCC.

Ownership: LIN TV Corp. (Group Owner).

Began Operation: April 1, 2004.

Represented (sales): Blair Television.

Personnel:

Chris Musial, General Manager.

Jacquie Caruoso, Local Sales Manager.

Tad O"Rourke, National Sales Manager.

John Merrill, Engineering Director.

Nancy Kenney, Business Manager.

Diane Breen, Program Coordinator.

Daniel G. Myers, Marketing & Promotions Director.

Diana Threet, Traffic Manager.

Ann Minarchi, New Media Director.

Carrol Wolter, Public Relations Director.

City of License: Buffalo, Station DMA: Buffalo, NY. Rank: 46.

WNYO-TV Ch. 49

Network Service: WBN.

Licensee: New York Television Inc., 10706 Beaver Dam Rd., Cockeysville, MD 21030.

Studio: 699 Hertel Ave., Suite 100, Buffalo, NY 14207-2341.

Mailing Address: 699 Hertel Ave., Suite 100, Buffalo, NY 14207-2341.

Phone: 716-875-4949. Fax: 716-875-4919.

E-mail: news@wb49.net

Web Site: http://www.wb49.net

Technical Facilities: Channel No. 49 (680-686 MHz). Authorized power: 4932-kw max. visual, 493-kw aural. Antenna: 1235-ft above av. terrain, 1049-ft. above ground, 2420-ft. above sea level.

Latitude 42° 46' 58" Longitude 78° 27' 28"

Transmitter: 2034 Folsomdale Rd., Cowlesville.

Digital Facilities: Channel No. 34 (590-596 MHz). Power: 167-kw max. visual. Antenna: 1165-ft above av. terrain, 952-ft. above ground.

Latitude 42° 46' 58 Longitude 78° 27' 28

FCC Digital File Number: BPCDT-19991027CW. (pending).

Note: Latitude and longitude coordinates shown are based on the North American Datum of 1927 (NAD 27) as currently required by the Mass Media Bureau of the FCC.

Multichannel TV Sound: Separate audio progam.

Satellite Earth Station: Transmitter PYE; United Satellite Systems, 5-meter C-

band; Scientific-Atlanta receivers.

Ownership: Sinclair Broadcast Group Inc. (Group Owner).

Began Operation: September 1, 1987.

Represented (sales): Millennium Sales & Marketing.

Personnel:

Oon Moran, Station Manager.

Nick Magnini, General & Local Sales Manager.

Brian Meaney, National Sales Manager.

Bruce Wilde, Chief Engineer.

John Glemb, Business Manager.

Mike Bice, Production & Promotion Director.

Jon May, Program Director.

Sue Woodruff, Traffic Manager.



© 2005 Warren Communications News

Diane Sancher, Human Resources Director

Rates: On request.

City of License: Buffalo. Station DMA: Buffalo, NY. Rank: 46.

Circulation © 2004 Nielsen. Coverage based on Nielsen study

GrandTotal	Cable	Non-cable	Total
	TV Households	TV Households	TV Households
Estimated Station Totals * Average Weekly Circulation (2004) Average Daily Circulation (2004)	455,570 134,270	170,470 40,002	626,040 174,272 55,733

Station OMA Total	Cable	Non-cable	Total
	TV Households	TV Households	TV Households
Estimated Station Totals * Average Weekly Circulation (2004) Average Daily Circulation (2004)	455,570 134,270	170,470 40,002	626,040 174,272 55,733

^{*}Estimated station totals are sums of the Nielsen TV and Cable TV household estimates for each county in which the station registers viewing of more than 5% as per the Nielsen Survey Methods.

WUTV

Network Service: FOX.

Licensee: WUTV Licensee LLC, 10706 Beaver Dam Rd., Cockeysville, MD 21030.

Studio: 951 Whitehaven Rd., Grand Island, NY 14072

Mailing Address: 951 Whitehaven Rd., Grand Island, NY 14072.

Phone: 716-773-7531. Fax: 716-773-5753.

Web Site: http://www.wutv.com

Technical Facilities: Channel No. 29 (560-566 MHz). Authorized power: 1250-kw max. & 1050-kw horizontal visual, 105-kw aural. Antenna: 920-ft above av. terrain, 959-ft. above ground, 1549-ft. above sea level.

Latitude 43° 01' 27" Longitude 78° 55' 40"

Holds CP for change to 3980-kw max. visual, 1079-ft above av. terrain, 591-ft. above ground, 1667-ft. above sea level; lat. 43° 01' 32", long. 78° 55' 43° , BPCT-960214KG.

Transmitter: 951 Whitehaven Rd., Grand Island.

Digital Facilities: Channel No. 14 (470-476 MHz). Power: 1000-kw max. visual. Antenna: 1079-ft above av. terrain, 1083-ft. above ground.

Latitude 43° 01' 32 Longitude 78° 55' 43

FCC Digital File Number: BPCDT-19991101ACJ. (pending)

Note: Latitude and longitude coordinates shown are based on the North American Datum of 1927 (NAD 27) as currently required by the Mass Media Bureau of the FCC.

Satellite Earth Stations: Transmitter RCA; Harris, 3-meter C-band; Microdyne, 3.7-meter Ku-band; Microdyne, 5-meter Ku-band; Microdyne, 5-meter C-band; Standard Communications receivers.

Ownership: Sinclair Broadcast Group Inc. (Group Owner).

Began Operation: December 21, 1970. Transfer to present owner by Sullivan Broadcasting Co. approved by FCC December 10, 2001 (Television Digest, Vol. 41:38). Sale to Sinclair Communications Inc. by Sullivan Broadcasting Co. was cancelled by FCC August 20, 1999 (Vol. 38:9). Sale to ABRY Communications (Sullivan Broadcasting), approved by FCC December 15, 1995 (Vol. 36:4). Sale to Act III Broadcasting by Citadel Communications approved by FCC June 13, 1990 (Vol. 29:36; 30:26). Sale to Whitehaven by Herman Pease, et al., & subsequent sale to Citadel approved by FCC August 31, 1984. Sale to Herman Pease, et al., by Ultravision Broadcasting Co. (F. R. Burczynski, et al.) approved by FCC February 10, 1978 (Vol. 17:31).

Represented (sales): Millennium Sales & Marketing.

Represented (legal): Arter & Hadden LLP.

Personnel:

Don Moran, General Manager.

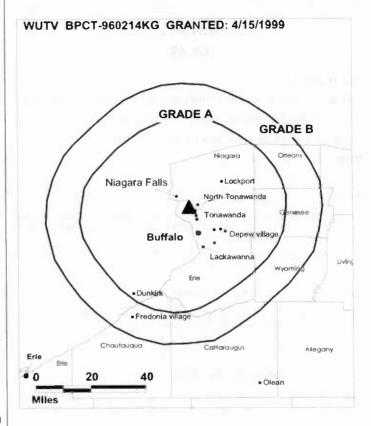
Nick Magnini, General Sales Manager.

Michael Anger, Chief Engineer.

John May, Program Director.

Robert J. Bart, Business Manager.

Michael Bice, Promotion Director.



© 2005 Warren Communications News

Debbie Coulter, Traffic Manager.

Diane Fancher, Human Resources Manager.

Rates: On request.

City of License: Buffalo, Station DMA: Buffalo, NY. Rank: 46.

Circulation © 2004 Nielsen. Coverage based on Nielsen study.

GrandTotal	Cable	Non-cable	Total
	TV Households	TV Households	TV Households
Estimated Station Totals * Average Weekly Circulation (2004) Average Daily Circulation (2004)	486,570 251,146	174,920 65,556	661,490 316,702 124,802
Station DMA Total	Cable	Non-cable	Total
	TV Households	TV Households	TV Households
Estimated Station Totals * Average Weekly Circulation (2004) Average Daily Circulation (2004)	473,000 250,196	174,920 65,556	647,920 315,752 124,680
Other DMA Total	Cable	Non-cable	Total
	TV Households	TV Households	TV Households
Estimated Station Totals * Average Weekly Circulation (2004) Average Daily Circulation (2004)	13,570 950	0	13,570 950 122

^{*}Estimated station totals are sums of the Nielsen TV and Cable TV household estimates for each county in which the station registers viewing of more than 5% as per the Nielsen Survey Methods.

New York — Carthage-Watertown

WWNY-DT Ch. 35

Network Service: CBS.

Grantee: United Communications Corp., 120 Arcade St., Watertown, NY 13601.

Studio: 120 Arcade St., Watertown, NY 13601.

Mailing Address: 120 Arcade St., Watertown, NY 13601.

Phone: 315-788-3800. Fax: 315-782-7468.

E-mail: wwny@wwnytv.net

Web Site: http://www.wwnytv.com

Technical Facilities: Channel No. 35 (596-602 MHz). Authorized power: 1000-kw

max. visual. Antenna: 666-ft above av. terrain, 493-ft. above ground.

Latitude Longitude

43°

57'

Note: Latitude and longitude coordinates shown are based on the North American Datum of 1927 (NAD 27) as currently required by the Mass Media Bureau of the FCC.

Ownership: United Communications Corp. (Group Owner).

Began Operation: May 1, 2002.

Represented (sales): Continental Television Sales.

Represented (legal): Wood, Maines & Brown Chartered.

Represented (engineering): Cavell, Mertz & Davis Inc.

Personnel:

Cathy Pircsuk, General Manager.

Patrick Powers, Sales Manager.

Don Rohr, Chief Englneer.

City of License: Carthage. Station DMA: Watertown, NY. Rank: 175.

WWNY-TV

Ch. 7

Network Service: CBS

Licensee: United Communications Corp., 120 Arcade St., Watertown, NY 13601

Studio: 120 Arcade St., Watertown, NY 13601.

Mailing Address: 120 Arcade St., Watertown, NY 13601

Phone: 315-788-3800. Fax: 315-782-7468.

E-mail: wwny@wwnytv.net

Web Site: http://www.wwnytv.com

Digital Facilities: Channel No. 35 (596-602 MHz). Power: 1000-kw max. visual.

Antenna: 666-ft above av. terrain, 493-ft. above ground.

Longitude

75°

43

FCC Digital File Number: BPCDT-19991028ADN. Granted: November 05, 2001.

Note: Latitude and longitude coordinates shown are based on the North American Datum of 1927 (NAD 27) as currently required by the Mass Media Bureau of the FCC.

Satellite Earth Station: Transmitter Harris; Microdyne, C-band; Scientific-Atlanta receivers.

Ownership: United Communications Corp. (Group Owner).

Began Operation: October 22, 1954.

Represented (sales): Continental Television Sales.

Represented (legal): Wood & Brinton

Represented (engineering): Moffet, Larson & Johnson Inc. (MLJ).

Represented (engineering): Cavell, Mertz & Davis Inc.

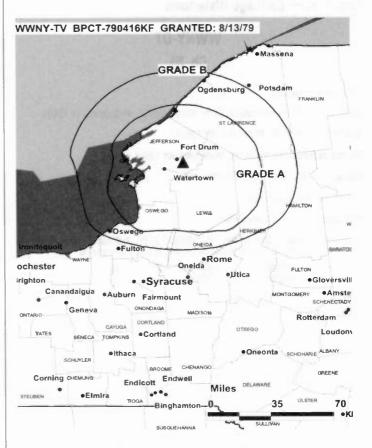
Personnel:

Cathy Pircsuk, General Manager.

Patrick Powers, Sales Manager.

Don Rohr, Chief Engineer.

City of License: Carthage. Station DMA: Watertown, NY. Rank: 175.



© 2005 Warren Communications News

Circulation © 2004 Nielsen. Coverage based on Nielsen study.

GrandTotal	Cable	Non-cable	Total
	TV Households	TV Households	TV Households
EstImated Station Totals * Average Weekly Circulation (2004) Average Daily Circulation (2004)	63,200 51,813	28,080 16,010	91,280 67,823 44,147
Station DMA Total	Cable	Non-cable	Total
	TV Households	TV Households	TV Households

^{*}Estimated station totals are sums of the Nielsen TV and Cable TV household estimates for each county in which the station registers viewing of more than 5% as per the Nielsen Survey Methods.

WYDC Ch. 48

Network Service: FOX.

Licensee: Vision Communications LLC, 33 E. Market St., Coming, NY 14830.

Studio: 33 E. Market St., Coming, NY 14830.

Mailing Address: 33 E. Market St., Coming, NY 14830

Phone: 607-937-5000. Fax: 607-937-4269

E-mail: jmattison@wydctv.com Web Site: http://www.wydctv.com

Technical Facilities; Channel No. 48 (674-680 MHz), Authorized power, 163-kw max. visual. Antenna: 751-ft above av. terrain, 406-ft. above ground, 2085-ft. above sea

level.

08 31" Latitude 04 Longitude

Digital Facilities: Channel No. 50 (686-692 MHz), Power, 600-kw max. visual.

Antenna: 525-ft above av. terrain, 207-ft. above ground.

Latitude 02 Longitude 15

FCC Digital File Number: BPCDT-19991029AID. Granted: November 05, 2001

Note: Latitude and longitude coordinates shown are based on the North American Datum of 1927 (NAD 27) as currently required by the Mass Media Bureau of the FCC.

Ownership: WYDC Inc. (Group Owner).

Began Operation: September 6, 1994. Sale to current owner by Standfast Broadcasting Corp. approved by FCC November 19, 1997.

Represented (legal): Drinker Biddle & Reath LLP.

Represented (engineering): Cohen, Dippell & Everist PC.

Personnel:

Bill Christian, President & General Manager.

Mike Golden, General Sales Manager.

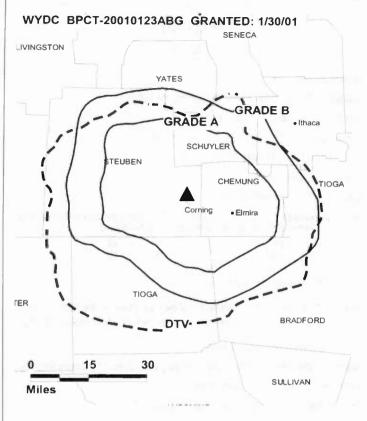
Jennifer L. Mattison, Program Director

Rates: On request.

City of License: Coming. Station DMA: Elmira (Coming), NY. Rank: 173.

Television & Cable Factbook: ONLINE

For information, call 800-771-9202 www.factbookonline.com



© 2005 Warren Communications News

Circulation © 2004 Nielsen. Coverage based on Nielsen study

GrandTotal	Cable	Non-cable	Total
	TV Households	TV Households	TV Households
Estimated Station Totals * Average Weekly Circulation (2004) Average Dally Circulation (2004)	75,620 28,829	18,320 1,943	93,940 30,772 9,523

Station DMA Total	Cable	Non-cable	Total
	TV Households	TV Households	TV Households
Estimated Station Totals * Average Weekly Circulation (2004) Average Daily Circulation (2004)	71,220 28,314	18,320 1,943	89,540 30,257 9,409

Other OMA Total	Cable TV Households	Non-cable TV Households	Total TV Households
Estimated Station Totals *	4,400	0	4,400
Average Weekly Circulation (2004) Average Daily Circulation (2004)	515	U	515 114

^{*}Estimated station totals are sums of the Nielsen TV and Cable TV household estimates for each county in which the station registers viewing of more than 5% as per the Nielsen Survey Methods.

WYDC-DT Ch. 50

Network Service: FOX.

Grantee: WYDC Inc., 33 E. Market St., Coming, NY 14830.

Studio: 33 E. Market St., Corning, NY 14830.

Mailing Address: 33 E. Market St., Coming, NY 14830.

Phone: 607-937-6144. Fax: 607-937-4269.

E-mail: info@wydctv.com

Web Site: http://www.bigfoxtv.com

Technical Facilities: Channel No. 50 (686-692 MHz). Authorized power: 600-kw max. visual. Antenna: 525-ft above av. terrain, 207-ft, above ground.

ilia. 525-it above av. terraili, 207-it. abov

Latitude Longitude

42°

09'

43" 15"

Transmitter: Denmark Hill, near Coming.

Note: Latitude and longitude coordinates shown are based on the North American Datum of 1927 (NAD 27) as currently required by the Mass Media Bureau of the FCC.

Ownership: WYDC Inc. (Group Owner).

Began Operation: April 1, 2002. Station operating under Special Temporary Authority.

Represented (legal): Drinker Biddle & Reath LLP.

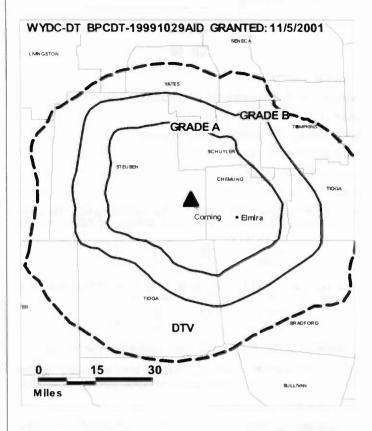
Represented (engineering): Cohen, Dippell & Everist PC.

Personnel:

Bill Christian, General Manager.

Mike Golden, General Sales Manager.

Jennifer L. Mattison, Program Director.



© 2005 Warren Communications News

City of License: Coming. Station DMA: Elmira (Coming), NY. Rank: 173. Nielsen Data: Not available.

WENY-TV Ch. 36

Network Service: ABC.

Licensee: Lilly Broadcasting LLC, 2 Eastleigh Lane, Natick, MA 01760.

Studio: 474 Old Ithaca Rd., Horseheads, NY 14845.

Mailing Address: 474 Old Ithaca Rd., Horseheads, NY 14845.

Phone: 607-739-3636. Fax: 607-739-1418.

E-mail: pveto@weny.com

Web Site: http://www.weny.com

Technical Facilities: Channel No. 36 (602-608 MHz), Authorized power: 464-kw max, & 427-kw horizontal visual, 92.7-kw & 85.4-kw horizontal aural, Antenna: 1050-ft above av. terrain, 840-ft, above ground, 2546-ft, above sea level.

Latitude 42° 06' 20" Longitude 76° 52' 17"

Transmitter: Hawley Hill, approx, 3-mi, WNW of Elmira.

Digital Facilities: Channel No. 55 (716-722 MHz). Power: 44-kw max. visual. Antenna: 1050-ft above av. terrain, 650-ft. above ground.

Latitude 42° 06' 20 Longitude 76° 52' 17

FCC Digital File Number: BPCDT-19991029AGG. Granted: June 15, 2000.

Note: Latitude and longitude coordinates shown are based on the North American Datum of 1927 (NAD 27) as currently required by the Mass Media Bureau of the FCC.

AM Affiliate: WENY, 1-kw, 1230 kHz.

FM Affiliate: WENY-FM, 750 watts, 92.7 MHz (No. 224), 560-ft.

Ownership: Lilly Broadcasting Holdings LLC (Group Owner).

Began Operation: November 19, 1969 Represented (sales): TeleRep Inc. Represented (legal): Dennis J. Kelly.

Represented (engineering): Lohnes & Culver.

Personnel:

Jason Arnold, General Manager & Program Director.

Pete Veto, General & Local Sales Manager.

Brian Lilly, Vice President & National Sales Manager.

Jody Davis, News Director.

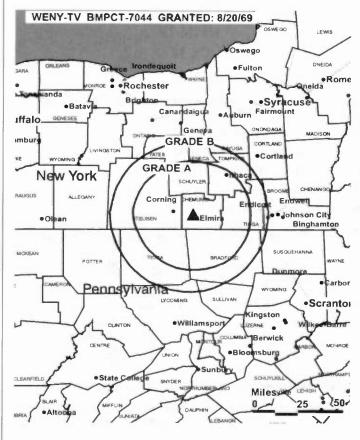
Jim Barrett, Chief Engineer.

Lisa Flora, Business Manager.

Patrick Reilly, Promotion Director

Bruce Hauver, Production Director.

Emilea Hartley, Traffic Manager.



© 2005 Warren Communications News

Rates: On request.

City of License: Elmira. Station DMA: Elmira (Coming), NY. Rank: 173.

Circulation © 2004 Nielsen. Coverage based on Nielsen study.

GrandTotal	Cable TV Households	Non-cable TV Households	Total TV Households
Estimated Station Totals * Average Weekly Circulation (2004) Average Dally Circulation (2004)	135,260 50,773	45,830 6,289	181,090 57,062 24,608
Station DMA Total	Cable	Non-cable	Total

Station DMA Total	Cable	Non-cable	Total
	TV Households	TV Households	TV Households
Estimated Station Totals * Average Weekly Circulation (2004) Average Daily Circulation (2004)	71,220 41,279	26,470 4,859	97,690 46,138 21,217

Other DMA Total	Cable	Non-cable	Total
	TV Households	TV Households	TV Households
Estimated Station Totals * Average Weekly Circulation (2004) Average Daily Circulation (2004)	64,040 9,494	19,360 1,430	83,400 10,924 3,391

^{*}Estimated station totals are sums of the Nielsen TV and Cable TV household estimates for each county in which the station registers viewing of more than 5% as per the Nielsen Survey Methods.

WETM-TV Ch. 18

Network Service: NBC

Licensee: Smith Television License Holdings of New York LLC, 700 Central Ave., Suite 201, St. Petersburg, FL 33701

Studio: 101 E. Water St., Elmira, NY 14901

Mailing Address: Box 1207, Elmira, NY 14902

Phone: 607-733-5518. Fax: 607-734-1176

E-mail: rreid@wetmtv.com

Web Site: http://www.wetmtv.com

Technical Facilities: Channel No. 18 (494-500 MHz). Authorized power: 603-kw max. visual. Antenna: 1234-ft above av. terrain, 817-ft. above ground, 2523-ft. above sea level

Latitude

Longitude

Transmitter: Hawley Hill, approx, 3-mi. WNW of Elmira

Digital Facilities: Channel No. 2 (54-60 MHz). Power: 7.47-kw visual. Antenna: 1191-ft above av. terraln, 774-ft. above ground, 2480-ft. above sea level.

Longitude

76°

FCC Digital File Number: BPCDT-19991029ABG. Granted: November 24, 2003

Note: Latitude and longitude coordinates shown are based on the North American Datum of 1927 (NAD 27) as currently required by the Mass Media Bureau of the FCC.

Multichannel TV Sound: Stereo only.

Satellite Earth Stations: Transmitter Acrodyne; Comsat, 3-meter Ku-band; Comsat, 4-meter C-band; Comsat, 8-meter Ku-band; ChannelMaster receivers.

News Services: NBC News Channel, CNN Newsource, AP.

LMA: Local marketing agreement with WIVT (A), Binghamton.

Ownership: Harron Television Holdings LP (Group Owner); Smith Television of New York Inc. (Group Owner).

Began Operation: September 10, 1956. Sale to Central NY News Inc. (Clear Channel Communications Inc.) approved by FCC October 1, 2004, but not yet consummated. Sale to present owners by Times Mirror Co. approved by FCC April 17, 1986 (Television Digest, Vol. 26:17). Previous sale to Times Mirror Co. by Newhouse Broadcasting Corp. approved by FCC March 27, 1980 (Vol. 18:50; 19:19).

Represented (sales): Blair Television.

Represented (legal): Hogan & Hartson LLP.

Represented (engineering): Denny & Associates PC

Personnel:

Steve Kimatian, Group President.

Randy Reid, Vice President & General Manager.

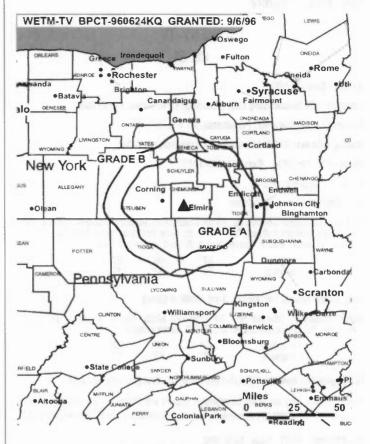
Karen Barnes, Business Manager/Operations Manager.

Bob Cibulsky, General Sales Manager.

Steve Lucarelli, National Sales Manager.

Scott Nichols, News Director.

Chris Zell, Chief Engineer



© 2005 Warren Communications News

Nicola Pytell, Promotion & Creative Services Manager

Aric Brown, Production Manager.

Donna Roberts, Traffic Coordinator.

Rates: On request.

City of License: Elmira. Station DMA: Elmira (Coming), NY, Rank: 173.

Circulation © 2004 Nielsen, Coverage trased on Nielsen study.

GrandTotal	Cable	Non-cable	Total
	TV Households	TV Households	TV Households
Estimated Station Totals * Average Weekly Circulation (2004) Average Daily Circulation (2004)	119,600 68,148	50,470 9,181	170,070 77,329 46,295
Station DMA Total	Cable	Non-cable	Total
	TV Households	TV Households	TV Households
Estimated Station Totals * Average Weekly Circulation (2004) Average Daily Circulation (2004)	71,220 54,535	26,470 7,006	97,690 61,541 39,172
Other DMA Total	Cable	Non-cable	Total
	TV Households	TV Households	TV Households
Estimated Station Totals * Average Weekly Circulation (2004) Average Daily Circulation (2004)	48,380 13,613	24,000 2,175	72,380 15,788 7,123

^{*}Estimated station totals are sums of the Nielsen TV and Cable TV household estimates for each county in which the station registers viewing of more than 5% as per the Nielsen Survey Methods.

WNYI

Ch. 52

Network Service: IND.

Grantee: EBC Buffalo Inc., One Shackleford Dr., Suite 400, Little Rock, AR 72211.

Mailing Address: 9279 Dutch Hill Rd., West Valley, NY 14171.

Phone: 716-942-3000.

Technical Facilities: Authorized power: 26-kw max. visual, aural, Antenna: -308-ft above av. terrain, 69-ft. above ground, 820-ft. above sea level.

Latitude Longitude

42° 76°

25' 29'

46" 48"

Note: Latitude and longitude coordinates shown are based on the North American Datum of 1927 (NAD 27) as currently required by the Mass Media Bureau of the FCC.

Ownership: Equity Broadcasting Corp.

Began Operation: January 12, 2002. Sale to present owner by William M. Smith approved by FCC June 25, 2004. Transfer of control from Kevin O'Kane (56% to 0%) & Curt Dunham (24% to 0%) to William M. Smith (20% to 100%) approved by FCC April 3, 2003.

Represented (legal): Fletcher, Heald & Hildreth PLC.

City of License: Ithaca. Station DMA: Syracuse, NY. Rank: 77.

WNYB

Ch. 26

Network Service: IND.

Licensee: Faith Broadcasting Network Inc., Box 1010, Marion, IL 62959

Studio: 5775 Big Tree Rd., Orchard Park, NY 14127.

Mailing Address: 5775 Big Tree Rd., Orchard Park, NY 14127.

Phone: 716-662-2659. Fax: 716-667-2499.

Web Site: http://www.tct-net.org

Technical Facilities: Channel No. 26 (542-548 MHz), Authorized power: 5000-kw max. visual. Antenna: 1519-ft above av. terrain, 1059-ft, above ground, 2815-ft. above sea level.

Latitude 42° 23' 36 Longitude 79° 13' 44

Transmitter: 9030 Center Rd., Arkwright

Digital Facilities: Channel No. 27 (548-554 MHz). Power: 213-kw visual, aural Antenna: 1470-ft above av. terrain, 978-ft, above ground, 2766-ft, above sea level.

Latitude 42° 23' 36' Longitude 79° 13' 44'

FCC Digital File Number: BPCDT-990305KE. Granted: January 05, 2004.

Note: Latitude and longitude coordinates shown are based on the North American Datum of 1927 (NAD 27) as currently required by the Mass Media Bureau of the FCC.

Ownership: Faith Broadcasting Network Inc. (Group Owner).

Began Operation: September 24, 1988. Left alr 1991. Sale to Tri-State Christian TV Inc. by Grant Television Inc. approved by FCC March 1, 1996, when Grant traded CP to Tri-State for WNYO-TV, Buffalo, NY. WNYB returned to air January 10, 1997. Sale to present owner by Tri-State Christian TV Inc. approved by FCC May 7, 2002.

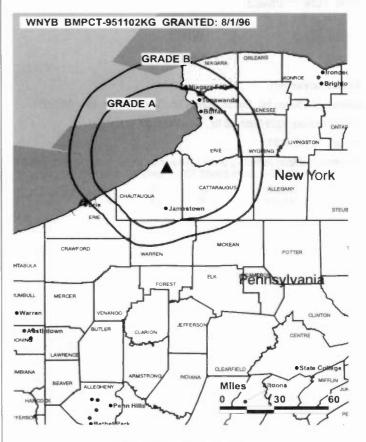
Personnel:

Loren Sperrey, Station Manager.

Michael McManus, Chief Engineer.

Rates: On request.

City of License: Jamestown. Station DMA: Buffalo, NY. Rank: 46.



© 2005 Warren Communications News

Circulation © 2004 Nielsen. Coverage based on Nielsen study

GrandTotal	Cable TV Households	Non-cable TV Households	Total TV Households
Estimated Station Totals * Average Weekly Circulation (2004) Average Daily Circulation (2004)	7,360 626	0	7,360 626 66
Station DMA Total	Cable	Non-cable	Total
	TV Households	TV Households	TV Households

^{*}Estimated statlon totals are sums of the Nielsen TV and Cable TV household estimates for each county in which the station registers viewing of more than 5% as per the Nielsen Survey Methods.

WRNN-DT Ch. 48

Network Service: IND.

Grantee: WRNN License Co. LLC, 437 5th Ave., 11th Floor, New York, NY 10016.

Studio: 437 5th Ave., 11th Floor, New York, NY 10016.

Mailing Address: 437 5th Ave., 11th Floor, New York, NY 10016.

Phone: 212.725.2666. Fax: 212.481.2803.

E-mail: cfrench@mntv.com

Web Site: http://www.mntv.com

Technical Facilities: Channel No. 48 (674-680 MHz). Authorized power: 950-kw max. visual. Antenna: 1240-ft above av. terrain, 304-ft. above ground, 1709-ft. above sea

level.

Latitude 41° 29' 18" Longitude 73° 56' 56"

Note: Latitude and longitude coordinates shown are based on the North American Datum of 1927 (NAD 27) as currently required by the Mass Media Bureau of the FCC.

Ownership: New Mass Media Inc. (Group Owner).

Began Operation: September 26, 2003. On August 26th, 2004, WRNN-TV ceased analog operations. Station returned analog license to FCC September 1, 2004. Station now operates in digital mode only.

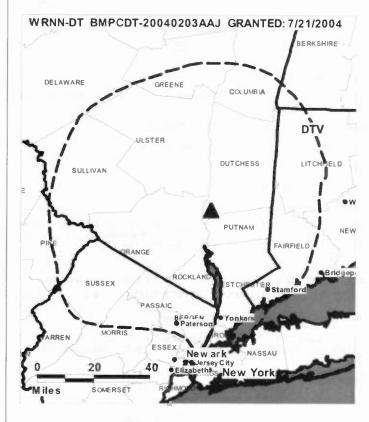
Personnel:

Christian French, Vice President,

Jim Miles, Director of Operations.

Monica Baker, Executive Producer.

City of License: Kingston. Station DMA: New York, NY. Rank: 1.



© 2005 Warren Communications News

WABC-DT Ch. 45

Network Service: ABC

Licensee: American Broadcasting Companies Inc., 77 W. 66th St., 16th Floor, New York, NY 10023.

Studio: 7 Lincoln Square, New York, NY 10023-6298.

Mailing Address: 7 Lincoln Square, New York, NY 10023.

Phone: 212-456-1000. Fax: 212-456-2381.

E-mail: patricia.a.liguori@abc.com

Web Site: http://7online.com

Holds CP for change to 222.3-kw max. visual, 1014-ft above av. terrain, 1064-ft. above sea level; lat. 40° 45'22", long. 73° 59'12", transmitter Conde Nast building at 4 Times Square, New York City. BDSTA-20031024AAW.

Note: Latitude and longitude coordinates shown are based on the North American Datum of 1927 (NAD 27) as currently required by the Mass Media Bureau of the FCC.

Ownership: Disney Enterprises Inc. (Group Owner).

Began Operation: June 29, 2001. Standard Definition. Operations terminated due to World Trade Center attacks September 11, 2001. Resumed operations October 30, 2003.

Personnel:

J. David Davis, President & General Manager.

Scott Simensky, Vice President & General Sales Manager.

Irls Osman, Vice President & Local Sales Manager.

Dan Donovan, Vice President & Local Sales Manager.

Vincent Sollecito, Vice President & National Sales Manager.

Kenny Plotnik, Vice President & News Director.

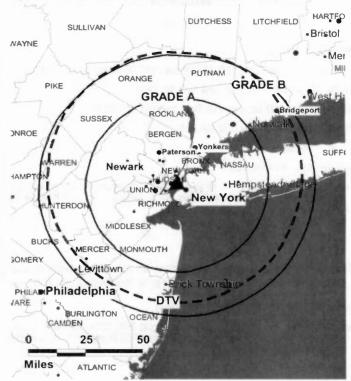
Bill Beam, Vice President & Director of Engineering.

Richard R. Graham, Vice President, Finance & Business Affairs.

Art Moore, Vice President & Program Director.

Michael Mongelluzo, Marketing Director.

WABC-DT BPCDT-980803KJ GRANTED: 8/20/1998



© 2005 Warren Communications News

Debra O'Connell, Vice President, Marketing Director.

Patricia Liguori, Vice President, ABC Owned TV Stations Research.

David Vianello, Vice President, Creative Services.

John Nelson, Traffic Manager.

Rates: On request.

City of License: New York, Station DMA; New York, NY, Rank: 1.

WABC-TV Ch. 7

Network Service: ABC.

Licensee: American Broadcasting Companies Inc., 77 W. 66th St., 16th Floor, New York, NY 10023.

Studio: 7 Lincoln Square, New York, NY 10023-6298.

Mailing Address: 7 Lincoln Square, New York, NY 10023-6298.

Phone: 212-456-1000. Fax: 212-456-2381.

E-mail: patricia.a.llguori@abc.com

Web Site: http://7online.com

Technical Facilities: Channel No. 7 (174-180 MHz). Authorized power: 64.6-kw visual, 6.46-kw aural. Antenna: 1611-ft above av. terrain, 1727-ft. above ground, 1739-ft. above sea level.

Latitude 40° 42' 43" Longitude 74° 00' 49"

Requests CP for change to 1329-ft above av. terrain, 1322-ft. above ground, 1373-ft. above sea level; lat. 40 $^\circ$ 44 $^\circ$ 54 $^\circ$, long. 73 $^\circ$ 59 $^\circ$ 10 $^\circ$, BPCT-20040305ACT.

FCC Digital File Number: BMPCDT-20000508AAS. Granted: October 23, 2000.

Note: Latitude and longitude coordinates shown are based on the North American Datum of 1927 (NAD 27) as currently required by the Mass Media Bureau of the FCC.

Satellite Earth Stations: Andrew, 5.6-meter Ku-band; Vertex, 4.7-meter Ku-band; Andrew, M/A-Com receivers.

AM Affiliate: WABC, 50-kw, 770 kHz.

FM Affiliate: WPLJ-FM, 4.6-kw, 95.5 MHz (No. 238) 1300-ft.

News Services: UPI, AP, ABC NewsOne.

Ownership: Disney Enterprises Inc. (Group Owner).

Began Operation: August 10, 1948.

Represented (sales): ABC National Television Sales.

Personnel:

J. David Davis, President & General Manager.

Scott Simensky, Vice President, General Sales Manager.

Iris Osman, Vice President, Local Sales Manager.

Dan Donovan, Vice President, Local Sales Manager.

Vincent Sollecito, Vice President, National Sales Manager.

Kenny Plotnik, Vice President, News Director.

Bill Beam, Vice President, Director of Engineering.

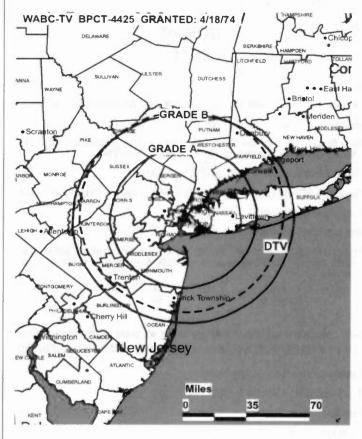
Richard R. Graham, Vice President, Finance & Business Affairs.

Art Moore, Vice President, Program Director.

Michael Mongelluzo, Marketing Director.

Debra O'Connell, Vice President, Marketing Director.

Patricla Liguori, Vice President, Research ABC Owned TV Stations.



© 2005 Warren Communications News

David Vianello, Vice President, Creative Services.

John Nelson, Traffic Manager.

Rates: On request.

GrandTotal

City of License: New York. Station DMA: New York, NY. Rank: 1.

Circulation © 2004 Nielsen. Coverage based on Nielsen study.

	TV Households	TV Households	TV Households
Estimated Station Totals * Average Weekly Circulation (2004) Average Daily Circulation (2004)	6,553,230 4,195,815	5,597,080 1,371,543	12,150,310 5,567,358 2,667,723
Station DMA Total	Cable TV Households	Non-cable TV Households	Total TV Households
Estimated Station Totals * Average Weekly Circulation (2004) Average Daily Circulation (2004)	6,032,670 4,087,202	1,343,660 897,126	7,376,330 4,984,328 2,546,754
Other DMA Total	Cable TV Households	Non-cable TV Households	Total TV Households
Estimated Station Totals * Average Weekly Circulation (2004) Average Daily Circulation (2004)	520,560 108,613	4,253,420 474,417	4,773,980 583,030 120,969

Cable

Non-cable

Total

^{*}Estimated station totals are sums of the Nielsen TV and Cable TV household estimates for each county in which the station registers viewing of more than 5% as per the Nielsen Survey Methods.

WCBS-DT Ch. 56

Network Service: CBS.

Licensee: CBS Broadcasting Inc., 2000 K St. NW, Suite 725, Washington, DC 20006.

Studio: 524 W. 57th St., New York, NY 10019.

News Bureau: 149 Dempster Hall, 111 Hofstra University, Hempstead, NY 11549;

News Bureau: 425 Meadowlands Pkwy., Secaucus, NJ 07094.

Mailing Address: 524 W. 57th St., New York, NY 10019.

Phone: 212-975-4321 (New York); 201-319-8724 (Secaucus). Fax: 212-975-7833.

E-mail: lleone@cbs.com

Web Site: http://www.cbsnewyork.com

Technical Facilities: Channel No. 56 (722-728 MHz). Authorized power: 349-kw max. visual. Antenna: 1302-ft above av. terrain, 1296-ft. above ground, 1345-ft. above

sea level.

Latitude 40° 44' 54' Longitude 73° 59' 10'

Note: Latitude and longitude coordinates shown are based on the North American Datum of 1927 (NAD 27) as currently required by the Mass Media Bureau of the FCC.

Ownership: Viacom Inc. (Group Owner) Began Operation: November 1, 1998.

Personnel:

Lew Leone, President & General Manager.

Joel Goldberg, Director of Station Operations.

Jerry McGowan, General Sales Manager.

Craig Riedell, Local Sales Manager.

Gary Comyn, National Sales Manager.

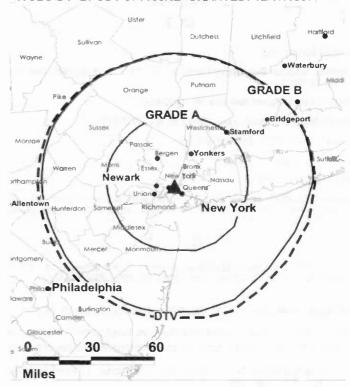
Franca Braatz, Director, Special Events & News Operations.

Dianne Doctor, Senior Vice President & News Director.

Philip O'Brian, Assistant News Director.

Steve Parr, Vice President, Engineering.

WCBS-DT BPCDT-971103KE GRANTED: 12/17/1997



© 2005 Warren Communications News

Steve Miller, Marketing & Creative Services Manager.

Tom Scheidt, Director of Design & Development.

Nicole Tindiglia, Planning Manager.

Audrey Pass, Director of Communications.

Rates: On request.

City of License: New York. Station DMA: New York, NY. Rank: 1.

WCBS-TV Ch. 2

Network Service: CBS.

Licensee: CBS Broadcasting Inc., 2000 K St. NW, Suite 725, Washington, DC 20006.

Studio: 524 W. 57th St., New York, NY 10019.

News Bureau: 425 Meadowland Pkwy., Secaucus, NJ 07094; News Bureau: 149 Dempster Hall, 111 Hofstra University, Hempstead, NY 11549.

Mailing Address: 524 W. 57th St., New York, NY 10019.

Phone: 212-975-4321 (New York); 201-319-8638 (Secaucus). Fax: 201-975-7833.

E-mail: lleone@cbs.com

Web Site: http://www.cbsnewyork.com

Technical Facilities: Channel No. 2 (54-60 MHz). Authorized power: 21.4-kw visual, 4.02-kw aural. Antenna: 1578-ft above av. terrain, 1577-ft. above ground, 1622-ft. above sea level.

Latitude 40° 42' 43° Longitude 74° 00' 49'

Holds CP for change to 45-kw visual, 1276-ft above av. terrain, 1266-ft. above ground, 1319-ft. above sea level; lat. 40° 44' 54", long. 73° 59' 10", transmitter Empire State Bldg., 350 5th Ave. BPCT-20010919AAX.

Digital Facilities: Channel No. 56 (722-728 MHz). Power: 349-kw max. visual Antenna: 1302-ft above av. terrain, 1296-ft. above ground, 1345-ft. above sea level

Latitude 40° 44' 54 Longitude 73° 59' 10

FCC Digital File Number: BPCDT-971103KE. Granted: December 17, 1997.

Note: Latitude and longitude coordinates shown are based on the North American Datum of 1927 (NAD 27) as currently required by the Mass Media Bureau of the FCC.

AM Affiliate: WCBS, 50-kw, 880 kHz.

FM Affiliate: WCBS-FM, 7.2-kw, 101.1 MHz (No. 266), 1300-ft.

News Services: UPI, CBS Newspath, AP. Ownership: Viacom Inc. (Group Owner).

Began Operation: July 1, 1941.

Represented (sales): CBS Television Stations National Sales.

Personnel:

Lew Leone, President & General Manager.

Joel Goldberg, Director of Station Operations.

Jerry McGowan, General Sales Manager.

Craig Riedell, Local Sales Manager.

Greg Comyn, National Sales Manager.

Franca Braatz, Director, Special Events & News Operations.

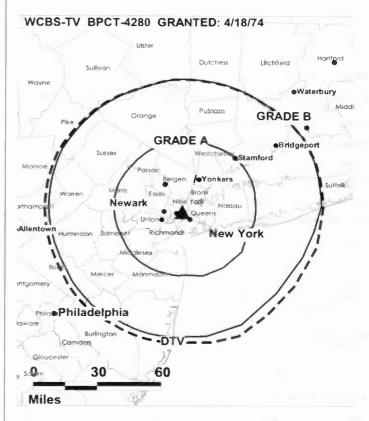
Dianne Doctor, Senfor Vice President & News Director.

Philip O'Brien, Assistant News Director.

Steve Parr, Vice President, Engineering.

Steve Miller, Marketing Director & Creative Services Director.

Tom Scheidt, Director of Design & Development.



© 2005 Warren Communications News

Nicole Tindiglia, Planning Director.

Audrey Pass, Director of Communications.

Rates: On request.

City of License: New York. Station DMA: New York, NY. Rank: 1.

Circulation © 2004 Nielsen. Coverage based on Nielsen study.

Cable TV Households	Non-cable TV Households	Total TV Households
6,600,180 4,032,681	5,834,370 1,366,259	12,434,550 5,398,940 2,304,722
Cable TV Households	Non-cable TV Households	Total TV Households
6,032,670 3,919,433	1,343,660 820,757	7,376,330 4,740,190 2,167,795
Cable TV Households	Non-cable TV Households	Total TV Households
567,510 113,248	4,490,710 545,502	5,058,220 658,750 136,927
	TV Households 6,600,180 4,032,681 Cable TV Households 6,032,670 3,919,433 Cable TV Households 567,510	TV Households TV Households 6,600,180 5,834,370 4,032,681 1,366,259 Cable TV Households TV Households 6,032,670 1,343,660 3,919,433 820,757 Cable TV Households TV Households 567,510 4,490,710

*Estimated station totals are sums of the Nielsen TV and Cable TV household estimates for each county in which the station registers viewing of more than 5% as per the Nielsen Survey Methods.

WNBC Ch. 4

Network Service: NBC

Licensee: NBC Telemundo License Co., c/o NBC Inc., 1299 Pennsylvania Ave. NW, Washington, DC 20004.

Studio: 30 Rockefeller Plaza, New York, NY 10112.

Mailing Address: 30 Rockefeller Plaza, New York, NY 10112.

Phone: 212-664-4444. Fax: 212-664-2994.

E-mail: dan.forman@wnbc.com

Web Site: http://www.newschannel4.com

Technical Facilities: Channel No. 4 (66-72 MHz). Authorized power: 17.4-kw visual, 3.47-kw aural. Antenna: 1690-ft above av. terrain, 1729-ft. above ground, 1741-ft. above sea level.

Latitude 40° 42' 43" Longitude 74° 00' 49"

Requests CP for change to 30-kw visual, 1440-ft above av. terrain, 1434-ft. above ground, 1483-ft. above sea level; lat. 40° 44' 54", long. 73° 59' 10", BPCT-20040609ABQ.

Digital Facilities: Channel No. 28 (554-560 MHz). Power: 178-kw max. visual. Antenna: 1470-ft above av. terrain, 1493-ft. above ground, 1506-ft. above sea level.

Latitude 40° 42' 43 Longitude 74° 00' 49'

FCC Digital File Number: BPCDT-981102KI. Granted: December 16, 1998

Note: Latitude and longitude coordinates shown are based on the North American Datum of 1927 (NAD 27) as currently required by the Mass Media Bureau of the FCC.

News Services: UPI, NBC News Channel, AP.

Ownership: NBC Universal (Group Owner).

Began Operation: July 1, 1941. Sale of parent RCA Corp. to General Electric Co. approved by FCC June 5, 1986.

Represented (sales): Harrington, Righter & Parsons Inc.

Personnel:

Frank Comerford, President & General Manager.

Dan Forman, Sr. Vice President, News & Station Manager.

Mark Lund, Vice President & General Sales Manager

Rich Mlotok, Local Sales Manager.

Matt Braatz, Operations & Engineering Director.

Adele Rifkin, Program Director.

David Hyman, Vice President, Creative Services & Programming.

Kathy Scheets, Vice President, New Business Development & Marketing

Vicki McDonald, Creative Services Director.

Laurie Wiseman, Traffic Manager.

Anna Carbonell, Vice President, Stations Relations.



© 2005 Warren Communications News

Rates: On request.

City of License: New York. Station DMA: New York, NY. Rank: 1.

Circulation © 2004 Nielsen. Coverage based on Nielsen study.

GrandTotal	Cable	Non-cable	Total
	TV Households	TV Households	TV Households
Estimated Station Totals * Average Weekly Circulation (2004) Average Daily Circulation (2004)	6,836,220 4,325,992	5,890,510 1,429,511	12,726,730 5,755,503 2,811,066
Station DMA Total	Cable	Non-cable	Total
	TV Households	TV Households	TV Households
EstImated Station Totals * Average Weekly Circulation (2004) Average Dally Circulation (2004)	6,032,670 4,165,638	1,343,660 874,351	7,376,330 5,039,989 2,642,537
Other DMA Total	Cable	Non-cable	Total
	TV Households	TV Households	TV Households
Estimated Station Totals * Average Weekly Circulation (2004) Average Daily Circulation (2004)	803,550 160,354	4,546,850 555,160	5,350,400 715,514 168,529

^{*}Estimated station totals are sums of the Nielsen TV and Cable TV household estimates for each county in which the station registers viewing of more than 5% as per the Nielsen Survey Methods.

WNBC-DT

Ch. 28

Network Service: NBC.

Licensee: NBC Telemundo License Co., c/o NBC Inc., 1299 Pennsylvania Ave. NW,

Washington, DC 20004.

Studio: 30 Rockefeller Plaza, New York, NY 10112.

Mailing Address: 30 Rockefeller Plaza, New York, NY 10112.

Phone: 212-664-4444. Fax: 212-664-2994.

E-mail: dan.forman@wnbc.com

Web Site: http://www.newschannel4.com

Technical Facilitles: Channel No. 28 (554-560 MHz). Authorized power: 178-kw max. visual. Antenna: 1470-ft above av. terrain, 1493-ft. above ground, 1506-ft. above

sea level.

Latitude 40° 42' 43° Longitude 74° 00' 49°

Note: Latitude and longitude coordinates shown are based on the North American Datum of 1927 (NAD 27) as currently required by the Mass Media Bureau of the FCC.

Ownership: NBC Universal (Group Owner).

Began Operation: July 3, 2001. High Definition.

Represented (engineering): Denny & Associates PC.

Personnel:

Frank Comerford, President & General Manager.

Dan Formam, Senior Vice President, News & Station Manager.

Mark Lund, Vice President & General Sales Manager.

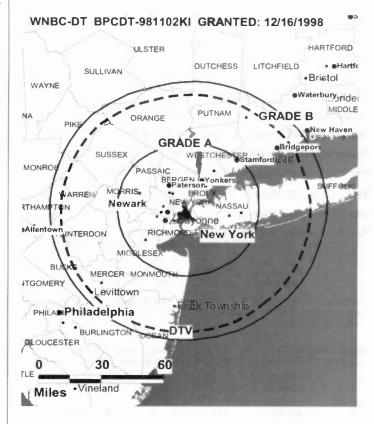
Rich Mlotok, Local Sales Manager.

Matt Braatz, Operations & Engineering Director.

David Hyman, Vice President, Creative Services & Programming.

Adele Rifkin, Program Director.

Kathryn Scheets, Vice President, Business Development & Marketing.



© 2005 Warren Communications News

Vicki McDonald, Creative Services Director.

Laurie Wiseman, Traffic Manager.

Anna Carbonell, Vice President, Station Relations.

Rates: On request.

City of License: New York. Station DMA: New York, NY. Rank: 1.

WNYW Ch. 5

Network Service: FOX.

Licensee: Fox Television Stations Inc.

Studio: 205 E. 67th St., New York, NY 10021-6099.

News Bureau: 1500 Harbor Blvd., Weehawken, NJ 07087.

Mailing Address: 205 E. 67th St., New York, NY 10021.

Phone: 212-452-5555 (New York); 201-863-8843 (Weehawken).

Fax: 212-249-1182 (New York).
Web Site: http://www.fox5ny.com

Technical Facilities: Channel No. 5 (76-82 MHz). Authorized power: 17.4-kw visual, 1.74-kw aural. Antenna: 1690-ft above av. terrain, 1729-ft. above ground, 1741-ft. above sea level.

Latitude 40° 42' 43" Longitude 74° 00' 49"

Requests CP for change to 30-kw visual, 1440-ft above av. terrain, 1434-ft. above ground, 1483-ft. above sea level; lat. 40° 44′ 54″, long. 73° 59′ 10″, BPCT-20040304ACO.

Digital Facilities: Channel No. 44 (650-656 MHz). Power: 246-kw max. visual. Antenna: 1207-ft above av. terrain, 1198-ft. above ground, 1250-ft. above sea level.

Latitude 40° 44' 54' Longitude 73° 59' 10'

Note: Latitude and longitude coordinates shown are based on the North American Datum of 1927 (NAD 27) as currently required by the Mass Media Bureau of the FCC.

Multichannel TV Sound: Stereo and separate audio program.

News Services: Reuters TV, AP.

Ownership: Fox Television Stations Inc. (Group Owner).

Began Operation: May 2, 1944. Started as a Du Mont station. Du Mont Broadcasting Corp. was spun off by Allen B. Du Mont Laboratories Inc. on December 2, 1955, to its common stockholders of record on November 14, 1955, pursuant to FCC consent of November 17, 1955. Its name was changed to Metropolitan Broadcasting Corp. on May 13, 1958. March 28, 1961, parent company name became Metromedia Inc. Sale to present owner by Metromedia approved by FCC November 14, 1985 (Television Digest, Vol. 25:18, 39, 46).

Represented (sales): Fox Television Sales

Personnel:

James Clayton, Vice President & General Manager.

Chuck Fleming, Sales & Marketing Director.

Tony Yee, Research Director.

Matt Ohnemus, Vice President, Creative Director.

Muriel Reis, Vice President & General Counsel.

Judy Womack, Community Affairs Director.

Iris Sierra, Human Resources Director.

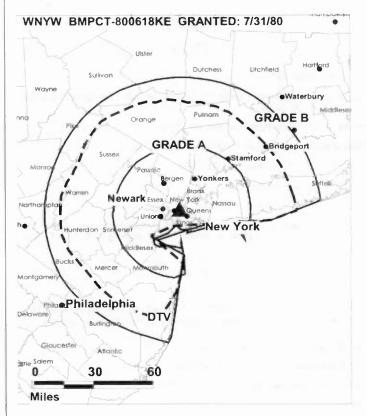
Greg Franchuk, Director of Facilities.

Al Shjarback, VP, Broadcast Operations, Production, & Engineering.

Cliff Paulson, Account Executive.

Debble von Ahrens, Vice President & General Sales Manager.

Brian Nyemchek, Local Sales Manager.



© 2005 Warren Communications News

Rob Schu, National Sales Manager.

Jeff Joselson, National Sales Manager.

Scott Matthews, Vice President, News.

Edward Harris, Engineering Director.

Daniel Carlin, Vice President, Programming & Research.

Rates: On request.

City of License: New York. Station DMA: New York, NY. Rank: 1.

Circulation © 2004 Nielsen. Coverage based on Nielsen study

GrandTotal	Cable	Non-cable	Total
	TV Households	TV Households	TV Households
Estimated Station Totals * Average Weekly Circulation (2004) Average Daily Circulation (2004)	6,977,450 3,584,853	5,435,030 1,199,691	12,412,480 4,784,544 1,773,482
Station OMA Total	Cable	Non-cabl e	Total
	TV Households	TV Households	TV Households
Estimated Station Totals * Average Weekly Circulation (2004) Average Daily Circulation (2004)	6,032,670 3,386,861	1,343,660 748,664	7,376,330 4,135,525 1,655,907
Other OMA Total	Cable	Non-cable	Total
	TV Households	TV Households	TV Households
Estimated Station Totals * Average Weekly Circulation (2004) Average Daily Circulation (2004)	944,780 197,992	4,091,370 451,027	5,036,150 649,019 117,575

^{*}Estimated station totals are sums of the Nielsen TV and Cable TV household estimates for each county in which the station registers viewing of more than 5% as per the Nielsen Survey Methods.

WNYW-DT Ch. 44

Network Service: FOX.

Licensee: Fox Television Stations Inc., 5151 Wisconsin Ave. NW, Washington, DC

20016

Studio: 205 E. 67th St., New York, NY 10021.

Mailing Address: 205 E. 67th St., New York, NY 10021.

Phone: 212-452-5555. Fax: 212-249-1182.

Web Site: http://www.fox5ny.com

Technical Facilities: Channel No. 44 (650-656 MHz). Authorized power: 246-kw max. visual. Antenna: 1207-ft above av. terrain, 1198-ft. above ground, 1250-ft. above

sea level.

Latitude 40° 44' 54" Longitude 73° 59' 10"

Requests modification of CP for change to 990-kw max. visual, 1204-ft above av. terrain, 1198-ft. above ground, 1250-ft. above sea level; BMPCDT-990402Kl.

Note: Latitude and longitude coordinates shown are based on the North American Datum of 1927 (NAD 27) as currently required by the Mass Media Bureau of the FCC.

Ownership: Fox Television Stations Inc. (Group Owner).

Began Operation: May 1, 1999.

Personnel:

James Clayton, Vice President & General Manager.

Chuck Fleming, Sales & Marketing Director.

Tony Yee, Research Director.

Matt Ohnemus, Vice President, Creative Director.

Muriel Reis, VIce President & General Counsel.

Judy Womack, Community Affairs Director.

Iris Sierra, Human Resourses Director.

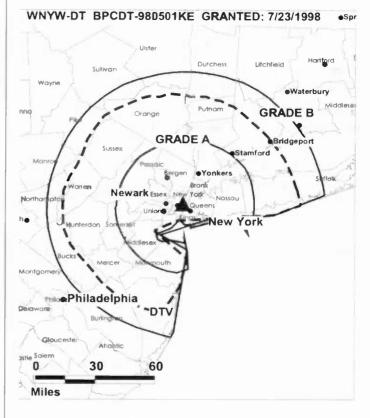
Greg Franchuk, Director of Facilities.

Al Shjarback, Vice President, Broadcast Operations, Englneering & Production.

Debbi von Ahrens, Vice President & General Sales Manager

Jeff Joselson, National Sales Manager.

Rob Schu, National Sales Manager.



© 2005 Warren Communications News

Brian Nyemchek, Local Sales Manager.

Scott Matthews, Vice President & News Director.

Ed Harris, Engineering Director.

Cliff Paulson, Account Executive.

Daniel Carlin, Vice President, Programming & Research.

Rates: On request.

City of License: New York. Station DMA: New York, NY. Rank: 1.

WPIX Ch. 11

Network Service: WBN.

Licensee: WPIX Inc., 220 E. 42nd St., New York, NY 10017.

Studio: 220 E. 42nd St., New York, NY 10017.

Mailing Address: 220 E. 42nd St., New York, NY 10017.

Phone: 212-949-1100. Fax: 212-210-2591

Web Site: http://www.wb11.com

Technical Facilities: Channel No. 11 (198-204 MHz). Authorized power: 58.9-kw visual, 11.7-kw aural. Antenna: 1663-ft above av. terrain, 1687-ft. above ground, 1699-ft. above sea level.

Latitude Longitude 40° 74° 42

43" 00 49"

Requests CP for change to 123-kw visual, 1329-ft above av. terrain, 1322-ft. above ground, 1373-ft. above sea level; lat. 40° 44' 54", long. 73° 59' 10", BPCT-20040212AAA.

Digital Facilities: Channel No. 33 (584-590 MHz). Power: 265-kw max. visual Antenna: 1470-ft above av. terrain, 1493-ft. above ground.

> Latitude Longitude

749

FCC Digital File Number: BPCDT-19991019ABH. Granted: October 31, 2000.

Note: Latitude and longitude coordinates shown are based on the North American Datum of 1927 (NAD 27) as currently required by the Mass Media Bureau of the FCC.

Multichannel TV Sound: Stereo and separate audio program.

Satellite Earth Stations: Transmitter Larcan: Vertex. 4.6-meter Ku-band: Andrew. 5.6-meter Ku-band; M/A-Com, Andrew receivers.

News Services: WTN, Visnews, AP,

Ownership: Tribune Broadcasting Co. (Group Owner)

Began Operation: June 15, 1948

Represented (sales): TeleRep Inc.

Represented (legal): Sidley & Austin.

Personnel:

Betty Ellen Berlamino, Vice President & General Manager

Angelique Mais, Promotion Manager

Jane Perlman, Vice President, Research,

John Zeigler, Creative Services Director.

Claudia Gasparini, Vice President, Human Resources.

V. Jean Maye, Human Resources Director.

Carlos Austin, Local Productions & Community Affairs Director.

Laurel Light, Operations Director.

Donna Pisciotta, Studio Operations Supervisor.

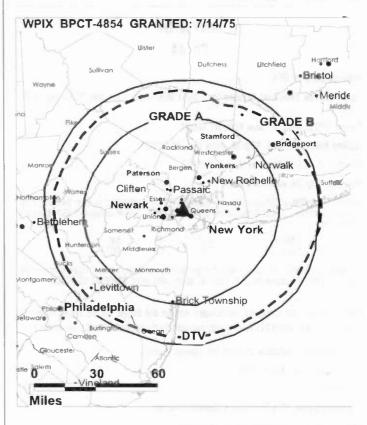
Debi Meli, Publicist

Howard Levinson, General Sales Manager.

Bob Marra, Local Sales Manager.

Rich Golden, Local Sales Manager.

Adam Shapiro, National Sales Manager.



© 2005 Warren Communications News

Karen Scott, News Director.

John Houseman, Assistant News Director.

Mike Gano, Broadcast Operations & Engineering Director

Patrick Austin, Senior Vice President & Treasurer.

Julie O'Neil, Program Director.

Rates: On request.

City of License: New York. Station DMA: New York, NY. Rank: 1

Circulation © 2004 Nielsen. Coverage based on Nielsen study

GrandTotal	Cable	Non-cable	Total
	TV Households	TV Households	TV Households
Estimated Station Totals * Average Weekly Circulation (2004) Average Daily Circulation (2004)	8,292,610 3,169,235	1,987,370 740,347	10,279,980 3,909,582 1,552,493
Station DMA Total	Cable	Non-cable	Total
	TV Households	TV Households	TV Households
Estimated Station Totals * Average Weekly Circulation (2004) Average Daily Circulation (2004)	6,032,670 2,746,296	1,343,660 695,062	7,376,330 3,441,358 1,438,047
Other DMA Total	Cable	Non-cable	Total
	TV Households	TV Households	TV Households
Estimated Station Totals * Average Weekly Circulation (2004) Average Daily Circulation (2004)	2,259,940 422,939	643,710 45,285	2,903,650 468,224 114,446

^{*}Estimated station totals are sums of the Nielsen TV and Cable TV household estimates for each county in which the station registers viewing of more than 5% as per the Nielsen Survey Methods.

WPIX-DT Ch. 33

Network Service: WBN.

Grantee: WPIX Inc., 220 E. 42nd St., New York, NY 10017.

Mailing Address: 220 E. 42nd St., New York, NY 10017.

Phone: 212-949-1100. Fax: 212-210-2591.

Web Site: http://www.wb11.com

Technical Facilities: Channel No. 33 (584-590 MHz). Authorized power: 265-kw max. visual. Antenna: 1470-ft above av. terrain, 1493-ft. above ground.

Latitude Longitude 40° 74° 42'

00'

49"

Datum of 1927 (NAD 27) as currently required by the Mass Media Bureau of the FCC.

Ownership: Tribune Broadcasting Co. (Group Owner).

Began Operation: Station operating under Special Temporary Authority; no on-air date

Note: Latitude and longitude coordinates shown are based on the North American

Represented (sales): TeleRep Inc.

Personnel:

John Zeigler, Creative Services Director.

John Houseman, Assistant News Director.

City of License: New York. Station DMA: New York, NY. Rank: 1.

WPXN-TV Ch. 31

Network Service: PAX.

Licensee: Paxson Communications License Co. LLC, 601 Clearwater Park Rd., West Palm Beach, FL 33401.

Studio: 30 Rockefeller Plaza, 6th Floor, New York, NY 10112.

Mailing Address: 1330 Avenue of the Americas, New York, NY 10019.

Phone: 212-664-4908; 212-664-6202; 212-757-3100. Fax: 212-956-0920.

E-mail: joe.cohen@nbc.com; shakirajones@pax.net

Web Site: http://:www.paxnewyork.tv

Technical Facilities: Channel No. 31 (572-578 MHz). Authorized power: 2800-kw visual, 280-kw aural. Antenna: 1560-ft above av. terrain, 1584-ft. above ground, 1596-ft, above sea level.

Latitude 40° 42' 43" Longitude 74° 00' 49"

Digital Facilities: Channel No. 30 (566-572 MHz). Power: 220-kw MAX. visual. Antenna: 1503-ft above av. terrain, 1529-ft. above ground.

Latitude 40° 42' 43' Longitude 74° 00' 49'

FCC Digital File Number: BPCDT-19991028ACH. Granted: April 27, 2001.

Note: Latitude and longitude coordinates shown are based on the North American Datum of 1927 (NAD 27) as currently required by the Mass Media Bureau of the FCC.

News Services: UPI, AP.

Ownership: Paxson Communications Corp. (Group Owner).

Began Operation: November 1, 1962. Represented (sales): Blair Television. Represented (legal): Arnold & Porter.

Personnel:

Brendan Kelly, General Sales Manager.

Joe Cohen, Local Sales Manager.

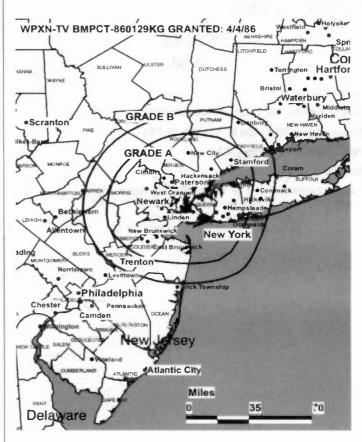
Jack Davidson, Chief Engineer.

Shakira Jones, Business Manager.

Joanna Rapaport, Traffic Manager.

Rates: On request.

City of License: New York, Station DMA: New York, NY. Rank: 1.



© 2005 Warren Communications News

Circulation © 2004 Nielsen. Coverage based on Nielsen study.

GrandTotal	Cable	Non-cable	Total
	TV Households	TV Households	TV Households
EstImated Station Totals * Average Weekly Circulation (2004) Average Dally Circulation (2004)	5,314,860 421,208	690,620 55,062	6,005,480 476,270 123,315

Station OMA Total	Cable	Non-cable	Total
	TV Households	TV Households	TV Households
Estimated Station Totals * Average Weekly Circulation (2004) Average Daily Circulation (2004)	5,314,860 421,208	690,620 55,062	6,005,480 476,270 123,315

^{*}Estimated station totals are sums of the Nielsen TV and Cable TV household estimates for each county in which the station registers viewing of more than 5% as per the Nielsen Survey Methods.

WFUT-TV Ch. 68 (Operates satellite WFTY, Smithtown)

Network Service: TEL

Licensee: Univision New York LLC, 1999 Avenue of the Stars, Suite 3050, Los Angeles, CA 90067.

Studio: 500 W. Frank W. Burr Blvd., 6th Floor, Teaneck, NJ 07666.

Mailing Address: 500 W. Frank W. Burr Blvd., 6th Floor, Teaneck, NJ 07666.

Phone: 201-287-4141. Fax: 201-287-9423.

E-mail: cschwarz@univision.net
Web Site: http://www.univision.net

Technical Facilities: Channel No. 68 (794-800 MHz). Authorized power: 2190-kw max. vlsual, 219-kw aural. Antenna: 1440-ft above av. terrain, 1495-ft. above ground, 1483-ft. above sea level.

Latitude 40° 44' 54" Longitude 73° 59' 10"

Holds CP for change to 2630-kw visual, 1391-ft above av. terrain, 1384-ft. above ground, 1435-ft. above sea level; BPCT-20030805AIL.

Digital Facilities: Channel No. 53 (704-710 MHz). Power: 310-kw max. visual, aural. Antenna: 1053-ft above av. terrain, 1053-ft. above ground, 1102-ft. above sea level.

Latitude 40° 45' 22 Longitude 73° 59' 12

FCC Digital File Number: BPCDT-19991029ADO. Granted: July 25, 2001.

Note: Latitude and longitude coordinates shown are based on the North American Datum of 1927 (NAD 27) as currently required by the Mass Media Bureau of the FCC.

Multichannel TV Sound: Stereo only.

Ownership: Univision Communications Inc. (Group Owner).

Began Operation: September 29, 1974. Left air December 27, 1974. Resumed operation September 28, 1975. Began prime-time subscription television operation March 1, 1977 (Television Digest, Vol. 17:11). Sale to Wometco Enterprises Inc. by Blonder-Tongue Broadcasting Corp. approved by FCC July 20, 1977 (Vol. 16:11; 17:32). Transfer of control to WBC Broadcasting Inc. approved by FCC April 16, 1984 (Vol. 23:39, 52; 24:14, 16). Resumed full-time commercial operation June 1, 1985. Sale to USA Broadcasting by Wometco Enterprises Inc. approved by FCC September 19, 1986 (Vol. 26:32, 45). Sale to present owner by USA Broadcasting approved by FCC May 21, 2001.

Represented (legal): Shaw Pittman.

Personnel:

Cristina Schwarz, Vice President & General Manager.

Evelyn Mercado, Operations Manager

Michelle Liebowitz, Director of Sales

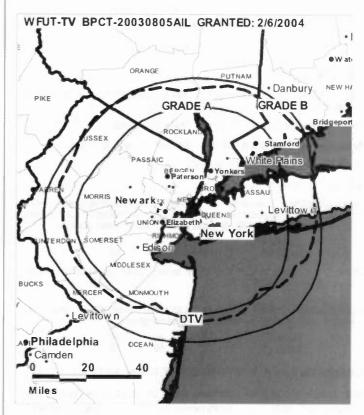
Chuck Chiocco, General Sales Manager.

Angela Mancayo-Yera, Local Sales Manager.

Joseph Sebolao, Local Sales Manager.

Norma Morato, News Director

Dave Barth, Chief Engineer.



© 2005 Warren Communications News

Morris Marotta, Controller & Station Manager.

Maria Lopez, Program Manager.

Miriam Coletta, Promotions Director.

Carmen Lobelo, Traffic Manager.

Frank Miranda, Public Relations Director.

Rates: On request.

City of License: Newark, NJ. Station DMA: New York, NY. Rank: 1.

Circulation © 2004 Nielsen. Coverage based on Nielsen study

Average Weekly Circulation (2004)

Average Daily Circulation (2004)

GrandTotal	Cable	Non-cable	Total
	TV Households	TV Households	TV Households
EstImated Station Totals * Average Weekly Circulation (2004) Average Daily Circulation (2004)	667,240 61,426	486,850 46,105	1,154,090 107,531 48,563
Station OMA Total	Cable	Non-cable	Total
	TV Households	TV Households	TV Households
Estimated Station Totals *	667.240	486.850	1 154 090

^{*}Estimated station totals are sums of the Nielsen TV and Cable TV household estimates for each county in which the station registers viewing of more than 5% as per the Nielsen Survey Methods.

61,426

46,105

107,531

48.563

New York - New York-Paterson, New Jersey

WXTV Ch. 41

Network Service: UNV

Licensee: WXTV License Partnership GP, 1999 Avenue of the Stars, Suite 3050, Los Angeles, CA 90067.

Studio: 500 Frank W. Burr Blvd., 6th Floor, Teaneck, NJ 07666.

Mailing Address: 500 Frank W. Burr Blvd., 6th Floor, Teaneck, NJ 07666.

Phone: 201-287-4141. Fax: 201-287-9422.

Web Site: http://www.univision.com

Technical Facilities: Channel No. 41 (632-638 MHz). Authorized power: 2340-kw max. & 2140-kw horizontal visual, 324-kw & 214-kw horizontal aural. Antenna: 1381-ft above av. terraln, 1385-ft. above ground, 1437-ft. above sea level.

Latitude 40° 44' 54 Longitude 73° 59' 10

Holds CP for change to 1381-ft above av. terrain, 1384-ft. above ground, 1434-ft. above sea level; BPCT-20000202AAJ.

Digital Facilities: Channel No. 40 (626-632 MHz). Power: 300-kw max. visual. Antenna: 1381-ft above av. terrain, 1384-ft. above ground.

Latitude 40° 44' 54' Longitude 73° 59' 10'

FCC Digital File Number: BPCDT-19991028AEW. Granted: July 27, 2001.

Note: Latitude and longitude coordinates shown are based on the North American Datum of 1927 (NAD 27) as currently required by the Mass Media Bureau of the FCC.

Satellite Earth Stations: Transmitter Harris; Scientific-Atlanta, 4.6-meter; Scientific-Atlanta, 10-meter.

News Services: UPI. AP

Ownership: Univision Communications Inc. (Group Owner).

Began Operation: August 4, 1968. Merger of Trans-Tel Corp. with Spanish International Communications approved by FCC December 26, 1972. Sale to Hallmark Cards by Spanish International Communications approved by FCC June 12, 1987. Sale to Perenchio TV (later Univision Communications Inc.) approved by FCC September 23, 1992 (Television Digest, Vol. 32:40).

Represented (sales): Univision Communications Inc.

Represented (legal): Shaw Pittman.

Represented (engineering): Denny & Associates PC.

Personnel:

Cristina Schwarz, Vice President & General Manager.

Michelle Liebowitz, Vice President & Sales Director.

Bashir Kalisa, Station Manager & Controller.

Chuck Chiocco, General Sales Manager

Angela Mancayo-Yera, Local Sales Manager.

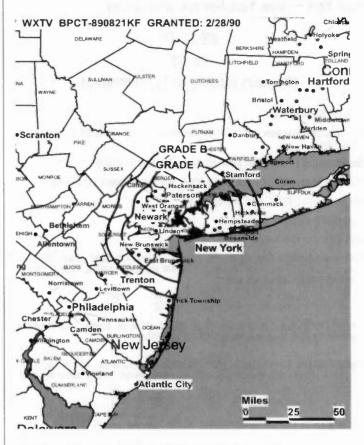
Peggy Zambrano, National Sales Manager.

Norma Morato, News Director.

Mark Duval, Marketing Director & New Business Development Manager.

Dave Barth, Chief Engineer.

Diana Diaz, Communications Director.



© 2005 Warren Communications News

Miriam Coletta, Promotion Director.

Mimi Berry, Research Director.

Evelyn Mercado, Operations Manager.

Maria Lopez, Program Director.

Rates: On request.

City of License: Paterson, NJ. Station DMA: New York, NY. Rank: 1

Circulation © 2004 Nielsen. Coverage based on Nielsen study

TV Households	Non-cable TV Households	Total TV Households
3,383,470 364,872	894,530 129,911	4,278,000 494,783 320,400
Cable TV Households	Non-cable TV Households	Total TV Households
3,383,470 364,872	887,460 128,935	4,270,930 493,807 320,379
Cable TV Households	Non-cable TV Households	Total TV Households
0	7,070 976	7,070 976 21
	TV Households 3,383,470 364,872 Cable TV Households 3,383,470 364,872 Cable TV Households 0	TV Households TV Households 3,383,470 894,530 364,872 129,911 Cable TV Households TV Households 3,383,470 887,460 364,872 128,935 Cable TV Households TV Households 0 7,070

^{*}Estimated station totals are sums of the Nielsen TV and Cable TV household estimates for each county in which the station registers viewing of more than 5% as per the Nielsen Survey Methods.

New York -- New York-Paterson, New Jersey

WXTV-DT

Ch. 40

Network Service: UNV.

Grantee: WXTV License Partnership GP, 1999 Avenue of the Stars, Suite 3050, Los

Angeles, CA 90067.

Studio: 500 Frank W. Burr Blvd., 6th Floor, Teaneck, NJ 07666.

Malling Address: 500 Frank W. Burr Blvd., 6th Floor, Teaneck, NJ 07666.

Phone: 310-556-7600; 201-287-4141. Fax: 201-287-9427.

Technical Facilities: Channel No. 40 (626-632 MHz). Authorized power: 300-kw max. visual. Antenna: 1381-ft above av. terrain, 1384-ft. above ground.

Latitude Longitude

40° 73° 441 591

10"

Note: Latitude and longitude coordinates shown are based on the North American Datum of 1927 (NAD 27) as currently required by the Mass Media Bureau of the FCC.

Ownership: Univision Communications Inc. (Group Owner).

Began Operation: Station operating under Special Temporary Authority; no on-air date

Personnel:

Christina Schwarz, General Manager.

Mark Duvall, Marketing Director.

Miriam Coletta, Promotion Director.

Mimi Berry, Research Director.

Bashir Kalisa, Station Manager & Controller.

Diana Diaz, Communications Director.

Evelyn Mercado, Operations Manager.

Michelle Liebowltz, Vice President Sales Director.

Angela Mancayo-Yera, Local Sales Manager.

Chuck Chiocco, General Sales Manager.

Peggy Zambrano, National Sales Manager.

Norma Morato, News Director.

David Barph, Chief Engineer.

Maria Lopez, Program Director.

City of License: Paterson, NJ. Station DMA: New York, NY. Rank: 1.

WWOR-TV Ch. 9

Network Service: UPN

Licensee: Fox Television Stations Inc., 5151 Wisconsin Ave. NW, Washington, DC 20016.

Studio: 9 Broadcast Plaza, Secaucus, NJ 07096.

Mailing Address: 9 Broadcast Plaza, Secaucus, NJ 07096.

Phone: 201-348-0009. Fax: 201-330-2190

E-mall: newsdirector@wwortv.com Web Site: http://www.upn9.com

Technical Facilities: Channel No. 9 (186-192 MHz). Authorized power: 47.9-kw visual, 4.79-kw aural. Antenna: 1640-ft above av. terrain, 1729-ft. above ground, 1741-ft. above sea level.

Latituda

Latitude 40° 42' 43" Longitude 74° 00' 49"

Requests CP for change to 121-kw visual, 1335-ft above av. terrain, 1325-ft. above ground, 1378-ft. above sea level; lat. 40° 44' 54", long. 73° 59' 10", BPCT-20040225AAQ.

Digital Facilities: Channel No. 38 (614-620 MHz). Power: 143-kw max. visual. Antenna: 1470-ft above av. terrain, 1493-ft. above ground, 1506-ft. above sea level.

> Latitude 40° 42' 43' Longitude 74° 00' 49'

FCC Digital File Number: BPCDT-990304KE. Granted: June 25, 1999.

Note: Latitude and longitude coordinates shown are based on the North American Datum of 1927 (NAD 27) as currently required by the Mass Media Bureau of the FCC.

Multichannel TV Sound: Stereo and separate audio program.

Satellite Earth Stations: Transmitter Larcan; Radiation Systems, 2.8-meter Ku-band; Vertex, 6.1-meter C-band; Vertex, 6.1-meter Ku-band; Microdyne, Harris, Drake receivers.

News Services: Conus, CNN Newsource, AP.

Ownership: Fox Television Stations Inc. (Group Owner).

Began Operation: October 5, 1949. In January 1952, R. H. Macy Co. merged ownership with Thomas S. Lee Enterprises Inc., Macy Co. retaining 10%. in December 1955, Macy sold its interest to General Tire & Rubber Co., the latter setting up a parent holding firm, RKO General Inc., for both broadcasting and RKO Radio Plctures (Television Digest, Vol. 7:41, 46; 8:3; 11:48, 51). Sale to MCA by RKO General approved by FCC November 25, 1986 (Vol. 26:29, 48; 27:13). Spun off to shareholders as Pinelands Inc. (Vol. 30:40, 53; 31:1). Transfer to BHC Communications Inc. approved by FCC August 18, 1992 (Vol. 32:26, 34, 35, 47). Sale to present owner by BHC Communications Inc. approved by FCC July 23, 2001 (Vol. 40:34; 41:31).

Represented (sales): United Television Sales.

Personnel:

Douglas Land, Vice President & General Counsel.

James Clayton, General Manager.

Brenda Woodman, General Sales Manager.

Barry Margolis, Local Sales Manager.

Steve Jacobs, Local Sales Manager.

Paul Wilson, National Sales Manager.

Chuck Fleming, Sales & Marketing Manager.

Rick Miner, Executive Director, Production & Engineering.

Dan Carlin, Program & Creative Services Manager.



© 2005 Warren Communications News

Cliff Paulson, Account Executive

Joseph Plantamura, Facilities Director.

Penny Pinsker, Community Affairs & Special Projects Director.

Al Shjarback, Engineering Director.

Norman Roth, Human Resources Director.

Scott Matthews, Vice President, News.

Rates: On request.

City of License: Secaucus, NJ. Station DMA: New York, NY. Rank: 1.

Circulation © 2004 Nielsen. Coverage based on Nielsen study

GrandTotal	Cable	Non-cable	Total
	TV Households	TV Households	TV Households
Estimated Station Totals * Average Weekly Circulation (2004) Average Daily Circulation (2004)	7,049,820 1,798,337	1,566,820 517,783	8,616,640 2,316,120 744,527

Station DMA Total	Cable	Non-cable	Total
	TV Households	TV Households	TV Households
Estimated Station Totals * Average Weekly Circulation (2004) Average Daily Circulation (2004)	6,032,670 1,656,392	1,324,420 499,359	7,357,090 2,155,751 707,741

Other DMA Total	Cable	Non-cable	Total
	TV Households	TV Households	TV Households
Estimated Station Totals * Average Weekly Circulation (2004) Average Daily Circulation (2004)	1,017,150 141,945	242,400 18,424	1,259,550 160,369 36,786

^{*}Estimated station totals are sums of the Nielsen TV and Cable TV household estimates for each county in which the station registers viewing of more than 5% as per the Nielsen Survey Methods.

WPTZ Ch. 5

(Operates satellite WNNE, Hartford, VT-Hanover, NH)

Network Service: NBC

Licensee: Hearst-Argyle Stations Inc., 888 7th Ave., New York, NY 10106.

Studios: 553 Roosevelt Hwy., Colchester, VT 05446; 5 Television Dr., Plattsburgh, NY 12901

Mailing Address: 5 Television Dr., Plattsburgh, NY 12901.

Phone: 518-561-5555; 802-655-5455. Fax: 518-561-5940

E-mail: news@thechamplainchannel.com

Web Site: http://www.thechamplainchannel.com

Technical Facilities: Channel No. 5 (76-82 MHz). Authorized power: 25.1-kw visual, 4.27-kw aural. Antenna: 1990-ft above av. terrain, 977-ft. above ground, 3052-ft. above sea level.

Latitude 44° 34' 26" Longitude 73° 40' 29"

Transmitter: Terry Mountain.

Digital Facilities: Channel No. 14 (470-476 MHz). Power: 650-kw max. visual. Antenna: 2762-ft above av. terrain, 148-ft. above ground, 4160-ft. above sea level.

Latitude 44° 31' 33" Longitude 72° 48' 54"

FCC Digital File Number: BPCDT-19991020ACA. Granted: October 27, 2003.

Note: Latitude and longitude coordinates shown are based on the North American Datum of 1927 (NAD 27) as currently required by the Mass Media Bureau of the FCC.

Multichannel TV Sound: Stereo only.

Satellite Earth Station: Transmitter NEC; ADM, 6.1-meter; Scientific-Atlanta receivers.

News Service: AP.

Ownership: Hearst-Argyle Television Inc. (Group Owner).

Began Operation: December 8, 1954. Station, along with Sunrise Television's KSBW & WNNE, was swapped for Hearst-Argyle's WDTN & WNAC-TV (Television Digest, Vol. 38:8). FCC approved deal July 1, 1998. In 1997, Sunrise Television purchased station from Sinclair Communications. Sinclair purchased station through trustee William G. Evans after News Corp. had bought Heritage Communications (Vol. 37:12, 29, 32). Merger of Rollins Communications with Heritage Communications approved by FCC February 9, 1987 (Vol. 26:20, 23). Sale to Rollins Communications by Carl F. Stohn group approved by FCC March 28, 1956 (Vol. 12:7, 13).

Represented (sales): Eagle Television Sales.

Represented (legal): Brooks, Pierce, McLendon, Humphrey & Leonard

Personnel:

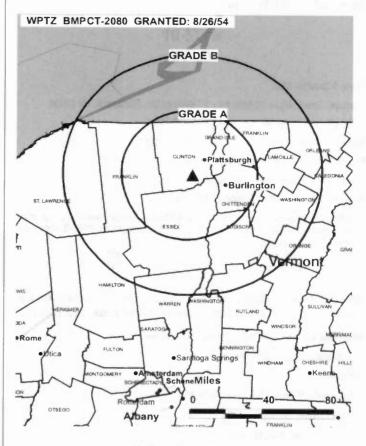
Paul Sands, President & General Manager.

Bruce Lawson, General Sales Manager.

Joe Krone, Operations Manager.

Andrew Lombard, Chief Engineer.

Andy Wormser, News Director



© 2005 Warren Communications News

James Gratton, Production Manager.

Susan Acklen, Promotion Manager.

Rates: On request.

City of License: Plattsburgh. Station DMA: Burlington, VT-Plattsburgh, NY. Rank: 90.

Circulation © 2004 Nielsen, Coverage based on Nielsen study,

GrandTotal	Cable	Non-cable	Total
	TV Households	TV Households	TV Households
Estimated Station Totals * Average Weekly Circulation (2004) Average Dally Circulation (2004)	163,440 109,763	149,530 57,042	312,970 166,805 94,287
Station DMA Total	Cable	Non-cable	Total
	TV Households	TV Households	TV Households
Estimated Station Totals * Average Weekly Circulation (2004) Average Daily Circulation (2004)	135,730 97,959	136,720 56,222	272,450 154,181 88,250
Other DMA Total	Cable	Non-cable	Total
	TV Households	TV Households	TV Households
Estimated Station Totals * Average Weekly Circulation (2004) Average Daily Circulation (2004)	27,710 11,804	12,810 820	40,520 12,624 6,037

^{*}Estimated station totals are sums of the Nielsen TV and Cable TV household estimates for each county in which the station registers viewing of more than 5% as per the Nielsen Survey Methods.

WPTZ-DT Ch. 14

Network Service: NBC

Licensee: Hearst-Argyle Stations Inc., 5 Television Dr., Plattsburgh, NY 12901.

WPTZ-DT: 553 Roosevelt Hwy., Colchester, VT 05446. Mailing Address: 5 Television Dr., Plattsburgh, NY 12901.

Phone: 518-561-5555. Fax: 518-561-5940. E-mail: news@thechamplaInchannel.com Web Site: http://www.thechamplainchannel.com

Technical Facilities: Channel No. 14 (470-476 MHz). Authorized power: 650-kw max. visual. Antenna: 2762-ft above av. terrain, 148-ft. above ground, 4160-ft. above sea

level.

Latitude Longitude 44° 72° 311 33"

Note: Latitude and longitude coordinates shown are based on the North American Datum of 1927 (NAD 27) as currently required by the Mass Media Bureau of the FCC

Ownership: Hearst-Argyle Television Inc. (Group Owner)

Represented (sales): Eagle Television Sales.

Personnel:

Paul Sands, President & General Manager.

Bruce Lawson, General Sales Manager.

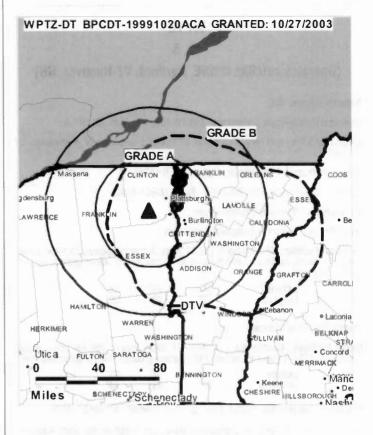
Joe Krone, Operations Manager.

Andrew Lombard, Chief Engineer.

Andy Wormser, News Director.

James Gratton, Production Manager.

Susan Acklen, Promotion Manager,



© 2005 Warren Communications News

City of License: Plattsburgh. Station DMA: Burlington, VT-Plattsburgh, NY. Rank: 90 Nielsen Data: Not available.

WTBY-DT Ch. 27

Network Service: TBN.

Licensee: Trinity Broadcasting of New York Inc., 2442 Michelle Dr., Tustin, CA 92780.

Mailing Address: 11 Merritt Blvd., Box 534, Fishkill, NY 12524.

Phone: 845-896-4610. Fax: 845-896-4614.

E-mail: wtby@tbn.org

Web Site: http://www.tbn.org

Requests modification of CP for change to 800-kw max. visual, 1174-ft above av. terrain, 176-ft. above ground, 1586-ft. above sea level; lat. 41° 29' 20", long. 73° 56' 53.3", BMPCDT-20020618AAD.

Note: Latitude and longitude coordinates shown are based on the North American Datum of 1927 (NAD 27) as currently required by the Mass Media Bureau of the FCC.

Ownership: Trinity Broadcasting Network Inc. (Group Owner).

Began Operation: Station operating; no on-air date

Personnel:

Grace Cephas, Station Manager.

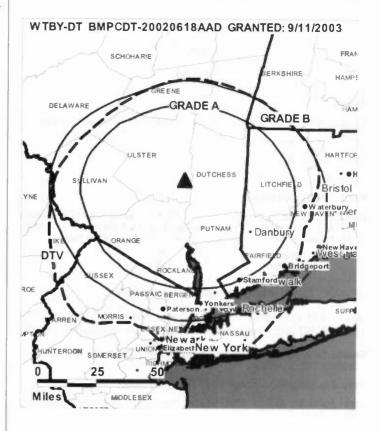
Paul Swartzendruber, Chief Engineer.

Brittain Cephas, Producer.

Paul Mitchell, Community Affairs Director.

Lou Cancel, Traffic Manager.

City of License: Poughkeepsie. Station DMA: New York, NY. Rank: 1.



© 2005 Warren Communications News

WTBY-TV (formerly WTBY) Ch. 54

Network Service: TBN.

Licensee: Trinity Broadcasting Network Inc., 2442 Michelle Dr., Tustin, CA 92780.

Studio: 11 Merritt Blvd., Fishkill, NY 12524.

Mailing Address: Box 534, Fishkill, NY 12524.

Phone: 845-896-4610. Fax: 845-896-4614.

Web Site: http://www.tbn.org

Technical Facilities: Channel No. 54 (710-716 MHz). Authorized power: 5000-kw max. & 1860-kw horizontal visual, 250-kw & 93-kw horizontal aural. Antenna: 1608-ft above av. terrain, 869-ft. above ground, 1972-ft. above sea level.

Latitude 41° 43' 09 Longitude 73° 59' 47

Transmitter: Illinois Mountain near Highlands in Ulster County.

Note: Latitude and longitude coordinates shown are based on the North American Datum of 1927 (NAD 27) as currently required by the Mass Media Bureau of the FCC.

Satellite Earth Station: Transmitter Comark; Scientific-Atlanta, 7-meter C-band; Scientific-Atlanta receivers.

Ownership: Trinity Broadcasting Network Inc. (Group Owner).

Began Operation: April 19, 1981. Sale to present owner by Family Television Inc. approved by FCC June 2, 1982.

Personnel:

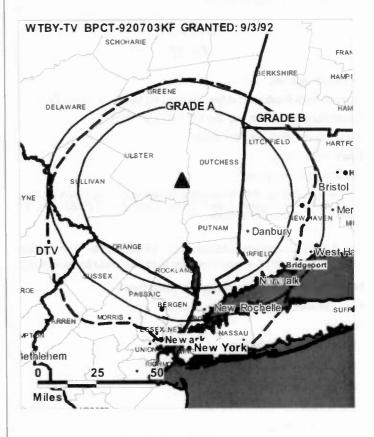
Grace Cephas, Station Manager.

Paul Swartzendruber, Chief Englneer.

Paula Mitchell, Community Affairs Director.

Brittain Cephas, Producer.

Lou Cancel, Traffic Manager.



© 2005 Warren Communications News

Highest 30 Sec. Rate: \$95.

City of License: Poughkeepsie. Station DMA: New York, NY. Rank: 1.

WLNY Ch. 55

Network Service: IND.

Licensee: WLNY-TV, 270 S. Service Rd., Suite 55, Melville, NY 11747-2337.

Studio: 270 S. Service Rd., Suite 55, Melville, NY 11747-2337.

Mailing Address: Suite 55, 270 S. Service Rd., Melville, NY 11747-2337.

Phone: 631-777-8855. Fax: 631-777-8180.

E-mail: scullen@wlnytv.com

Web Site: http://www.wlnytv.com

Technical Facilities: Channel No. 55 (716-722 MHz). Authorized power: 5000-kw max. & 474-kw horizontal visual, 500-kw & 47.4-kw horizontal aural. Antenna: 700-ft above av. terrain, 637-ft. above ground, 731-ft. above sea level.

Latitude 40° 53' 50' 50' 56' 56'

Transmitter: 315 Wading River Hollow Rd., Rldge.

Digital Facilities: Channel No. 57 (728-734 MHz). Power: 500-kw max. visual. Antenna: 594-ft above av. terrain, 575-ft. above ground, 90-ft. above sea level.

Latitude 40° 53' 50" Longitude 72° 54' 56"

FCC Digital File Number: BMPCDT-20000501AAL. Granted: March 26, 2001

Note: Latitude and longitude coordinates shown are based on the North American Datum of 1927 (NAD 27) as currently required by the Mass Media Bureau of the FCC.

Satellite Earth Statlons: Transmitter Comark; RCA, Ku-band; Vertex, 4.8-meter C-band.

Ownership: WLNY-TV Inc. (Group Owner),

Began Operation: April 28, 1985.

Represented (legal): Cohn & Marks.

Personnel:

Marvin Chauvin, Chief Executive Officer & Program Director.

David Feinblatt, President & General Manager.

Gerard Diorio, Operations Manager.

Elliott Simmons, Vice President & Director of Sales.

Andrew H. Starr, National Sales Manager.

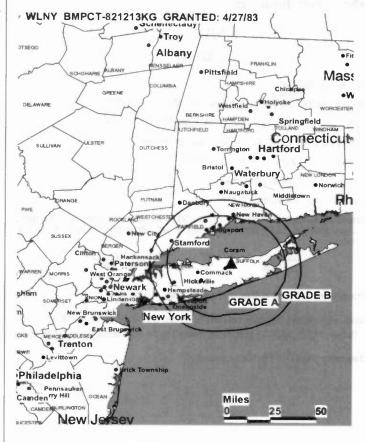
Rick Belyea, News Director.

Richard Mulliner, Engineering & Information Technology Director.

Cathy Burkas, Business Manager.

John Lorefice, Marketing & Promotion Director.

Debble Ortiz, Production Director.



© 2005 Warren Communications News

Maureen Robinson, Traffic Manager.

Janet Greeley, Office Manager.

Highest 30 Sec. Rate: \$2500.

GrandTotal

City of License: Riverhead. Station DMA: New York, NY. Rank: 1.

Circulation © 2004 Nielsen. Coverage based on Nielsen study

	TV Households	TV Households	TV Households
Estimated Station Totals * Average Weekly Circulation (2004) Average Daily Circulation (2004)	4,947,420 626,694	212,030 16,208	5,159,450 642,902 166,107
Station OMA Total	Cable	Non-cable	Total
	TV Households	TV Households	TV Households
Estimated Station Totals * Average Weekly Circulation (2004)	4,947,420	212,030	5,159,450
	626,694	16,208	642,902

Cable

Non-cable

Total

^{*}Estimated station totals are sums of the Nielsen TV and Cable TV household estimates for each county in which the station registers viewing of more than 5% as per the Nielsen Survey Methods.

WLNY-DT Ch. 57

Network Service: IND.

Grantee: WLNY-TV Inc., 270. S. Service Rd., Melville, NY 11747. Studio: 270 S. Service Road, Suite 55, Melville, NY 11747-2337.

Mailing Address: 270 S. Service Rd., Suite 55, Melville, NY 11747-2337.

Phone: 631-777-8855. Fax: 631-777-8180.

E-mail: scullen@wlnytv.com

Web Site: http://www.wlnytv.com

Technical Facilities: Channel No. 57 (728-734 MHz). Authorized power: 500-kw max. visual. Antenna: 594-ft above av. terraln, 575-ft. above ground, 90-ft. above sea

level.

Latitude 40° 53' 50 Longitude 72° 54' 56

Transmitter: 315 Wading River Hollow Rd., Ridge.

Note: Latitude and longitude coordinates shown are based on the North American Datum of 1927 (NAD 27) as currently required by the Mass Media Bureau of the FCC.

Ownership: WLNY-TV Inc. (Group Owner).

Began Operation: May 1, 2002. Standard Definition. Operating under Special Temporary Authority at 30.9-kw max. visual.

Personnel:

Marvin R. Chauvin, Chief Executive Officer & Program Director.

David Feinblatt, President & General Manager.

Gerard Diorio, Operations Manager.

Elliot Simmons, Vice President & Director of Sales.

Andrew Starr, National Sales Manager.

Rick Belyea, News Director.

Richard Mulliner, Chief Engineer.

Cathy Burkas, Business Manager.

John Lorefice, Promotion Director.

Debbie Ortiz, Production Director.

Maureen Robinson, Traffic Manager.

Janet Greeley, Office Manager.

City of License: Riverhead. Station DMA: New York, NY. Rank: 1.

WHEC-DT Ch. 58

Network Service: NBC.

Grantee: Hubbard Broadcasting Inc., 3415 University Ave., St. Paul, MN 55114.

Studio: 191 East Ave., Rochester, NY 14604.

Mailing Address: 191 East Ave., Rochester, NY 14604.

Phone: 585-546-5670. Fax: 585-454-7433.

E-mail: amold.klinsky@10nbc.com Web Site: http://www.10nbc.com

Technical Facilities: Channel No. 58 (734-740 MHz). Authorized power: 1000-kw

max. visual. Antenna: 925-ft above av. terrain, 246-ft. above ground.

Latitude Longitude 43°

08' 35' 07"

Note: Latitude and longitude coordinates shown are based on the North American Datum of 1927 (NAD 27) as currently required by the Mass Media Bureau of the FCC.

Ownership: Hubbard Broadcasting Inc. (Group Owner).

Began Operation: Station operating under Special Temporary Authority; no on-air date

Represented (sales): Petry Television Inc.

Personnel:

Arnold Klinsky, Vice President & General Manager.

Joseph Fazio, General Sales Manager.

Marilynn Garbarino, Local Sales Manager.

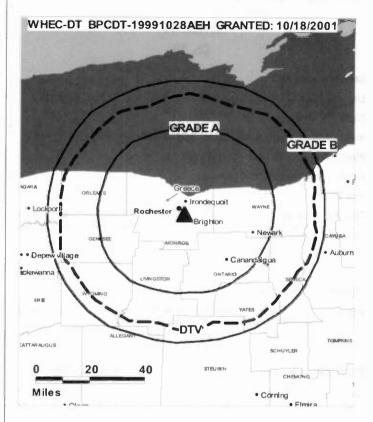
Michael Scoppa, National Sales Manager.

Adam Bradshaw, News Director.

John Walsh, Chief Engineer.

Joseph LaFornara, Business Manager.

Terry Fauth, Program Director.



© 2005 Warren Communications News

Kevin Kalvitis, Promotion Director.

Lynn Eason, Research Director.

Sherron Sheridan, Traffic Manager.

City of License: Rochester. Station DMA: Rochester, NY. Rank: 75.

WHEC-TV Ch. 10

Network Service: NBC.

Licensee: Hubbard Broadcasting Inc., 3415 University Ave., St. Paul, MN 55114.

Studio: 191 East Ave., Rochester, NY 14604.

Mailing Address: 191 East Ave., Rochester, NY 14604.

Phone: 585-546-5670. Fax: 585-454-7433

E-mail: amold.klinsky@nbc10.com

Web Site: http://www.10nbc.com

Technical Facilities: Channel No. 10 (192-198 MHz). Authorized power: 316-kw visual, 39.8-kw aural. Antenna: 505-ft above av. terrain, 346-ft. above ground, 1026-ft. above sea level.

JOYC SCA ICYCI.

Latitude 43° 08' 07" Longitude 77° 35' 02"

Transmitter: Pinnacle Hill.

Digital Facilities: Channel No. 58 (734-740 MHz). Power: 1000-kw max. visual. Antenna: 925-ft above av. terrain, 246-ft. above ground.

FCC Digital File Number: BPCDT-19991028AEH, Granted: October 18, 2001.

Note: Latitude and longitude coordinates shown are based on the North American Datum of 1927 (NAD 27) as currently required by the Mass Media Bureau of the FCC.

Multichannel TV Sound: Stereo only.

News Services: Conus, Sports News Satellite, NBC News Channel, CQI Sports Ticker, AP.

Ownership: Hubbard Broadcasting Inc. (Group Owner)

Began Operation: November 1, 1953. Initial broadcast was as a time-share outlet on Ch. 10 with WVET-TV. It acquired WVET-TV's half of the channel and became a full time outlet following FCC approval of the transfer on August 1, 1961 (Television Digest, Vol. 17:5, 7, 32). Sale to BENI by Gannett Co. approved by FCC June 7, 1979 (Vol. 18:20; 19:24). Sale to Viacom owner approved by FCC October 18, 1983. Hubbard Broadcasting acquired station along with WNYT(TV), Albany in exchange for WTOG-TV, St. Petersburg-Tampa. FCC approved swap September 19, 1996 (Vol. 36:35).

Represented (sales): Petry Television Inc.

Personnel:

Arnold Klinsky, Vice President & General Manager.

Joseph Fazio, General Sales Manager.

Marilynn Garbarino, Local Sales Manager.

Michael Scoppa, National Sales Manager.

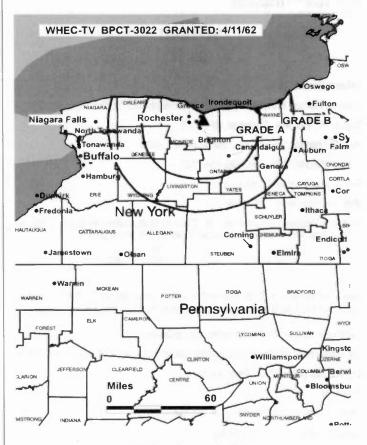
Adam Bradshaw, News Director.

John Walsh, Chief Engineer.

Joseph LaFornara, Business Manager.

Terry A. Fauth, Program Director.

Kevin Kalvitls, Promotion Director.



© 2005 Warren Communications News

Lynn Eason, Research Director

Sherron Sheridan, Traffic Manager.

Rates: On request.

City of License: Rochester. Station DMA: Rochester, NY. Rank: 75.

Circulation © 2004 Nielsen, Coverage based on Nielsen study

GrandTotal	Cable TV Households	Non-cable TV Households	Total TV Households
Estimated Station Totals * Average Weekly Circulation (2004) Average Daily Circulation (2004)	368,070 240,976	149,450 81,822	517,520 322,798 177,175
Station OMA Total	Cable	Non-cable	Total

Estimated Station Totals * 288,010 107,340 395,350 Average Weekly Circulation (2004) 216,591 74,143 290,734 Average Daily Circulation (2004) 162,066	Station UMA Total	TV Households	TV Households	TV Households
	Average Weekly Circulation (2004)			290,734

Other OMA Total	Cable	Non-cable	Total
	TV Households	TV Households	TV Households
Estimated Station Totals * Average Weekly Circulation (2004) Average Dally Circulation (2004)	80,060 24,385	42,110 7,679	122,170 32,064 15,109

^{*}Estimated station totals are sums of the Nielsen TV and Cable TV household estimates for each county in which the station registers viewing of more than 5% as per the Nielsen Survey Methods.

WOKR

Network Service: ABC.

Licensee: Central NY News Inc., 1155 Connecticut Ave. NW, c/o Rubin, Winston, Suite 600, Washington, DC 20036.

Studio: 4225 W. Henrietta Rd., Rochester, NY 14623.

Mailing Address: Box 20555, Rochester, NY 14602-0555.

Phone: 585-334-8700. Fax: 585-359-1570.

E-mail: kbeckwith@wokr13.tv

Web Site: http://www.iknowrochester.com

Technical Facilities: Channel No. 13 (210-216 MHz). Authorized power: 316-kw visual, 47.9-kw aural. Antenna: 499-ft above av. terrain, 318-ft. above ground, 991-ft. above sea level.

Latitude 43° 08' 07" Longitude 77° 35' 03"

Transmitter: Pinnacle Hill, Brighton.

Digital Facilities: Channel No. 59 (740-746 MHz). Power: 1000-kw max. visual. Antenna: 469-ft above av. terrain, 328-ft. above ground.

Latitude 43° 08' 07" Longitude 77° 35' 03"

FCC Digital File Number: BPCDT-19991101AGM. Granted: May 08, 2002

Note: Latitude and longitude coordinates shown are based on the North American Datum of 1927 (NAD 27) as currently required by the Mass Media Bureau of the FCC.

Satellite Earth Stations: Transmitter RCA; Andrew, 4.5-meter C-band; Simulsat, 7-meter C-band; Andrew, 7.3-meter C-band; Standard Components, Harris receivers.

News Services: UPI, CNN Newsource, Bloomberg TV, AP.

Ownership: Clear Channel Communications Inc. (Group Owner).

Began Operation: September 15, 1962. Started as an Interim operation owned equally by 8 applicants for Ch. 13. FCC granted application of Flower City TV Corp. August 3, 1967 (Television Digest, Vol. 7:32). Flower City began operation after March 1, 1970. Sale to Post Corp. approved by FCC August 15, 1977 (Vol. 17:16). Sale to Gillett Holdings approved by FCC June 19, 1984. Sale to Falmouth Broadcasting approved by FCC February 8, 1990 but not consummated. Sale to VS & A-Hughes Inc. approved by FCC May 15, 1991 (Vol. 31:13). Sale to Guy Gannett Communications Inc. approved by FCC January 31, 1995. Sale to Sinclair Communications Inc., who subsequently sold station to The Ackerley Group, approved by FCC April 12, 1999 (Vol. 38:36, 37). In stock swap, Clear Channel Broadcasting Inc. acquired The Ackerley Group. FCC approved deal May 29, 2002 (Vol. 41:42, 42:22).

Represented (sales): Blair Television.

Represented (legal): Rubin, Winston, Diercks, Harris & Cooke LLP.

Personnel:

Kent Beckwith, Vice President & General Manager

Carol Nolan, General Sales Manager.

David DiProsa, Local Sales Manager.

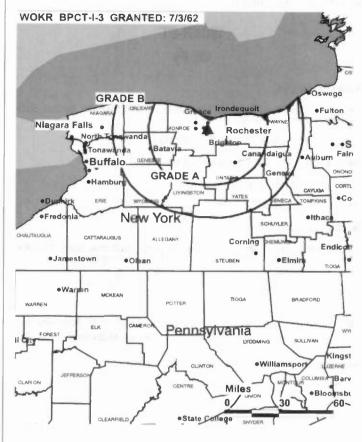
Mark Zeger, National Sales Manager.

Chuck Samuels, News Director.

Ted McWharf, Engineering Co-Manager.

Stan Manson, Engineering Co-Manager,

Alicia Manuse, Program Assistant.



© 2005 Warren Communications News

Jeff Starkweather, Marketing Director

Craig D. Heslor, Production Manager

Cathy Hughes, Traffic Assistant.

Charlotte Clarke, Public Affairs Director.

Rates: On request

City of License: Rochester. Station DMA: Rochester, NY. Rank: 75.

Circulation © 2004 Nielsen. Coverage based on Nielsen study

GrandTotal	Cable	Non-cable	Total
	TV Households	TV Households	TV Households
Estimated Station Totals * Average Weekly Circulation (2004) Average Daily Circulation (2004)	368,070 219,931	127,840 74,805	495,910 294,736 153,732
Station DMA Total	Cable	Non-cable	Total
	TV Households	TV Households	TV Households
Estimated Station Totals * Average Weekly Circulation (2004) Average Daily Circulation (2004)	288,010 201,936	107,340 69,808	395,350 271,744 143,996
Other OMA Total	Cable	Non-cable	Total
	TV Households	TV Households	TV Households
Estimated Station Totals * Average Weekly Circulation (2004) Average Daily Circulation (2004)	80,060 17,995	20,500 4,997	100,560 22,992 9,736

^{*}Estimated station totals are sums of the Nielsen TV and Cable TV household estimates for each county in which the station registers viewing of more than 5% as per the Nielsen Survey Methods.

WOKR-DT Ch. 59

Network Service: ABC.

Grantee: Central NY News Inc., 1155 Connecticut Ave. NW, c/o Rubin, Winston, Suite 600, Washington, DC 20036.

Studio: 4225 W. Henrietta Rd., rochester, NY 14623

Malling Address: Box 20555, Rochester, NY 14602-0555.

Phone: 585-334-8700. Fax: 585-359-1570.

E-mail: kbeckwith@work13.tv
Web Site: http://www.wokr13.tv

Technical Facilities: Channel No. 59 (740-746 MHz). Authorized power: 1000-kw

max. visual. Antenna: 469-ft above av. terrain, 328-ft. above ground.

Latitude Longitude 43°

08' 35' 07" 03"

Note: Latitude and longitude coordinates shown are based on the North American Datum of 1927 (NAD 27) as currently required by the Mass Media Bureau of the FCC.

Ownership: Clear Channel Communications Inc. (Group Owner).

Began Operation: Station operating under Special Temporary Authority; no on-air date

Represented (sales): Blair Television.

Represented (legal): Rubin, Winston, Diercks, Harris & Cooke LLP.

Personnel:

Kent Beckwith, Vice President & General Manager.

Oavid LiProsa, Local Sales Manager.

Mark Zeger, National Sales Manager.

Chuck Samuels, News Director.

Ted McWarf, Engineering Co-Manager.

Stan Manson, Engineering Co-Manager.

Alicia Manuse, Program Assistant.

Jeff Starkweather, Marketing Director.

Craig D. Heslor, Production Manager.

Cathy Hughes, Traffic Assistant.

Charlotte Clark, Public Affairs Director.

City of License: Rochester. Station DMA: Rochester, NY. Rank: 75.

WROC-DT Ch. 45

Network Service: CBS.

Grantee: Nexstar Finance Inc., 909 Lake Carolyn Pkwy., Suite 1450, Irving, TX 75039.

Studio: 201 Humboldt St., Rochester, NY 14610.

Mailing Address: 201 Humboldt St., Rochester, NY 14610.

Phone: 585-288-8400. Fax: 585-288-7679.

E-mail: tbusch@wroctv.com

Web Site: http://www.wroctv.com

Technical Facilities: Channel No. 45 (656-662 MHz). Authorized power: 891-kw max.

visual. Antenna: 433-ft above av. terrain, 236-ft. above ground.

Latitude Longitude 43°

08'

0

35'

Note: Latitude and longitude coordinates shown are based on the North American Datum of 1927 (NAD 27) as currently required by the Mass Media Bureau of the FCC.

Ownership: Nexstar Broadcasting Group Inc. (Group Owner).

Represented (legal): Drinker Biddle & Reath LLP.

Represented (sales): Blair Television.

Personnel:

Timothy Busch, Vice President & General Manager.

Sue Dobmeier, Promotion Manager.

Dan McCarte, Traffic Manager.

Con Loy, Station Manager.

John Martin, General Sales Manager.

Bob Kirk, News Director.

Eric Melenbacker, Chief Engineer.

Bonnie Alaimo, Business Manager.

City of License: Rochester. Station DMA: Rochester, NY. Rank: 75.

WROC-TV Ch. 8

Network Service: CBS

Licensee: Nexstar Finance Inc., 909 Lake Carolyn Pkwy., Suite 1450, Irving, TX 75039

Studio: 201 Humboldt St., Rochester, NY 14610.

Mailing Address: 201 Humboldt St., Rochester, NY 14610.

Phone: 585-224-8888. Fax: 585-288-7679.

E-mail: tbusch@wroctv.com Web Site: http://www.wroctv.com

Technical Facilities: Channel No. 8 (180-186 MHz), Authorized power: 316-kw visual, 48.5-kw aural. Antenna: 505-ft above av. terrain, 346-ft. above ground, 1026-ft.

above sea level.

Latitude Longitude

Transmitter: Pinnacle Hill, Brighton

Digital Facilities: Channel No. 45 (656-662 MHz). Power; 891-kw max. visual. Antenna: 433-ft above av. terrain, 236-ft. above ground.

> Latitude Longitude

FCC Digital File Number: BPCDT-19991020ACB. Granted: March 15, 2001

Note: Latitude and longitude coordinates shown are based on the North American Datum of 1927 (NAD 27) as currently required by the Mass Media Bureau of the FCC.

Multichannel TV Sound: Stereo only

Satellite Earth Stations: Transmitter RCA; Paraclipse, 3.8-meter C-band; Harris, 4.5-meter Ku-band; United Satellite Systems, 5-meter Ku-band; Standard Communications receivers

SNG Mobile Dish: AVL, 1.2-meter Ku-band.

News Services: CNN Newsource, CBS Newspath, AP.

Ownership: Nexstar Broadcasting Group Inc. (Group Owner)

Began Operation: June 11, 1949. Sale to present owner by Sunrise Broadcasting Corp. approved by FCC December 9, 1999. Sale to Smith Broadcasting Group dismissed March 31, 1999. Sale to Smith Broadcasting Group dismissed by FCC February 26, 1997. Sale to Smith Broadcasting approved by FCC September 29, 1995 (Television Digest, Vol. 35:17, 41). Sale to Television Station Partners by Ziff Corp. approved by FCC January 18, 1983 (Vol. 22:30). Sale to Ziff by Rust Craft Broadcasting approved by FCC March 22, 1979. FCC approved sale May 10, 1978 (Vol. 17:26, 27, 36, 38; 18:20, 31). Sale to Rust Craft Broadcasting by Veterans Broadcasting approved by FCC February 10, 1965 (Vol. 4:39, 46; 5:7). Previous sale to Veterans Broadcasting by Transcontinent TV Corp. approved by FCC November 15, 1961. Sale to Transcontinent by Stromberg-Carlson division of General Dynamics 15, 1961. Sale to Transcontinent by Stromberg-Carlson division of General Dynamics Corp. approved by FCC July 18, 1956 (Vol. 12:24, 29).

Represented (sales): Blair Television.

Represented (legal): Drinker Biddle & Reath LLP.

Personnel:

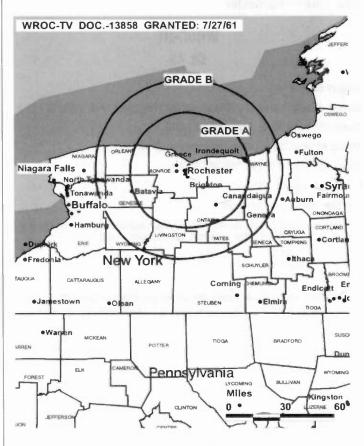
Timothy C. Busch, Vice President & General Manager.

Sue Dobmeier, Promotion Manager.

Dan McCarte, Traffic Manager.

Don Loy, Station Manager & Production Manager.

John Martin, General Sales Manager.



© 2005 Warren Communications News

Bob Kirk, News Director

Eric Melenbacker, Chief Engineer.

Bonnie Alaimo, Business Manager.

Highest 30 Sec. Rate: \$2750.

City of License: Rochester, Station DMA: Rochester, NY, Rank: 75.

Circulation © 2004 Nielsen, Coverage based on Nielsen study

GrandTotal	Cable TV Households	Non-cable TV Households	Total TV Households
Estimated Station Totals * Average Weekly Circulation (2004) Average Daily Circulation (2004)	368,070 241,753	142,950 79,892	511,020 321,645 159,453
Station DMA Total	Cable	Non-cable	Total

Station DMA Total	Cable	Non-cable	Total
	TV Households	TV Households	TV Households
Estimated Station Totals * Average Weekly Circulation (2004) Average Daily Circulation (2004)	288,010 211,997	107,340 72,542	395,350 284,539 144,935

Other DMA Total	Cable	Non-cable	Total
	TV Households	TV Households	TV Households
Estimated Station Totals * Average Weekly Circulation (2004) Average Daily Circulation (2004)	80,060 29,756	35,610 7,350	115,670 37,106 14,518

^{*}Estimated station totals are sums of the Nielsen TV and Cable TV household estimates for each county in which the station registers viewing of more than 5% as per the Nielsen Survey Methods

WUHF Ch. 31

Network Service: FOX.

Licensee: WUHF Licensee LLC, 10706 Beaver Dam Rd., Cockeysville, MD 21030,

Studio: 360 East Ave., Rochester, NY 14604.

Mailing Address: 360 East Ave., Rochester, NY 14604.

Phone: 585-232-3700. Fax: 585-546-4774.

E-mail: dhartnet@foxrochester.com Web Site: http://www.foxrochester.com

Technical Facilities: Channel No. 31 (572-578 MHz). Authorized power: 1200-kw max. & 910-kw horizontal visual, 151-kw aural. Antenna: 500-ft above av. terrain, 345-ft. above ground, 1018-ft, above sea level.

e ground, 1010-11, above sea leve

Latitude Longitude

43° 77° 08' 35'

07" 02.5"

Holds CP for change to 5000-kw max, visual, 499-ft above av. terrain, 305-ft. above ground, 977-ft. above sea level; BPCT-960711KQ.

Transmitter: Pinnacle Hill, Rochester.

Digital Facilities: Channel No. 28 (554-560 MHz). Power: 320-kw max. visual. Antenna: 528-ft above av. terrain, 293-ft. above ground, 1003-ft. above sea level.

Latitude Longitude 43°

0081

005" 007"

FCC Digital File Number: BPCDT-19991101ACD. Granted: October 01, 2004.

Note: Latitude and longitude coordinates shown are based on the North American Datum of 1927 (NAD 27) as currently required by the Mass Media Bureau of the FCC.

Multichannel TV Sound: Stereo only.

Satellite Earth Statlons: Transmitter Harris; Sclentific-Atlanta, 3.6-meter C-band; Prodelin, 3.9-meter Ku-band; MSC, 6-meter C-band; M/A-Com, DX Engineering receivers.

Ownership: Sinclair Broadcast Group Inc. (Group Owner).

Began Operation: January 27, 1980.

Represented (sales): Millennium Sales & Marketing.

Represented (legal): Arter & Hadden LLP.

Represented (engineering): Gallagher & Associates, Consulting Radio Eng.

Personnel:

Mathew Kreiner, Vice President & General Manager.

Brett Freithag, Promotion Director.

Yolanda Priester, Traffic Manager.

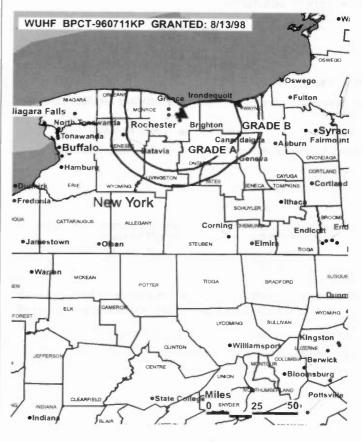
Wendy Bello, National Sales Manager.

Michael Guerrein, Local Sales Manager.

Don Roberts, Chief Engineer

Kitty Henry, Business Manager.

Dale Hartnett, Program Director.



© 2005 Warren Communications News

Rates: On request.

City of License: Rochester. Station DMA: Rochester, NY. Rank: 75.

Circulation @ 2004 Nielsen. Coverage based on Nielsen study

Gran dT otal	Cable TV Households	Non-cable TV Households	Total TV Households
Estimated Station Totals * Average Weekly Circulation (2004) Average Daily Circulation (2004)	332,130 158,374	123,200 55,190	455,330 213,564 85,629
Station DMA Total	Cable	Non-cable	Total

Station DMA Total	Cable	Non-cable	Total
	TV Households	TV Households	TV Households
Estimated Station Totals * Average Weekly Circulation (2004) Average Daily Circulation (2004)	288,010 145,758	102,700 51,264	390,710 197,022 79,983

Other DMA Total	Cable	Non-cable	Total
	TV Households	TV Households	TV Households
Estimated Station Totals * Average Weekly Circulation (2004) Average Daily Circulation (2004)	44,120 12,616	20,500 3,926	64,620 16,542 5,646

^{*}Estimated station totals are sums of the Nielsen TV and Cable TV household estimates for each county in which the station registers viewing of more than 5% as per the Nielsen Survey Methods.

WFTY-DT Ch. 23

Network Service: TEL.

Licensee: Univision New York LLC, 1999 Avenue of the Stars, Suite 3050, Los Angeles,

CA 90067.

Studio: 500 W. Frank W. Burr Blvd., 6th Floor, Teaneck, NJ 07666.

Mailing Address: 500 W. Frank W. Burr Blvd., 6th Floor, Teaneck, NJ 07666.

Phone: 201-287-4141. Fax: 201-287-9428.

E-mail: cschwarz@univision.net
Web Site: http://www.univision.net

Technical Facilities: Channel No. 23 (524-530 MHz). Authorized power: 150-kw max.

visual. Antenna: 668-ft above av. terrain, 610-ft. above ground.

Latitude Longitude

40°

531

23

Note: Latitude and longitude coordinates shown are based on the North American Datum of 1927 (NAD 27) as currently required by the Mass Medla Bureau of the FCC.

Ownership: Univision Communications Inc. (Group Owner).

Began Operation: Station operating; no on-air date

Personnel:

Cristina Schwarz, Vice President & General Manager.

Evelyn Mercado, Operations Manager.

Michelle Liebowitz, Director of Sales.

Chuck Chiocco, General Sales Manager.

Angela Moncayo-Yera, Local Sales Manager.

Joseph Sebolao, Local Sales Manager.

Norma Morato, News Director.

Dave Barth, Chief Engineer.

Morris Marotta, Controller/Station Manager.

Maria Lopez, Program Manager.

Miriam Coletta, Promotions Director.

Carmen Lobelo, Traffic Manager.

Frankie Miranda, Director of Public Relations.

City of License: Smithtown. Station DMA: New York, NY. Rank: 1.

WFTY-TV

Ch. 67

(Satellite of WFUT, New York, NY-Newark, NJ)

Network Service: TEL.

Licensee: Univision Partnership of New Jersey, 1999 Avenue of the Stars, Suite 3050, Los Angeles, CA 90067.

Studio: 500 W. Frank W. Burr Blvd., 6tdh Floor, Teaneck, NJ 07666.

Mailing Address: 500 W. Frank W. Burr Blvd., 6th Floor, Teaneck, NJ 07666.

Phone: 201-287-4141. Fax: 201-287-9428.

E-mall: cschwarz@univision.net Web Site: http://www.univision.net

Technical Facilities: Channel No. 67 (788-794 MHz). Authorized power: max. visual, aural. Antenna: 720-ft above av. terrain, 656-ft. above ground, 798-ft. above sea

level.

Latitude 40° 53' 23 Longitude 72° 57' 13

Transmitter: 666 Middle Country Rd., Middle Island.

Digital Facilities: Channel No. 23 (524-530 MHz). Power: 150-kw max. visual. Antenna: 668-ft above av. terrain, 610-ft. above ground.

DO-11 above av. terrain, 010-11. above ground

Latitude 40° 53' 23 Longitude 72° 57' 13

FCC Digital File Number: BPCDT-19991028ADR. Granted: May 31, 2001

Note: Latitude and longitude coordinates shown are based on the North American Datum of 1927 (NAD 27) as currently required by the Mass Media Bureau of the FCC.

Ownership: Univision Communications Inc. (Group Owner).

Began Operation: November 18, 1973. Left air June 20, 1975. Resumed operation December 15, 1979. Began subscription TV operation January 11, 1980. Sale to Wometco Enterprises Inc. approved by FCC November 18, 1980. Transfer of control to WBC Broadcasting approved by FCC April 16, 1984. Resumed full-time commercial operation June 1, 1985. Sale to USA Broadcasting approved by FCC September 16, 1986 (Television Digest, Vol. 26:32). Sale to present owner by USA Broadcasting approved by FCC May 21, 2001.

Represented (legal): Shaw Pittman.

Personnel:

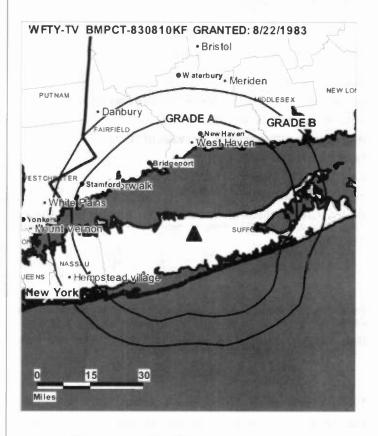
Cristina Schwarz, Vice President & General Manager.

Evelyn Mercado, Operations Manager,

Michelle Liebowitz, Director of Sales.

Chuck Chiocco, General Sales Manager,

Joseph Sebolao, Local Sales Manager.



© 2005 Warren Communications News

Angela Moncayo-Yera, Local Sales Manager.

Norma Morato, News Director.

Dave Barth, Chief Engineer.

Morris Marotta, Controller & Station Manager.

Maria Lopez, Program Manager.

Miriam Coletta, Promotion Manager.

Carmen Lobelo, Traffic Manager.

Frankie Miranda, Public Relations Director.

Rates: On request.

City of License: Smithtown. Station DMA: New York, NY. Rank: 1.

WNGS Ch. 67

Network Service: IND.

Licensee: Unicorn/Springville, 9279 Dutch Hill Rd., West Valley, NY 14171.

Studio: 9279 Dutch Hill Rd., West Valley, NY 14171.

Mailing Address: 9279 Dutch Hill Rd., West Valley, NY 14171.

Phone: 716-942-3000. Fax: 716-942-3010.

E-mail: wngstv@localnet.com

Web Site: http://www.wngstv.com

Technical Facilities: Channel No. 67 (788-794 MHz). Authorized power: 5000-kw max. vlsual. Antenna: 1362-ft above av. terrain, 1001-ft. above ground, 2749-ft.

above sea level.

Latitude 42° 37' 32" Longitude 78° 37' 18"

Transmitter: SE comer of Center St. & Glenwood-Holland Rd. Intersection, Erie County.

Digital Facilities: Channel No. 46 (662-668 MHz). Power: 50-kw max. visual. Antenna: 525-ft above av. terrain, 154-ft. above ground.

Latitude 42° 24' 16" Longitude 78° 39' 53"

FCC Digital File Number: BPCDT-19991101AKN. (pending)

Note: Latitude and longitude coordinates shown are based on the North American Datum of 1927 (NAD 27) as currently required by the Mass Media Bureau of the FCC.

Ownership: Caroline K. Powley.

Began Operation: December 15, 1996. Sale to EBC Buffalo Inc. (Equity Broadcasting Corp.) approved by FCC June 25, 2004, but not yet consummated. Sale to Granite Broadcasting Corp. dismissed by FCC April 30, 2001 (Television Digest, Vol. 39:47).

Represented (engineering): Ralph Thompson.

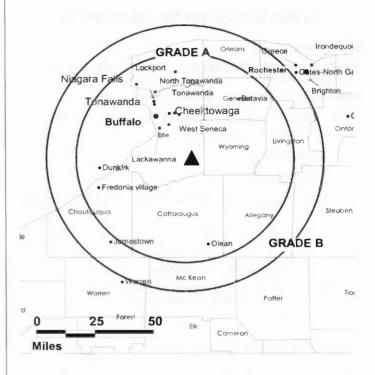
Personnel:

Caroline K. Powley, General Manager & Business Manager.

Stephen Howe, Promotion & Production Manager.

Ralph L. Palmer, Traffic Manager & Control Room Supervisor.

WNGS BPCT-980 407KF GRANTED: 12/28/99



© 2005 Warren Communications News

Donna McDonnough, Sales Manager.

Ralph Thompson, Chief Engineer.

William Smith, Program Manager.

Highest 30 Sec. Rate: \$150.

City of License: Springville. Station DMA: Buffalo, NY. Rank: 46.

WIXT-TV Ch. 9

Network Service: ABC.

Licensee: Central NY News Inc., 1155 Connecticut Ave. NW, c/o Rubin, Winston, Suite 600, Washington, DC 20036.

Studio: 5904 Bridge St., East Syracuse, NY 13057.

Mailing Address: 5904 Bridge St., East Syracuse, NY 13057.

Phone: 315-446-9999. Fax: 315-446-0045.

E-mail: newschannel9@wixt.com Web Site: http://www.wixt.com

Technical Facilities: Channel No. 9 (186-192 MHz). Authorized power: 79.6-kw visual, 11.8-kw aural. Antenna: 1520-ft above av. terrain, 964-ft. above ground, 2549-ft. above sea level.

Latitude 42° 56' 42' Longitude 76° 01' 28'

Transmitter: Sevier & Sweet Rds., Pompey, NY.

Digital Facilities: Channel No. 17 (488-494 MHz). Power: 105-kw max. vlsual. Antenna: 1319-ft above av. terrain, 735-ft. above ground, 2320-ft. above sea level.

Latitude 42° 56' 42° Longitude 76° 01' 28°

FCC Digital File Number: BPCDT-19991101AGL. Granted: May 16, 2003.

Note: Latitude and longitude coordinates shown are based on the North American Datum of 1927 (NAD 27) as currently required by the Mass Media Bureau of the FCC.

Satellite Earth Stations: Transmitter Harris; Microdyne, 3.8-meter KC-band; Andrew, 4.5-meter C-band; Prodelin, 5-meter C-band; Andrew, 7.3-meter C-band; Microdyne receivers.

News Services: UPI, AP.

Ownership: Clear Channel Communications Inc. (Group Owner).

Began Operation: September 9, 1962. Originally run as a joint operation by ten applicants for the channel. Assignment of CP granted by FCC to a merger of five applicants May 24, 1968. Transfer of control from other applicants to Outlet Co. approved by FCC July 19, 1972 (Television Digest, Vol. 11:20, 12:30). Sale to Coca Cola Bottling Co., Larry H. Israel, et al., approved by FCC November 15, 1977 (Vol. 17:24, 36; 18:2). Sale to The Ackerley Group approved by FCC April 16, 1982 (Vol. 22:7). In stock swap, Clear Channel Broadcasting Inc. acquired The Ackerley Group. FCC approved deal May 29, 2002 (Vol. 41:42, 42:22).

Represented (sales): Blair Television.

Represented (legal): Rubin, Winston, Diercks, Harris & Cooke LLP.

Represented (engineering): Denny & Associates PC.

Personnel:

Stephen Kimatian, President New York Station Group.

Theresa Underwood, Vice President & General Manager.

Sally Stamp, General Sales Manager.

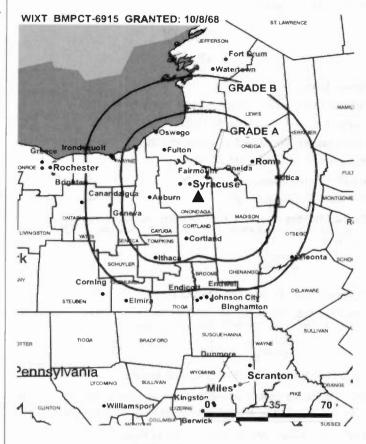
Todd Guard, Local Sales Manager.

Bill Evans, National Sales Manager.

Craig Riker, Chief Engineer.

Jim Tortora, News Director.

Brenda Music, Controller.



© 2005 Warren Communications News

Richard Bennett, Operations Manager & Program Director

Vincent Spicola, Promotion Director.

Michael Cleland, Production Manager.

Boyd Chapman, Traffic Manager.

Highest 30 Sec. Rate: \$2500.

City of License: Syracuse. Station DMA: Syracuse, NY. Rank: 77.

Circulation © 2004 Nielsen. Coverage based on Nielsen study.

GrandTotal	Cable	Non-cable	Total
	TV Households	TV Households	TV Households
Estimated Station Totals * Average Weekly Circulation (2004) Average Daily Circulation (2004)	421,120 231,048	149,780 58,136	570,900 289,184 145,409

Station DMA Total	Cable	Non-cable	Total
	TV Households	TV Households	TV Households
Estimated Station Totals * Average Weekly Circulation (2004) Average Daily Circulation (2004)	293,940 202,824	90,350 48,750	384,290 251,574 132,420

Other DMA Total	Cable	Non-cable	Total
	TV Households	TV Households	TV Households
Estimated Station Totals * Average Weekly Circulation (2004) Average Daily Circulation (2004)	127,180 28,224	59,430 9,386	186,610 37,610 12,989

^{*}Estimated station totals are sums of the Nielsen TV and Cable TV household estimates for each county in which the station registers viewing of more than 5% as per the Nielsen Survey Methods.

WNYS-TV Ch. 43

Network Service: WBN.

Licensee: RKM Media Inc., 137 Spyglass Lane, Fayetteville, NY 13066.

Studio: 1000 James St., Syracuse, NY 13203.

Mailing Address: 1000 James St., Syracuse, NY 13203.

Phone: 315-472-6800. Fax: 315-471-8889.

E-mail: engineering@wb43.com Web Site: http://www.wb43.com

Technical Facilities: Channel No. 43 (644-650 MHz). Authorized power: 776-kw max. visual. Antenna: 1460-ft above av. terrain, 1001-ft. above ground, 2621-ft. above

sea level.

Latitude Longitude 59

Transmitter: Barker Rd. off of Kingsley Rd. Otisco.

Digital Facilities: Channel No. 44 (650-656 MHz). Power: 1000-kw max. visual. Antenna: 1460-ft above av. terrain, 991-ft. above ground.

Latitude 59" Longitude 769

FCC Digital File Number: BPCDT-19991027ADD. (pending).

Note: Latitude and longitude coordinates shown are based on the North American Datum of 1927 (NAD 27) as currently required by the Mass Media Bureau of the FCC.

LMA: Local marketing agreement with WSYT (F), Syracuse.

Ownership: RKM Media Inc. (Group Owner)

Began Operation: October 1, 1989. Sale to Salt of the Earth Broadcasting Corp. by Christian Discemer Inc. approved by FCC January 28, 1988. Transfer of control from Donna C. Kimble to Craig L. Fox approved by FCC September 20, 1994. Sale to Metro TV Inc. by Salt of the Earth Broadcasting Corp. approved by FCC August 15, 1995. Sale to present owner by Metro TV Inc. approved by FCC May 23, 1996.

Represented (sales): Millennium Sales & Marketing.

Represented (legal): Smithwick & Belendiuk PC

Personnel:

Ron Phillips, President.

Aaron Olander, Group & General Manager.

Donald O'Connor, General Sales Manager.

Kyrsten Bellen, National Sales Manager.

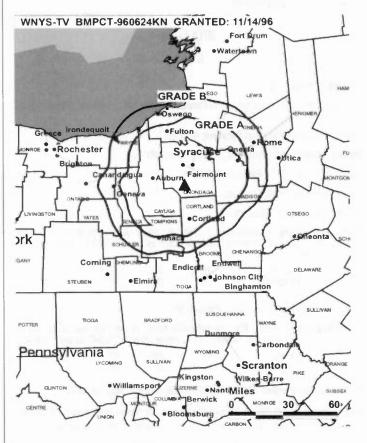
Mike Asiedu, Business Manager.

Megan Edward, Program Director.

Ed Sautter, Promotion Director.

Joan Lescenski, Traffic Manager.

Rates: On request.



© 2005 Warren Communications News

City of License: Syracuse. Station DMA: Syracuse, NY. Rank: 77.

Circulation © 2004 Nielsen. Coverage based on Nielsen study

GrandTotal	Cable	Non-cable	Total
	TV Households	TV Households	TV Households
Estimated Station Totals * Average Weekly Circulation (2004) Average Daily Circulation (2004)	319,810 111,701	125,150 26,976	444,960 138,677 49,137
Station DMA Total	Cable	Non-cable	Total
	TV Households	TV Households	TV Households
Estimated Station Totals * Average Weekly Circulation (2004) Average Dally Circulation (2004)	293,940 109,358	90,350 23,108	384,290 132,466 47,661
Other DMA Total	Cable	Non-cable	Total
	TV Households	TV Households	TV Households
Estimated Station Totals * Average Weekly Circulation (2004) Average Dally Circulation (2004)	25,870 2,343	34,800 3,868	60,670 6,211 1,476

^{*}Estimated station totals are sums of the Nielsen TV and Cable TV household estimates for each county in which the station registers viewing of more than 5% as per the Nielsen Survey Methods.

WSPX-TV Ch. 56

Network Service: PAX

Licensee: Paxson Communications of Syracuse 56 Inc., 601 Clearwater Park Rd., West Palm Beach, FL 33401

Studio: 1030 James St., Syracuse, NY 13203. Phone: 315-477-9400. Fax: 315-477-9614.

E-mail: margomccaffery@pax.net

Technical Facilities: Channel No. 56 (722-728 MHz). Authorized power: 5000-kw max. visual. Antenna: 1242-ft above av. terrain, 1151-ft. above ground, 1723-ft.

above sea level.

Latitude 18" Longitude

Transmitter: E side of Grannis Rd., 1.9-mi. N of West Monroe.

Note: Latitude and longitude coordinates shown are based on the North American Datum of 1927 (NAD 27) as currently required by the Mass Media Bureau of the FCC.

LMA: Local marketing agreement with WSTM-TV (PAX), Syracuse..

Ownership: Paxson Communications Corp. (Group Owner).

Began Operation: December 30, 1998. Sale of remaining 51% to Paxson Communications Corp. from Syracuse Minority TV Inc. (Herbert Washington, et al.) approved by FCC April 29, 1999

Represented (legal): Bechtel & Cole, Chartered.

Represented (engineering): Mullaney Engineering Inc.

Personnel:

Steve Appel, Regional Vice President.

David Rhea, General Sales Manager.

Bill Barber, Chlef Engineer.


Margo McCaffery, Business Manager.

Melissa Dragicevich, Traffic Manager.

City of License: Syracuse. Station DMA: Syracuse, NY. Rank: 77.

Communications Daily

The Authoritative News Service of **Electronic Communications** For Information, call 800-771-9202



© 2005 Warren Communications News

Circulation © 2004 Nielsen. Coverage based on Nielsen study

GrandTotal	Cable TV Households	Non-cable TV Households	Total TV Households
Estimated Station Totals * Average Weekly Circulation (2004) Average Daily Circulation (2004)	311,290 45,509	85,490 10,260	396,780 55,769 15,941
Station DMA Total	Cablo	Man askla	T-4-1

Station DMA Total	Cable	Non-cable	Total
	TV Households	TV Households	TV Households
Estimated Station Totals * Average Weekly Circulation (2004) Average Daily Circulation (2004)	259,920 41,480	76,640 9,818	336,560 51,298 14,507

Other DMA Total	Cable	Non-cable	Total
	TV Households	TV Households	TV Households
Estimated Station Totals * Average Weekly Circulation (2004) Average Dally Circulation (2004)	51,370 4,029	8,850 442	60,220 4,471 1,434

^{*}Estimated station totals are sums of the Nielsen TV and Cable TV household estimates for each county in which the station registers viewing of more than 5% as per the Nielsen Survey Methods.

WSTM-DT

Ch. 54

Network Service: NBC.

Grantee: WSTM License Subsidiary Inc., 1030 James St., Syracuse, NY 13203.

Mailing Address: 1030 James St., Syracuse, NY 13203.

Phone: 315-477-9400; 315-477-9400. Fax: 315-474-5082.

E-mail: ppe@wstm.com

Web Site: http://www.wstm.com

Technical Facilities: Channel No. 54 (710-716 MHz). Authorized power: 618-kw max. visual. Antenna: 758-ft above av. terrain, 476-ft. above ground.

Latitude Longitude 42° 76° 56'

40

Requests modification of CP for change to 376-kw max. visual, 1329-ft above av. terrain, 886-ft. above ground, 2303-ft. above sea level; lat. 42° 56' 42° , long. 76° 07' 07", BMPCDT-20020725AAT.

Note: Latitude and longitude coordinates shown are based on the North American Datum of 1927 (NAD 27) as currently required by the Mass Media Bureau of the FCC.

Ownership: Raycom Media Inc. (Group Owner).

Began Operation: Station operating under Special Temporary Authority; no on-air date

Represented (sales): TeleRep Inc.

Personnel:

Jim Lutton, Vice President & General Manager.

Chris Geiger, Sales Manager.

Jim Marco, Chief Engineer.

David Rhea, Local Sales Director.

Robyn Bombard, Project Manager, Sales.

Judy Fitzgerald, National Sales Director.

Cathy Younkin, News Director.

Phyllis Greczyn, Accounts Receivable.

City of License: Syracuse. Station DMA: Syracuse, NY. Rank: 77.

WSTM-TV

Ch. 3

Network Service: NBC.

Licensee: WSTM License Subsidiary Inc., 1030 James St., Syracuse, NY 13203.

Studio: 1030 James St., Syrácuse, NY 13203.

Mailing Address: 1030 James St., Syracuse, NY 13203.

Phone: 315-474-5000; 315-477-9400. Fax: 315-474-5082

E-mail: cgeiger@wstm.com

Web Site: http://www.wstm.com

Technical Facilities: Channel No. 3 (60-66 MHz). Authorized power: 100-kw visual. 20-kw aural. Antenna: 1000-ft above av. terrain, 594-ft. above ground, 2037-ft. above sea level.

Latitude 40" Longitude 07 08

Holds CP for change to 41.9-kw visual, 1299-ft above av. terrain, 856-ft. above ground, 2274-ft. above sea level; lat. 42° 56' 42", long. 76° 007' 007". BPCT-20020625AAD

Transmitter: Sentinel Heights.

Digital Facilities: Channel No. 54 (710-716 MHz). Power: 618-kw max, visual. Antenna: 758-ft above av. terrain, 476-ft. above ground.

Latitude Longitude

76°

561 07 40' 07

FCC Digital File Number: BPCDT-19991025ADK, Granted: May 12, 2000.

Note: Latitude and longitude coordinates shown are based on the North American Datum of 1927 (NAD 27) as currently required by the Mass Media Bureau of the FCC.

Multichannel TV Sound: Stereo only

Satellite Earth Stations: Transmitter RCA; Zenith, 3-meter C-band; RCA Americom, 3.3-meter Ku-band; Harris, 3.3-meter Ku-band; Comtech, 3.5-meter C-band; Harris, 6-meter Ku-band; Omni, Harris receivers.

News Services: NBC News Channel, CNN Newsource, AP.

LMA: Local marketing agreement with WSPX-TN, Syracuse.

Ownership: Raycom Media Inc. (Group Owner)

Began Operation: February 15, 1950. Sale to Times Mirror Co. by Newhouse Broadcasting Corp. approved by FCC March 27, 1980 (Television Digest, Vol. 18:50; 19:19). Sale to SJL Broadcast Management Corp. approved by FCC April 17, 1986 (Vol. 26:17). Sale to Federal Broadcasting approved by FCC August 12, 1992. Sale to present owner by Federal Broadcasting approved by FCC September 24, 1996.

Represented (sales): TeleRep Inc.

Represented (legal): Covington & Burling.

Personnel:

Jim Lutton, President & General Manager.

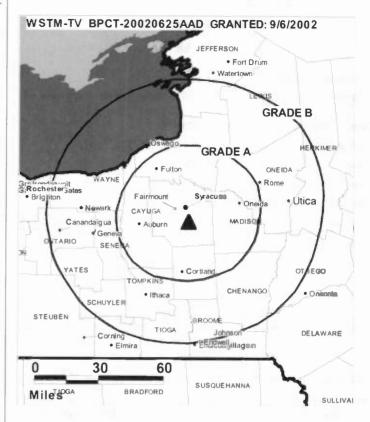
Chris Geiger, General Sales Manager

Cathy Younkin, News Director.

David Rhea, Local Sales Director.

Matt Rosenfeld, Local Sales Manager.

Judy Gerald, National Sales Manager,



© 2005 Warren Communications News

Jim Marco, Chief Engineer.

Carrie Riley, Accounts Receivable.

Rates: On request.

GrandTotal

City of License: Syracuse. Station DMA: Syracuse, NY, Rank: 77.

Circulation © 2004 Nielsen. Coverage based on Nielsen study

	TV Households	TV Households	TV Households
Estimated Station Totals * Average Weekly Circulation (2004) Average Daily Circulation (2004)	443,590 260,002	165,050 61,121	608, 6 40 321,123 164,458
Station OMA Total	Cable TV Households	Non-cable TV Households	Total TV Households
Estimated Statlon Totals * Average Weekly Circulation (2004) Average Daily Circulation (2004)	293,940 217,957	90,350 52,279	384,290 270,236 144,173
Other OMA Total	Cable	Non coblo	Tatal

Cable

Non-cable

Total

Other OMA Total	Cable	Non-cable	Total
	TV Households	TV Households	TV Households
Estimated Station Totals * Average Weekly Circulation (2004) Average Dally Circulation (2004)	149,650 42,045	74,700 8,842	224,350 50,887 20,285

*Estimated station totals are sums of the Nielsen TV and Cable TV household estimates for each county in which the station registers viewing of more than 5% as per the Nielsen Survey Methods.

WSYT Ch. 68

Network Service: FOX

Licensee: Sinclair Communications Inc., 10706 Beaver Dam Rd., Cockeysville, MD 21030.

Studio: 1000 James St., Syracuse, NY 13203-2704.

Mailing Address: 1000 James St., Syracuse, NY 13203-2704.

Phone: 315-472-6800. Fax: 315-471-8889.

E-mail: aolander@wsyt.sbgnet.com Web Site: http://www.wsyt68.com

Technical Facilities: Channel No. 68 (794-800 MHz). Authorized power: 1000-kw max. & 1000-kw horizontal visual. Antenna: 1460-ft above av. terrain, 1001-ft. above ground, 2621-ft. above sea level.

Latitude 42° 52′ 50′ Longitude 76° 11′ 59′

Transmitter: Barker St. & Kingsley Rd., Otisco Twp.

Digital Facilities: Channel No. 19 (500-506 MHz). Power: 621-kw max. visual. Antenna: 1460-ft above av. terrain, 991-ft. above ground, 2621-ft. above sea level.

Latitude 42° 52' 50" Longitude 76° 12' 00"

FCC Digital File Number: BPCDT-19991029ADL. Granted: September 25, 2001.

Note: Latitude and longitude coordinates shown are based on the North American Datum of 1927 (NAD 27) as currently required by the Mass Media Bureau of the FCC.

Multichannel TV Sound: Stereo and separate audio program.

Satellite Earth Statlons: Transmitter Philips; Scientific-Atlanta, 3.2-meter C-band; Scientific-Atlanta, 4.5-meter C-band; Scientific-Atlanta, 7-meter C-band; Scientific-Atlanta, Microdyne, DX Antenna receivers.

LMA: Local marketing agreement with WNYS-TV (UW), Syracuse.

Ownership: Sinclair Broadcast Group Inc. (Group Owner).

Began Operation: February 15, 1986. Operated part-time until April 5, 1987. Sale to Max Media Properties LLC by Thomas Flatley approved by FCC June 8, 1990. Sale to present owner from Max Media Properties LLC approved by FCC June 26, 1998 (Television Digest, Vol. 37:49).

Represented (sales): Millennium Sales & Marketing.

Personnel:

Aaron Olander, Group & General Manager.

Donald J. O'Connor, General Sales Manager.

Kyrsten Bellen, National Sales Manager.

Ed Kampf, Local Sales Manager.

Megan Edwards, Program Coordinator.

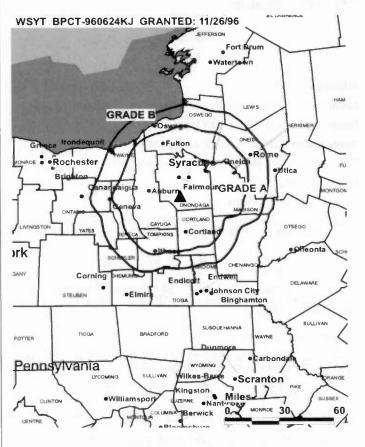
James Kirwan, Promotion Director.

Mike Asideu, Business Manager.

Peter Spartano, Creative Services Director.

Joan Lescenski, Traffic Manager.

Bob Christiano, Operation & Controller Supervisor.



© 2005 Warren Communications News

Matt Mulcahy, News Director.

Bob Pritchard, Chief Engineer.

Rates: On request.

City of License: Syracuse. Station DMA: Syracuse, NY. Rank: 77.

Circulation © 2004 Nielsen. Coverage based on Nielsen study.

GrandTotal	Cable	Non-cable	Total
	TV Households	TV Households	TV Households
Estimated Station Totals * Average Weekly Circulation (2004) Average Daily Circulation (2004)	327,970 155,275	121,590 28,208	449,560 183,483 66,307

Station OMA Total	Cable	Non-cable	Total
	TV Households	TV Households	TV Households
Estimated Station Totals * Average Weekly Circulation (2004) Average Daily Circulation (2004)	293,940 152,541	90,350 25,156	384,290 177,697 64,892

Other OMA Total	Cable	Non-cable	Total
	TV Households	TV Households	TV Households
Estimated Station Totals * Average Weekly Circulation (2004) Average Daily Circulation (2004)	34,030 2,734	31,240 3,052	65,270 5,786 1,415

^{*}Estimated station totals are sums of the Nielsen TV and Cable TV household estimates for each county in which the station registers viewing of more than 5% as per the Nielsen Survey Methods.

WSYT-DT Ch. 19

Network Service: FOX.

Grantee: Sinclair Communications Inc., 10706 Beaver Dam Rd., Cockeysville, MD

21030.

Studio: 1000 James St., Syracuse, NY 13203-2704.

Mailing Address: 1000 James St., Syracuse, NY 13203-2704.

Phone: 315-472-6800. Fax: 315-471-8889.

E-mail: aolander@wsyt.sbgnet.com Web Site: http://www.wsyt68.com

Technical Facilities: Channel No. 19 (500-506 MHz). Authorized power: 621-kw max. visual. Antenna: 1460-ft above av. terrain, 991-ft. above ground, 2621-ft. above sea

level.

Latitude 42° 52' 50" Longitude 76° 12' 00"

Note: Latitude and longitude coordinates shown are based on the North American Datum of 1927 (NAD 27) as currently required by the Mass Media Bureau of the FCC.

Ownership: Sinclair Broadcast Group Inc. (Group Owner).

Began Operation: Station operating under Special Temporary Authority; no on-air date

Represented (sales): Millennium Sales & Marketing.

Personnel:

Aaron Olander, Group & General Manager.

Peter Spartano, Creative Services Director

Joan Lescenski, Traffic Manager.

Bob Christiano, Controller & Operations Supervisor.

Oonald J. O'Conner, General Sales Manager.

Kyrsten Bellen, National Sales Manager.

Ed Kampf, Local Sales Manager.

Matt Mulcahy, News Director.

Bob Pritchard, Chief Engineer.

Mike Asideu, Business Manager.

Megan Edwards, Program Coordinator.

James Kirwan, Promotion Director.

City of License: Syracuse. Station OMA: Syracuse, NY. Rank: 77.

WTVH Ch. 5

Network Service: CBS.

Licensee: WTVH License Inc., 980 James St., Syracuse, NY 13203.

Studio: 980 James St., Syracuse, NY 13203.

Mailing Address: 980 James St., Syracuse, NY 13203.

Phone: 315-425-5555. Fax: 315-425-5513.

Web Site: http://www.wtvh.com

Technical Facilities: Channel No. 5 (76-82 MHz). Authorized power: 100-kw visual, 20-kw aural. Antenna: 950-ft above av. terrain, 556-ft. above ground, 1914-ft. above sea level.

> Latitude Longitude

76°

571

19" 061 34"

Requests CP for change to 906-ft above av. terrain, 482-ft. above ground, 1842-ft. above sea level; lat. 42° 57' 18.80", long. 76° 006' 34.30", BPCT-20030903AAJ.

Transmitter: 3791 Sentinel Heights Rd., 0.32-mi. E & 0.34-mi. N of Sentinel Heights & Jim Bull Rds.

Digital Facilities: Channel No. 47 (668-674 MHz). Power: 1000-kw max. visual. Antenna: 849-ft above av. terrain, 566-ft. above ground.

Longitude

76°

56' 007

39.80" 08.30"

FCC Digital File Number: BPCDT-19991027ACR. Granted: May 03, 2002.

Note: Latitude and longitude coordinates shown are based on the North American Datum of 1927 (NAD 27) as currently required by the Mass Media Bureau of the FCC.

Satellite Earth Stations: Transmitter RCA; Vertex, 4.6-meter Ku-band; Scientific-Atlanta, 4.6-meter C-band; Scientific-Atlanta, 7-meter C-band; Antenna Technology, 7-meter C-band; Simulsat, Scientific-Atlanta receivers.

News Services: UPI, AP

Ownership: Granite Broadcasting Corp. (Group Owner).

Began Operation: December 1, 1948.

Represented (sales): Harrington, Righter & Parsons Inc.

Represented (legal): Bond, Schoeneck & King.

Personnel:

Mark Manders, Director of Sales and Marketing.

Matthew Rosenfeld, General Sales Manager.

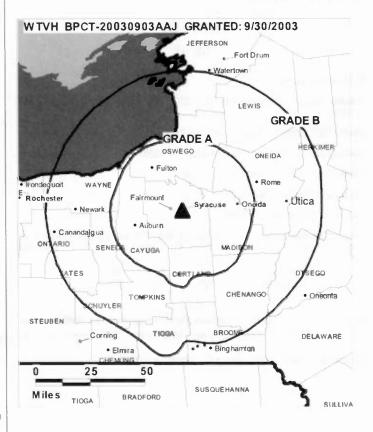
Bill Dingman, National Sales Manager.

Loren Tobia, News Director.

Terry Beacham, Chief Engineer.

Vikki Hooper, Business Manager.

Highest 30 Sec. Rate: \$2200.



© 2005 Warren Communications News

City of License: Syracuse. Station DMA: Syracuse, NY. Rank: 77.

Circulation © 2004 Nielsen. Coverage based on Nielsen study

GrandTotal	Cable TV Households	Non-cable TV Households	Total TV Households
Estimated Station Totals * Average Weekly Circulation (2004) Average Daily Circulation (2004)	427,360 250,771	159,380 57,624	586,740 308,395 148,081
Station DMA Total	Cable TV Households	Non-cable TV Households	Total TV Households
Estimated Station Totals * Average Weekly Circulation (2004) Average Daily Circulation (2004)	293,940 204,367	90,350 49,570	384,290 253,937 125,524
Other DMA Total	Cable TV Households	Non-cable TV Households	Total TV Households
Estimated Station Totals * Average Weekly Circulation (2004) Average Daily Circulation (2004)	133,420 46,404	69,030 8,054	202,450 54,458 22,557

^{*}Estimated station totals are sums of the Nielsen TV and Cable TV household estimates for each county in which the station registers viewing of more than 5% as per the Nielsen Survey Methods.

WFXV Ch. 33

Network Service: FOX.

Licensee: Nexstar Finance Inc., 909 Lake Carolyn Pkwy., Suite 1450, Irving, TX 75039

Studio: 5956 Smith Hill Rd., Utica, NY 13503.

Mailing Address: 5956 Smith Hill Rd., Utica, NY 13503.

Phone: 315-337-3300; 315-797-5220. Fax: 315-337-1862.

E-mall: stevengenett@utica.tv

Web Site: http://www.fox33wfxv.com

Technical Facilities: Channel No. 33 (584-590 MHz). Authorized power: 854-kw max. visual. Antenna: 633-ft above av. terrain, 157-ft. above ground, 1532-ft. above sea

level

Latitude 43° 02' 14" Longitude 75° 26' 40"

Transmitter: Prospect Hill, Skyline Dr., Kirkland.

Digital Facilities: Channel No. 27 (548-554 MHz). Power: 688-kw max, visual. Antenna: 1421-ft above av. terrain, 971-ft. above ground, 2349-ft. above sea level.

Latitude 43° 02' 13' Longitude 75° 26' 41'

FCC Digital File Number: BPCDT-19991029AIE. (pending).

Note: Latitude and longitude coordinates shown are based on the North American Datum of 1927 (NAD 27) as currently required by the Mass Media Bureau of the FCC.

News Service: INN.

Ownership: Nexstar Broadcasting Group Inc. (Group Owner).

Began Operation: December 9, 1986. Merger of Quorum Broadcast Holdings Inc. into present owner approved by FCC October 30, 2003.

Represented (sales): Millennium Sales & Marketing.

Represented (legal): Drinker Biddle & Reath LLP.

Personnel:

Steve Genett, Vice President & General Manager.

Mike Moran, Operations.

Jim Castellano, General & Local Sales Manager.

Cyndi Deep, Regional Sales Manager.

Bob Glass, Chief Engineer.

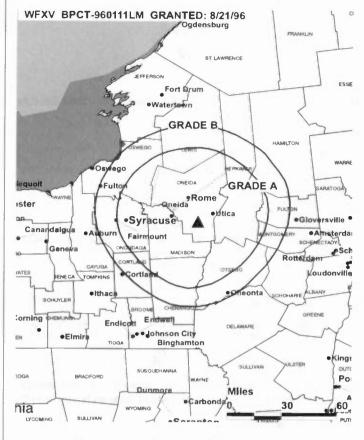
Dean Mercier, Business Manager.

Dina Vivacqa, Program Director & Traffic Manager.

Allen Williams, Promotions Director.

Rick Lewis, Production Manager & Creative Services Director.

Rates: On request.



© 2005 Warren Communications News

City of License: Utica. Station DMA: Utica, NY. Rank: 166.

Circulation © 2004 Nielsen. Coverage based on Nielsen study.

GrandTotal	Cable	Non-cable	Total
	TV Households	TV Households	TV Households
Estimated Station Totals * Average Weekly Circulation (2004) Average Daily Circulation (2004)	151,470 51,327	34,820 6,213	186,290 57,540 18,603

Station OMA Total	Cable	Non-cable	Total
	TV Households	TV Households	TV Households
Estimated Station Totals * Average Weekly Circulation (2004) Average Daily Circulation (2004)	79,620 36,981	25,680 3,517	105,300 40,498 13,839

Other OMA Total	Cable	Non-cable	Total
	TV Households	TV Households	TV Households
Estimated Station Totals * Average Weekly Circulation (2004) Average Daily Circulation (2004)	71,850 14,346	9,140 2,696	80,990 17,042 4,764

^{*}Estimated station totals are sums of the Nielsen TV and Cable TV household estimates for each county in which the station registers viewing of more than 5% as per the Nielsen Survey Methods.

WKTV Ch. 2

Network Service: NBC.

Licensee: Smith Television of New York License Holdings LLC, 700 Central Ave., Suite 201, St. Petersburg, FL 33701.

Studio: 5936 Smith Hill Rd., Utica, NY 13502. Mailing Address: Box 2, Utica, NY 13503

Phone: 315-733-0404. Fax: 315-793-3498.

E-mall: newslink2@wktv.com Web Site: http://www.wktv.com

Technical Facilities: Channel No. 2 (54-60 MHz). Authorized power: 34.7-kw visual, 6.9-kw aural. Antenna: 1380-ft above av. terrain, 1065-ft. above ground, 2381-ft.

above sea level

Latitude Longitude

Transmitter: Near Middleville.

Digital Facilities: Channel No. 29 (560-566 MHz). Power: 131-kw max. visual. Antenna: 1319-ft above av. terrain, 955-ft. above ground, 2270-ft. above sea level.

43° 006' 009" Latitude 74° Longitude 56 27

Note: Latitude and longitude coordinates shown are based on the North American Datum of 1927 (NAD 27) as currently required by the Mass Media Bureau of the FCC.

Multichannel TV Sound: Stereo only.

Satellite Earth Station: Transmitter RCA; Harris, 6-meter; Harris receivers.

News Service: AP

Ownership: Harron Television Holdings LP (Group Owner); Smith Television of New York Inc. (Group Owner).

Began Operation: December 1, 1949. Sale to Harron Communications Corp. by Kallet Theatres principals approved by FCC December 30, 1958 (Television Digest, Vol. 14:45, 46, 49; 15:1). Transfer of control to Smith Television of New York Inc. approved by FCC May 27, 1992. Sale to Smith Media License Holdings LLC pends.

Represented (sales): Continental Television Sales.

Represented (legal): Hogan & Hartson LLP.

Personnel:

Robert N. Smith, President

Vic Vetters, General Manager, News Director & National Sales Manager.

Frank Abbadessa, Local Sales Manager.

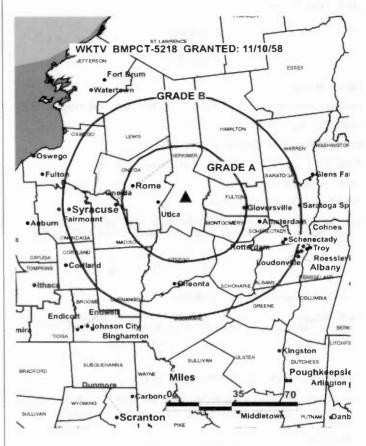
Tom McNicholl, Chief Engineer.

Ken McCoy, Business Manager.

Tom Coyne, Program Director.

Tom Erskine. Production Director & Promotion Director.

Carleen Battista, Traffic Manager



© 2005 Warren Communications News

Highest 30 Sec. Rate: \$2000

City of License: Utica, Station DMA: Utica, NY, Rank: 166.

Circulation © 2004 Nielsen. Coverage based on Nielsen study

GrandTotal	Cable TV Households	Non-cable TV Households	Total TV Households
Estimated Station Totals * Average Weekly Circulation (2004) Average Dally Circulation (2004)	151,470 87,355	58,760 17,109	210,230 104,464 64,151
Station DMA Total	Cable TV Households	Non-cable TV Households	Total TV Households
Estimated Station Totals * Average Weekly Circulation (2004) Average Daily Circulation (2004)	79,620 65,982	25,680 10,876	105,300 76,858 50,820
Other DMA Total	Cable TV Households	Non-cable TV Households	Total TV Households
Estimated Station Totals * Average Weekly Circulation (2004) Average Daily Circulation (2004)	71,850 21,373	33,080 6,233	104,930 27,606 13,331

^{*}Estimated station totals are sums of the Nielsen TV and Cable TV household estimates for each county In which the station registers viewing of more than 5% as per the Nielsen Survey Methods.

WUTR-DT Ch. 30

Network Service: ABC.

Licensee: Mission Broadcasting Inc., 544 Red Rock Dr., Wadsworth, OH 44281.

Studio: 5956 Smith Hill Rd., Utica, NY 13503.

Mailing Address: Box 20, Utica, NY 13503.

Phone: 315-797-5220. Fax: 315-797-5409.

Web Site: http://www.wutr.com/

Technical Facilities: Channel No. 30 (566-572 MHz). Authorized power: 50-kw max. vlsual. Antenna: 745-ft above av. terrain, 341-ft. above ground, 1562-ft. above sea

level.

Latitude 43° 008' 43" Longitude 75° 10' 35"

Note: Latitude and longitude coordinates shown are based on the North American Datum of 1927 (NAD 27) as currently required by the Mass Media Bureau of the FCC.

Ownership: Mission Broadcasting Inc. (Group Owner).

Began Operation: October 13, 2003.

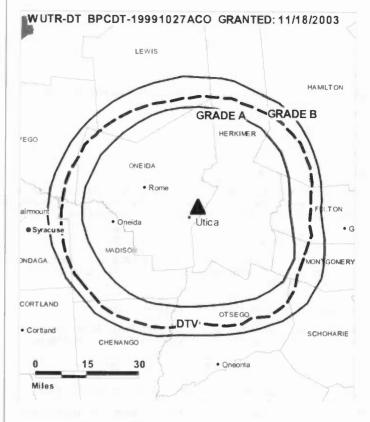
Represented (sales): Millennlum Sales & Marketing.
Represented (legal): Driñker Biddle & Reath LLP.

Personnel:

Diane Sinbad, Station Manager.

Robert Hajec, Chief Engineer & Operations Manager.

City of License: Utica. Station DMA: Utica, NY. Rank: 166.



© 2005 Warren Communications News

WUTR Ch. 20

Network Service: ABC.

Licensee: Mission Broadcasting Inc., 544 Red Rock Dr., Wadsworth, OH 44281.

Studio: 5956 Smith Hill Rd., Utica, NY 13503.

Mailing Address: Box 20, Utica, NY 13503.

Phone: 315-797-5220. Fax: 315-797-5409.

Web Site: http://www.wutr20.com

Technical Facilities: Channel No. 20 (506-512 MHz), Authorized power: 1156-kw max. & 748-kw horizontal visual, 115.6-kw & 74.8-kw horizontal aural. Antenna: 798-ft above av. terrain, 427-ft. above ground, 1643-ft. above sea level.

Latitude 43° 08' 43" Longitude 75° 10' 35"

Requests CP for change to 1150-kw max. visual, 801-ft above av. terrain, 400-ft. above ground, 1621-ft. above sea level; lat. 43° 08' 43", long. 75° 10' 35", BPCT-20021218AAM.

Transmitter: Atop Smlth Hill, approx. 2-mi. NE of Utica city limits.

Digital Facilities: Channel No. 30 (566-572 MHz). Power: 50-kw max. visual. Antenna: 745-ft above av. terrain, 341-ft. above ground, 1562-ft. above sea level.

Latitude 43° 008' 43' Longitude 75° 10' 35'

FCC Digital File Number: BPCDT-19991027ACO. Granted: November 18, 2003.

Note: Latitude and longitude coordinates shown are based on the North American Datum of 1927 (NAD 27) as currently required by the Mass Media Bureau of the FCC.

Satellite Earth Stations: Andrew, 4.5-meter C-band; United Satellite Systems, 5-meter C-band; Sclentific-Atlanta, Avantek receivers.

News Service: AP

Ownership: Clear Channel Communications Inc. (Group Owner).

Began Operation: February 28, 1970. Sale to Park Acquisition Inc. approved by FCC March 27, 1995. Sale to Media General Inc. approved by FCC November 22, 1996. Sale to Utica Television Partners LLC by Media General Inc. approved by FCC June 18, 1997. Sale to The Ackerley Group by Utica Television Partners LLC approved by FCC January 11, 2000. In stock swap, Clear Channel Broadcasting Inc. acquired The Ackerley Group. FCC approved deal May 29, 2002. Sale to present owner by Clear Channel Broadcasting Inc. approved by FCC March 5, 2004.

Represented (sales): Millennium Sales & Marketing

Represented (legal): Drinker Biddle & Reath LLP.

Personnel:

David Males, General Manager.

Genny Kukulech, Sales & Marketing Manager.

Vince Spicola, Program Director.

Shannon Sisson, Traffic Manager.

Robert Hajec, Chief Engineer & Operations Manager.



© 2005 Warren Communications News

Rates: On request.

City of License: Utica, Station DMA: Utica, NY. Rank: 166

Circulation © 2004 Nielsen. Coverage based on Nielsen study.

GrandTotal	Cable TV Households	Non-cable TV Households	Total TV Households
Estimated Station Totals * Average Weekly Circulation (2004) Average Daily Circulation (2004)	133,880 54,993	25,220 6,571	159,100 61,564 25,925
Station DMA Total	Cable	Non-cable	Total

Station DMA Total	Cable	Non-cable	Total
	TV Households	TV Households	TV Households
Estimated Station Totals * Average Weekly Circulation (2004) Average Dally Circulation (2004)	79,620 47,111	16,080 4,642	95,700 51,753 22,241

Other DMA Total	Cable TV Households	Non-cable TV Households	Total TV Households
Estimated Station Totals * Average Weekly Circulation (2004) Average Daily Circulation (2004)	54,260 7,882	9,140 1,929	63,400 9,811 3,684

^{*}Estimated station totals are sums of the Nielsen TV and Cable TV household estimates for each county in which the station registers viewing of more than 5% as per the Nielsen Survey Methods.

WWTI Ch. 50

Network Service: ABC.

Licensee: Central NY News Inc., 1155 Connecticut Ave. NW, c/o Rubin, Winston, Suite 600, Washington, DC 20036.

Studio: 1222 Arsenal St., Watertown, NY 13601.

Mailing Address: Box 6250, Watertown, NY 13601

Phone: 315-785-8850. Fax: 315-785-0127.

E-mail: David@wwti50.com

Web Site: http://www.wwti50.com

Technical Facilities: Channel No. 50 (686-692 MHz). Authorized power: 1000-kw max. visual, 100-kw aural. Antenna: 1268-ft above av. terrain, 975-ft. above ground, 2470-ft. above sea level.

Latitude 43° 52' 47' Longitude 75° 43' 11'

Transmitter: Hayes Rd., near Denmark

Digital Facilities: Channel No. 21 (512-518 MHz). Power: 25-kw max. vlsual, aural. Antenna: 1086-ft above av. terrain, 801-ft. above ground, 2297-ft. above sea level.

Latitude 43° 52' 47" Longitude 75° 43' 12"

FCC Digital File Number: BPCDT-19991029ABH. Granted: February 12, 2001.

Note: Latitude and longitude coordinates shown are based on the North American Datum of 1927 (NAD 27) as currently required by the Mass Media Bureau of the FCC.

Dwnership: Clear Channel Communications Inc. (Group Owner).

Began Operation: January 3, 1988.

Represented (sales): Blair Television.

Represented (legal): Rubin, Winston, Diercks, Harris & Cooke LLP.

Personnel:

David J. Males, General Manager.

Bill Doyle, Local Sales Manager.

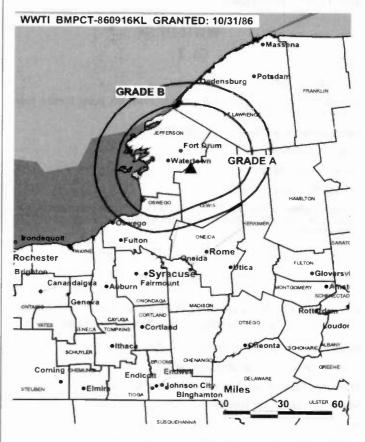
Keith Rudes, Chief Engineer.

Bill Hart. News Director.

Bobby Walker, Creative Services Director.

Debbie Matusiak, Traffic Manager.

Rates: On request.



© 2005 Warren Communications News

City of License: Watertown. Station DMA: Watertown, NY. Rank: 175.

Circulation © 2004 Nielsen. Coverage based on Nielsen study.

Estimated Station Totals *

Average Weekly Circulation (2004) Average Daily Circulation (2004)

Gran dT otal	Cable	Non-cable	Total
	TV Households	TV Households	TV Households
Estimated Station Totals * Average Weekly Circulation (2004) Average Daily Circulation (2004)	63,200 30,882	28,080 5,960	91,280 36,842 15,142
Station OMA Total	Cable	Non-cable	Total
	TV Households	TV Households	TV Households

^{*}Estimated station totals are sums of the Nielsen TV and Cable TV household estimates for each county in which the station registers viewing of more than 5% as per the Nielsen Survey Methods.

63,200 30,882

91,280

36,842

15,142

28,080

5,960

WWTI-DT Ch. 21

Network Service: ABC

Licensee: Central NY News Inc., 1155 Connecticut Ave. NW, Rubin, Winston, Suite 600, Washington, DC 20036.

Mailing Address: Box 6250, Watertown, NY 13601.

Phone: 727-821-7900.

E-mail: davld@wwti50.com

Web Site: http://www.wwti50.com

Technical Facilities: Channel No. 21 (512-518 MHz). Authorized power: 25-kw max. visual, aural. Antenna: 1086-ft above av. terrain, 801-ft. above ground, 2297-ft.

above sea level.

Latitude 43° 52' 47" Longitude 75° 43' 12"

Note: Latitude and longitude coordinates shown are based on the North American Datum of 1927 (NAD 27) as currently required by the Mass Media Bureau of the FCC.

Ownership: Clear Channel Communications Inc. (Group Owner).

Began Operation: Station operating; no on-air date

Represented (legal): Rubin, Winston, Diercks, Harris & Cooke LLP.

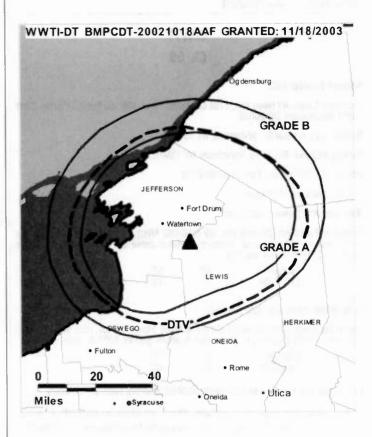
Represented (sales): Blair Television.

Personnel:

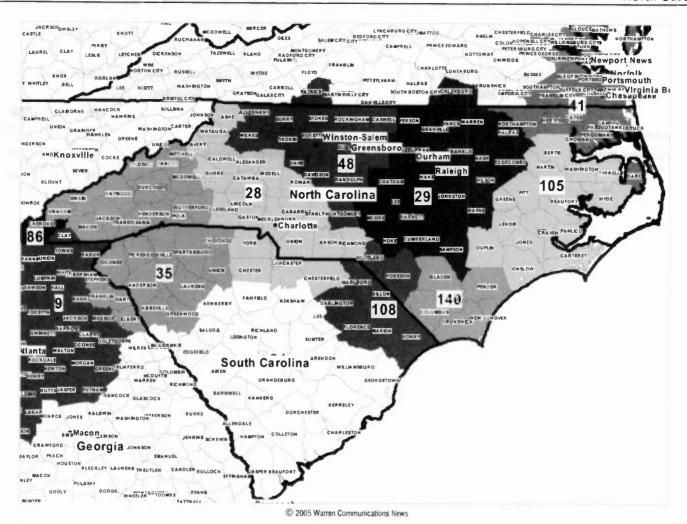
David J. Males, General Manager.

Bill Doyle, Local Sales Manager.

City of License: Watertown. Station DMA: Watertown, NY. Rank: 175.



© 2005 Warren Communications News



MARKET	NIELSEN DMA TV HOUSEHOLDS	RANK	MARKET AREA COMMERCIAL STATIONS
Atlanta, GA	2,059,450	9	WAGA-DT (27); WAGA (5); WATL-DT (25); WATL (36); WGCL-DT (19); WGCL-TV (46); WHSG-DT (44); WHSG-TV (63); WPXA-DT (51); WPXA (14); WSB-DT (39); WSB-TV (2); WTBS-DT (20); WTBS (17); WUPA-DT (43); WUPA (69); WUVG-DT (48); WUVG-TV (34); WXIA-DT (10); WXIA-TV (11)
Charlotte, NC.	1,004,440	28	WAXN-DT (50); WAXN (64); WBTV-DT (23); WBTV (3); WCCB-DT (27); WCCB (18); WCNC-DT (22); WCNC-TV (36); WHKY-DT (40); WHKY-TV (14); WJZY-DT (47); WJZY (46); WSDC-DT (34); WSDC-TV (9); WWWB-DT (39); WWWB (55)
Raleigh-Durham (Fayetteville), NC	966,720	29	WFPX-DT (36); WFPX (62); WLFL-DT (57); WLFL (22); WNCN-DT (55); WNCN (17); WRAL-DT (53); WRAL-TV (5); WRAY-DT (42); WRAY-TV (30); WRAZ-DT (49); WRAZ (50); WRDC-DT (27); WRDC (28); WRPX-DT (15); WRPX (47); WTVD-DT (52); WTVD (11); WUVC-TV (40)
Greenville-Spartanburg-Anderson, SC-Asheville, N	C 813,210	35	WASV-DT (45); WASV-TV (62); WBSC-DT (14); WBSC-TV (40); WGGS-TV (16); WHNS-DT (57); WHNS (21); WLDS-DT (56); WLDS (13); WNEG-TV (32); WSPA-DT (53); WSPA-TV (7); WYFF-DT (59); WYFF (4)
Norfolk-Portsmouth-Newport News, VA	707,750	41	WAVY-DT (31); WAVY-TV (10); WGNT-DT (50); WGNT (27); WPXV-DT (46); WPXV (49); WSKY-TV (4); WTKR-DT (40); WTKR (3); WTVZ-DT (38); WTVZ (33); WVBT-DT (29); WVBT (43); WVEC-DT (41); WVEC-TV (13)
Greensboro-High Point-Winston Salem, NC	648,860	48	WFMY-DT (51); WFMY-TV (2); WGHP-DT (35); WGHP (8); WGPX (16); WLXI-DT (43); WLXI-TV (61); WTWB-DT (19); WTWB-TV (20); WUPN-DT (33); WUPN-TV (48); WXII-DT (31); WXII (12); WXLV-DT (29); WXLV-TV (45)
Chattanooga, TN	353,210	86	WDEF-DT (47); WDEF-TV (12); WDSI-DT (40); WDSI-TV (61); WELF-TV (23); WFLI-TV (53); WRCB-DT (13); WRCB-TV (3); WTVC-DT (35); WTVC (9)
Greenville-New Bern-Washington, NC	270,200	105	WCTI-DT (48); WCTI-TV (12); WEPX (38); WFXI-DT (24); WFXI (8); WITN-TV (7); WNCT-DT (10); WNCT-TV (9); WPXU-DT (34); WPXU-TV (35); WYDD (14)
Myrtle Beach-Florence, SC	265,370	108	WBTW-DT (56); WBTW (13); WFXB-DT (18); WFXB (43); WPDE-DT (16); WPDE-TV (15); WWMB-DT (20); WWMB (21)
Wilmington, NC	163,560	140	WECT-DT (44); WECT (6); WSFX-DT (30); WSFX-TV (26); WWAY-DT (46); WWAY (3)

2005 Edition

(Continued on next page)

North Carolina *Digital* Station Totals as of December 1, 2004

	VHF	UHF	TOTAL
Commercial Television	1	30	31
Educational Television	1	11	12
	2	41	43

North Carolina Analog Station Totals as of December 1, 2004

	VHF	UHF	TOTAL
Commercial Television	14	23	37
Educational Television	2	10	12
	16	33	49

WASV-DT

Ch. 45

Network Service: UPN.

Licensee: Media General Broadcasting of South Carolina Holdings Inc., 333 E. Franklin

St., Richmond, VA 23219.

Studio: 250 International Dr., Spartanburg, SC 29303. Mailing Address: Box 1717, Spartanburg, SC 29304.

Phone: 864-576-7777. Fax: 864-595-4615.

E-mail: upn62@wasv.com Web Site: http://www.wasv.com

Technical Facilities: Channel No. 45 (656-662 MHz). Authorized power: 1000-kw max. visual. Antenna: 1821-ft above av. terrain, 696-ft. above ground.

Latitude Longitude

Note: Latitude and longitude coordinates shown are based on the North American Datum of 1927 (NAD 27) as currently required by the Mass Media Bureau of the FCC.

Ownership: Media General Inc. (Group Owner)

Began Operation: March 8, 2002. Operating under Special Temporary Authority at 48-kw max. visual.

Personnel:

Bill Lane, Vice President & General Manager.

Brian Marsh, Station & General Sales Manager.

Kelly Oliver, Local Sales Manager.

Ken Elmore, News Director.

Ron Peeler, Chief Engineer.

Laura Nunamacher, Business Manager.

Shukriyyah Fareed, Program Director.

Bill Shatten, Promotion & Public Affairs Manager.

Heather Campbell, Production Manager.

Gladys Davis, Traffic Manager.

City of License: Asheville.

Station DMA: Greenville-Spartanburg-Anderson, SC-Asheville, NC, Rank: 35.

WASV-TV Ch. 62

Network Service: UPN.

Licensee: Media General Broadcasting of South Carolina Holdings Inc., 333 E. Franklin St., Richmond, VA 23219.

Studio: 250 International Dr., Spartanburg, SC 29303 Mailing Address: Box 1717, Spartanburg, SC 29304.

Phone: 864-576-7777. Fax: 864-595-4615.

E-mail: upn62@wasv.com

Web Site: http://www.wasv.com

Technical Facilities: Channel No. 62 (758-764 MHz). Authorized power: 5000-kw max. visual. Antenna: 1823-ft above av. terrain, 696-ft. above ground, 4121-ft. above sea level.

Latitude 35° 13' 20' Longitude 82° 32' 58'

Digital Facilities: Channel No. 45 (656-662 MHz). Power: 1000-kw max. visual Antenna: 1821-ft above av. terraln, 696-ft. above ground.

Latitude 35° 13' 20' Longitude 82° 32' 58'

FCC Digital File Number: BPCDT-19991101AGU. Granted: January 24, 2001.

Note: Latitude and longitude coordinates shown are based on the North American Datum of 1927 (NAD 27) as currently required by the Mass Media Bureau of the FCC.

Multichannel TV Sound: Stereo only.

Satellite Earth Stations: Transmitter Harris; Microdyne, KC-band; Andrew, KC-band.

LMA: Local marketing agreement with WSPA-TV (C), Greenville-Spartanburg.

Dwnership: Media General Inc. (Group Owner).

Began Operation: June 1, 1986. Due to financial & technical difficulties, station ceased operations from early 1991 until April 1994, when it resumed service at reduced power. On January 17, 1996, storm caused tower to collapse. Station resumed operations August 1996. Sale to present owner by Pappas Telecasting Companies approved by FCC January 15, 2002.

Represented (legal): Borsari & Paxson.

Personnel:

Bill Lane, Vice President & General Manager.

Brian Marsh, Station & General Sales Manager.

Kelly Dliver, Local Sales Manager.

Ken Elmore, News Director

Ron Peeler, Chief Engineer.

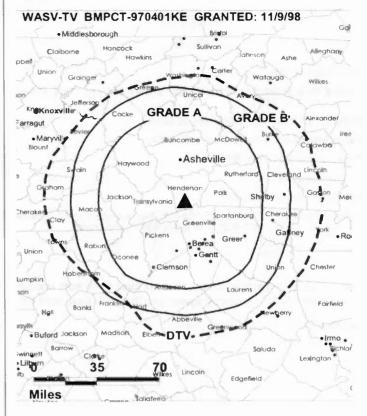
Laura Nunamacher, Business Manager.

Shukriyyah Fareed, Program Director.

Bill Shatten, Promotion & Public Affairs Manager.

Heather Campbell, Production Manager.

Gladys Davis, Traffic Manager.



© 2005 Warren Communications News

Rates: On request.

GrandTotal

City of License: Asheville.

Average Daily Circulation (2004)

Station DMA: Greenville-Spartanburg-Anderson, SC-Asheville, NC. Rank: 35.

Circulation © 2004 Nielsen. Coverage based on Nielsen study

	TV Households	TV Households	TV Households
Estimated Station Totals * Average Weekly Circulation (2004) Average Daily Circulation (2004)	454,720 111,536	329,340 64,197	784,060 175,733 53,259
Station DMA Total	Cable	Non-cable	Total
	TV Households	TV Households	TV Households
Estimated Station Totals * Average Weekly Circulation (2004) Average Dally Circulation (2004)	450,850 110,959	311,660 62,137	762,510 173,096 52,919
Other DMA Total	Cable	Non-cable	Total
	TV Households	TV Households	TV Households
Estimated Station Totals * Average Weekly Circulation (2004)	3,870	17,680	21,550
	577	2,060	2,637

Cable

Non-cable

Total

340

^{*}Estimated station totals are sums of the Nielsen TV and Cable TV household estimates for each county In which the station registers viewing of more than 5% as per the Nielsen Survey Methods.

North Carolina — Belmont-Charlotte

WJZY Ch. 46

Network Service: UPN.

Licensee: WJZY-TV Inc., Box 668400, Charlotte, NC 28266-8400.

Studio: 3501 Performance Rd., Charlotte, NC 28214.

Mailing Address: 3501 Performance Rd., Charlotte, NC 28214.

Phone: 704-398-0046. Fax: 704-393-8407.

E-mail: Info@upn46.com

Web Site: http://www.upn46.com

Technical Facilities: Channel No. 46 (662-668 MHz). Authorized power: 5000-kw max. visual, 500-kw aural. Antenna: 1948-ft above av. terrain, 1921-ft. above

ground, 2721-ft. above sea level.

Latitude Longitude

35° 81° 21' 09' 44" 19"

Transmitter: 2.9-mi. NE of Dallas, 0.7-mi. SE of intersection of Hwys. 1001 & 1836.

FCC Digital File Number: BPCDT-19990927AAK. (pending).

Note: Latitude and longitude coordinates shown are based on the North American Datum of 1927 (NAD 27) as currently required by the Mass Media Bureau of the FCC.

Multichannel TV Sound: Stereo and separate audio program.

Satellite Earth Stations: Transmitter Astron; United Satellite Systems, 4.5-meter Ku-band; United Satellite Systems, 5-meter C-band; Scientific-Atlanta receivers.

Ownership: Capitol Broadcasting Co. Inc. (Group Owner).

Began Operation: July 8, 1987. Sale to present owner approved by FCC November 20, 1987.

Represented (sales): TeleRep Inc.

Represented (legal): Fletcher, Heald & Hildreth PLC.

Represented (engineering): Moffet, Larson & Johnson Inc.

Personnel:

Will Davis, Vice President & General Manager.

Shawn Harris, General Sales Manager.

Matthew Livoti, Local Sales Manager.

Brian Corrigan, National Sales Manager.

John Bishop, Engineering Manager.

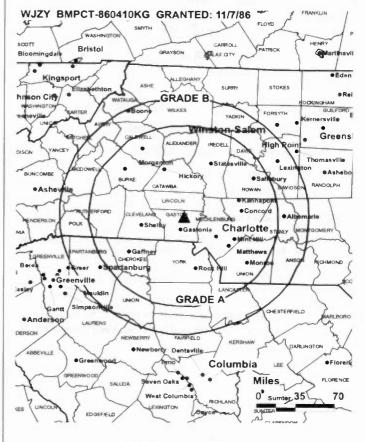
Jacqueline Draper, Business Manager.

Joe Heaton, Program Director.

Andre Boyd, Promotion & Marketing Manager.

Mary Sellars, Traffic Manager.

Rates: On request.



© 2005 Warren Communications News

City of License: Belmont. Station DMA: Charlotte, NC. Rank: 28.

Circulation © 2004 Nielsen. Coverage based on Nielsen study.

Average Weekly Circulation (2004)

Average Daily Circulation (2004)

GrandTotal	Cable	Non-cable	Total
	TV Households	TV Households	TV Households
Estimated Station Totals * Average Weekly Circulation (2004) Average Daily Circulation (2004)	705,470 198,167	407,470 99,596	1,112,940 297,763 96,510
Station DMA Total	Cable	Non-cable	Total
	TV Households	TV Households	TV Households
Estimated Station Totals *	663,450	319,520	982,970

Other DMA Total	Cable TV Households	Non-cable TV Households	Total TV Households
Estimated Station Totals *	42,020	87,950	129,970
Average Weekly Circulation (2004)	9,490	8,174	17,664
Average Daily Circulation (2004)			4,648

188,677

91,422

280,099

91,862

*Estimated station totals are sums of the Nielsen TV and Cable TV household estimates for each county in which the station registers viewing of more than 5% as per the Nielsen Survey Methods.

North Carolina --- Belmont-Charlotte

WJZY-DT

Ch. 47

Network Service: UPN.

Grantee: WJZY-TV Inc., 3501 Performance Rd., Charlotte, NC 28214.

Studio: 3501 Performance Rd., Charlotte, NC 28214-9056. Mailing Address: Box 668400, Charlotte, NC 28266-8400.

Phone: 704-398-0046. Fax: 704-393-8407.

E-mail: info@wjzy.com

Web Site: http://www.upn46.com

Technical Facilities: Channel No. 47 (668-674 MHz). Authorized power: 225-kw max. visual. Antenna: 1814-ft above av. terraln, 1780-ft. above ground.

Latitude

Longitude

21' 09'

44" 19"

Note: Latitude and longitude coordinates shown are based on the North American Datum of 1927 (NAD 27) as currently required by the Mass Media Bureau of the FCC.

Ownership: Capitol Broadcasting Co. Inc. (Group Owner).

Began Operation: May 14, 2002. Operating under Special Temporary Authority at 400-kw max. visual.

Represented (sales): TeleRep Inc.

Personnel:

Will Davis, Vice President & General Manager.

Shawn Harris, General Sales Manager.

Matthew Livoti, Local Sales Manager.

Brian Corrigan, National Sales Manager.

John Bishop, Engineering Manager.

Jacqueline Draper, Business Manager.

Joe Heaton, Program Director.

Andre Boyd, Manager of Marketing & Promotions.

Mary Sellars, Traffic Manager.

City of License: Belmont. Station DMA: Charlotte, NC. Rank: 28.

WGPX Ch. 16

Network Service: PAX.

Licensee: Paxson Greensboro License Inc., 601 Clearwater Park Rd., West Palm Beach, FL 33401

Studio: 1114 N. O'Henry Blvd., Greensboro, NC 27405.

Sales Office: 700 Coliseum Dr., Winston-Salem, NC 27106.

Mailing Address: 1114 N. O'Henry Blvd., Greensboro, NC 27405

Phone: 336-272-9227. Fax: 336-703-6138.

E-mail: ghaywood@hearst.com Web Site: http://www.pax.net

Technical Facilities: Channel No. 16 (482-488 MHz). Authorized power: 4970-kw max. visual. Antenna: 791-ft above av. terrain, 774-ft. above ground, 1512-ft. above

sea level.

Latitude Longitude

Transmitter: Approx. 0.4-mi. E of US 29, 0.5-mi. W of Rte. 2629, 0.3-ml. N of Rockingham/Gullford county line

Digital Facilities: Channel No. 14 (470-476 MHz). Power: 95-kw max. visual. Antenna: 699-ft above av. terrain, 690-ft. above ground, 1428-ft. above sea level.

> 54' 21' Longitude 39

FCC Digital File Number: BPDCT-990507KG. Granted: March 14, 2003.

Note: Latitude and longitude coordinates shown are based on the North American Datum of 1927 (NAD 27) as currently required by the Mass Media Bureau of the FCC.

Satellite Earth Station: Transmitter Comark; Paracilpse, 3-meter C-band; M/ A-Com, ChannelMaster receivers.

Ownership: Paxson Communications Corp. (Group Owner)

Began Operation: August 7, 1984. Sale of 20% to Carmelo Selestre from Keam family members approved by FCC November 7, 1984. Sale to Television Communications Inc. (Jack Rehburg, et al.,) approved by FCC November 20, 1985. Sale to present owner by Television Communications Inc. approved by FCC July 15, 1996 (Television Digest, Vol. 36:19)

Represented (legal): Dow, Lohnes & Albertson PLLC

Personnel:

Glenn Haywood, General Manager.

Denise Sappington, Sales Manager.

Susan Chappell, National Sales Manager.

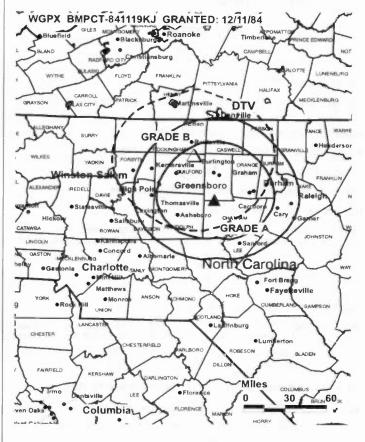
Keith Coleman, Master Control Supervisor.

Dana Lambert, Business Manager,

Leslie Cofield, Promotion Director.

Stephanie Black, Traffic Manager.

Eric Brown, Public Affairs Director.



© 2005 Warren Communications News

Highest 30 Sec. Rate: \$75.

City of License: Burlington.

Station DMA: Greensboro-High Point-Winston Salem, NC. Rank: 48.

Circulation @ 2004 Nielsen. Coverage based on Nielsen study.

GrandTotal	Cable	Non-cable	Total
	TV Households	TV Households	TV Households
Estimated Station Totals * Average Weekly Circulation (2004) Average Daily Circulation (2004)	445,110 73,614	190,270 25,776	635,380 99,390 25,540

Station DMA Total	Cable	Non-cable	Total
	TV Households	TV Households	TV Households
Estimated Statlon Totals * Average Weekly Circulation (2004) Average Daily Circulation (2004)	445,110 73,614	155,630 23,991	600,740 97,605 25,291

Other DMA Total	Cable TV Households	Non-cable TV Households	Total TV Households
Estimated Station Totals *	0	34.640	34,640
Average Weekly Circulation (2004) Average Daily Circulation (2004)	0	1,785	1,785 249

^{*}Estimated station totals are sums of the Nielsen TV and Cable TV household estimates for each county in which the station registers viewing of more than 5% as per the Nielsen Survey Methods

WBTV Ch. 3

Network Service: CBS.

Licensee: Jefferson-Pilot Communications Co., One Julian Price Place, Charlotte, NC 28208.

Studio: One Julian Price Place, Charlotte, NC 28208.

Mailing Address: One Julian Price Place, Charlotte, NC 28208.

Phone: 704-374-3500. Fax: 704-374-3889

E-mail: wbtvwebmaster@wbtv.com; mmacmillan@wbtv.com

Web Site: http://www.wbtv.com

Technical Facilities: Channel No. 3 (60-66 MHz). Authorized power: 100-kw visual, 16.4-kw aural, Antenna: 1775-ft above av. terrain, 1854-ft. above ground, 2572-ft. above sea level.

Latitude 35° 21' 51" Longitude 81° 11' 13"

Transmitter: Rte. 3, Bob Friday Rd., Dallas

Digital Facilities: Channel No. 23 (524-530 MHz). Power: 1000-kw max. visual. Antenna: 1853-ft above av. terrain, 1932-ft. above ground, 2650-ft. above sea level.

Latitude 35° 21' 51' Longitude 81° 11' 13'

FCC Digital File Number: BPCDT-970919KE. Granted: October 02, 1997.

Note: Latitude and longitude coordinates shown are based on the North American Datum of 1927 (NAD 27) as currently required by the Mass Media Bureau of the FCC.

Multichannel TV Sound: Stereo only.

Satellite Earth Stations: Transmitter RCA; Satcom Technologies, 5.6-meter Kuband; Scientific-Atlanta, 7-meter C-band; Scientific-Atlanta, 10-meter C-band; Scientific-Atlanta, Microdyne receivers.

AM Affiliate: WBT, 50-kw, 1110 kHz, .

FM Affiliate: WBT-FM, 25-kw, 99.3 MHz, WLNK, 100-kw, 107.9 MHz, 1700-ft.

SNG Mobile Dish: 2.3-meter Ku-band.

News Service: AP.

Ownership: Jefferson-Pilot Communications Co. (Group Owner).

Began Operation: July 15, 1949.

Represented (sales): Petry Television Inc. Represented (legal): Wiley, Rein & Fielding.

Represented (engineering): Denny & Associates PC:

Personnel:

John Shreves, President, Television,

Mary MacMillan, Vice President & General Manager.

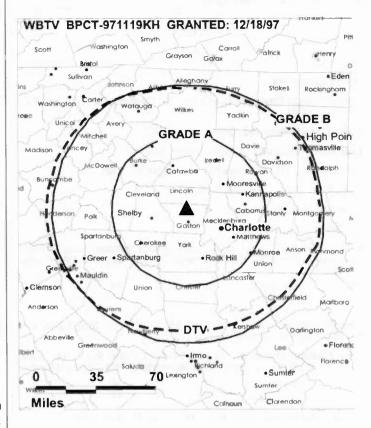
John Humphries, General Sales Manager.

Mark Miller, National Sales Manager.

Mark Fingerle, Chief Engineer.

Cecily Durrett, Program & Promotion Director.

John Steed, Production Manager.



© 2005 Warren Communications News

Shelly Hill, Research Director.

Calvin Riddle, Traffic Manager.

Susan Hancock, Community Affairs Director.

Rates: On request.

GrandTotal

City of License: Charlotte. Station DMA: Charlotte, NC. Rank: 28.

Circulation © 2004 Nielsen. Coverage based on Nielsen study.

Estimated Station Totals * Average Weekly Circulation (2004) Average Daily Circulation (2004)	770,440 493,343	424,180 201,258	1,194,620 694,601 358,287
Station OMA Total	Cable TV Households	Non-cable TV Households	Total TV Households
Estimated Station Totals * Average Weekly Circulation (2004) Average Daily Circulation (2004)	663,450 469,730	323,380 188,873	986,830 658,603 341,999
Other OMA Total	Cable TV Households	Non-cable TV Households	Total TV Households
Estimated Station Totals * Average Weekly Circulation (2004) Average Daily Circulation (2004)	106,990 23,613	100,800 12,385	207,790 35,998 16,288

Cable

Non-cable

TV Households TV Households TV Households

Total

^{*}Estimated station totals are sums of the Nielsen TV and Cable TV household estimates for each county in which the station registers viewing of more than 5% as per the Nielsen Survey Methods.

WBTV-DT Ch. 23

Network Service: CBS.

Licensee: Jefferson-Pilot Communications Co., One Julian Price Place, Charlotte, NC

28208.

Studio: One Julian Price Place, Charlotte, NC 28208.

Mailing Address: One Julian Price Place, Charlotte, NC 28208.

Phone: 704-374-3500. Fax: 704-374-3889.

E-mail: webmaster@wbtv.com; mmacmillan@wbtv.com

Web Site: http://www.wbtv.com

Technical Facilities: Channel No. 23 (524-530 MHz). Authorized power: 1000-kw max. visual. Antenna: 1853-ft above av. terrain, 1932-ft. above ground, 2650-ft.

above sea level.

Latitude 35° 21' 51' Longitude 81° 11' 13'

Transmitter: Rte. 3, Bob Friday Rd., Dallas.

Note: Latitude and longitude coordinates shown are based on the North American Datum of 1927 (NAD 27) as currently required by the Mass Media Bureau of the FCC.

Ownership: Jefferson-Pilot Communications Co. (Group Owner).

Began Operation: January 18, 1998. Standard and High Definition.

Represented (sales): Petry Television Inc.

Represented (legal): Wiley, Rein & Flelding.

Represented (engineering): Denny & Associates PC.

Personnel:

John Shreves, President, Television.

Mary MacMillan, Vice President & General Manager.

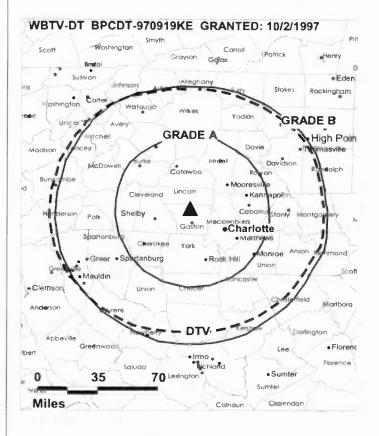
John Humphries, General Sales Manager, Television.

Mark Miller, National Sales Manager.

Mark Fingerle, Chief Engineer.

Cecily Durrett, Program & Promotion Director.

John Steed, Production Manager.



© 2005 Warren Communications News

Shelly Hill, Research Director.

Calvin Riddle, Traffic Manager.

Susan Hancock, Community Affairs Director.

Julie Padgett, Human Resources.

Rates: On request.

City of License: Charlotte, Station DMA: Charlotte, NC. Rank: 28.

WCCB Ch. 18

Network Service: FOX

Licensee: North Carolina Broadcasting Partners, One Television Place, Charlotte, NC 28205.

Studio: One Television Place, Charlotte, NC 28205.

Mailing Address: One Television Place, Charlotte, NC 28205.

Phone: 704-372-1800; 704-372-7200. Fax: 704-372-3415

E-mail: gbates@fox18wccb.com

Web Site: http://www.fox18wccb.com

Technical Facilities: Channel No. 18 (494-500 MHz). Authorized power: 2090-kw max. & 1580-kw horizontal visual, & 174-kw horizontal aural. Antenna: 1276-ft above av. terrain, 1143-ft. above ground, 1943-ft. above sea level.

Latitude 35° 15' 56" Longitude 80° 44' 06"

Transmitter: 0.5-ml. SE of Newell.

Digital Facilities: Channel No. 27 (548-554 MHz). Power: 83.2-kw max. visual Antenna: 1201-ft above av. terrain, 1099-ft. above ground, 1880-ft. above sea level

Latitude 35° 16' 01" Longitude 80° 44' 05"

FCC Digital File Number: BPCDT-980803KO. Granted: August 20, 1998.

Note: Latitude and longitude coordinates shown are based on the North American Datum of 1927 (NAD 27) as currently required by the Mass Media Bureau of the FCC.

Satellite Earth Stations: Transmitter Harris; Scientific-Atlanta, 7-meter; Scientific-Atlanta, 10-meter; Scientific-Atlanta receivers.

Ownership: Bahakel Communications Ltd. (Group Owner).

Began Operation: December 7, 1953. Hugh Deadwyler acquired station as WAYS-TV from G. W. Dowdy & associates for token \$4 In December 1954, then took station off air March 15, 1955 (Television Digest, Vol. 11:12). While in off-air CP status, Deadwyler sold station to Century Advertising, of which he was part owner (Vol. 13:7). Resumed operation September 5, 1961. Century took station off im May 16, 1963. Sale to present owner, who changed call letters from WUTV & resumed operation November 1, 1964, approved by FCC August 20, 1964 (Vol. 4:26, 35).

Represented (sales): Eagle Television Sales.

Personnel:

Cy N. Bahakel, President.

Beverly Bahakel Poston, Executive Vice President & Chief Operations Officer.

John Hutchinson, Vice President & General Manager.

Bob Davis, Operations Manager & Englneering Director.

Gaston Bates, General Sales Manager.

Annie Cordell, Local Sales Manager.

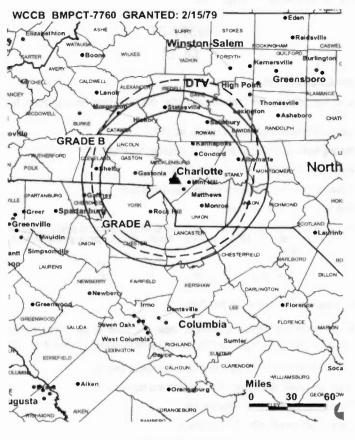
Christopher Gray, National Sales Manager.

Ken White, News Director.

Rick Aylette, Chief Engineer.

Cathy Hodges, Business Manager.

Kimberly Seegars, Program Director.



© 2005 Warren Communications News

Jeff Arrowood, Promotion Director.

Rick Gamertsfelder, Production Manager.

Lou Mauney, Traffic Manager.

Highest 30 Sec. Rate: \$20,000.

City of License: Charlotte. Station DMA: Charlotte, NC. Rank: 28.

Circulation © 2004 Nielsen. Coverage based on Nielsen study.

Cable TV Households	Non-cable TV Households	Total TV Households
694,300 374,141	331,200 147,136	1,025,500 521,277 187,904
Cable TV Households	Non-cable TV Households	Total TV Households
663,450 368,062	323,380 146,354	986,830 514,416 186,461
Cable TV Households	Non-cable TV Households	Total TV Households
30,850 6,079	7,820 782	38,670 6,861 1,443
	TV Households 694,300 374,141 Cable TV Households 663,450 368,062 Cable TV Households 30,850	TV Households TV Households 694,300 331,200 374,141 147,136 Cable TV Households TV Households 663,450 323,380 368,062 146,354 Cable TV Households TV Households Cable TV Households TV Households 30,850 7,820

^{*}Estimated station totals are sums of the Nielsen TV and Cable TV household estimates for each county in which the station registers viewing of more than 5% as per the Nielsen Survey Methods.

North Carolina --- Charlotte

WCCB-DT Ch. 27

Network Service: FOX.

Licensee: North Carolina Broadcasting Partners, One Television Place, Charlotte, NC

28232.

Studio: One Television Place, Charlotte, NC 28205.

Mailing Address: One Television Place, Charlotte, NC 28205.

Phone: 704-372-1800; 704-372-7200. Fax: 704-376-3415.

E-mail: gbates@fox18wccb.com

Web Site: http://www.fox18wccb.com

Technical Facilities: Channel No. 27 (548-554 MHz). Authorized power: 83.2-kw max. visual. Antenna: 1201-ft above av. terrain, 1099-ft. above ground, 1880-ft.

above sea level.

Latitude 35° 16' 01" Longitude 80° 44' 05"

Transmitter: Newell-Hickory Rd.

Note: Latitude and longitude coordinates shown are based on the North American Datum of 1927 (NAD 27) as currently required by the Mass Media Bureau of the FCC.

Ownership: Bahakel Communications Ltd. (Group Owner).

Began Dperation: November 1, 2000. Standard Definition.

Represented (sales): Eagle Television Sales.

Represented (engineering): Denny & Associates PC.

Personnel:

Cy N. Bahekel, President,

Beverly Bahekel Poston, Executive Vice President & Chief Executive Officer.

John Hutchinson, Vice President & General Manager.

Bob Davis, Operations Manager & Engineering Director.

Gaston Bates, General Sales Manager.

Annie Cordelle, Local Sales Manager.

Chris Gray, National Sales Manager.

Ken White, News Director.

Rick Aylette, Chief Engineer.

Cathy Hodges, Business Manager.

Kimberly Seegars, Program Director.

Jeff Arrowood, Promotion Director.

Rick Gamertsfelder, Production Manager.

Lou Mauney, Traffic Manager.

City of License: Charlotte. Station DMA: Charlotte, NC. Rank: 28.

WCNC-DT Ch. 22

Network Service: NBC.

Licensee: WCNC-TV Inc., 400 S. Record St., Dallas, TX 75202.

Studio: 1001 Wood Ridge Center Dr., Charlotte, NC 28217-1901

Mailing Address: 1001 Wood Ridge Center Dr., Charlotte, NC 28217-1901.

Phone: 704-329-3636. Fax: 704-357-4980.

E-mail: lbailie@wcnc.com

Web Site: http://www.nbc6.com

Technical Facilities: Channel No. 22 (518-524 MHz). Authorized power: 791-kw visual. Antenna: 1893-ft above av. terrain, 1880-ft. above ground, 2666-ft. above

sea level.

Latitude Longitude

35° 81° 20'

49" 15"

Transmitter: Between Rtes. 1001 & 1805, 0.87-mi. N of Rte. 1804, near Dallas.

Note: Latitude and longitude coordinates shown are based on the North American Datum of 1927 (NAD 27) as currently required by the Mass Media Bureau of the FCC.

Multichannel TV Sound: Stereo only.

Ownership: Belo Corp. (Group Owner).

Began Dperation: November 1, 1999. Standard and High Definition.

Represented (engineering): Smith & Fisher.

Personnel:

Stuart B. Powell, General Manager.

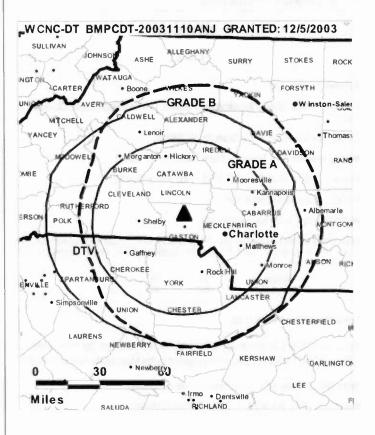
Lynn Bailie, Sales & Marketing Director.

Sherri Brennen, Local Sales Manager.

Jon Barcelo, National Sales Manager.

Keith Connors, News Director.

Jim Gilchrist, Asst. News Director.



© 2005 Warren Communications News

John Dolive, Chlef Engineer.

Janice Harward, Business Manager & Controller.

John Rice, Program & Promotion Director.

Rates: On request.

City of License: Charlotte. Station DMA: Charlotte, NC. Rank: 28.

WCNC-TV Ch. 36

Network Service: NBC.

Licensee: WCNC-TV Inc., 400 S. Record St., Dallas, TX 75202. Studio: 1001 Wood Ridge Center Dr., Charlotte, NC 28217-1901.

Malling Address: 1001 Wood Ridge Center Dr., Charlotte, NC 28217-1901.

Phone: 704-329-3636. Fax: 704-357-4980.

E-mail: Ibailie@wcnc.com Web Site: http://www.nbc6.com

Technical Facilities: Channel No. 36 (602-608 MHz), Authorized power: 5000-kw max. visual, 500-kw aural. Antenna: 1982-ft above av. terrain, 1969-ft. above

ground, 2749-ft. above sea level.

Latitude 49.1" Longitude

Transmitter: Between Rtes. 1101 & 1805, 0.9-ml. N of Rte. 1804 near Dallas.Gaston County.

Digital Facilities: Channel No. 22 (518-524 MHz). Power: 791-kw visual. Antenna: 1893-ft above av. terrain, 1880-ft, above ground, 2666-ft, above sea level.

> Latitude 81° Longitude 10 15

FCC Digital File Number: BPCDT-980803LA. Granted: January 07, 1999.

Note: Latitude and longitude coordinates shown are based on the North American Datum of 1927 (NAD 27) as currently required by the Mass Media Bureau of the FCC.

Multichannel TV Sound: Stereo only

Satellite Earth Stations: Transmitter Comark; Harris, 3-meter Ku-band; Andrew, 5-meter C-band; RCA, 6-meter Ku-band; M/A-Com, Harris receivers.

SNG Mobile Dish: Andrew, 2.3-meter Ku-band.

News Services: NBC News Channel, AP. Ownership: Belo Corp. (Group Owner)

Began Operation: July 9, 1967. Originally WCTU-TV, owned by Harold W. Twisdale, David L. Steel Sr. & others. Sale to R. E. Turner by Emil F. Kratt, Receiver, approved by FCC July 27, 1970. Sale to Westinghouse Broadcasting & Cable approved by FCC March 17, 1980 (Television Digest, Vol. 19:21). Sale to Odyssey Partners approved by FCC November 23, 1984 (Vol. 24:15). Sale to Providence Journal Broadcasting approved by FCC November 1, 1988. Sale to present owner by Providence Journal Broadcasting approved by FCC February 28, 1997. (Vol. 36:40, 37:9).

Represented (sales): Harrington, Righter & Parsons Inc.

Represented (legal): Wiley, Rein & Fielding.

Represented (engineering): Smith & Fisher.

Personnel:

Stuart B. Powell, Vice President & General Manager.

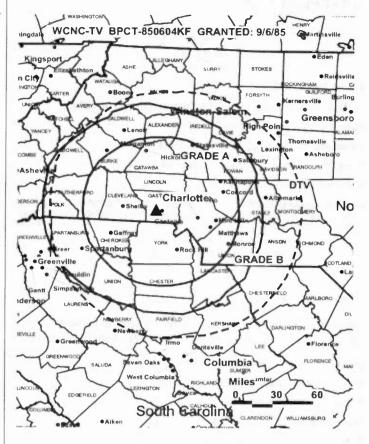
Lynn Bailie, Sales & Marketing Director.

Sherri Brennen, Local Sales Manager.

Jon Barcelo, National Sales Manager.

Keith Connors, News Director.

Jim Gilchrist, Assistant News Director.



© 2005 Warren Communications News

John Dolive, Chief Engineer.

Janice Harward, Business Manager & Controller.

John Rice, Program & Promotion Director.

Rates: On request.

GrandTotal

City of License: Charlotte, Station DMA: Charlotte, NC. Rank: 28.

Circulation © 2004 Nielsen. Coverage based on Nielsen study

	TV Households	TV Households	TV Households
Estimated Station Totals * Average Weekly Circulation (2004) Average Daily Circulation (2004)	670,420 441,422	386,100 183,019	1,056,520 624,441 291,598
Station DMA Total	Cable TV Households	Non-cable TV Households	Total TV Households
EstImated Station Totals * Average Weekly Circulation (2004) Average Daily Circulation (2004)	643,950 438,204	323,380 175,906	967,330 614,110 289,088
Other DMA Total	Cable TV Households	Non-cable TV Households	Total TV Households
Estimated Station Totals * Average Weekly Circulation (2004) Average Daily Circulation (2004)	26,470 3,218	62,720 7,113	89,190 10,331 2,510

Cable

Non-cable

Total

^{*}Estimated station totals are sums of the Nielsen TV and Cable TV household estimates for each county in which the station registers viewing of more than 5% as per the Nielsen Survey Methods.

WSOC-DT Ch. 34

Network Service: ABC.

Licensee: WSOC Television Inc., 1901 N. Tryon St., Charlotte, NC 28206

Studio: 1901 N. Tryon St., Charlotte, NC 28206.

Mailing Address: Box 34665, Charlotte, NC 28234.

Phone: 704-338-9999; 704-338-4999. Fax: 704-335-4839.

Web Site: http://www.wsoctv.com

Technical Facilities: Channel No. 34 (590-596 MHz). Authorized power: 1000-kw max. visual, aural. Antenna: 1142-ft above av. terrain, 997-ft. above ground, 1854-ft. above sea level.

Latitude 35° 15' 41" Longitude 80° 43' 38"

Transmitter: 7735 Plaza Rd.

Note: Latitude and longitude coordinates shown are based on the North American Datum of 1927 (NAD 27) as currently required by the Mass Media Bureau of the FCC.

Ownership: Cox Enterprises Inc. (Group Owner).

Began Operation: October 22, 1999. High Definition.

Represented (sales): TeleRep Inc.

Represented (legal): Dow, Lohnes & Albertson PLLC.

Personnel:

Lee Armstrong, General Manager.

Annette Parks-Taylor, Technical Operations Manager.

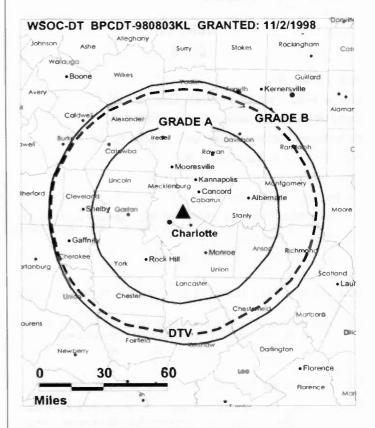
Jack Dabney, General Sales Manager.

Shawn Bartelt, Sales Director.

Robin Whitmeyer, News Director.

Jerry Black, Technical Engineering Manager.

Bruce Chastine, Controller.



© 2005 Warren Communications News

Kay Hall, Program Director.

Patricia Harris, Research Director

Cil Frazier, Creative Services Director.

Rates: On request.

City of License: Charlotte. Station DMA: Charlotte, NC. Rank: 28.

WSOC-TV Ch. 9

Network Service: ABC

Licensee: WSOC-TV Holdings Inc., Box 34665, Charlotte, NC 28234

Studio: 1901-25 N. Tryon St., Charlotte, NC 28206. Mailing Address: Box 34665, Charlotte, NC 28234.

Phone: 704-335-4999; 704-338-9999. Fax: 704-335-4839.

Web Site: http://www.wsoctv.com

Technical Facilities: Channel No. 9 (186-192 MHz). Authorized power: 316-kw visual, 63.2-kw aural. Antenna: 1207-ft above av. terrain, 1063-ft. above ground, 1919-ft. above sea level.

Latitude

Longitude

Transmitter: 1,4-mi, SSE of Newell

Digital Facilities: Channel No. 34 (590-596 MHz). Power: 1000-kw max. visual, aural. Antenna: 1142-ft above av. terrain, 997-ft. above ground, 1854-ft. above sea level

Latitude Longitude

FCC Digital File Number: BPCDT-980803KL. Granted: November 02, 1998.

Note: Latitude and longitude coordinates shown are based on the North American Datum of 1927 (NAD 27) as currently required by the Mass Media Bureau of the FCC.

Multichannel TV Sound: Stereo only.

Satellite Earth Stations: Transmitter Harris; Satcom Technologies, 5.5-meter Ku-band; Scientific-Atlanta, 7-meter; Satcom Technologles, 7.3-meter Ku-band; Satcom Technologles, 7.3-meter C-band; Scientific-Atlanta receivers.

News Service: AP.

Ownership: Cox Enterprises Inc. (Group Owner)

Began Operation: April 28, 1957. Sale to present owner by E. E. Jones & associates approved by FCC April 8, 1959 (Television Digest, Vol. 15:5, 15).

Represented (sales): TeleRep Inc.

Represented (legal): Dow, Lohnes & Albertson PLLC.

Represented (engineering): Cohen, Dippell & Everist PC.

Personnel:

Lee Armstrong, General Manager.

Annette Parks-Taylor, Technical Operations Manager.

Jack Dabney, General Sales Manager.

Shawn Bartelt, Sales Director.

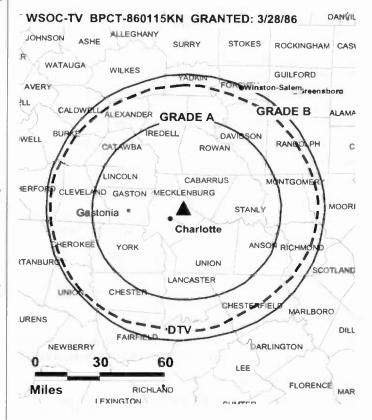
Robin Whitmeyer, News Director.

Jerry Black, Technical Engineering Manager.

Bruce Chastine, Controller.

Kay Hall, Program Director.

Patricia Harris, Research Director.



© 2005 Warren Communications News

Cil Frazier, Creative Services Director.

Rates: On request

City of License: Charlotte. Station DMA: Charlotte, NC. Rank: 28,

Circulation © 2004 Nielsen, Coverage based on Nielsen study

GrandTotal	Cable	Non-cable	Total
	TV Households	TV Households	TV Households
Estimated Station Totals * Average Weekly Circulation (2004) Average Dally Circulation (2004)	695,670 500,285	382,140 213,363	1,077,810 713,648 377,243
Station DMA Total	Cable	Non-cable	Total
	TV Households	TV Households	TV Households
Estimated Station Totals * Average Weekly Circulation (2004) Average Daily Circulation (2004)	663,450 495,390	323,380 205,434	986,830 700,824 372,782
Other DMA Total	Cable	Non-cable	Total
	TV Households	TV Households	TV Households
Estimated Station Totals * Average Weekly Circulation (2004) Average Daily Circulation (2004)	32,220 4,895	58,760 7,929	90,980 12,824 4,461

*Estimated station totals are sums of the Nielsen TV and Cable TV household estimates for each county in which the station registers viewing of more than 5% as per the Nielsen Survey Methods.

North Carolina — Durham-Raleigh

WRDC Ch. 28

Network Service: UPN

Licensee: Raleigh (WRDC-TV) Licensee Inc., 10706 Beaver Dam Rd., Cockeysville, MD 21030.

Studio: 3012 Highwoods Blvd., Suite 101, Raleigh, NC 27604.

Mailing Address: 3012 Highwoods Blvd., Suite 101, Raleigh, NC 27604.

Phone: 919-872-2854. Fax: 919-873-9078

E-mail: gtodd@wrdc28.com
Web Site: http://www.wrdc28.com

Technical Facilitles: Channel No. 28 (554-560 MHz). Authorized power: 5000-kw max. vlsual, 500-kw aural. Antenna: 1919-ft above av. terrain, 1900-ft. above ground, 2215-ft, above sea level.

Latituda

Latitude Longitude

35° 78° 40' 32'

Transmitter: 1.6-mi. SE of Auburn

FCC Digital File Number: BPCDT-19991029ACD. (pending).

Note: Latitude and longitude coordinates shown are based on the North American Datum of 1927 (NAD 27) as currently required by the Mass Media Bureau of the FCC.

Multichannel TV Sound: Stereo only.

Satellite Earth Stations: Transmitter Harris; RCA, 3-meter Ku-band; Harris, 3.6-meter Ku-band; Andrew, 4.5-meter C-band; Harris, 6.1-meter Ku-band; M/A-Com, Harris, Andrew receivers.

News Services: NBC News Channel, AP

LMA: Local marketing agreement with WLFL (W), Raleigh-Durham.

Ownership: Sinclair Broadcast Group Inc. (Group Owner)

Began Operation: November 4, 1968. Sale to present owner by Glencaim Ltd. Broadcast Properties approved by FCC December 10, 2001 (Television Digest, Vol. 41:38). Sale to Glencaim Ltd. Broadcast Properties by Communications Corp. of America approved by FCC March 1, 1995. Transfer of control to Communications Corp. of America approved by FCC April 26, 1994. Sale to FSF TV Inc. by Durham Life Broadcasting approved by FCC June 14, 1991 (Vol. 31:15). Sale to Durham Life Broadcasting by Robinson O. Everett, et al., approved by FCC May 19, 1977 (Vol. 17:5).

Represented (sales): Millennium Sales & Marketing.

Represented (legal): Shaw Pittman.

Represented (engineering): Technical Broadcast Consultants.

Personnel:

Kim Rivenbark, Promotions Director

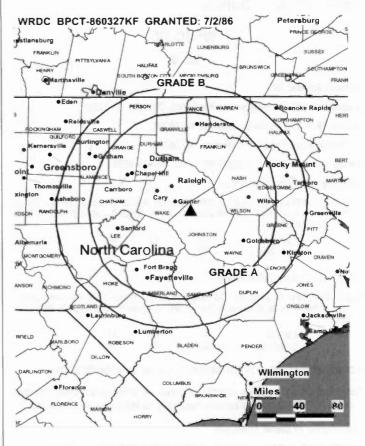
Phil Erwin, Production Director.

Sandy Rudd, Traffic Manager.

Lon Goldman, Sales Manager.

Pilar Tester, News Director.

Gary Todd, Chief Engineer.



© 2005 Warren Communications News

Raechal Chaney, Business Manager.

Highest 30 Sec. Rate: \$3000.

Average Daily Circulation (2004)

City of License: Durham. Station DMA: Raleigh-Durham (Fayetteville), NC. Rank: 29.

Circulation © 2004 Nielsen. Coverage based on Nielsen study.

GrandTotal	Cable TV Households	Non-cable TV Households	Total TV Households
Estimated Station Totals * Average Weekly Circulation (2004) Average Daily Circulation (2004)	575,490 156,150	477,280 124,028	1,052,770 280,178 94,178
Station DMA Total	Cable TV Households	Non-cable TV Households	Total TV Households
Estimated Station Totals * Average Weekly Circulation (2004)	573,310 155,184	360,440 111,760	933,750 266,944

Other DMA Total	Cable	Non-cable	Total
	TV Households	TV Households	TV Households
Estimated Station Totals * Average Weekly Circulation (2004) Average Daily Circulation (2004)	2,180 966	116,840 12,268	119,020 13,234 2,570

^{*}Estimated station totals are sums of the Nielsen TV and Cable TV household estimates for each county in which the station registers viewing of more than 5% as per the Nielsen Survey Methods.

91,608

North Carolina — Durham-Raleigh

WRDC-DT Ch. 27

Network Service: UPN.

Grantee: Raleigh (WRDC-TV) Licensee Inc., 10706 Beaver Dam Rd., Cockeysville, MD

21030.

Studio: 3012 Highwoods Blvd., Suite 101, Raleigh, NC 27604.

Mailing Address: 3012 Highwoods Blvd., Suite 101, Raleigh, NC 27604.

Phone: 919-872-2854. Fax: 919-873-9078.

E-mail: gtodd@wrdc28.com

Web Site: http://www.wrdc28.com

Technical Facilities: Channel No. 27 (548-554 MHz). Authorized power: 915-kw max. visual. Antenna: 2001-ft above av. terrain, 1903-ft. above ground.

Latitude Longitude 78°

40'

28"

Note: Latitude and longitude coordinates shown are based on the North American Datum of 1927 (NAD 27) as currently required by the Mass Media Bureau of the FCC.

Ownership: Sinclair Broadcast Group Inc. (Group Owner).

Began Operation: Station operating under Special Temporary Authority; no on-air date

Represented (sales): Millennium Sales & Marketing.

Represented (legal): Shaw Pittman.

Personnel:

Kim Rivenbark, Promotion Director.

Phil Erwin, Production Director.

Sandy Rudd, Traffic Manager.

Lon Goldman, Sales Manager.

Pilar Tester, News Director.

Gary Todd, Chief Engineer.

Raechal Chaney, Business Manager.

City of License: Raleigh. Station DMA: Raleigh-Durham (Fayetteville), NC. Rank: 29.

North Carolina — Durham-Raleigh-Fayetteville

WTVD Ch. 11

Network Service: ABC.

Licensee: ABC Inc., 77 W. 66th St., 16th Floor, New York, NY 10023.

Studio: 411 Liberty St., Durham, NC 27702.

Mailing Address: 411 Liberty St, Durham, NC 27701.

Phone: 919-683-1111. Fax: 919-682-7476.

E-mail: tim.dalwran@abc.com

Web Site: http://www.abc11tv.com

Technical Facilities: Channel No. 11 (198-204 MHz). Authorized power: 316-kw visual, 31.6-kw aural. Antenna: 1990-ft above av. terrain, 2000-ft. above ground,

2317-ft. above sea level.

Latitude 35° 40' 05" Longitude 78° 31' 58"

Transmitter: 4-mi. NW of Clayton, 2-mi. SE of Aubum.

FCC Digital File Number: BPCDT-19990901AAB. (pending).

Note: Latitude and longitude coordinates shown are based on the North American Datum of 1927 (NAD 27) as currently required by the Mass Media Bureau of the FCC.

Multichannel TV Sound: Stereo only.

Satellite Earth Statlons: Transmitter Harris; Andrew, 5.6-meter Ku-band; Andrew, 7.3-meter KC-band; Andrew, 7.3-meter C-band; Harris, 9.1-meter C-band; Standard Communications receivers.

SNG Mobile Dish: Vertex, 2.4-meter Ku-band.

News Service: AP.

Ownership: Disney Enterprises Inc. (Group Owner).

Began Operation: September 2, 1954. Sale to present owner by Capital Cities/ABC approved by FCC February 8, 1996. Sale to Durham TV Co. Inc. (controlled by Lowell Thomas interests & Capital Cities Communications Corp.) by principal stockholders Harmon L. & Virginia D. Duncan, J. Floyd Fletcher and WDNC (AM) approved by FCC May 22, 1957 (Television Digest, Vol. 13:14, 21).

Represented (sales): ABC-TV Network Sales.

Represented (legal): Wilmer, Cutler & Pickering

Represented (engineering): Moffet, Larson & Johnson Inc.

Personnel:

Bernie Prazenica, President & General Manager.

Robert Flinn, Promotion Director.

Darryl Furges, Production Supervisor.

Barbara Bullock, Traffic Manager.

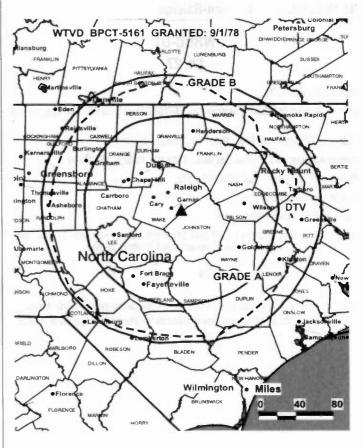
Jeff Cross, Executive Secretary.

Tim D. Alwran, General Sales Manager.

Andy Lashbrooke, Local Sales Manager.

Rob Elmore, News Director.

Ed O'Connor, Business Manager.



© 2005 Warren Communications News

Curtis Meredith, Chief Engineer.

Angela Jaramillo, Programming Director.

Rates: On request.

City of License: Durham. Station DMA: Raleigh-Durham (Fayetteville), NC. Rank: 29.

Circulation © 2004 Nielsen. Coverage based on Nielsen study.

GrandTotal	Cable	Non-cable	Total
	TV Households	TV Households	TV Households
Estimated Station Totals * Average Weekly Circulation (2004) Average Daily Circulation (2004)	683,330 437,511	502,180 243,058	1,185,510 680,569 333,658
Station DMA Total	Cable	Non-cable	Total
	TV Households	TV Households	TV Households
Estimated Station Totals * Average Weekly Circulation (2004) Average Daily Circulation (2004)	587,310 401,904	360,440 224,899	947,750 626,803 312,706
Other DMA Total	Cable	Non-cable	Total
	TV Households	TV Households	TV Households
Estimated Station Totals * Average Weekly Circulation (2004) Average Daily Circulation (2004)	96,020 35,607	141,740 18,159	237,760 53,766 20,952

^{*}Estimated station totals are sums of the Nielsen TV and Cable TV household estimates for each county in which the station registers viewing of more than 5% as per the Nielsen Survey Methods.

WFPX Ch. 62 (Satellite of WRPX, Rocky Mount)

Network Service: PAX.

Licensee: Paxson Communications License Co. LLC, 601 Clearwater Park Rd., West

Palm Beach, FL 33401.

Studio: 19234 North Carolina Hwy. 71 N, Lumber Bridge, NC 28357.

Mailing Address: Drawer 62, Lumber Bridge, NC 28357.

Phone: 910-843-3884. Fax: 910-843-2873.

E-mail: claudia.henry@nbc.com Web Site: http://www.paxtv.net

Technical Facilities: Channel No. 62 (758-764 MHz). Authorized power: 933-kw max, visual. Antenna: 840-ft above av. terrain, 840-ft. above ground, 1033-ft. above sea

level

Latitude 34° 53¹ 05″ Longitude 79° 04¹ 31″

Transmitter: Hwys. 71 & 20, Lumber Bridge.

Digital Facilities: Channel No. 36 (602-608 MHz), Power: 1000-kw max. visual. Antenna: 794-ft above av. terrain, 794-ft. above ground, 984-ft, above sea level.

Latitude 34° 53' 05 Longitude 79° 04' 29

FCC Digital File Number: BPCDT-990426KF. Granted: December 27, 2000.

Note: Latitude and longitude coordinates shown are based on the North American Datum of 1927 (NAD 27) as currently required by the Mass Media Bureau of the FCC.

Satellite Earth Stations: Paraclipse, 3.6-meter; AFC, 3.7-meter Ku-band; Paraclipse, 4.8-meter; M/A-Com receivers.

Ownership: Paxson Communications Corp. (Group Owner).

Began Operation: March 4, 1985.

Represented (legal): Baraff, Koemer & Olender PC.

Represented (engineering): Moffet, Larson & Johnson Inc.

Personnel:

Claudia Henry, General Sales Manager.

Michelle Barnhill, Business Manager.

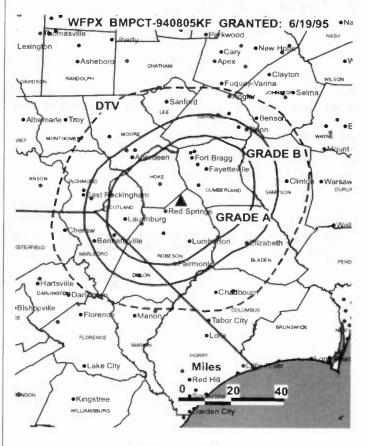
Jim McKinney, Production Manager.

Debra Howard, Traffic Manager.

Highest 30 Sec. Rate: \$100.

City of License: Fayetteville. Station DMA: Raleigh-Durham (Fayetteville), NC.

Rank: 29.



© 2005 Warren Communications News

Circulation © 2004 Nielsen. Coverage based on Nielsen study.

Gran dT otal	Cable	Non-cable	Total
	TV Households	TV Households	TV Households
Estimated Station Totals * Average Weekly Circulation (2004) Average Daily Circulation (2004)	189,540 27,340	58,820 6,558	248,360 33,898 9,412

Station DMA Total	Cable	Non-cable	Total
	TV Households	TV Households	TV Households
Estimated Station Totals * Average Weekly Circulation (2004) Average Daily Circulation (2004)	145,570 20,247	31,560 3,515	177,130 23,762 6,707

Other DMA Total	Cable	Non-cable	Total
	TV Households	TV Households	TV Households
Estimated Station Totals * Average Weekly Circulation (2004) Average Daily Circulation (2004)	43,970 7,093	27,260 3,043	71,230 10,136 2,705

^{*}Estimated station totals are sums of the Nielsen TV and Cable TV household estimates for each county in which the station registers viewing of more than 5% as per the Nielsen Survey Methods.

North Carolina - Fayetteville

WFPX-DT Ch. 36

Network Service: PAX.

Licensee: Paxson Communications License Co. LLC, 601 Clearwater Park Rd., West

Palm Beach, FL 33401.

Studio: 19234 NC 71 Hwy. N, Fayetteville, NC 28357. Mailing Address: Drawer 62, Fayetteville, NC 28357.

Phone: 910-843-3884. Fax: 910-843-2873.

E-mail: claudia.henry@nbc.com Web Site: http://www.paxtv.com

Technical Facilities: Channel No. 36 (602-608 MHz). Authorized power: 1000-kw max. visual. Antenna: 794-ft above av. terraln, 794-ft. above ground, 984-ft. above

sea level.

Latitude 34° 53' 05 Longitude 79° 04' 29 Transmitter: Off Rte. 71, approx. 0.31-mi. SW of Lumber Bridge.

Note: Latitude and longitude coordinates shown are based on the North American Datum of 1927 (NAD 27) as currently required by the Mass Media Bureau of the FCC.

Ownership: Paxson Communications Corp. (Group Owner).

Began Operation: November 1, 2002. Standard Definition.

Personnel:

Claudia Henry, General Sales Manager.

Michelle Barnhill, Business Manager.

Jim McKinney, Production Manager.

Debra Howard, Traffic Manager.

City of License: Fayetteville. Station DMA: Raleigh-Durham (Fayetteville), NC.

Rank: 29.

WUVC-TV (formerly WUVC) Ch. 40

Network Service: UNV.

Licensee: WUVC License Partnership GP, 1999 Avenue of the Stars, Suite 3050, Los Angeles, CA 90067.

Studio: 230 Donaldson St., Fayetteville, NC 28301.

Mailing Address: 230 Donaldson St., Fayetteville, NC 28301.

Phone: 910-323-4040. Fax: 910-323-3924.

E-mail: mmontano@univision.net
Web Site: http://www.univision.net

Technical Facilities: Channel No. 40 (626-632 MHz). Authorized power: 5000-kw max. visual, 500-kw aural. Antenna: 1842-ft above av. terrain, 1749-ft. above ground, 2149-ft. above sea level.

Latitude 35° 30' 45" Longitude 78° 58' 40"

Transmitter: 5.9-ml. NE of Broadway, 0.65-ml. E of Hwy. 1538 & 0.6-ml. SW of Cape Fear River.

Digital Facilities: Channel No. 40 (626-632 MHz). Power: 5000-kw max. visual, 500-kw aural. Antenna: 1842-ft above av. terrain, 1749-ft. above ground, 2149-ft. above sea level.

Latitude 35° 30' 45 Longitude 78° 58' 40

Note: Latitude and longitude coordinates shown are based on the North American Datum of 1927 (NAD 27) as currently required by the Mass Media Bureau of the FCC.

Multichannel TV Sound: Stereo and separate audio program.

Satellite Earth Stations: RCA, Ku-band; ADM, 5-meter; Microdyne, 7-meter; M/ A-Com receivers.

Ownership: Univision Communications Inc. (Group Owner).

Began Operation: June 1, 1981. Transfer of control to present owner by Bahakel Communications Ltd. approved by FCC February 6, 2003. Sale to Bahakel Communications Ltd. by Allied Communications Co. Inc. approved by FCC February 17, 1998. Sale to Allied Communications Co. Inc. approved by FCC January 15, 1994. Sale to Delta Broadcasting Inc. approved by FCC March 20, 1991. Sale to SJL of North Carolina Assoc. by Norman Suttler, et al., approved by FCC June 20, 1985 (Television Digest, Vol. 25:15).

Represented (sales): Continental Television Sales.

Represented (legal): Shaw Pittman.

Personnel:

Thomas Arnost, President.

Maria Montano, General Manager.

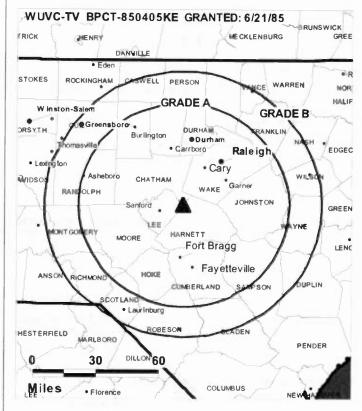
James Adams, Local Sales Manager.

Josh Melnick, National Sales Manager.

William Aceredo, Chief Engineer.

Marla Tajman, Traffic Manager.

Lizette Cruz-Watko, Community Affairs Manager.



© 2005 Warren Communications News

Fernando Romero, Sales Assistant.

Rates: On request.

City of License: Fayetteville. Station DMA: Raleigh-Durham (Fayetteville), NC.

Rank: 29

Circulation © 2004 Nielsen. Coverage based on Nielsen study.

GrandTotal	Cable	Non-cable	Total
	TV Households	TV Households	TV Households
Estimated Station Totals * Average Weekly Circulation (2004) Average Daily Circulation (2004)	197,220 13,090	113,970 7,849	311,190 20,939 6,132

Station OMA Total	Cable	Non-cable	Total
	TV Households	TV Households	TV Households
Estimated Station Totals * Average Weekly Circulation (2004) Average Daily Circulation (2004)	197,220 13,090	105,100 7,397	302,320 20,487 6,052

Other OMA Total	Cable TV Households	Non-cable TV Households	Total TV Households
Estimated Station Totals *	0	8,870	8,870
Average Weekly Circulation (2004) Average Daily Circulation (2004)	0	452	452 80

^{*}Estimated station totals are sums of the Nielsen TV and Cable TV household estimates for each county in which the station registers viewing of more than 5% as per the Nielsen Survey Methods.

WNCN

Ch. 17

Network Service: NBC

Licensee: NBC Telemundo License Co., c/o NBC Inc., 1299 Pennsylvania Ave. NW, Washington, DC 20004.

Studio: 1205 Front St., Raleigh, NC 27609.

Mailing Address: 1205 Front St., Raleigh, NC 27609

Phone: 919-836-1717. Fax: 919-836-1747.

E-mail: john.shannon@nbc.com Web Site: http://www.nbc17.com

Technical Facilities: Channel No. 17 (488-494 MHz). Authorized power: 5000-kw max. visual, 260-kw aural. Antenna: 2001-ft above av. terrain, 1902-ft. above

ground, 2263-ft. above sea level.

Latitude Longitude 789

Transmitter: 0.24-ml. SW of U.S. Rte. 70, 1.7-mi. SE of Aubum in Wake County.

40' 31

Digital Facilities: Channel No. 55 (716-722 MHz). Power: 107-kw max. visual. Antenna: 2060-ft above av. terrain, 1962-ft. above ground, 2323-ft. above sea level.

> Latitude Longitude

35°

29"

40"

FCC Digital File Number: BPCDT-980730KM. Granted: April 09, 1999.

Note: Latitude and longitude coordinates shown are based on the North American Datum of 1927 (NAD 27) as currently required by the Mass Media Bureau of the FCC.

Multichannel TV Sound: Stereo only.

Ownership: NBC Universal (Group Owner)

Began Operation: April 11, 1988

Represented (legal): Hogan & Hartson LLP.

Personnel:

John Shannon, Vice President of Sales & Acting General Manager

Karen Klein, Local Sales Manager.

Tawnya Richardson, National Sales Manager

Nannette Wilson, Vice President & News Director

Ira Lilly, Operations & Engineering Director.

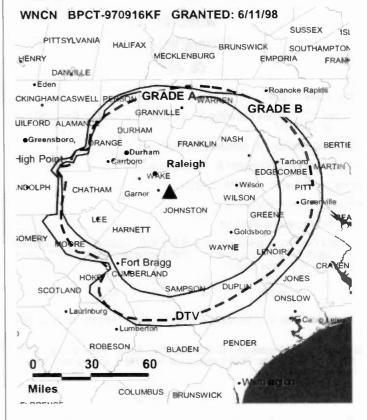
Doug Hamilton, Business Manager.

Larry M. Wall, Program Director.

Mary Ann Balbo, Marketing Director.

Beverly Pigford, Traffic Manager

Rates: On request.



© 2005 Warren Communications News

City of License: Goldsboro. Station DMA: Raleigh-Durham (Fayetteville), NC.

Circulation © 2004 Nielsen. Coverage based on Nielsen study.

GrandTotal	Cable	Non-cable	Total
	TV Households	TV Households	TV Households
Estimated Station Totals * Average Weekly Circulation (2004) Average Daily Circulation (2004)	590,880 310,600	431,040 186,344	1,021,920 496,944 212,925
Station DMA Total	Cable	Non-cable	Total
	TV Households	TV Households	TV Households
Estimated Station Totals * Average Weekly Circulation (2004) Average Daily Circulation (2004)	584,580 309,350	360,440 178,793	945,020 488,143 210,475
Other DMA Total	Cable	Non-cable	Total
	TV Households	TV Households	TV Households
Estimated Station Totals * Average Weekly Circulation (2004) Average Daily Circulation (2004)	6,300 1,250	70,600 7,551	76,900 8,801 2,450

^{*}Estimated station totals are sums of the Nielsen TV and Cable TV household estimates for each county in which the station registers viewing of more than 5% as per the Nielsen Survey Methods.

WNCN-DT

Ch. 55

Network Service: NBC.

Licensee: NBC Telemundo License Co., c/o NBC Inc., 1299 Pennsylvania Ave. NW,

Washington, DC 20004.

Studio: 1205 Front St., Raleigh, NC 27609.

Mailing Address: 1205 Front St., Raleigh, NC 27609.

Phone: 919-836-1717. Fax: 919-836-1747.

E-mail: john.shannon@nbc.com
Web Site: http://www.nbc17.com

Technical Facilities: Channel No. 55 (716-722 MHz). Authorized power: 107-kw max. visual. Antenna: 2060-ft above av. terrain, 1962-ft. above ground, 2323-ft. above

sea level.

Latitude 35° 40' 29" Longitude 78° 31' 40"

Transmitter: 0.25-mi. SW of U.S. Rte. 70, 1.7-mi. SE of Aubum in Wake County.

Note: Latitude and longitude coordinates shown are based on the North American Datum of 1927 (NAD 27) as currently required by the Mass Media Bureau of the FCC.

Ownership: NBC Universal (Group Owner).

Began Operation: November 1, 2000. Standard Definition.

Personnel:

John Shannon, Acting General Manager & Director of Sales.

Karen Klein, Local Sales Manager.

Tawnya Richardson, National Sales Manager.

Nannette Wilson, Vice President & News Director.

Ira Lilly, Chief Engineer & Director of Operations.

Ooug Hamilton, Business Manager.

Larry Wall, Program Director.

Mary Ann Balbo, Marketing Director.

WNCN-DT BPCDT-980730KM GRANTED: 4/9/1999 ISI PITTSYLVANIA HALIFAX BRUNSWICK SOUTHAMPTON MECKLENBURG HENRY EMPORIA FRANK DANVILLE GRADE A CKINGHAM CASWELL GRADE B GRANVILLE UILFORD ALAMA BERTIE DURHAM FRANKLIN •Greensboro ligh Point Durham Raleigh Carv NDOLPH WILSON WAKE JOHNSTON GREE LEE HARNETT OMERY Fayetteville JONES SCOTLAND .DTV ONSLOW ROBESON BLADEN PENDER DILLON 0 30 60

© 2005 Warren Communications News

COLUMBUS

BRUNSWICK

Beverly Pigtord, Traffic Manger.

Rates: On request.

Miles

City of License: Goldsboro. Station OMA: Raleigh-Durham (Fayetteville), NC.

Rank: 29.

North Carolina — Greensboro

WLXI-DT Ch. 43

Network Service: TBN.

Grantee: Radiant Life Ministries Inc., 2101-D Patterson St., Greensboro, NC 27407.

Studio: 2109 Patterson St., Greensboro, NC 27407.

Mailing Address: 2109 Patterson St., Greensboro, NC 27407.

Phone: 336-855-5610. Fax: 336-855-3645.

E-mail: wlxi@tct.tv

Web Site: http://www.tct.tv

Technical Facilities: Channel No. 43 (644-650 MHz). Authorized power: 105-kw max.

visual. Antenna: 1723-ft above av. terraln, 1720-ft. above ground.

Latitude Longitude 35° 79° 52'

02" 25" Note: Latitude and longitude coordinates shown are based on the North American Datum of 1927 (NAD 27) as currently required by the Mass Media Bureau of the FCC.

Ownership: TCT of Michigan Inc. (Group Owner).

Began Operation: September 6, 2002. Operating under Special Temporary Authority at 9.4-kw max. visual.

Personnel:

Larry L. Patton, General Manager & Station & Local Sales Manager.

Santosh Aghamkar, Production Manager.

Zane Parnell, Chief Engineer.

Karen Patton, Programming & Traffic Manager.

City of License: Greensboro.

Station DMA: Greensboro-High Point-Winston Salem, NC. Rank: 48.

WLXI-TV Ch. 61

Network Service: TBN.

Licensee: Radiant Life Ministries Inc., Box 1010, Marion, IL 62959.

Studio: 2109 Patterson St., Greensboro, NC 27407

Mailing Address: 2109 Patterson St., Greensboro, NC 27407.

Phone: 336-855-5610. Fax: 336-855-3645.

E-mail: wlxi@tct.tv

Web Site: http://www.tct.tv

Technical Facilities: Channel No. 61 (752-758 MHz). Authorized power: 1054-kw max. visual. Antenna: 548-ft above av. terraln, 463-ft. above ground, 1421-ft. above sea level.

Latitude 36° 08' 57.2 Longitude 80° 03' 37.5

Transmitter: SR 150 & Bethel Church Rd., near Kemersville.

Digital Facilities: Channel No. 61 (752-758 MHz). Power: 1054-kw max. visual. Antenna: 548-ft above av. terraln, 463-ft, above ground, 1421-ft, above sea level.

Latitude 36° 08' 57.2" Longitude 80° 03' 37.5"

Note: Latitude and longitude coordinates shown are based on the North American Datum of 1927 (NAD 27) as currently required by the Mass Media Bureau of the FCC.

Satellite Earth Station: Paraclipse, 3.1-meter C-band; M/A-Corn receivers.

Ownership: TCT of Michigan Inc. (Group Owner).

Began Operation: March 5, 1984. Transfer of control to William Satterfield from Gary S. Smithwick & Harrell Powell Jr. approved by FCC May 23, 1985. Sale to Trinity Broadcasting Network approved by FCC February 24, 1986. Sale to present owner by Trinity approved by FCC October 7, 1991.

Personnel:

Larry L. Patton, General Manager & Station & Local Sales Manager.

Santosh Aghamkar, Production Manager.

Cynthia Steele, Receptionist.

Garth Coonce, President.

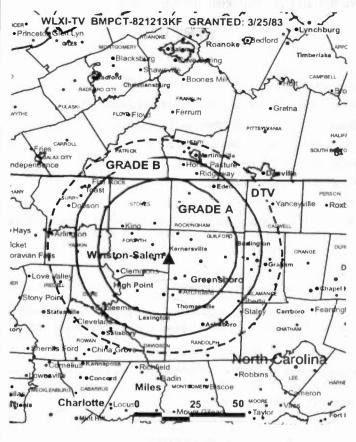
Zane Parnell, Chief Engineer.

Karen Patton, Programming & Traffic Manager.

Rates: On request.

City of License: Greensboro.

Station DMA: Greensboro-High Point-Winston Salem, NC, Rank: 48.



© 2005 Warren Communications News

Circulation © 2004 Nielsen. Coverage based on Nielsen study

GrandTotal	Cable	Non-cable	Total
	TV Households	TV Households	TV Households
Estimated Station Totals * Average Weekly Circulation (2004) Average Dally Circulation (2004)	418,640 33,203	49,400 3,401	468,040 36,604 9,038

Station DMA Total	Cable	Non-cable	Total
	TV Households	TV Households	TV Households
Estimated Station Totals * Average Weekly Circulation (2004) Average Dally Circulation (2004)	413,050 32,834	49,400 3,401	462,450 36,235 9,004

Other DMA Total	Cable	Non-cable	Total
	TV Households	TV Households	TV Households
Estimated Station Totals * Average Weekly Circulation (2004) Average Daily Circulation (2004)	5,590 369	0	5,590 369 34

^{*}Estimated station totals are sums of the Nielsen TV and Cable TV household estimates for each county in which the station registers viewing of more than 5% as per the Nielsen Survey Methods.

North Carolina - Greensboro-High Point

WFMY-DT Ch. 51

Network Service: CBS.

Grantee: WFMY Television Corp., 1615 Philips Ave., Greensboro, NC 27405.

Studio: 1615 Phillips Ave., Greensboro, NC 27405.

Mailing Address: Box TV-2, Greensboro, NC 27420

Phone: 336-379-9369. Fax: 336-273-9433.

E-mail: dhooper@wfmy.gannett.com Web Site: http://www.wfmynews2.com

Technical Facilities: Channel No. 51 (692-698 MHz), Authorized power: 1000-kw

max. visual. Antenna: 1866-ft above av. terrain, 1863-ft. above ground.

Latitude Longitude 35° 79° 52' 50' 13" 25"

Transmitter: Davis Country Rd., Randleman.

Note: Latitude and longitude coordinates shown are based on the North American Datum of 1927 (NAD 27) as currently required by the Mass Media Bureau of the FCC.

Ownership: Gannett Broadcasting Group (Group Owner).

Began Operation: April 1, 2002. High Definition. Operating under Special Temporary Authority at 500-kw max, visual.

Represented (sales): Blair Television.

Personnel:

Deborah Hooper, President & General Manager.

Deana Coble, Engineering & Operations Director.

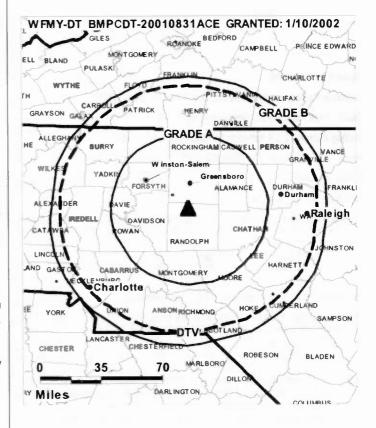
Bill Lancaster, General Sales Manager.

Dave Able, Local Sales Manaer.

Darren Richards, News Director.

Larry Schell, Business Manager.

David Grisgo, Program Director.



© 2005 Warren Communications News

Steve Wilkins, Promotion & Marketing Director.

Lee Bell, Traffic Manager.

City of License: Greensboro.

Station DMA: Greensboro-High Point-Winston Salem, NC. Rank: 48.

North Carolina — Greensboro-High Point

WFMY-TV Ch. 2

Network Service: CBS.

Licensee: WFMY Television Corp., 1615 Phillips Ave., Greensboro, NC 27405.

Studio: 1615 Phillips Ave., Greensboro, NC 27405 Mailing Address: Box TV-2, Greensboro, NC 27420.

Phone: 336-379-9369. Fax: 336-273-9433.

E-mail: dhooper@wfmy.com

Web Site: http://www.wfmynews2.com

Technical Facilities: Channel No. 2 (54-60 MHz). Authorized power: 100-kw visual, 19.5-kw aural. Antenna: 1807-ft above av. terrain, 1803-ft. above ground, 2539-ft. above sea level.

> Latitude Longitude 25'

Transmitter: 3.7-mi. NE of Sophia.

FCC Digital File Number: BMPCDT-20010831ACE. (pending).

Note: Latitude and longitude coordinates shown are based on the North American Datum of 1927 (NAD 27) as currently required by the Mass Media Bureau of the FCC.

Multichannel TV Sound: Stereo and separate audio program.

Satellite Earth Stations: Transmitter Harris; RCA, 3.7-meter Ku-band; Drake, 4-meter C-band; SatCom, 5.5-meter Ku-band; SatCom, 9.2-meter C-band; Scientific-Atlanta, M/A-Com, DX Engineering receivers.

News Services: National Weather Wire, CNN Newsource, CBS Newspath, Carolina News Network, AP.

Ownership: Gannett Broadcasting Group (Group Owner).

Began Operation: September 22, 1949. Sale to present owner by Harte-Hanks Communications Gannett Co. January 21, 1988 (Television Digest, Vol. 27:49; 28:6). Sale to Harte-Hanks Communications by Landmark Communications approved by FCC October 29, 1976 (Vol. 16:27). Sale to Landmark by former owners of Greensboro News Co. approved by FCC December 18, 1964 (Vol. 4:36, 49, 51).

Represented (sales): Blair Television.

Personnel:

Deborah Hooper, President & General Manager.

Bill Lancaster, General Sales Manager

Dave Able, Local Sales Manager.

Darren Richards, News Director,

Deana Coble, Engineering & Operations Director.

Larry Schell, Business Manager.

David Griego, Program Director.

Steve Wilkins, Marketing & Promotions Manager.

Lee Bell, Traffic Manager.

Rates: On request.



© 2005 Warren Communications News

City of License: Greensboro.

Station DMA: Greensboro-High Point-Winston Salem, NC. Rank: 48.

GrandTotal	Cable	Non-cable	Total
	TV Households	TV Households	TV Households
Estimated Station Totals * Average Weekly Circulation (2004) Average Daily Circulation (2004)	563,940 367,086	385,580 145,220	949,520 512,306 286,048
Station DMA Total	Cable	Non-cable	Total
	TV Households	TV Households	TV Households
Estimated Station Totals * Average Weekly Circulation (2004) Average Daily Circulation (2004)	446,950 337,669	190,140 116,079	637,090 453,748 263,619
Other DMA Total	Cable	Non-cable	Total
	TV Households	TV Households	TV Households
Estimated Station Totals * Average Weekly Circulation (2004) Average Daily Circulation (2004)	116,990 29,417	195,440 29,141	312,430 58,558 22,429

^{*}Estimated station totals are sums of the Nielsen TV and Cable TV household estimates for each county in which the station registers viewing of more than 5% as per the Nielsen Survey Methods.

North Carolina - Greensboro-High Point

WUPN-DT Ch. 33

Network Service: UPN.

Licensee: WUPN Licensee Inc., 10706 Beaver Dam Rd., Cockeysville, MD 21030.

Studio: 3500 Myer Lee Dr., Winston-Salem, NC 27101.

Mailing Address: 3500 Myer Lee Dr., Winston-Salem, NC 27101.

Phone: 336-274-4848. Fax: 336-723-8217.

E-mail: jpruitt@wxlv.sbgnet.com Web Site: http://www.upn48.com

Technical Facilities: Channel No. 33 (584-590 MHz). Authorized power: 700-kw max. visual. Antenna: 1886-ft above av. terrain, 1872-ft. above ground.

Latitude Longitude

Note: Latitude and longitude coordinates shown are based on the North American Datum of 1927 (NAD 27) as currently required by the Mass Media Bureau of the FCC. Ownership: Sinclair Broadcast Group Inc. (Group Owner).

Began Operation: April 29, 2002. Standard Definition.

Represented (sales): Millennium Sales & Marketing.

Personnel:

Beth Worsham, General Manager.

Zane Parnell, Chief Engineer.

Jeannette Pruitt, Program Director.

Chris Hummel, Business Manager.

Jay Paul, Production Manager.

Jimmy O'Brien, Local Sales Manager.

Trina Samson, Promotion Manager.

Dana Baker, Traffic Manager.

City of License: Greensboro.

Station DMA: Greensboro-High Point-Winston Salem, NC. Rank: 48.

WUPN-TV Ch. 48

Network Service: UPN.

Licensee: WUPN Licensee Inc., 10706 Beaver Dam Rd., Cockeysville, MD 21030.

Studio: 3500 Myer Lee Dr., Winston-Salem, NC 27101.

Mailing Address: 3500 Myer Lee Dr., Winston-Salem, NC 27101.

Phone: 336-274-4848. Fax: 336-723-8217.

E-mail: jpruitt@wxlv.sbgnet.com Web Site: http://www.upn48.com

Technical Facilities: Channel No. 48 (674-680 MHz). Authorized power: 1700-kw max. visual. Antenna: 1900-ft above av. terrain, 1883-ft. above ground, 2621-ft.

above sea level.

Latitude 35° 52' 03" Longitude 79° 49' 26"

Transmitter: 1000-ft. E of County Rd. 1926, 0.7-mi. SE of County Rd. 1941, Greensboro.

FCC Digital File Number: BPCDT-19991101AIL. (pending).

Note: Latitude and longitude coordinates shown are based on the North American Datum of 1927 (NAD 27) as currently required by the Mass Medla Bureau of the FCC.

Satellite Earth Stations: Harris, 3-meter C-band; Microdyne, 5-meter Ku-band; M/A-Com, Harris receivers.

LMA: Local marketing agreement with WXLV-TV (A), Winston-Salem-Greensboro-High Point.

Ownership: Sinclair Broadcast Group Inc. (Group Owner).

Began Operation: May 9, 1981. Sale to Edward H. Herlihy approved by FCC June 7, 1985 but not consummated (Television Digest, Vol. 25:13). Sale to Mission Broadcasting Inc. by Guilford Telecasters Inc. approved by FCC June 28, 1996. Sale to present owner by Mission Broadcasting Inc. approved by FCC December 10, 2001 (Vol. 41:38).

Represented (sales): Millennium Sales & Marketing.

Represented (legal): Arter & Hadden LLP.

Represented (engineering): Moffet, Larson & Johnson Inc.

Personnel:

Beth Worsham, General Manager.

Jimmy O'Brien, Local Sales Manager.

Zane Parnell, Chief Engineer.

Jeanette Pruitt, Program Director.

Chris Hummel, Business Manager.

Jay Paul, Production Manager.

Trina Samson, Promotion Manager.

Dana Baker, Traffic Manager.

Rates: 250.



© 2005 Warren Communications News

City of License: Greensboro.

Station DMA: Greensboro-High Point-Winston Salem, NC. Rank: 48.

Circulation © 2004 Nielsen. Coverage based on Nielsen study.

GrandTotal	Cable	Non-cable	Total
	TV Households	TV Households	TV Households
Estimated Station Totals * Average Weekly Circulation (2004) Average Daily Circulation (2004)	442,930 96,036	249,260 44,635	692,190 140,671 39,814

Station DMA Total	Cable	Non-cable	Total
	TV Households	TV Households	TV Households
Estimated Station Totals * Average Weekly Circulation (2004) Average Daily Circulation (2004)	431,900 93,574	187,150 38,462	619,050 132,036 38,233

Other DMA Total	Cable	Non-cable	Total
	TV Households	TV Households	TV Households
Estimated Station Totals * Average Weekly Circulation (2004) Average Daily Circulation (2004)	11,030 2,462	62,110 6,173	73,140 8,635 1,581

^{*}Estimated station totals are sums of the Nielsen TV and Cable TV household estimates for each county in which the station registers viewing of more than 5% as per the Nielsen Survey Methods.

North Carolina - Greensboro-High Point

WXII Ch. 12

Network Service: NBC.

Licensee: WXII Hearst-Argyle Television Inc., 888 7th Ave., New York, NY 10106.

Studio: 700 Coliseum Dr., Winston-Salem, NC 27106.

Mailing Address: Box 11847, Winston-Salem, NC 27116.

Phone: 336-721-9944. Fax: 336-721-0856.

E-mail: newschannel12@wxii.com Web Site: http://www.wxii12.com

Technical Facilities: Channel No. 12 (204-210 MHz). Authorized power: 316-kw visual, 63.5-kw aural. Antenna: 1980-ft above av. terrain, 680-ft. above ground,

3095-ft. above sea level.

Latitude 36° 22' 31" Longitude 80° 22' 26"

Transmitter: Sauratown Mountain, 7-mi. N of King.

Note: Latitude and longitude coordinates shown are based on the North American Datum of 1927 (NAD 27) as currently required by the Mass Media Bureau of the FCC.

Multichannel TV Sound: Stereo and separate audio program.

Satellite Earth Station: Transmitter RCA; Satellite Technology, 3.5-meter; Standard Communications. Drake receivers.

News Services: NBC News Channel, AP.

Ownership: Hearst-Argyle Television Inc. (Group Owner).

Began Operation: September 30, 1953. Sale to Multimedia Inc. by Triangle Broadcasting Corp. approved by FCC September 7, 1972 (Television Digest, Vol. 11:44; 12:37). Exchanged by Multimedia with WFBC-TV, Greenville, SC for KSDK, St. Louis, MO 1981-82 (Vol. 21:12; 22:1; 23:8). Sale to present owner by Pulitzer Publishing Co. approved by FCC November 24, 1998 (Vol. 38:22, 48).

Represented (sales): Eagle Television Sales.

Represented (engineering): du Treil, Lundin & Rackley Inc.

Personnel:

Henry E. Price, General Manager.

Michael Pulitzer Jr., Station Manager & Public Service Director.

Glenn Haygood, General Sales Manager.

Susan Chappell, National Sales Manager.

Matt Bowman, Local Sales Mangers

John Norvell, Engineering Director.

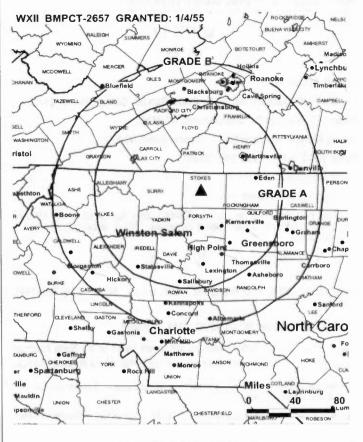
Robin H. Morrow, Business Manager.

Mark Strand, Marketing & Promotion Director.

Brian McLaughlin, Managing Editor.

Barry Klaus, News Director.

Highest 30 Sec. Rate: \$3000.



© 2005 Warren Communications News

Cable

City of License: Winston-Salem.

GrandTotal

Station DMA: Greensboro-High Point-Winston Salem, NC, Rank: 48.

Circulation © 2004 Nielsen. Coverage based on Nielsen study.

527,280	300,530	
351,313	127,673	827,810 478,986 247,912
Cable TV Households	Non-cable TV Households	Total TV Households
446,950 323,767	190,140 108,029	637,090 431,796 229,460
Cable TV Households	Non-cable TV Households	Total TV Households
80,330 27,546	110,390 19,644	190,720 47,190 18,452
	Cable TV Households 446,950 323,767 Cable TV Households 80,330	Cable TV Households Non-cable TV Households TV Households 190,140 323,767 108,029

^{*}Estimated station totals are sums of the Nielsen TV and Cable TV household estimates for each county in which the station registers viewing of more than 5% as per the Nielsen Survey Methods.

Total

Non-cable

North Carolina — Greensboro-High Point

WXII-DT

Ch. 31

Network Service: NBC.

Grantee: WXII Hearst-Argyle Television Inc., 700 Collseum Dr., Winston-Salem, NC

27106.

Studio: 700 Coliseum Dr., Winston-Salem, NC 27106.

Mailing Address: 700 Coliseum Dr., Winston-Salem, NC 27106.

Phone: 336-721-9944. Fax: 336-721-0856.

E-mail: |norvell@hearst.com

Web Site: http://www.wxil12.com

Technical Facilities: Channel No. 31 (572-578 MHz). Authorized power: 408-kw max. visual, aural. Antenna: 1877-ft above av. terraln, 525-ft. above ground, 2926-ft.

above sea level.

Latitude Longitude

36°

22'

31"

26"

Note: Latitude and longitude coordinates shown are based on the North American Datum of 1927 (NAD 27) as currently required by the Mass Media Bureau of the FCC.

Ownership: Hearst-Argyle Television Inc.

Becan Operation: March 19, 2002. High Definition. under Special Temporary Authority at 408-kw max. visual.

Represented (sales): Eagle Television Sales.

Personnel:

Henry E. Price, General Manager.

Michael Pulitzer, Jr., Station & Program Director.

John Norvell, Engineering Director.

Glenn Haygood, General Sales Manager.

Susan Chappell, National Sales Manager

Matt Bowman, Local Sales Manager.

Robbin H. Morrow, Business Manager.

Mark Strend, Marketing & Promotion Manager.

Barry Klaus, News Director.

Brian McLaughlin, Managing Editor.

City of License: Winston-Salem.

Station DMA: Greensboro-High Point-Winston Salem, NC. Rank: 48.

North Carolina — Greensboro-High Point & Winston Salem

WGHP-DT

Ch. 35

Network Service: FOX.

Grantee: WGHP License Inc., 5151 Wisconsin Ave. NW, Washington, DC 20016.

Studio: 2005 Francis St., High Point, NC 27263.

Malling Address: HP-8, High Point, NC 27261.

Phone: 336-841-8888; 336-841-6397. Fax: 336-841-8051.

E-mail: kadams@wghp.com

Web Site: http://www.fox8wghp.com

Technical Facilities: Channel No. 35 (596-602 MHz). Authorized power: 1000-kw max. visual. Antenna: 1240-ft above av. terrain, 1158-ft. above ground.

Latitude

Latitude Longitude 35° 79° 48' 50' 47" 36"

Note: Latitude and longitude coordinates shown are based on the North American Datum of 1927 (NAD 27) as currently required by the Mass Media Bureau of the FCC.

Dwnership: Fox Television Stations Inc. (Group Owner).

Began Operation: March 25, 2002. Operating under Special Temporary Authority at 4.3-kw max. visual.

Personnel:

Karen Adams, Vice President & General Manager.

Dick Daggett, Vice President, Sales.

Dawn Redding, Local Sales Manager.

Steve Palcsak, National Sales Manager.

Karen Koutsky, Vice President, News.

Ross Mason, Vice President, Engineering & Operations

Michael Allred, Vice President, Operations & Engineering.

Bob Ladka, Vice President, Finance & Administration.

Becky Austin, Accounting Manager.

Susan Davis, Program Director.

Tammy LeGlue, Research Director.

Council Bradshaw, Vice President, Creative Services,

Karen Mittman, Traffic Manager.

City of License: High Point,

Station DMA: Greensboro-High Point-Winston Salem, NC. Rank: 48.

North Carolina — Greensboro-High Point & Winston-Salem

WGHP Ch. 8

Network Service: FOX.

Licensee: Fox Television Stations Inc., Box 900, Beverly Hills, CA 90213.

Studio: 2005 Francis St., High Point, NC 27263 Mailing Address: HP-8, High Point, NC 27261.

Phone: 336-841-8888; 336-841-6397 (news). Fax: 336-841-8051.

E-mail: kadams@wghp.com

Web Site: http://www.fox8wghp.com

Technical Facilities: Channel No. 8 (180-186 MHz). Authorized power: 316-kw visual, 31.62-kw aural. Antenna: 1270-ft above av. terraln, 1255-ft. above ground, 2032-ft. above sea level.

Latitude 35° 48' 46.5" Longitude 79° 50' 36"

Transmitter: 1.2-ml. SE of Sophia.

FCC Digital File Number: BPCDT-19991005ABQ. (pending).

Note: Latitude and longitude coordinates shown are based on the North American Datum of 1927 (NAD 27) as currently required by the Mass Media Bureau of the FCC.

Multichannel TV Sound: Stereo only

Satellite Earth Stations: Transmitter Harris; GE, 3.7-meter Ku-band; Comtech, 3.7-meter Ku-band; Andrew, 4.5-meter C-band; Microdyne, 7-meter C-band; Andrew, 7.1-meter C-band; Standard Communications, Cyclesat, Andrew receivers.

News Services: Sports News Satellite, Fox NewsEdge, CNN Newsource, Carolina News Network, AP.

Ownership: Fox Television Stations Inc. (Group Owner),

Began Operation: October 14, 1963. Sale to Gulf Broadcast Group by Southem Broadcasting Co. approved by FCC June 16, 1978. Sale to Taft TV & Radio by Gulf approved by FCC May 30, 1985 (Television Digest, Vol. 25:5, 20, 22). Sale to Taft Broadcasting Partners LP approved by FCC October 2, 1987. Sale to Great American TV & Radio approved by FCC December 18, 1991 (Vol. 31:45). Sale to New World Communications Group approved by FCC July 15, 1994 (Vol. 34:19, 38, 42). Sale to present owner by New World Communications approved by FCC June 7, 1995.

Represented (sales): Fox Television Sales.

Represented (legal): Hogan & Hartson LLP.

Personnel:

Karen Adams, Vice President & General Manager.

Dick Daggett, Vice President, Sales.

Dawn Redding, Local Sales Manager.

Steve Palcsak, National Sales Manager

Karen Koutsky, Vice President, News.

Ross Mason, Vice President, Engineering & Operations.

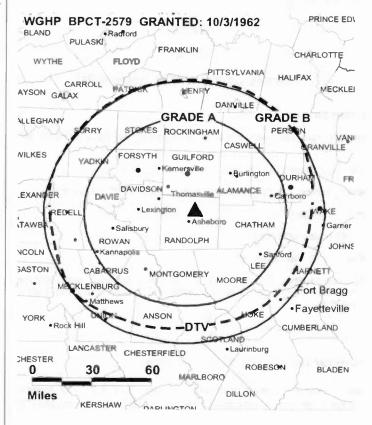
Michael Allred, Engineering & Operations Manager.

Bob Ladka, Vice President, Finance & Administration.

Becky Austin, Accounting Manager.

Susan Davis, Program Director.

Tammy LeGlue, Research Director.



© 2005 Warren Communications News

Council Bradshaw, Vice President, Creative Services.

Karen Mittman, Traffic Manager.

Highest 30 Sec. Rate: \$2000.

City of License: High Point.

Station DMA: Greensboro-High Point-Winston Salem, NC. Rank: 48.

Circulation © 2004 Nielsen. Coverage based on Nielsen study.

GrandTotal	Cable	Non-cable	Total
	TV Households	TV Households	TV Households
Estimated Station Totals * Average Weekly Circulation (2004) Average Daily Circulation (2004)	490,540 318,242	377,020 147,276	867,560 465,518 222,786
Station DMA Total	Cable	Non-cable	Total
	TV Households	TV Households	TV Households
Estimated Station Totals * Average Weekly Circulation (2004) Average Daily Circulation (2004)	446,950 312,872	190,140 116,420	637,090 429,292 212,496
Other DMA Total	Cable	Non-cable	Total
	TV Households	TV Households	TV Households
Estimated Station Totals * Average Weekly Circulation (2004) Average Daily Circulation (2004)	43,590 5,370	186,880 30,856	230,470 36,226 10,290

^{*}Estimated station totals are sums of the Nielsen TV and Cable TV household estimates for each county in which the station registers viewing of more than 5% as per the Nielsen Survey Methods.

WEPX

Ch. 38

(Operates satellite WPXU, Jacksonville)

Network Service: PAX.

Licensee: Paxson Greenville License Inc., 601 Clearwater Park Rd., West Palm Beach,

FL 33401.

Studio: 600 Country Club Dr., Suite C, Greenville, NC 27834.

Mailing Address: 600 Country Club Dr., Suite C, Greenville, NC 27834-6386.

Phone: 252-439-0538.

E-mail: lisastroud@pax.net

Web Site: http://www.paxtv.net

Technical Facilities: Channel No. 38 (614-620 MHz). Authorized power: 3020-kw max. visual. Antenna: 508-ft above av. terrain, 476-ft. above ground, 545-ft. above sea level.

Latitude 35° 24' 09" Longitude 77° 25' 10"

Transmitter: County Rd. 1110, 0.2-mi. E of Hanrahan.

Note: Latitude and longitude coordinates shown are based on the North American Datum of 1927 (NAD 27) as currently required by the Mass Media Bureau of the FCC.

Ownership: Paxson Communications Corp. (Group Owner).

Began Operation: December 1, 1998. Sale to present owner by Equity Broadcasting Corp. approved by FCC April 13, 1999.

Represented (sales): Millennium Sales & Marketing.

Represented (legal): David Tillotson.

Represented (engineering): D. C. Williams PE.

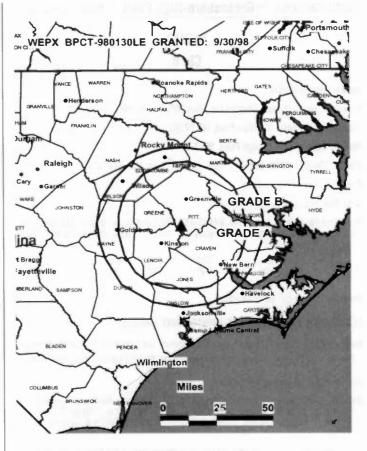
Personnel:

Tim Coucke, Chief Engineer.

Rates: On request.

City of License: Greenville. Station DMA: Greenville-New Bem-Washington, NC.

Rank: 105.



© 2005 Warren Communications News

Circulation © 2004 Nielsen. Coverage based on Nielsen study.

GrandTotal	Cable	Non-cable	Total
	TV Households	TV Households	TV Households
Estimated Station Totals * Average Weekly Circulation (2004) Average Daily Circulation (2004)	68,550 8,532	37,370 4,061	105,920 12,593 3,321

Station OMA Total	Cable	Non-cable	Total
	TV Households	TV Households	TV Households
Estimated Station Totals * Average Weekly Circulation (2004) Average Daily Circulation (2004)	68,550 8,532	37,370 4,061	105,920 12,593 3,321

 $^{^{\}circ}$ Estimated station totals are sums of the Nielsen TV and Cable TV household estimates for each county in which the station registers viewing of more than 5% as per the Nielsen Survey Methods.

WYDO Ch. 14

(Satellite of WFXI, Morehead City)

Network Service: FOX.

Licensee: GOCOM License LLC, 7621 Little Ave., Suite 506, Charlotte, NC 28226.

Studio: 3398 S. Memorlal Dr., Suite E, Greenville, NC 27834.

Mailing Address: 3398 S. Memorial Dr., Suite E, Greenville, NC 27834.

Phone: 252-756-0814. Fax: 252-756-9250.

E-mail: email@fox8fox14.com Web Site: http://www.fox8fox14.com

Technical Facilities: Channel No. 14 (470-476 MHz). Authorized power: 1350-kw max. visual. Antenna: 686-ft above av. terrain, 679-ft. above ground, 718-ft. above

sea level.

Latitude 44" Longitude 08

Transmitter: Approx. 3.2-mi. SE of Ayden in Pitt County.

Digital Facilities: Channel No. 21 (512-518 MHz). Power: 50-kw max. visual Antenna: 673-ft above av. terrain, 673-ft. above ground.

Latitude Longitude 08

FCC Digital File Number: BPCDT-19991101AHL. Granted: February 08, 2001.

Note: Latitude and longitude coordinates shown are based on the North American Datum of 1927 (NAD 27) as currently required by the Mass Media Bureau of the FCC.

Ownership: GOCOM Holdings LLC (Group Owner)

Began Operation: July 30, 1992. Represented (legal): Cohn & Marks.

Represented (engineering): Lawrence Behr Associates Inc.

Personnel:

Bob Young, Station Manager.

Carol Brock, Sales Director.

Scott Foley, Promotions Manager.

Cindy Zepeda, Business Manager.

Linda Murphy, Program Manager.

Lisa Reed, Traffic Manager.

Bob Register, Production Manager.

Ed Schmidt, Chief Engineer.

Andy Kozik, Assistant Chief Engineer.

Ron Taintor, Creative Services Director.

Rates: On request.



© 2005 Warren Communications News

City of License: Greenville. Station DMA: Greenville-New Bern-Washington, NC.

Rank: 105.

Circulation © 2004 Nielsen. Coverage based on Nielsen study.

GrandTotal	Cable TV Households	Non-cable TV Households	Total TV Households
Estimated Station Totals * Average Weekly Circulation (2004) Average Dally Circulation (2004)	85,000 34,769	43,960 10,006	128,960 44,775 14,475
Canting Data Trans			

Station DMA Total	Cable	Non-cable	Total
	TV Households	TV Households	TV Households
Estimated Station Totals * Average Weekly Circulation (2004) Average Daily Circulation (2004)	78,000 34,003	37,370 9,584	115,370 43,587 14,157

Other DMA Total	Cable	Non-cable	Total
	TV Households	TV Households	TV Households
Estimated Station Totals * Average Weekly Circulation (2004) Average Daily Circulation (2004)	7,000 766	6,590 422	13,590 1,188 318

^{*}Estimated station totals are sums of the Nielsen TV and Cable TV household estimates for each county in which the station registers viewing of more than 5% as per the Nielsen Survey Methods.

North Carolina - Greenville-New Bern-Washington

WNCT-DT Ch. 10

Network Service: CBS

Grantee: Media General Communications, Inc., 333 E. Franklin St., Richmond, VA

23219.

Studio: 3221 S. Evans St., Greenville, NC 27834.

Mailing Address: 3221 S. Evans St., Greenville, NC 27834.

Phone: 252-355-8500. Fax: 252-355-8568.

E-mail: bcartwright@wnct.com Web Site: http://www.wnct.com

Technical Facilities: Channel No. 10 (192-198 MHz). Authorized power: 35-kw visual, aural. Antenna: 1886-ft above av. terrain, 1894-ft. above ground, 1920-ft. above

sea level.

Latitude 35° 21' 55' Longitude 77° 23' 38'

Note: Latitude and longitude coordinates shown are based on the North American Datum of 1927 (NAD 27) as currently required by the Mass Media Bureau of the FCC.

News Services: CBS Newspath, AP.

Ownership: Media General Inc. (Group Owner).

Began Operation: May 1, 2002.

Represented (legal): Dow, Lohnes & Albertson PLLC.

Represented (engineering): du Treil, Lundin & Rackley Inc.

Personnel:

Vickie Jones, Vice President & General Manager.

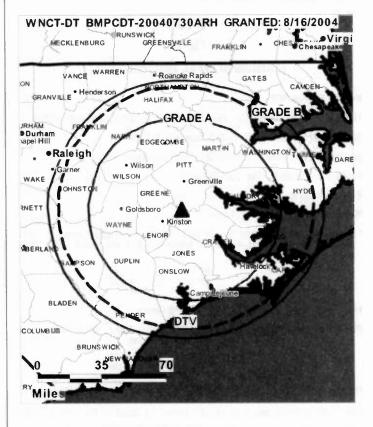
Nancy Davis, General Sales Manager.

Melissa Pope, News Director.

Bertie Cartwright, Chief Engineer.

William Morrisette, Business Manager.

Shirley Dales, Program Director.



© 2005 Warren Communications News

Scott Wells, Marketing & Promotion Director.

Wade F. Poorman, Production Manager.

Ashley Cannon, Traffic Manager.

City of License: Greenville. Station DMA: Greenville-New Bern-Washington, NC.

Rank: 105.

North Carolina - Greenville-New Bern-Washington

WNCT-TV Ch. 9

Network Service: CBS.

Licensee: Media General Communications Inc., 333 E. Franklin St., Richmond, VA

Studio: 3221 South Evans St., Greenville, NC 27834

Mailing Address: 3221 S. Evans St., Greenville, NC 27834

Phone: 252-355-8500. Fax: 252-355-8568

E-mail: bcartwright@wnct.com Web Site: http://www.wnct.com

Technical Facilities: Channel No. 9 (186-192 MHz). Authorized power: 316-kw visual 31.6-kw aural. Antenna: 1890-ft above av. terrain, 2000-ft. above ground, 2028-ft.

above sea level

Latitude Longitude

Holds CP for change to 1886-ft above av. terrain, 1894-ft. above ground, 1920-ft. above sea level; BPCT-20030408AAQ.

Transmitter: Hwy. 118, 2.5-ml. E of Grifton.

FCC Digital File Number: BPCDT-19991025ADP. (pending)

Note: Latitude and longitude coordinates shown are based on the North American Datum of 1927 (NAD 27) as currently required by the Mass Media Bureau of the FCC.

Satellite Earth Stations: Transmitter RCA; AFC, 3.5-meter C-band; Sclentific-Atlanta, 4.2-meter C-band; Andrew, 4.6-meter Ku-band; Sclentific-Atlanta, 7meter C-band; Winegard, Scientific-Atlanta, M/A-Com, DX Antenna receivers.

News Services: CNN Newsource, CBS Newspath, AP

Ownership: Media General Inc. (Group Owner).

Began Operation: December 22, 1953. Sale by Carolina Broadcasting System Inc. approved by FCC February 7, 1962 (Television Digest, Vol. 2:7). Sale to Park Acquisition approved by FCC March 27, 1995. Sale to present owner by Park Acquisition approved by FCC November 22, 1996. (Vol. 36:31).

Represented (sales): MMT Sales Inc.

Represented (legal): Dow, Lohnes & Albertson PLLC.

Represented (engineering): David Steel & Associates Inc.

Personnel:

Vickie E. Jones, Vice President & General Manager.

Nancy Davis, General Sales Manager.

Melissa Preas, News Director.

Bertie Cartwright, Chief Engineer.

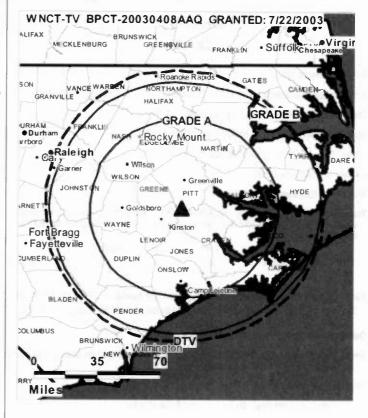
William Morrisette, Business Manager.

Shirley Dale, Program Director.

Scott Wells, Marketing & Promotion Director.

Wade Poorman, Production Manager.

Ashley Cannon, Traffic Manager.



2005 Warren Communications News

Highest 30 Sec. Rate: \$2000

Average Weekly Circulation (2004)

City of License: Greenville. Station DMA: Greenville-New Bern-Washington, NC.

Rank: 105

Circulation @ 2004 Nielsen. Coverage based on Nielsen study.

GrandTotal	Cable	Non-cable	Total
	TV Households	TV Households	TV Households
Estimated Station Totals * Average Weekly Circulation (2004) Average Daily Circulation (2004)	309,120 193,596	178,950 80,525	488,070 274,121 141,833
Station DMA Total	Cable	Non-cable	Total
	TV Households	TV Households	TV Households
Estimated Station Totals *	167,490	90,420	257,910

121,257

57,756

179,013

Average Daily Circulation (2004)			97,382
Other OMA Total	Cable TV Households	Non-cable TV Households	Total TV Households
Estimated Station Totals * Average Weekly Circulation (2004) Average Daily Circulation (2004)	141,630 72,339	88,530 22,769	230,160 95,108 44 451

^{*}Estimated station totals are sums of the Nielsen TV and Cable TV household estimates for each county in which the station registers viewing of more than 5% as per the Nielsen Survey Methods

WHKY-DT Ch. 40

Network Service: IND.

Grantee: Long Communications LLC, 526 Main Ave. SE, Hickory, NC 28602-1103.

Studio: 526 Main Ave. SE, Hickory, NC 28602-1103.

Mailing Address: Box 1059, Hickory, NC 28603-1059.

Phone: 828-322-5115. Fax: 828-322-8256.

E-mail: TLong@whky.com

Web Site: http://www.whky.com

Technical Facilitles: Channel No. 40 (626-632 MHz). Authorized power: 600-kw max. visual, aural. Antenna: 597-ft above av. terrain, 462-ft. above ground, 1631-ft. above sea level.

Latitude 35° 43' 59" Longitude 81° 19' 51"

Note: Latitude and longitude coordinates shown are based on the North American Datum of 1927 (NAD 27) as currently required by the Mass Media Bureau of the FCC.

Ownership: Long Communications LLC (Group Owner).

Began Operation: April 6, 2002. Standard Definition. Operating under Special Temporary Authority at 6.39-kw max. visual.

Represented (legal): Hardy & Carey LLP.

Represented (engineering): du Treil, Lundin & Rackley Inc.

Personnel:

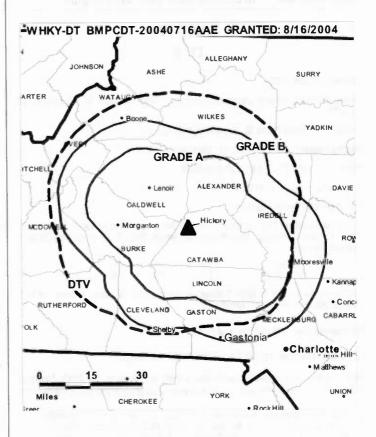
Tom Long, General Manager & Chief Engineer.

Jeff Long, Station & National Sales Manager & Program Director.

Jim Carr, General Sales Manager.

Jim Karas, News Director.

Heather Esenhour, Business, Office & Traffic Manager.



© 2005 Warren Communications News

Eric Stafford, Promotion & Production Manager.

Jason Savage, Sports Director.

City of License: Hickory. Station DMA: Charlotte, NC. Rank: 28.

WHKY-TV Ch. 14

Network Service: IND.

Licensee: Long Communications LLC, 526 Main Ave. SE, Hickory, NC 28602-1103.

Studio: 526 Main Ave. SE, Hlckory, NC 28602-1103. **Mailing Address**: Box 1059, Hickory, NC 28603-1059.

Phone: 828-322-5115. Fax: 828-322-8256.

E-mail: TLong@whky.com
Web Site: http://www.whky.com

Technical Facilities: Channel No. 14 (470-476 MHz). Authorized power: 1285-kw max. visual, aural. Antenna: 600-ft above av. terraln, 466-ft. above ground, 1631-ft. above sea level.

04 10 101.

Latitude 35° 43' 57" Longitude 81° 19' 52"

Holds CP for change to 2000-kw max. visual, 597-ft above av. terrain, 462-ft. above ground, 1631-ft. above sea level; lat. 35° 43' 59", long. 81° 19' 51", BPCT-20040716AAC.

Transmitter: 526 Main Ave. SE.

Oigital Facilities: Channel No. 40 (626-632 MHz). Power: 600-kw max. visual, aural. Antenna: 597-ft above av. terraln, 462-ft. above ground, 1631-ft. above sea level.

Latitude 35° 43' 59' Longitude 81° 19' 51'

FCC Oigital File Number: BPCDT-19991027ABU. Granted: August 16, 2004.

Note: Latitude and longitude coordinates shown are based on the North American Datum of 1927 (NAD 27) as currently required by the Mass Media Bureau of the FCC.

Multichannel TV Sound: Stereo and separate audio program.

AM Affiliate: WHKY, 25-kw, 1290 kHz.

Ownership: Long Communications LLC (Group Owner).

Began Operation: February 14, 1968. **Represented (legal):** Hardy & Carey LLP.

Personnel:

Tom Long, General Manager & Chief Engineer.

Jeff Long, Station & National Sales Manager & Program Director.

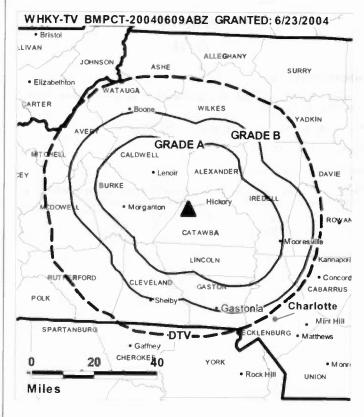
Jim Carr, General Sales Manager.

Jim Karas, News Director & Assignment Editor.

Heather Isenhour, Business, Office & Traffic Manager.

Eric Stafford, Promotion & Production Manager.

Jason Savage, Sports Director.



© 2005 Warren Communications News

Highest 30 Sec. Rate: \$75.

GrandTotal

City of License: Hickory. Station OMA: Charlotte, NC. Rank: 28.

Circulation © 2004 Nielsen. Coverage based on Nielsen study

	TV Households	TV Households	TV Households
Estimated Station Totals * Average Weekly Circulation (2004) Average Daily Circulation (2004)	0	8,220 748	8,220 748 132
Station OMA Total	Cable TV Households	Non-cable TV Households	Total TV Households
Estimated Station Totals * Average Weekly Circulation (2004) Average Daily Circulation (2004)	0	8,220 748	8,220 748 132

Cable

Non-cable

Total

^{*}Estimated station totals are sums of the Nielsen TV and Cable TV household estimates for each county in which the staffion registers viewing of more than 5% as per the Nielsen Survey Methods.

North Carolina — Jacksonville

WPXU-DT

Ch. 34

Network Service: PAX.

Licensee: Paxson Communications of Jacksonville-35 Inc., 601 Clearwater Park Rd.,

West Palm Beach, FL 33401.

Malling Address: 5441 Hwy. 70 E, Morehead City, NC 28557.

Phone: 561-659-4122.

Web Site: http://www.paxtv.net

Technical Facilities: Channel No. 34 (590-596 MHz). Authorized power: 600-kw max.

visual. Antenna: 653-ft above av. terrain, 640-ft. above ground.

Latitude Longitude 34°

31'

10"

Note: Latitude and longitude coordinates shown are based on the North American Datum of 1927 (NAD 27) as currently required by the Mass Media Bureau of the FCC.

Ownership: Paxson Communications Corp. (Group Owner).

Began Operation: September 1, 2002. Standard Definition.

Personnel:

Johnny Lewis, General Manager.

Ed Schmidt, Chief Engineer.

Kristen Warren, Sales Manager.

City of License: Jacksonville. Station DMA: Greenville-New Bem-Washington, NC.

Rank: 105.

WPXU-TV

Ch. 35

(Satellite of WEPX, Greenville)

Network Service: PAX.

Licensee: Paxson Communications of Jacksonville-35 Inc., 601 Clearwater Park Rd., West Palm Beach, FL 33401.

Studio: 5441 Hwy. 70 E, Morehead City, NC 28557.

Mailing Address: 5441 Hwy. 70 E, Morehead City, NC 28557

Phone: 252-240-0888; 800-849-3699. Fax: 252-240-2028.

Web Site: http://www.paxtv.net

Technical Facilities: Channel No. 35 (596-602 MHz). Authorized power: 1910-kw max. visual. Antenna: 653-ft above av. terrain, 640-ft. above ground, 669-ft. above sea level.

Latitude 34° 31' 10" Longltude 77° 26' 52"

Transmitter: 2.2-ml. SSW of Hwys. 210 & 172 intersection.

Digital Facilities: Channel No. 34 (590-596 MHz). Power: 600-kw max. visual. Antenna: 653-ft above av. terrain, 640-ft. above ground.

Latitude 34° 31' 10" Longitude 77° 26' 52"

FCC Digital File Number: BPCDT-19991028ACI. Granted: November 06, 2000.

Note: Latitude and longitude coordinates shown are based on the North American Datum of 1927 (NAD 27) as currently required by the Mass Media Bureau of the FCC.

Ownership: Paxson Communications Corp. (Group Owner).

Began Operation: July 26, 1999. Sale to present owner from GOCOM Communications LLC approved by FCC October 1, 1999.

Represented (legal): Cohn & Marks.

Personnel:

Johnny Lewis, General Manager.

Ed Schmidt, Chief Engineer.

Lisa Stroud, Business Manager.

Kristen Warren, Sales Manager.

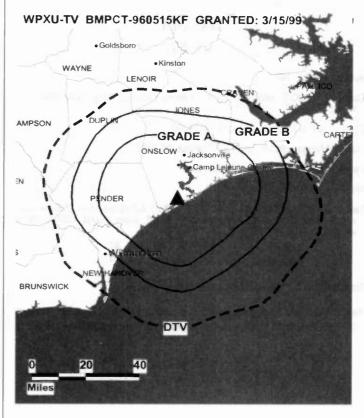
Jennifer Hagen, National Sales Assistant.

Tammy Mason, Traffic Manager.

Rates: On request.

City of License: Jacksonville. Station DMA: Greenville-New Bern-Washington, NC.

Rank: 105.



© 2005 Warren Communications News

Circulation © 2004 Nielsen. Coverage based on Nielsen study

GrandTotal	Cable	Non-cable	Total
	TV Households	TV Households	TV Households
Estimated Statlon Totals * Average Weekly Circulation (2004) Average Daily Circulation (2004)	85,760 13,508	26,570 1,904	112,330 15,412 3,386

Station DMA Total	Cable	Non-cable	Total
	TV Households	TV Households	TV Households
Estimated Station Totals * Average Weekly Circulation (2004) Average Daily Circulation (2004)	85,760 13,508	9,950 746	95,710 14,254 3,219

Other DMA Total	Cable TV Households	Non-cable TV Households	Total TV Households
Estimated Station Totals *	0	16,620	16,620
Average Weekly Circulation (2004) Average Daily Circulation (2004)	0	1,158	1,158 167

^{*}Estimated station totals are sums of the Nielsen TV and Cable TV household estimates for each county in which the station registers viewing of more than 5% as per the Nielsen Survey Methods.

WAXN-DT

Ch. 50

Network Service: IND.

Licensee: WSOC-TV Holdings Inc., 3773 Howard Hughes Pkwy., Suite 300N, Las Vegas, NV 89109.

Studio: 1901 N. Tryon St., Charlotte, NC 28206.

Mailing Address: 1901 N. Tryon St., Charlotte, NC 28206.

Phone: 704-338-9999. Fax: 704-335-4941.

Web Site: http://www.action64.com

Technical Facilities: Channel No. 50 (686-692 MHz). Authorized power: 200-kw max. visual. Antenna: 1155-ft above av. terrain, 1011-ft. above ground, 1867-ft. above

sea level.

Latitude Longitude

Transmitter: N of Plaza Ext., 1.4-mi. SSE of Newell.

Note: Latitude and longitude coordinates shown are based on the North American Datum of 1927 (NAD 27) as currently required by the Mass Media Bureau of the FCC. Ownership: Cox Enterprises Inc. (Group Owner).

Began Operation: April 1, 2002. Standard Definition. Operating under Special Temporary Authority at 50-kw max, visual.

Personnel:

Lee Armstrong, Vice President & General Manager.

Shawn Bartelt, Sales Director.

Paul Briggs, General Sales Manager.

Cheryl Hoffman, National Sales Manager.

Robin Whitmeyer, News Director.

Jerry Black, Chief Engineer.

Shawn Pack, Controller.

Kay Hall, Program Director.

Sally Ganz, Promotion Director.

Keirstin Boujlil, Traffic Manager.

City of License: Kannapolis. Station DMA: Charlotte, NC. Rank: 28.

WAXN-TV Ch. 64

Network Service: IND

Licensee: WSOC-TV Holdings Inc., 3773 Howard Hughes Pkwy., Suite 300-N, Las Vegas, NV 89109.

Studio: 1901 N. Tryon St., Charlotte., NC 28206. Mailing Address: Box 34665, Charlotte, NC 28206.

Phone: 704-338-9999; 704-371-3164. Fax: 704-371-3131.

Web Site: http://www.action64.com

Technical Facilities: Channel No. 64 (770-776 MHz). Authorized power: 1900-kw max. visual. Antenna: 984-ft above av. terrain, 840-ft. above ground, 1696-ft. above sea level

41'

38

Latitude 359 15 Longitude 809 43

Transmitter: 1.4-mi. SSE of Newell.

Digital Facilities: Channel No. 50 (686-692 MHz). Power: 200-kw max. visual. Antenna: 1155-ft above av. terrain, 1011-ft. above ground, 1867-ft. above sea level.

> Latitude 359 15 41' Longitude 80 38

FCC Digital File Number: BPCDT-990402KF, Granted: May 14, 2001

Note: Latitude and longitude coordinates shown are based on the North American Datum of 1927 (NAD 27) as currently required by the Mass Media Bureau of the FCC.

Ownership: Cox Enterprises Inc. (Group Owner).

Began Dperation: October 15, 1994. Sale to Kannapolis Television Co. by Community Action Communications approved by FCC October 31, 1995. Sale to present owner by Kannapolis Television Co. approved by FCC January 31, 2000.

Represented (sales): TeleRep Inc.

Represented (legal): Dow, Lohnes, Albertson.

Personnel:

Lee Armstrong, Vice President & General Manager.

Shawn Bartelt, Sales Director.

Paul Briggs, General Sales Manager.

Cheryl Hoffman, National Sales Manager.

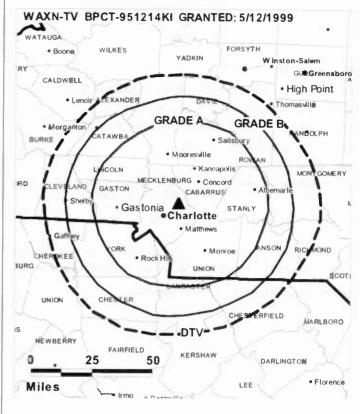
Robin Whitmeyer, News Director.

Jerry Black, Chief Engineer.

Shawn Pack, Controller.

Kay Hall, Program Director.

Sally Ganz, Promotion Director.



© 2005 Warren Communications News

Kierstin Boujlil, Traffic Manager.

Rates: On request.

GrandTotal

City of License: Kannapolis. Station DMA: Charlotte, NC. Rank: 28.

Circulation @ 2004 Nielsen. Coverage based on Nielsen study

	TV Households	TV Households	TV Households
Estimated Station Totals * Average Weekly Circulation (2004) Average Daily Circulation (2004)	656,410 208,866	312,230 63,756	968,640 272,622 94,540
Station DMA Total	Cable TV Households	Non-cable TV Households	Total TV Households
Estimated Station Totals * Average Weekly Circulation (2004) Average Daily Circulation (2004)	656,410 208,866	312,230 63,756	968,640 272,622 94,540

Cable

Non-cable

Total

^{*}Estimated station totals are sums of the Nielsen TV and Cable TV household estimates for each county in which the station registers viewing of more than 5% as per the Nielsen Survey Methods.

WTWB-DT Ch. 19

Network Service: WBN.

Grantee: WTWB of the Triad LLC, 500 S. Chinowth Rd., Visalia, CA 93277.

Studio: 622-G Guilford College Rd., Greensboro, NC 27409.

Mailing Address: 622-G Guilford College Rd., Greensboro, NC 27409.

Phone: 336-510-2020. Fax: 336-517-2020.

E-mail: surquhart@pappastv.com

Technical Facilities: Channel No. 19 (500-506 MHz). Authorized power: 800-kw max.

visual. Antenna: 1890-ft above av. terrain, 1873-ft. above ground.

Latitude Longitude 35° 79° 52'

02" 26"

Note: Latitude and longitude coordinates shown are based on the North American Datum of 1927 (NAD 27) as currently required by the Mass Media Bureau of the FCC.

Ownership: Pappas Telecasting Companies (Group Owner).

Began Operation: Station operating under Special Temporary Authority; no on-air date

Represented (sales): TeleRep Inc.

Personnel:

Kathi Lester, Vice President & General Manager.

Scott Urquhart, Marketing Director.

Eduardo Zuniga, Traffic Manager.

Michelle Harper, General Sales Manager.

Charlsie Moore, Sales Manager.

Don Moore, Chief Engineer.

Donna Nealy, Business Manager.

David Edrington, Program Director & Production Manager.

City of License: Lexington. Station DMA: Greensboro-High Point-Winston Salem, NC.

Rank: 48.

WTWB-TV Ch. 20

Network Service: WBN.

Licensee: WTWB of the Triad LLC, 500 S. Chinowth Rd., Visalia, CA 93277

Studio: 622-G Guilford College Rd., Greensboro, NC 27409

Mailing Address: 622-G Guilford College Rd., Greensboro, NC 27409.

Phone: 336-510-2020. Fax: 336-517-2020.

E-mail: surguhart@pappastv.com

Technical Facilities: Channel No. 20 (506-512 MHz). Authorized power: 5000-kw max, visual. Antenna: 1890-ft above av. terrain, 1873-ft. above ground, 2612-ft. above sea level

> Latitude Longitude

Holds CP for change to 1814-ft above av. terrain, 1798-ft. above ground, 2536-ft. above sea level; BMPCT-20001109ABB

Transmitter: 7493 Walker Mill Rd., Randleman.

Digital Facilities: Channel No. 19 (500-506 MHz). Power: 800-kw max. visual Antenna: 1890-ft above av. terrain, 1873-ft. above ground

Latitude 02" Longitude 26

FCC Digital File Number: BPCDT-19991025ADZ, Granted: January 22, 2002.

Note: Latitude and longitude coordinates shown are based on the North American Datum of 1927 (NAD 27) as currently required by the Mass Media Bureau of the FCC.

Satellite Earth Station: Transmitter Harris; Paraclipse, 4.5-meter KC-band; M/ A-Com, Harris, Standard Communications receivers.

SNG Mobile Dish: 2 mesh dishes.

Ownership: Pappas Telecasting Companies (Group Owner)

Began Operation: April 2, 1986. Sale to present owner by Christian TV Network approved by FCC February 9, 1996.

Represented (sales): TeleRep Inc

Represented (legal): Paul, Hastings, Janofsky & Walker LLP.

Personnel:

Kathi Lester, Vice President & General Manager.

Scott Urquhart, Marketing & Promotion Director

Eduardo Zuniga, Traffic Manager

Michelle Harper, General Sales Manager

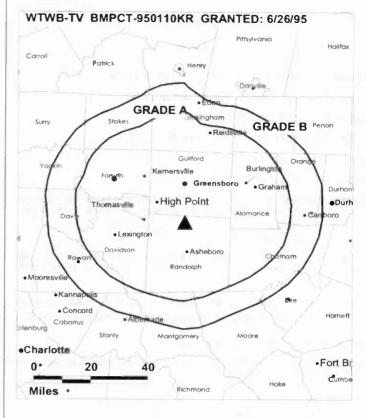
Charlsie Moore, Sales Manager

Don Moore, Chief Engineer.

Barbara Carabeau, Business Manager,

David Edrington, Program Director & Production Manager

Rates: On request.



© 2005 Warren Communications News

City of License: Lexington. Station DMA: Greensboro-High Point-Winston Salem, NC.

Rank: 48

Estimated Station Totals *

Circulation © 2004 Nielsen. Coverage based on Nielsen study

GrandTotal	Cable	Non-cable	Total
	TV Households	TV Households	TV Households
Estimated Station Totals * Average Weekly Circulation (2004) Average Daily Circulation (2004)	446,910 143,063	332,630 73,608	779,540 216,671 71,45 0
Station DMA Total	Cable	Non-cable	Total
	TV Households	TV Households	TV Households

444,770

190.140

Average Weekly Circulation (2004) Average Daily Circulation (2004)	142,909	58,302	201,211 68,698
Other DMA Total	Cable TV Households	Non-cable TV Households	Total TV Households
Estimated Station Totals * Average Weekly Circulation (2004) Average Daily Circulation (2004)	2,140 154	142,490 15,306	144,630 15,460 2,752

^{*}Estimated station totals are sums of the Nielsen TV and Cable TV household estimates for each county in which the station registers viewing of more than 5% as per the Nielsen Survey Method

634,910 201,211

WSKY-TV Ch. 4

Licensee: Sky Television LLC, Box 269, Kitty Hawk, NC 27949.

Studio: 258-B Foster Forbes Rd., Powells Point, NC 27966.

Mailing Address: Box 269, Kitty Hawk, NC 27949.

Phone: 252-491-4242; 800-414-0911. Fax: 252-491-9277.

E-mail: programming@sky4.com Web Site: http://www.wsky4.com

Technical Facilities: Channel No. 4 (66-72 MHz). Authorized power: 100-kw visual. Antenna: 1030-ft above av. terrain, 1034-ft. above ground, 1030-ft. above sea level.

Latitude 36° 08' 08" Longitude 75° 49' 28"

Holds CP for change to 10-kw visual, 899-ft above av. terrain, 899-ft, above ground, 909-ft, above sea level; lat. 36° 32' 54", long. 76° 11' 16", BPCDT-20040427ABM.

Note: Latitude and longitude coordinates shown are based on the North American Datum of 1927 (NAD 27) as currently required by the Mass Media Bureau of the FCC.

Ownership: Sky Television LLC (Group Owner).

Began Operation: October 1, 2001. Sale to present owner by DanBeth Communications Inc. approved by FCC August 19, 2002.

Personnel:

Glenn V. Holterhaus, President & General Manager.

Jackie Smullen, Vice President.

Tom Powers, Operations Manager.

Jeff Armstrong, General Sales Manager.

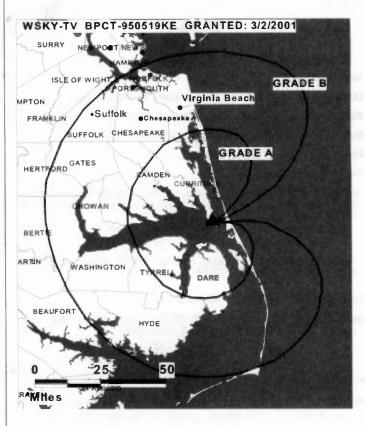
Ed Marlowe, Program Director.

City of License: Manteo. Station DMA: Norfolk-Portsmouth-Newport News, VA.

Rank: 41.

Television & Cable Factbook: ONLINE

For information, call 800-771-9202 www.factbookonline.com



© 2005 Warren Communications News

Circulation © 2004 Nielsen. Coverage based on Nielsen study

GrandTotal	Cable	Non-cable	Total
	TV Households	TV Households	TV Households
Estimated Station Totals * Average Weekly Circulation (2004) Average Daily Circulation (2004)	505,180 68,743	18,250 2,036	523,430 70,779 14,355

Station DMA Total	Cable	Non-cable	Total
Estimated Station Totals * Average Weekly Circulation (2004) Average Daily Circulation (2004)	502,180 67,993	15,940 1,856	518,120 69,849 14,121

Other DMA Total	Cable TV Households	Non-cable TV Households	Total TV Households
Estimated Station Totals * Average Weekly Circulation (2004) Average Daily Circulation (2004)	3,000 750	2,310 180	5,310 930 234

^{*}Estimated station totals are sums of the Nielsen TV and Cable TV household estimates for each county in which the station registers viewing of more than 5% as per the Nielsen Survey Methods.

WFXI Ch. 8

(Operates satellite WYDO, Greenville)

Network Service: FOX.

Licensee: GOCOM License LLC, 7621 Little Ave., Suite 506, Charlotte, NC 28226.

Studio: 5441 Hwy. 70 E, Morehead City, NC 28557. Mailing Address: Box 2069, Morehead City, NC 28557.

Phone: 252-240-0888; 800-849-3699. Fax: 252-240-2028

E-mail: program@fox8fox14.com Web Site: http://www.fox8fox14.com

Technical Facilities: Channel No. 8 (180-186 MHz). Authorized power: 316-kw visual, 31.6-kw aural. Antenna: 817-ft above av. terrain, 810-ft. above ground, 817-ft.

above sea level.

Latitude Longitude 769

301

Transmitter: Open Grounds Farm, approx. 5.5-mi. NW of Stacy.

Digital Facilities: Channel No. 24 (530-536 MHz). Power: 1000-kw max. visual. Antenna: 709-ft above av. terrain, 705-ft. above ground.

Latitude Longitude 76°

30

53'

23'

FCC Digital File Number: BPCDT-19991029AFA. Granted: February 22, 2001.

Note: Latitude and longitude coordinates shown are based on the North American Datum of 1927 (NAD 27) as currently required by the Mass Media Bureau of the FCC.

Multichannel TV Sound: Stereo only

Satellite Earth Station: Transmitter Harris; Comtech, 5-meter KC-band; Agile Omni receivers.

Ownership: GOCOM Holdings LLC (Group Owner).

Began Operation: November 6, 1989. Merger of GOCOM Communications LLC with Grapevine Communications Inc. to form present owner approved by FCC November 1, 1999.

Represented (sales): Millennium Sales & Marketing.

Represented (legal): Cohn & Marks.

Represented (engineering): Lawrence Behr Associates Inc.

Personnel:

Don Fisher, General Manager.

Lisa Leonard, Sales Director.

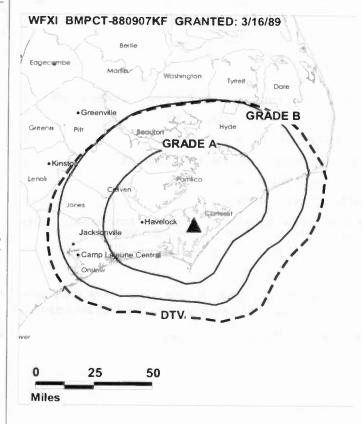
Jennifer Hagan, National Sales Manager.

Ed Schmidt, Chief Engineer.

Cindy Zepeda, Business Manager.

Linda Murphy, Program Manager,

Walt Young, Promotion Director.



© 2005 Warren Communications News

Scott Foley, Production Manager.

Ron Taintor, Creative Services Director.

Lisa Reed, Traffic Manager.

Rates: On request.

City of License: Morehead City. Station DMA: Greenville-New Bern-Washington, NC.

Rank: 105.

Circulation © 2004 Nielsen, Coverage based on Nielsen study

GrandTotal	Cable	Non-cable	Total
	TV Households	TV Households	TV Households
Estimated Station Totals * Average Weekly Circulation (2004) Average Daily Circulation (2004)	99,630 47,011	35,710 9,660	135,340 56,671 21,129

Station DMA Total	Cable	Non-cable	Total
	TV Households	TV Households	TV Households
Estimated Statlon Totals * Average Weekly Circulation (2004) Average Daily Circulation (2004)	99,630 47,011	35,710 9,660	135,340 56,671 21,129

^{*}Estimated station totals are sums of the Nielsen TV and Cable TV household estimates for each county in which the station registers viewing of more than 5% as per the Nielsen Survey Methods.

North Carolina - Morehead City

WFXI-D

Network Service: FOX.

Grantee: GOCOM License LLC, 7621 Little Ave., Suite 506, Charlotte, NC 28266.

Studio: 5441 Hwy. 70 E, Morehead City, NC 28557.

Mailing Address: Box 2069, Morehead City, NC 28557.

Phone: 252-240-0888: 800-849-3699. Fax: 252-240-2028.

E-mall: program@fox8fox14.com

Web Site: http://www.fox8fox14.com

Technical Facilities: Channel No. 24 (530-536 MHz). Authorized power: 1000-kw max. visual. Antenna: 709-ft above av. terrain, 705-ft. above ground.

76°

Antenna. 705-it e

Longitude

1

531

01

Note: Latitude and longitude coordinates shown are based on the North American Datum of 1927 (NAD 27) as currently required by the Mass Media Bureau of the FCC.

Ownership: GOCOM Holdings LLC (Group Owner).

Began Operation: Station operating; no on-alr date

Represented (sales): Millennium Sales & Marketing.

Personnel:

Don Fisher, General Manager.

Lisa Leonard, Sales Director.

Jennifer Hagan, National Sales Manager.

Ed Schmidt, Chief Engineer.

Cindy Zepeda, Business Manager.

Linda Murphy, Program Manager.

Walt Young, Promotion Director.

Scott Foley, Production Manager.

Ron Taintor, Creative Services Director.

Lisa Reed, Traffic Manager.

City of License: Morehead City. Station DMA: Greenville-New Bern-Washington, NC.

Rank: 105.

North Carolina - New Bern-Greenville-Washington

WCTI-DT Ch. 48

Network Service: ABC.

Licensee: Newport License Holdings Inc., 8802 Shannon Way, Wichita, KS 67206.

Studio: 225 Glenburnie Dr., New Bern, NC 28561.

Mailing Address: Box 12325, New Bern, NC 28561.

Phone: 252-638-1212. Fax: 252-637-4141.

E-mail: frontdesk@wcti12.com
Web Site: http://www.wcti12.com

Technical Facilities: Channel No. 48 (674-680 MHz). Authorized power: 161-kw max.

visual. Antenna: 1778-ft above av. terrain, 1775-ft. above ground.

Latitude 35° 06' 15" Longitude 77° 20' 12"

Note: Latitude and longitude coordinates shown are based on the North American Datum of 1927 (NAD 27) as currently required by the Mass Media Bureau of the FCC.

Ownership: Newport License Holdings Inc.

Began Operation: March 1, 2001. Standard Definition.

Represented (legal): Hogan & Hartson LLP.

Represented (sales): Continental Television Sales.

Personnel:

Clay Milstead, Vice President & General Manager.

Bill Poole, General Sales Manager.

Jim Woltjen, National Sales Manager.

Ingrid Johansen, News Director.

Ken Hughes, Chief Engineer.

Theresa Mueller, Business Manager.

Carolyn Stevens, Program Director.

Dan Flaxer, Promotion Director.

Erik Hardtle, Production & Web Operations Director.

Nancy Hughes, Traffic Manager.

City of License: New Bern. Station DMA: Greenville-New Bern-Washington, NC.

Rank: 105.

North Carolina - New Bern-Greenville-Washington

WCTI-TV Ch. 12

Network Service: ABC.

Licensee: Newport License Holdings Inc., 8802 Shannon Way, Wichita, KS 67206.

Studio: 225 Glenbumie Dr., New Bem, NC 28561.

Mailing Address: Box 12325, New Bem, NC 28561

Phone: 252-638-1212. Fax: 252-637-4141.

E-mail: frontdesk@wcti12.com

Web Site: http://www.wcti12.com

Technical Facilities: Channel No. 12 (204-210 MHz). Authorized power: 316-kw visual, 31.6-kw aural. Antenna: 1940-ft above av. terrain, 1999-ft. above ground, 2040 ft above as level

2049-ft. above sea level.

Latitude 35° 06' 15" Longitude 77° 20' 12"

Transmitter: State Hwy. 41, N of Trenton.

FCC Digital File Number: BPCDT-19990910AAO. (pending).

Note: Latitude and longitude coordinates shown are based on the North American Datum of 1927 (NAD 27) as currently required by the Mass Media Bureau of the FCC.

Satellite Earth Station: Transmitter Harris; ADM, 6.1-meter; Avcom receivers.

News Service: AP.

Ownership: Newport License Holdings Inc. (Group Owner).

Began Operation: September 7, 1963. Sale to present owner by Lamco Communications Inc. approved by FCC April 29, 2004. Sale to Lamco Communications Inc. by Diversified Communications approved by FCC August 2, 1993. Sale to Diversified by Heritage Broadcasting approved by FCC February 24, 1986. Sale to Heritage by Malrite Communications Group approved by FCC June 7, 1983. Sale to Malrite by Continental TV approved by FCC October 14, 1976. Sale to Continental TV by Piedmont TV Corp. (Nathan Frank & Thomsland Inc.) approved by FCC April 15, 1969.

Represented (sales): Continental Television Sales.

Represented (legal): Hogan & Hartson LLP.

Personnel:

Clay Milstead, Vice President & General Manager.

Bill Poole, General Sales Manager.

Jim Woltjen, National Sales Manager.

Ingrid Johansen, News Director.

Ken Hughes, Chief Engineer.

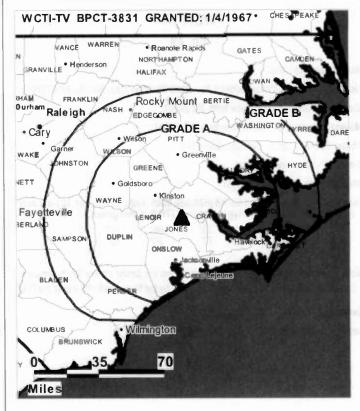
Theresa Mueller, Business Manager.

Carolyn Stevens, Program Director.

Dan Flaxer, Promotion Director.

Erik Hardtle, Production & Web Operations Director.

Nancy Hughes, Traffic Manager.



© 2005 Warren Communications News

Highest 30 Sec. Rate: \$1500.

City of License: New Bern. Station DMA: Greenville-New Bern-Washington, NC.

Rank: 105

GrandTotal

Circulation © 2004 Nielsen. Coverage based on Nielsen study.

	I V Mousenoias	i v mousenoids	I A Monsenoinz
Estimated Station Totals * Average Weekly Circulation (2004) Average Daily Circulation (2004)	194,330 111,235	145,300 49,857	339,630 161,092 75,947
Station DMA Total	Cable TV Households	Non-cable TV Households	Total TV Households
Estimated Station Totals * Average Weekly Circulation (2004) Average Daily Circulation (2004)	164,970 107,786	85,300 44,086	250,270 151,872 74,202
Other DMA Total	Cable TV Households	Non-cable TV Households	Total TV Households
Estimated Station Totals * Average Weekly Circulation (2004) Average Daily Circulation (2004)	29,360 3,449	60,000 5,771	89,360 9,220 1,745

Cable

Non-cable

Total

^{*}Estimated station totals are sums of the Nielsen TV and Cable TV household estimates for each county in which the station registers viewing of more than 5% as per the Nielsen Survey Methods.

WLFL Ch. 22

Network Service: WBN.

Licensee: WLFL Licensee LLC, 10706 Beaver Dam Rd., Cockeysville, MD 21030.

Studio: 3012 Highwoods Blvd., Suite 101, Raleigh, NC 27604.

Mailing Address: 3012 Highwoods Blvd., Suite 101, Raleigh, NC 27604,

Phone: 919-872-9535. Fax: 919-878-3877.

E-mail: ndavis@wlfl.sbgnet.com Web Site: http://www.wlfl22.com

Technical Facilities: Channel No. 22 (518-524 MHz), Authorized power: 5000-kw max. visual, 500-kw aural. Antenna: 1675-ft above av. terrain, 1545-ft. above

ground, 2015-ft. above sea level.

Latitude Longitude

Transmitter: 1700-ft. W of intersection of Hwys. 1379 & 1010, 1.5-mi. SE of Apex.

Digital Facilities: Channel No. 57 (728-734 MHz). Power: 1000-kw max. visual. Antenna: 2001-ft above av. terrain, 1903-ft. above ground, 2264-ft. above sea level.

> Latitude Longitude

FCC Digital File Number: BMPCDT-19991021AAO. Granted: February 01, 2001.

Note: Latitude and longitude coordinates shown are based on the North American Datum of 1927 (NAD 27) as currently required by the Mass Media Bureau of the FCC.

Multichannel TV Sound: Stereo only.

Satellite Earth Station: AFC, 3-meter Ku-band; Microdyne, M/A-Com, Gardiner

LMA: Local marketing agreement with WRDC (U), Raleigh-Durham.

Ownership: Sinclair Broadcast Group Inc. (Group Owner)

Began Operation: December 18, 1981. Sale to S & F Communications by N. Grant Cotton, et al., approved by FCC December 21, 1984 but not consummated (Television Digest, Vol. 24:39). Sale to TVX Broadcast Group by Family TV Corp. approved by FCC February 10, 1986 (Vol. 25:50; 26:17). Sale to Paramount Group approved by FCC in 1989 (Vol. 29:38). Sale to present owner by Paramount Group approved by FCC November 22, 1994 (Vol. 34:33, 43).

Represented (sales): Millennium Sales & Marketing.

Represented (legal): Shaw Pittman

Personnel:

Neal Davis, General Manager & General Sales Manager.

T. J. Dula, Local Sales Manager.

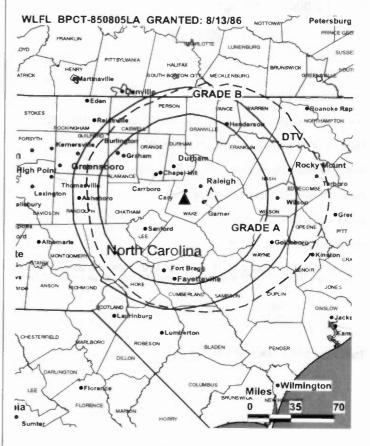
Gary Todd, Chief Engineer

Richard Bellamy, Business Manager.

Scott Bradsher, Program Director.

Kim Rivenbark, Promotion Manager.

Valerie Venable, Production Director.



© 2005 Warren Communications News

Sandy Rudd, Traffic Manager.

Rates: On request.

City of License: Raleigh. Station DMA: Raleigh-Durham (Fayetteville), NC. Rank: 29.

Circulation @ 2004 Nielsen. Coverage based on Nielsen study.

GrandTotal	Cable	Non-cable	Total
	TV Households	TV Households	TV Households
Estimated Station Totals * Average Weekly Circulation (2004) Average Daily Circulation (2004)	593,610 227,955	444,860 139,636	1,038,470 367,591 128,233
Station DMA Total	Cable	Non-cable	Total
	TV Households	TV Households	TV Households
Estimated Station Totals * Average Weekly Circulation (2004) Average Dally Circulation (2004)	587,310 226,568	360,440 134,474	947,750 361,042 126,330
Other DMA Total	Cable	Non-cable	Total
	TV Households	TV Households	TV Households
Estimated Station Totals * Average Weekly Circulation (2004) Average Daily Circulation (2004)	6,300 1,387	84,420 5,162	90,720 6,549 1,903

^{*}Estimated station totals are sums of the Nielsen TV and Cable TV household estimates for each county in which the station registers viewing of more than 5% as per the Nielsen Survey Methods.

WLFL-DT

Ch. 57

Network Service: WBN.

Grantee: WLFL Licensee Inc., 10706 Beaver Dam Rd., Cockeysville, MD 21030

Studio: 3012 Highwoods Blvd., Suite 101, Raleigh, NC 27604.

Mailing Address: 3012 Highwoods Blvd., Suite 101, Raleigh, NC 27604.

Phone: 919-872-9535. Fax: 919-878-3877.

E-mall: ndavis@wlfl.sbgnet.com

Web Site: http://www.wlfl22.com

Technical Facilities: Channel No. 57 (728-734 MHz). Authorized power: 1000-kw max. visual. Antenna: 2001-ft above av. terrain, 1903-ft. above ground, 2264-ft.

above sea level.

Latitude Longitude 35°

40'

28"

Transmitter: 0.25-mi. SW of US Rte. 70, 1.74-mi. SE of Aubum.

Note: Latitude and longitude coordinates shown are based on the North American Datum of 1927 (NAD 27) as currently required by the Mass Media Bureau of the FCC.

Ownership: Sinclair Broadcast Group Inc. (Group Owner).

Began Operation: November 1, 2002. Standard Definition. Operating under Special Temporary Authority at 9.2 kw max.

Represented (sales): Millennium Sales & Marketing.

Personnel:

Neal Davis, General Manager & General Sales Manager

T. J. Dula, Local Sales Manager.

Gary Todd, Chief Engineer.

Richard Bellamy, Business Manager.

Scott Bradsher, Program Director.

Kim Rivenbark, Promotlon Manager.

Valerie Venable, Production Director.

Sandy Rudd, Traffic Manager.

City of License: Raleigh. Station DMA: Raleigh-Durham (Fayetteville), NC. Rank: 29.

WRAZ Ch. 50

Network Service: FOX.

Licensee: WRAZ-TV Inc., Box 12000, Raleigh, NC 27605-2000.

Studio: 2619 Western Blvd., Raleigh, NC 27606.

Mailing Address: Box 30050, Durham, NC 27702.

Phone: 919-595-5050. Fax: 919-595-5028.

E-mail: jgamble@wraz.com Web Site: http://www.fox50.com

Technical Facilities: Channel No. 50 (686-692 MHz). Authorized power: 5000-kw max. visual, 500-kw aural. Antenna: 1798-ft above av. terrain, 1736-ft. above

ground, 2057-ft. above sea level.

Latitude 35° 40' 35" Longitude 78° 32' 09"

Transmitter: 1.6-mi. ESE of Aubum.

Digital Facilities: Channel No. 49 (680-686 MHz). Power: 1000-kw max. visual. Antenna: 2018-ft above av. terrain, 1916-ft. above ground, 2276-ft. above sea level.

Latitude 35° 40' 29 Longitude 78° 31' 40

FCC Digital File Number: BMPCDT-990713KJ. Granted: August 27, 2004.

Note: Latitude and longitude coordinates shown are based on the North American Datum of 1927 (NAD 27) as currently required by the Mass Media Bureau of the FCC.

Ownership: Capitol Broadcasting Co. Inc. (Group Owner)

Began Operation: September 7, 1995. Sale Carolina Broadcasting System Inc. by Tar Heel Broadcasting approved by FCC June 28, 1996. Sale to present owner by Carolina Broadcasting System Inc. approved by FCC March 29, 2000.

Personnel:

Tommy Schenck, General Manager.

James F. Goodmon, President & Chief Executive Officer.

Kevin Kolber, Promotions Director.

Gerald Belton, Research Director.

Kris Trautner, Traffic Manager.

Evelyn Booker, General Sales Manager.

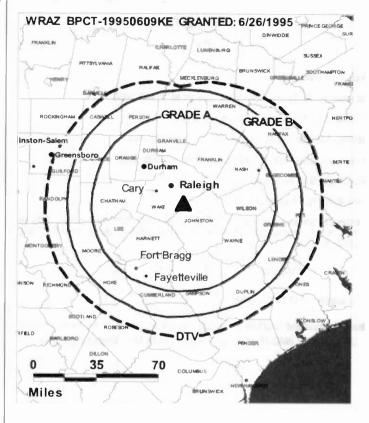
John Harris, News Director.

Jim Gamble, Chief Engineer.

Joanne Stanley, Program Director.

Highest 30 Sec. Rate: \$4000.

City of License: Raleigh. Station DMA: Raleigh-Durham (Fayetteville), NC. Rank: 29.



© 2005 Warren Communications News

Circulation © 2004 Nielsen. Coverage based on Nielsen study

GrandTotal	Cable	Non-cable	Total
	TV Households	TV Households	TV Households
Estimated Station Totals * Average Weekly Circulation (2004) Average Daily Circulation (2004)	597,970 305,949	390,580 167,192	988,550 473,141 169,423

Station DMA Total	Cable	Non-cable	Total
	TV Households	TV Households	TV Households
Estimated Station Totals * Average Weekly Circulation (2004) Average Daily Circulation (2004)	587,310 304,064	360,440 164,169	947,750 468,233 167,918

Other DMA Total	Cable	Non-cable	Total
	TV Households	TV Households	TV Households
Estimated Station Totals * Average Weekly Circulation (2004) Average Daily Circulation (2004)	10,660 1,885	30,140 3,023	40,800 4,908 1,505

^{*}Estimated station totals are sums of the Nielsen TV and Cable TV household estimates for each county in which the station registers viewing of more than 5% as per the Nielsen Survey Methods.

North Carolina — Raleigh

WRAZ-DT

Ch. 49

Network Service: FOX.

Grantee: WRAZ-TV Inc., Box 12000, Raleigh, NC 27605-2000.

Studio: 2619 Western Blvd, Raleigh, NC 27606.

Mailing Address: 512 S. Mangum St., Durham, NC 27704. Phone: 919-595-5050; 919-821-8771. Fax: 919-595-5028.

E-mail: jgamble@wraz.com Web Site: http://www.wraz.com

Technical Facilities: Channel No. 49 (680-686 MHz). Authorized power: 1000-kw max. visual. Antenna: 2018-ft above av. terrain, 1916-ft. above ground, 2276-ft. above sea level.

40 29" Latitude 40" Longitude 78° 31'

Transmitter: 5033 TV Tower Rd.

Note: Latitude and longitude coordinates shown are based on the North American Datum of 1927 (NAD 27) as currently required by the Mass Media Bureau of the FCC.

Ownership: Capitol Broadcasting Co. Inc. (Group Owner).

Began Operation: May 1, 2000. High Definition. Operating under Special Temporary Authority at 200-kw max. visual.

Represented (legal): Tiemey & Swift.

Represented (engineering): Cohen, Dippell & Everist PC.

Personnel:

Tommy Schenck, General Manager.

James Goodmon, President & Chief Executive Officer.

Kevin Kolber, Promotion Director.

Gerald Belton, Research Director.

Kris Trautner, Traffic Manager.

Evelyn Booker, General Sales Manager.

John Harris, News Director.

Jimmy Gamble, Chief Engieer.

Joanne Stanley, Program Director.

City of License: Raleigh. Station DMA: Raleigh-Durham (Fayetteville), NC. Rank: 29.

WRAL-DT Ch. 53

Network Service: CBS.

Grantee: Capitol Broadcasting Co. Inc., Box 12000, Raleigh, NC 27605.

Studio: 2619 Westem Blvd., Raleigh, NC 27606.

Mailing Address: Box 12000, Raleigh, NC 27605.

Phone: 919-821-8555. Fax: 919-821-8554.

E-mail: jhefner@wral.com Web Site: http://www.wral.com

Technical Facilities: Channel No. 53 (704-710 MHz), Authorized power: 1000-kw max. visual. Antenna: 2064-ft above av. terrain, 1915-ft, above ground, 2326-ft.

40

31

29"

40"

above sea level.

Latitude 35° Longitude 78°

Transmitter: 5033 TV Tower Rd., Garner.

Note: Latitude and longitude coordinates shown are based on the North American Datum of 1927 (NAD 27) as currently required by the Mass Media Bureau of the FCC.

Multichannel TV Sound: Stereo only.

Ownership: Capitol Broadcasting Co. Inc. (Group Owner).

Began Operation: April 16, 2000. High Definition.

Represented (sales): TeleRep Inc.
Represented (legal): Holland & Knight.

Represented (engineering): Cohen, Dippell & Everist PC.

Personnel:

James Hefner, General Manager.

James F. Goodman, President & Chef Executive Officer.

Cindy Sink, Creative Services Director.

David Gill, General Services Manager.

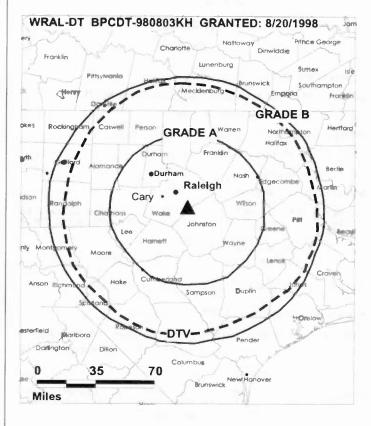
Loretta Harper-Arnold, Community Affairs Director.

James Farmer, Operations Manager.

Quinn Koontz, Sales Director.

David Lyles, National Sales Manager.

Chuck DeCourt, Station Manager.



© 2005 Warren Communications News

Dabbie Strange, Assistant Creative Services Manager.

Laura Stillman, Local Sales Manager.

John Harris, News Director.

Peter Sockett, Chief Engineer.

Leah Chauncey, Business Manager.

Jimmy Goodmon, Special Programming Director.

Rates: On request.

City of License: Raleigh. Station DMA: Raleigh-Durham (Fayetteville), NC. Rank: 29.

WRAL-TV Ch. 5

Network Service: CBS.

Licensee: Capitol Broadcasting Co. Inc., Box 12000, Raleigh, NC 27605.

Studio: 2619 Western Blvd., Raleigh, NC 27606.

Mailing Address: Box 12000, Raleigh, NC 27605.

Phone: 919-821-8555. Fax: 919-821-8554.

E-mail: jhefner@wral.com
Web Site: http://www.wral.com

Technical Facilities: Channel No. 5 (76-82 MHz). Authorized power: 100-kw visual, 10-kw aural. Antenna: 1981-ft above av. terrain, 1965-ft. above ground, 2280-ft.

above sea level.

Latitude Longitude 35° 78° 40' 32' 35"

Transmitter: 1.6-mi. SE of Aubum.

FCC Digital File Number: BMPCDT-990513KG. (pending).

Note: Latitude and longitude coordinates shown are based on the North American Datum of 1927 (NAD 27) as currently required by the Mass Media Bureau of the FCC.

Multichannel TV Sound: Stereo only.

Satellite Earth Stations: Transmitter Harris; Scientific-Atlanta, 4.5-meter C-band; Harris, 6.1-meter Ku-band; Scientific-Atlanta, 7-meter C-band; Scientific-Atlanta, 10-meter C-band; Scientific-Atlanta, Harris receivers.

FM Affiliate: WRAL-FM, 100-kw, 101.5 MHz (No. 268), 1840-ft.

SNG Mobile Dish: Wolfcoach, RSI, 2.4-meter Ku-band.

News Services: UPI, Conus, CNN Newsource, AP.

Ownership: Capitol Broadcasting Co. Inc. (Group Owner).

Began Operation: December 15, 1956.
Represented (sales): TeleRep Inc.

Represented (legal): Fletcher, Heald & Hildreth PLC.

Personnel:

James Hefner, General Manager.

James F. Goodmon, President & Chief Executive Officer.

Cindy Sink, Creative Services Director.

David Gill, General Services Manager.

Loretta Harper-Arnold, Community Affairs Director.

James Farmer, Operations Manager.

Quinn Koontz, Sales Director.

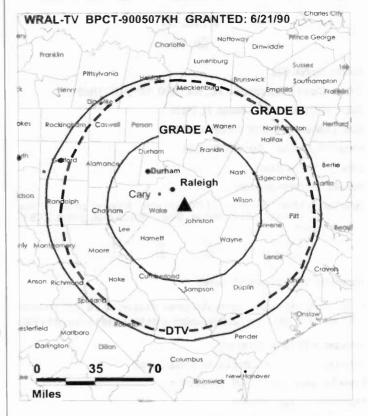
Dave Lyles, National Sales Manager.

Chuck DeCourt, Sales Manager.

Debbie Strange, Assistant Sales Manager.

Laura Stillman, Local Sales Manager.

John Harris, News Director.



© 2005 Warren Communications News

Peter Sockett, Chief Engineer.

Craig Turner, Engineer.

Leah Chauncey, Business Manager.

Jimmy Goodmon, Special Programming Director.

Rates: On request.

City of License: Raleigh. Station DMA: Raleigh-Durham (Fayetteville), NC. Rank: 29.

Circulation © 2004 Nielsen. Coverage based on Nielsen study

GrandTotal	Cable	Non-cable	Total
	TV Households	TV Households	TV Households
Estimated Station Totals * Average Weekly Circulation (2004) Average Daily Circulation (2004)	760,960 485,637	533,880 270,043	1,294,840 755,680 407,967
Station DMA Total	Cable	Non-cable	Total
	TV Households	TV Households	TV Households
Estimated Station Totals * Average Weekly Circulation (2004) Average Daily Circulation (2004)	587,310 423,966	360,440 244,968	947,750 668,934 372,660
Other OMA Total	Cable	Non-cable	Total
	TV Households	TV Households	TV Households
Estimated Station Totals * Average Weekly Circulation (2004) Average Daily Circulation (2004)	173,650 61,671	173,440 25,075	347,090 86,746 35,307

^{*}Estimated station totals are sums of the Nielsen TV and Cable TV household estimates for each county in which the station registers viewing of more than 5% as per the Nielsen Survey Methods.

WTVD-DT Ch. 52

Network Service: ABC.

Licensee: ABC inc., 77 W. 66th St., 16th Floor, New York, NY 10023.

Studio: 411 Liberty St., Durham, NC 27702.

Mailing Address: 411 Liberty St., Durham, NC 27701.

Phone: 919-683-1111. Fax: 919-682-7476.

E-mail: tim.dalwran@abc.com

Web Site: http://www.abc11tv.com

Technical Facilities: Channel No. 52 (698-704 MHz). Authorized power: 1000-kw max. visual. Antenna: 1965-ft above av. terrain, 1913-ft. above ground, 319-ft.

above sea level.

Latitude Longitude 35° 78° 40'

05"

59

Transmitter: Near Hwy. 70, 4-mi. NW of Clayton.

Note: Latitude and longitude coordinates shown are based on the North American Datum of 1927 (NAD 27) as currently required by the Mass Media Bureau of the FCC.

Ownership: Disney Enterprises Inc. (Group Owner).

Began Operation: October 30, 1999. Standard and High Definition.

Personnel:

Bernie Prazenica, President, General Manager.

Tim D. Alwran, General Sales Manager.

Robert Flinn, Promotion Director.

Darryl Furges, Production Supervisor.


Barbara Bullock, Traffic Manager.

Jeff Cross, Executive Secretary.

Andy Lashbrooke, Local Sales Manager.

Rob Elmore, News Director.

Ed O'Connor, Business Manager.



© 2005 Warren Communications News

Curtis Meredith, Chief Engineer.

Angela Jaramillo, Program Director.

Rates: On request.

City of License: Durham. Station DMA: Raleigh-Durham (Fayetteville), NC, Rank: 29.

WRPX

Ch. 47

(Operates satellite WFPX, Fayetteville)

Network Service: PAX

Licensee: Paxson Raleigh License Inc., 601 Clearwater Park Rd., West Palm Beach, FL 33401.

Studio: 1205 Front St., Raleigh, NC 27609.

Mailing Address: 1205 Front St., Raleigh, NC 27609.

Phone: 919-821-4736. Fax: 919-821-4735.

E-mail: jshannon@nbc.com Web Site: http://www.paxtv.com

Technical Facilities: Channel No. 47 (668-674 MHz). Authorized power: 12.3-kw max. visual. Antenna: 318-ft above av. terrain, 331-ft. above ground, 482-ft. above sea level.

Latitude 35° 57' 03 Longitude 77° 55' 3

Holds CP for change to 5000-kw max. visual, 1717-ft above av. terrain, 1680-ft. above ground, 2019-ft. above sea level; lat. 36° 06'13", long. 78° 11'27", transmitter to 6.1-mi. E of Lewisburg & 1.7-mi. N of State Rte. 56. BMPCT-960716KM.

Transmitter: State Rd. 1765, 401 Farm Rd., Nash County.

Digital Facilities: Channel No. 15 (476-482 MHz). Power: 180-kw max. visual. Antenna: 1161-ft above av. terrain, 1135-ft. above ground, 1460-ft. above sea level.

Latitude 36° 06' 11' Longitude 78° 11' 29'

FCC Digital File Number: BPCDT-990701KH. Granted: November 24, 2000.

Note: Latitude and longitude coordinates shown are based on the North American Datum of 1927 (NAD 27) as currently required by the Mass Media Bureau of the FCC.

Multichannel TV Sound: Stereo only.

Satellite Earth Stations: Transmitter ITS; Jerrold, 5-meter C-band; Jerrold, 6-meter C-band; Microdyne, 7-meter C-band; Microdyne, Jerrold receivers.

News Service: Capitol News.

Ownership: Paxson Communications Corp. (Group Owner).

Began Operation: July 5, 1989. Sale to present owner by DP Media Inc. approved by FCC February 25, 2000 (Television Digest, Vol. 39:48; 40:24). Sale to DP Media Inc. by Roberts Broadcasting Co. approved by FCC June 9, 1997. Sale to Roberts Broadcasting Co. by Family Broadcasting Enterprises approved by FCC September 19, 1995.

Represented (sales): American Media.

Represented (legal): Dow, Lohnes & Albertson PLLC.

Personnel:

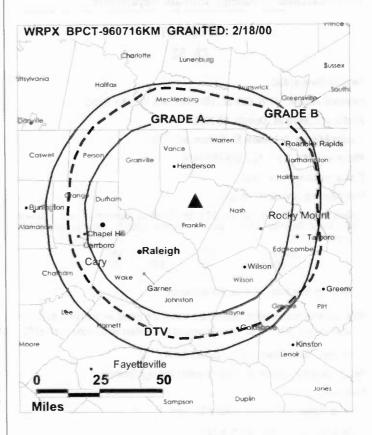
Jean Almand, Development Director.

Deborah Howard, Traffic Manager.

Stephen Appel, Regional Sales Manager.

John Shannon, Local Sales Manager.

Sam Garfield, Chief Engineer.



© 2005 Warren Communications News

Highest 30 Sec. Rate: \$56.

City of License: Rocky Mount. Station DMA: Raleigh-Durham (Fayetteville), NC.

Rank: 29.

Circulation © 2004 Nielsen. Coverage based on Nielsen study

GrandTotal	Cable TV Households	Non-cable TV Households	Total TV Households
Estimated Station Totals * Average Weekly Circulation (2004) Average Daily Circulation (2004)	426,270 44,681	234,150 27,899	660,420 72,580 18,752
	• • •		

(/			
Station OMA Total	Cable TV Households	Non-cable TV Households	Total TV Households
Estimated Station Totals * Average Weekly Circulation (2004) Average Daily Circulation (2004)	424,090 44,533	234,150 27,899	658,240 72,432 18,726

Other OMA Total	Cable	Non-cable	Total
	TV Households	TV Households	TV Households
Estimated Station Totals * Average Weekly Circulation (2004) Average Daily Circulation (2004)	2,180 148	0	2,180 148 26

^{*}Estimated station totals are sums of the Nielsen TV and Cable TV household estimates for each county in which the station registers viewing of more than 5% as per the Nielsen Survey Methods.

North Carolina — Rocky Mount

WRPX-DT Ch. 15

Network Service: PAX.

Licensee: Paxson Raleigh License Inc., 601 Clearwater Park Rd., West Palm Beach,

FL 33401.

Studio: 1205 Front St., Raleigh, NC 27609.

Mailing Address: 1205 Front St., Raleigh, NC 27609.

Phone: 919-821-4736. Fax: 919-821-4735.

E-mail: jshannon@nbc.com

Web Site: http://www.paxtv.com

Technical Facilities: Channel No. 15 (476-482 MHz). Authorized power: 180-kw max. visual. Antenna: 1161-ft above av. terrain, 1135-ft. above ground, 1460-ft. above

29"

sea level.

Latitude 36° Longitude 78°

Transmitter: Off Wester Farm Rte. 4, near Louisburg.

Note: Latitude and longitude coordinates shown are based on the North American Datum of 1927 (NAD 27) as currently required by the Mass Media Bureau of the FCC.

Ownership: Paxson Communications Corp. (Group Owner).

Began Operation: May 10, 2002. Standard Definition.

Represented (engineering): du Treil, Lundin & Rackley Inc.

Personnel:

Jean Almand, Development Director.

Debora Howard, Traffic Manager.

Stephen Appel, Regional Sales Manager.

John Shannon, Local Sales Manager.

Sam Garfield, Chief Engineer.

City of License: Rocky Mount. Station DMA: Raleigh-Durham (Fayetteville), NC.

Rank: 29.

North Carolina — Washington-Greenville

WITN-TV Ch. 7

Network Service: NBC

Licensee: Gray Television Licensee Inc., Box 468, Washington, NC 27889

Studios: Hwy. 17 E, Washington, NC 27889; 714 E. Greenville Blvd., Greenville, NC

Mailing Address: Box 468, Washington, NC 27889.

Phone: 252-946-3131: 252-355-7772. Fax: 252-946-0558.

E-mail: witn@witntv.com

Web Site: http://www.witntv.com

Technical Facilitles: Channel No. 7 (174-180 MHz), Authorized power: 316-kw visual, 31-kw aural, Antenna: 1950-ft above av. terrain, 2000-ft. above ground, 2028-ft. above sea level

211 55" Longitude

Transmitter: Hwy. 118, 2.5-ml. E of Grifton.

Digital Facilities: Channel No. 32 (578-584 MHz). Power: 795-kw max. visual, aural. Antenna: 1949-ft above av. terrain, 1959-ft. above ground, 1987-ft. above sea level.

> Latitude Longitude

211

Note: Latitude and longitude coordinates shown are based on the North American Datum of 1927 (NAD 27) as currently required by the Mass Media Bureau of the FCC.

Multichannel TV Sound: Stereo only.

Satellite Earth Stations: Harris, 6-meter; Scientific-Atlanta, 7-meter; Harris, 3meter: Harris receivers.

News Services: NBC News Channel, CNN Newsource, AP.

Ownership: Gray Television Inc. (Group Owner).

Began Operation: September 28, 1955. Sale to AFLAC Inc. by W. R. Roberson Jr., et al., approved by FCC June 26, 1985 (Television Digest, Vol. 25:8). Sale to Raycom Media-U.S. Inc. by AFLAC Inc. approved by FCC March 21, 1997. Sale to present owner by Raycom Media-U.S. Inc. approved by FCC July 28, 1997.

Represented (sales): Blair Television.

Represented (engineering): Du Treil, Lundin & Rackley Inc.

Represented (legal): Wiley, Rein & Fielding.

Personnel:

Michael D. Weeks, President & General Manager.

Joe Carrie, General & Local Sales Manager.

Meredith Cutler, National Sales Coordinator

Stephanie Shoop, News Director.

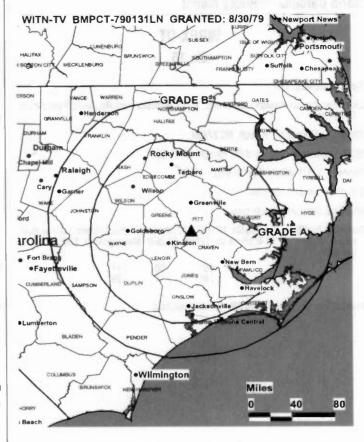
Al Manning, Chief Engineer.

Frances W. Williams, Business Manager.

Michael Riddle, Program & Promotion Director.

Tom Midvette, Production Manager.

Gwen Myers, Traffic Manager.



© 2005 Warren Communications News

Rates: On request.

City of License: Washington. Station DMA: Greenville-New Bern-Washington, NC.

Rank: 105.

Circulation © 2004 Nielsen. Coverage based on Nielsen study

Cable TV Households	Non-cable TV Households	Total TV Households
317,890 184,553	162,100 73,606	479,990 258,159 126,966
Cable TV Households	Non-cable TV Households	Total TV Households
167,490 123,267	90,420 54,702	257,910 177,969 95,553
Cable TV Households	Non-cable TV Households	Total TV Households
150,400 61,286	71,680 18,904	222,080 80,190 31,413
	TV Households 317,890 184,553 Cable TV Households 167,490 123,267 Cable TV Households 150,400	TV Households TV Households 317,890

^{*}Estimated station totals are sums of the Nielsen TV and Cable TV household estimates for each county in which the station registers viewing of more than 5% as per the Nielsen Survey Methods.

WECT

Network Service: NBC.

Licensee: Raycom America License Subsidiary LLC, 201 Monroe St., 20th Floor, RSA Tower, Montgomery, AL 36104.

Studio: 322 Shipyard Blvd., Wilmington, NC 28412.

Mailing Address: 322 Shipyard Blvd., Wilmington, NC 28412.

Phone: 910-791-8070; 910-791-6681 (news). Fax: 910-392-1509.

E-mail: jshlne@wect.com
Web Site: http://www.wect.com

Technical Facilities: Channel No. 6 (82-88 MHz). Authorized power: 100-kw visual, 20-kw aural. Antenna: 1930-ft above av. terrain, 2000-ft. above ground, 2055-ft.

above sea level.

Latitude 34° 34' 32" Longitude 78° 26' 13"

Transmitter: State Hwy. 53, 1.1-mi. SE of Singletary Lake, Colly Twp.

Digital Facilities: Channel No. 44 (650-656 MHz). Power: 575-kw max. visual, aural. Antenna: 919-ft above av. terraln, 927-ft. above ground, 963-ft. above sea level.

Latitude 34° 19' 16' Longitude 78° 13' 43'

FCC Digital File Number: BPCDT-19991025ADI. Granted: May 06, 2003.

Note: Latitude and longitude coordinates shown are based on the North American Datum of 1927 (NAD 27) as currently required by the Mass Media Bureau of the FCC.

Multichannel TV Sound: Stereo only

Satellite Earth Stations: Transmitter Harris; Harris, 3-meter; Prodelin, 5-meter; DH Satellite, 5-meter; Harris, 8-meter; Standard Communications receivers.

News Services: NBC News Channel, CNN Newsource, AP.

Ownership: Raycom Media Inc. (Group Owner).

Began Operation: April 9, 1954. Sale of 60% of stock to WNCT & James Jackson by Richard A. Dunlea & wife approved by FCC December 11, 1957 (Television Digest, Vol. 13:44, 50). Sale to News Press & Gazette Co. approved by FCC November 21, 1986. Sale to New Vision Television approved by FCC November 15, 1993. Sale to Ellis Communications approved by FCC February 10, 1995 (Vol. 34:48; 35:14). Sale to present owner by Ellis Communications approved by FCC July 26, 1996.

Represented (sales): Harrington, Righter & Parsons Inc.

Represented (engineering): Cohen, Dippell & Everist PC.

Personnel:

John Shine, Vice President & General Manager.

Karl Davis, General Sales Manager.

Beth Egan Young, Local Sales Manager.

Raeford Brown, News Director.

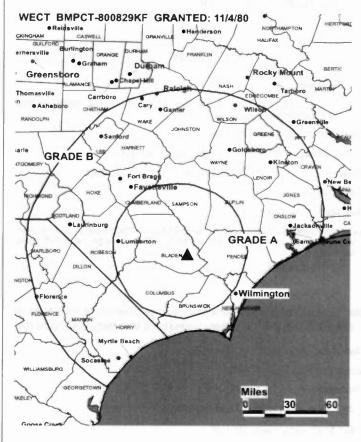
Dan Ullmer, Chief Engineer.

Cheryl Browder, Business Manager.

Eric Scott, Programming Coordinator.

Beth Hersman, Sales & Marketing Coordinator.

Davin Toma, Marketing Manager.



© 2005 Warren Communications News

Tom Cheatham, Production Director,

Donna Lanier, Traffic Manager.

Average Daily Circulation (2004)

Lola Reaves, Community Events Director.

Rates: On request.

GrandTotal

City of License: Wilmington. Station DMA: Wilmington, NC. Rank: 140.

Circulation © 2004 Nielsen. Coverage based on Nielsen study.

	TV Households	TV Households	TV Households
Estimated Station Totals * Average Weekly Circulation (2004) Average Daily Circulation (2004)	428,690 207,877	184,320 59,100	613,010 266,977 132,005
Station OMA Total	Cable TV Households	Non-cable TV Households	Total TV Households
Estimated Station Totals * Average Weekly Circulation (2004) Average Daily Circulation (2004)	114,570 92,635	44,490 29, 35 9	159,060 121,994 76,088
Other OMA Total	Cable TV Households	Non-cable TV Households	Total TV Households
Estimated Station Totals * Average Weekly Circulation (2004)	314,120 115,242	139,830	453,950 144 983

Cable

Non-cable

Total

55,917

^{*}Estimated station totals are sums of the Nielsen TV and Cable TV household estimates for each county in which the station registers viewing of more than 5% as per the Nielsen Survey Methods.

WECT-DT Ch. 44

Network Service: NBC

Grantee: Raycom America License Subsidiary LLC, 201 Monroe St., 20th Floor, RSA

Tower, Montgomery, AL 36104.

Studio: 322 Shipyard Blvd., Wilmington, NC 28412.

Mailing Address: 322 Shipyard Blvd., Wilmington, NC 28412.

Phone: 910-791-8070; 910-791-6681 (news). Fax: 910-392-1509

E-mail: jshine@wect.com Web Site: http://www.wect.com

Technical Facilities: Channel No. 44 (650-656 MHz). Authorized power: 575-kw max. visual, aural. Antenna: 919-ft above av. terrain, 927-ft. above ground, 963-ft. above

sea level.

Latitude Longitude

16"

Note: Latitude and longitude coordinates shown are based on the North American Datum of 1927 (NAD 27) as currently required by the Mass Media Bureau of the FCC.

Ownership: Raycom Media Inc. (Group Owner).

Began Operation: April 15, 2004.

Personnel:

John Shine, Vice President & General Manager.

Karl Davis, General Sales Manager.

Beth Egan Young, Local Sales Manager.

Raeford Brown, News Director,

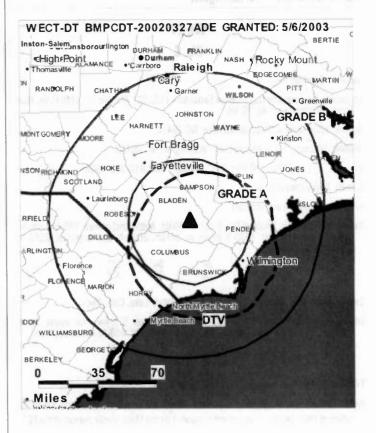
Dan Ullmer, Chief Engineer.

Cheryl Browder, Business Manager.

Eric Scott, Program Coordinator

Beth Hersmann, Sales & Marketing Coordinator

Davin Toma, Marketing Manager.



Tom Cheatham, Production Director.

Donna Lanier, Traffic Manager.

Lola Reaves, Community Director.

City of License: Wilmington. Station DMA: Wilmington, NC. Rank: 140.

North Carolina — Wilmington

WSFX-DT

Ch. 30

Network Service: FOX.

Grantee: Southeastern Media Holdings Inc., 3500 Colonnade Pkwy., Sulte 600,

Birmingham, AL 35243.

Studio: 322 Shipyard Blvd., Wilmington, NC 28412.

Mailing Address: 322 Shipyard Blvd., Wilmington, NC 28412.

Phone: 910-343-8826.

Web Site: http://www.wsfx.com

Technical Facilities: Channel No. 30 (566-572 MHz). Authorized power: 1000-kw

max. visual. Antenna: 1644-ft above av. terrain, 1631-ft. above ground.

Latitude Longitude 34° 78° 07' 11'

51" 16" Note: Latitude and longitude coordinates shown are based on the North American Datum of 1927 (NAD 27) as currently required by the Mass Media Bureau of the FCC.

Ownership: Community Newspaper Holdings Inc.

Began Operation: March 11, 2002. Standard Definition. Operating under Special

Temporary Authority at 5-kw max. visual.

Represented (sales): Millennium Sales & Marketing.

Represented (legal): Fletcher, Heald & Hildreth PLC.

Personnel:

Martin Layne, Chief Engineer.

Mary Southerland, Program Director.

Clara Dittmer, Business Manager.

Kimberly Herring, Trafflc Manager.

City of License: Wilmington. Station DMA: Wilmington, NC. Rank: 140.

WSFX-TV Ch. 26

Network Service: FOX.

Licensee: Southeastern Media Holdings Inc., 3500 Colonnade Pkwy., Suite 600, Birmingham, AL 35243.

Studio: 322 Shipyard Blvd., Wilmington, NC 28412.

Mailing Address: 322 Shipyard Blvd., Wilmington, NC 28412.

Phone: 910-343-8826.

Web Site: http://www.wsfx.com

Technical Facilities: Channel No. 26 (542-548 MHz). Authorized power: 2350-kw max. visual. Antenna: 1640-ft above av. terrain, 1631-ft. above ground, 1690-ft. above sea level.

Latitude 34° 07' 51' Longitude 78° 11' 16'

Transmitter: 5-ml. NNW of Bolivia on Lewis Swamp Rd.

Digital Facilities: Channel No. 30 (566-572 MHz). Power: 1000-kw max. visual. Antenna: 1644-ft above av. terrain, 1631-ft. above ground.

Latitude 34° 07' 51 Longitude 78° 11' 16

FCC Digital File Number: BPCDT-19991006AAT. Granted: January 11, 2001.

Note: Latitude and longitude coordinates shown are based on the North American Datum of 1927 (NAD 27) as currently required by the Mass Media Bureau of the FCC.

Satellite Earth Stations: Harris, 3.7-meter; Harris, 4.7-meter; Scientific-Atlanta, 6.2-meter; Microdyne, 7-meter; Scientific-Atlanta, M/A-Com, Harris receivers.

News Service: AP.

Ownership: Community Newspaper Holdings Inc. (Group Owner).

Began Operation: September 24, 1984. Sale to present owner by Wilmington Telecasters Inc. (Robinson Everett, Jacob Froelich Jr. & George Lyles Jr.) approved by FCC August 5, 2003.

Represented (sales): Millennium Sales & Marketing.

Represented (legal): Fletcher, Heald & Hildreth PLC.

Personnel:

Martin Layne, Chief Engineer.

Clara Dittmer, Business Manager.

Mary Southerland, Program Director.

Kimberly Herring, Traffic Manager.

Highest 30 Sec. Rate: \$800.

City of License: Wilmington, Station DMA: Wilmington, NC. Rank: 140.



© 2005 Warren Communications News

Circulation © 2004 Nielsen. Coverage based on Nielsen study

GrandTotal	Cable	Non-cable	Total
	TV Households	TV Households	TV Households
Estimated Station Totals * Average Weekly Circulation (2004) Average Dally Circulation (2004)	118,500 56,916	69,480 18,459	187,980 75,375 27,121

Station DMA Total	Cable	Non-cable	Total
	TV Households	TV Households	TV Households
Estimated Station Totals * Average Weekly Circulation (2004) Average Daily Circulation (2004)	114,570 56,523	44,490 15,738	159,060 72,261 26,272

Other DMA Total	Cable	Non-cable	Total
	TV Households	TV Households	TV Households
Estimated Station Totals * Average Weekly Circulation (2004) Average Daily Circulation (2004)	3,930 393	24,990 2,721	28,920 3,114 849

^{*}Estimated station totals are sums of the Nielsen TV and Cable TV household estimates for each county in which the station registers viewing of more than 5% as per the Nielsen Survey Methods.

WWAY

Ch. 3

Network Service: ABC.

Licensee: LibCo Inc., 639 Isbell Rd., Suite 390, Reno, NV 89509.

Studio: 615 N. Front St., Wilmington, NC 28401.

Mailing Address: Box 2068, Wilmington, NC 28402

Phone: 910-762-8581; 800-342-9929. Fax: 910-762-8367.

E-mail: Jsmith@wwaytv3.com
Web Site: http://www.wwaytv3.com

Technical Facilities: Channel No. 3 (60-66 MHz). Authorized power: 100-kw visual, 10-kw aural. Antenna: 1854-ft above av. terrain, 1844-ft. above ground, 1906-ft. above sea level.

Latitude 34° 007' 53" Longitude 78° 11' 17"

Digital Facilities: Channel No. 46 (662-668 MHz). Power: 800-kw max. visual. Antenna: 1936-ft above av. terrain, 1926-ft. above ground, 1988-ft. above sea level.

Latitude 34° 07' 53 Longitude 78° 11' 17

FCC Digital File Number: BPCDT-19991101AFK. Granted: February 21, 2003.

Note: Latitude and longitude coordinates shown are based on the North American Datum of 1927 (NAD 27) as currently required by the Mass Media Bureau of the FCC.

Satellite Earth Stations: RCA, 3.2-meter Ku-band; Andrew, 4.5-meter C-band; Scientific-Atlanta, 4.6-meter C-band; Andrew, 7.3-meter C-band; Scientific-Atlanta, M/A-Com, Avantek receivers.

News Service: AP.

Ownership: Cosmos Broadcasting Corp. (Group Owner).

Began Operation: October 30, 1964. Sale to present owner by Hillside Broadcasting of North Carolina Inc. approved by FCC December 18, 1998. Transfer by Hillside Broadcasting from Mario Beza to Kelso Investment Assoc. V LP approved by FCC June 20, 1997. Sale to Hillside Broadcasting of North Carolina Inc. by CLG Media approved by FCC March 30, 1995 (Television Digest, Vol. 34:41; 48). CLG Media of Wilmington Inc. (Chrysler Capital Corp.) assumed control from Sterling TV of Wilmington Inc. (Adams Communications) January 5, 1993. Sale to Adams TV approved by FCC July 11, 1988. Sale to Price Communications Corp. by Clay Communications approved by FCC June 23, 1987 (Vol. 27:21). Sale to Cape Fear Telecasting Inc. (William G. Broadfoot Jr., Charles B. Britt, Ferebee Sledge & Craig Wall) approved by FCC August 28, 1968. Note: Left air temporarily January 24, 1981 when plane collided with tower (Vol. 21:5).

Represented (sales): Continental Television Sales.

Represented (legal): Lowenthal, Landau, Fischer & Bring PC.

Personnel

James Smith, Vice President & General Manager.

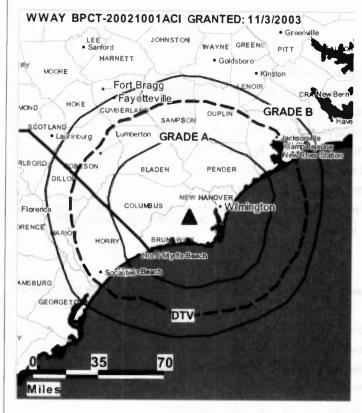
Mark Benter, General Sales Manager.

Monty Costes, Local Sales Manager.

Debbie Johnson, Regional & National Sales Manager.

Robb Atkinson, News Director.

Ken Lorton, Production Manager.



© 2005 Warren Communications News

Christian Adleburg, Operations & Production Director.

Tom Newylen, Chief Engineer.

Highest 30 Sec. Rate: \$900.

City of License: Wilmington. Station DMA: Wilmington, NC. Rank: 140.

Circulation © 2004 Nielsen. Coverage based on Nielsen study.

GrandTotal	Cable	Non-cable	Total
	TV Households	TV Households	TV Households
Estimated Station Totals * Average Weekly Circulation (2004) Average Daily Circulation (2004)	157,310 86,083	66,010 21,794	223,320 107,877 52,337

			0-100.
Station OMA Total	Cable TV Households	Non-cable TV Households	Total TV Households
Estimated Station Totals * Average Weekly Circulation (2004) Average Daily Circulation (2004)	114, 5 70 76,938	44,490 19,480	159,060 96,418 49, 52 9

Other OMA Total	Cable	Non-cable	Total
	TV Households	TV Households	TV Households
Estimated Station Totals * Average Weekly Circulation (2004) Average Daily Circulation (2004)	42,740 9,145	21,520 2,314	64,260 11,459 2,808

^{*}Estimated station totals are sums of the Nielsen TV and Cable TV household estimates for each county in which the station registers viewing of more than 5% as per the Nielsen Survey Methods.

WWAY-DT Ch. 46

Network Service: ABC.

Licensee: LibCo Inc., 639 Isbell Rd., Suite 390, Reno, NV 89509.

Studio: 615 N. Front St., Wilmington, NC 28401.

Mailing Address: Box 2068, Wilmington, NC 28402.

Phone: 910-762-8581. Fax: 910-762-8367.

E-mail: jsmith@wwaytv3.com

Web Site: http://www.wwaytv3.com

Technical Facilities: Channel No. 46 (662-668 MHz), Authorized power: 800-kw max. visual. Antenna: 1936-ft above av. terrain, 1926-ft. above ground, 1988-ft. above sea level.

Latitude Longitude 34°

07'

53"

Note: Latitude and longitude coordinates shown are based on the North American Datum of 1927 (NAD 27) as currently required by the Mass Media Bureau of the FCC.

Ownership: Cosmos Broadcasting Corp. (Group Owner).

Began Operation: Station operating; no on-air date Represented (sales): Continental Television Sales.

Personnel:

Mark Benter, Vice President & General Manager.

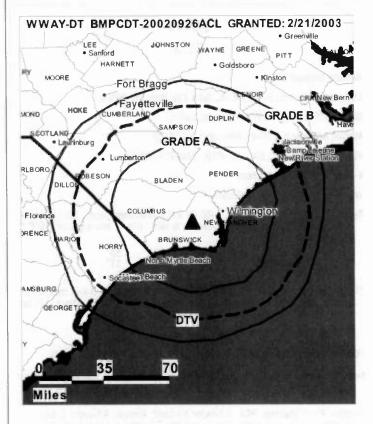
Robb Atkinson, General Sales Manager.

Christian Adelburg, Operations & Production Director.

Ken Lorton, Production Manager.

Tom Newylen, Chief Engineer.

Monty Costes, Local Sales Manager.



© 2005 Warren Communications News

Christian Adelberg, Promotion Manager.

City of License: Wilmington. Station DMA: Wilmington, NC. Rank: 140.

WRAY-DT Ch. 42

Network Service: IND.

Grantee: WRAY Inc., 312 Walnut St., Suite 2800, Cincinnati, OH 45202.

Studio: 4909 Expressway Dr, Suite E, Wilson, NC 27893. Mailing Address: Box 305429, Nashville, TN 37230.

Phone: 252-243-0584. Fax: 252-237-6290.

E-mail: englneer3042@bbnt.com

Technical Facilities: Channel No. 42 (638-644 MHz). Authorized power: 1000-kw max. visual. Antenna: 1709-ft above av. terrain, 1680-ft. above ground.

Latitude 49' Longitude 0081 50" Requests modification of CP for change to 873-kw max. visual, 1768-ft above av. terrain, 1739-ft. above ground, 1978-ft. above sea level; BMPCDT-20030327ADD.

Note: Latitude and longitude coordinates shown are based on the North American Datum of 1927 (NAD 27) as currently required by the Mass Media Bureau of the FCC.

Ownership: E. W. Scripps Co. (Group Owner).

Began Operation: Station operating under Special Temporary Authority; no on-air date

Represented (legal): Baker & Hostetler LLP.

Personnel:

Harold Rabinowitz, General Manager & Chief Engineer.

City of License: Wilson. Station DMA: Raleigh-Durham (Fayetteville), NC. Rank: 29.

WRAY-TV Ch. 30

Network Service: IND.

Licensee: WRAY Inc., 312 Walnut St., Suite 2800, Cincinnati, OH 45202.

Studio: 4909 Expressway Dr., Suite E, Wilson, NC 27893.

Mailing Address: Box 3583, Wilson, NC 27894.

Phone: 252-243-0584. Fax: 252-237-6290.

E-mail: engineer3042@bbnt.com

Technical Facilities: Channel No. 30 (566-572 MHz). Authorized power: 1820-kw max. visual. Antenna: 1768-ft above av. terrain, 1739-ft. above ground, 1982-ft. above sea level.

Latitude 35° 49' 53" Longitude 78° 08' 50"

Requests CP for change to 1800-kw max. visual; BPCT-20030327ADO.

Transmitter: Hwy. 1130, 0.5-mi. W of intersection with Hwy. 1106, near Middlesex.

Digital Facilities: Channel No. 42 (638-644 MHz). Power: 1000-kw max. visual. Antenna: 1709-ft above av. terrain, 1680-ft. above ground.

Latitude 35° 49' 53' Longitude 78° 008' 50'

FCC Digital File Number: BPCDT-19991101AFB, Granted: August 30, 2001.

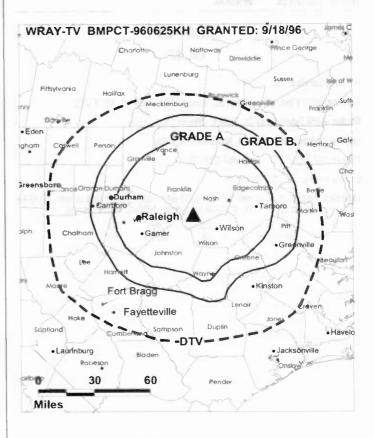
Note: Latitude and longitude coordinates shown are based on the North American Datum of 1927 (NAD 27) as currently required by the Mass Media Bureau of the FCC.

Ownership: E. W. Scripps Co. (Group Owner).

Began Operation: August 7, 1995. Sale to Global Broadcasting Systems Inc. by Wilson Telecasters approved by FCC October 22, 1997 (Television Digest, Vol. 36:34). Global Broadcasting Systems filed for Chapter 11 bankruptcy; transfer to S. James Coopersmith, Trustee approved by FCC July 30, 1997. Sale to Shop At Home Inc. by Coopersmith approved by FCC February 20, 1998. Shop At Home Inc. became Summit America Television Inc. after The E. W. Scripps Co. acquired 70% interest October 31, 2002. Transfer to present owner by Summit America Television Inc. approved by FCC February 27, 2004.

Represented (sales): Roslin TV Sales.

Represented (legal): Baker & Hostetler LLP.



© 2005 Warren Communications News

Personnel:

Harold Rabinowitz, General Manger & Chief Engineer.

Rates: On request.

City of License: Wilson. Station DMA: Raleigh-Durham (Fayetteville), NC. Rank: 29.

North Carolina - Winston-Salem-Greensboro-High Point

Ch. 29

Network Service: ABC.

Grantee: WXLV Licensee LLC, 10706 Beaver Dam Rd., Cockeysville, MD 21030.

Studio: 3500 Myer Lee Dr., Winston-Salem, NC 27101.

Mailing Address: 3500 Myer Lee Dr., Winston-Salem, NC 27101.

Phone: 336-722-4545. Fax: 336-723-8217.

E-mail: jpruitt@wxlv.sbgnet.com Web Site: http://www.abc45.com

Technical Facilities: Channel No. 29 (560-566 MHz). Authorized power: 1000-kw max. visual. Antenna: 1890-ft above av. terrain, 1873-ft. above ground.

Latitude Longitude 79°

52'

Note: Latitude and longitude coordinates shown are based on the North American Datum of 1927 (NAD 27) as currently required by the Mass Media Bureau of the FCC.

Ownership: Sinclair Broadcast Group Inc. (Group Owner).

Began Operation: April 1, 2002. Standard Definition. Operating under Special Temporary Authority at 750-kw max, visual.

Represented (sales): Millennium Sales & Marketing.

Personnel:

Beth Worsham, General Manager.

Dave Farshing, Sales Manger.

Zane Parnell, Chief Engineer.

Jeanette Pruitt, Program Director.

Belinda Reid, Accounting Manager.

Jay Paul, Production Manager.

John McDuffe, Traffic Manager.

City of License: Winston-Salem.

Station DMA: Greensboro-High Point-Winston Salem, NC. Rank: 48.

North Carolina — Winston-Salem-Greensboro-High Point

WXLV-TV Ch. 45

Network Service: ABC.

Licensee: WXLV Licensee LLC, 10706 Beaver Dam Rd., Cockeysville, MD 21030.

Studio: 3500 Myer Lee Dr., Winston-Salem, NC 27101.

Mailing Address: 3500 Myer Lee Dr., Winston-Salem, NC 27101.

Phone: 336-722-4545. Fax: 336-723-8217.

E-mail: |pruitt@wxlv.sbgnet.com Web Site: http://www.abc45.com

Technical Facilities: Channel No. 45 (656-662 MHz). Authorized power: 5000-kw vlsual. Antenna: 1959-ft above av. terrain, 738-ft. above ground, 3018-ft. above sea

level.

Latitude 36° 22' 37" Longitude 80° 22' 10"

Requests CP for change to 1900-ft above av. terrain, 1883-ft. above ground, 2621-ft above sea level; lat. 35° 52' 03", long. 79° 49' 26", BPCT-20000728AED.

Transmitter: End of County Rd. 1172, King.

FCC Digital File Number: BPCDT-19991101ACF. (pending).

Note: Latitude and longitude coordinates shown are based on the North American Datum of 1927 (NAD 27) as currently required by the Mass Media Bureau of the FCC.

Satellite Earth Stations: AFC, Ku-band; Vertex, 4.5-meter KC-band; Comtech, 5-meter C-band; Standard Aglie Omni, Scientific-Atlanta receivers.

LMA: Local marketing agreement with WUPN-TV (U), Greensboro-High Point & Winston-Salem.

Ownership: Sinclair Broadcast Group Inc. (Group Owner).

Began Operation: September 23, 1979. Sale to Act III Broadcasting by TVX Broadcast Group approved by FCC December 17, 1986. Sale to Sullivan Broadcasting Co. by Act III approved by FCC December 15, 1995. Transfer to present owner by Sullivan Broadcasting Co. approved by FCC December 10, 2001 (Television Digest, Vol. 38:9; 41:38).

Represented (sales): Millennium Sales & Marketing.

Represented (legal): Arter & Hadden LLP.

Represented (engineering): Lawrence Behr Associates Inc.

Personnel:

Beth Worsham, General Manager.

Bob Nemenz, Local Sales Manager.

Dave Farshing, Sales Manager.

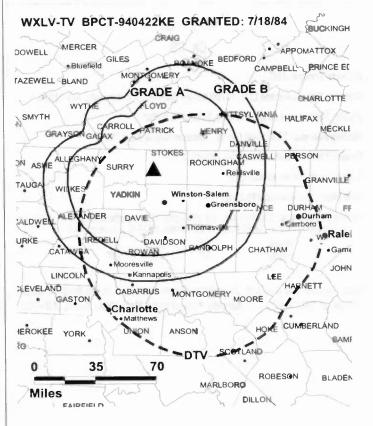
Jeanette Pruitt, Program Coordinator.

Belinda Reid, Accounting Manager.

Zane Parnell, Chief Engineer.

Jay Paul, Production Manager.

John McDuffe, Traffic Manager.



© 2005 Warren Communications News

Rates: On request.

GrandTotal

City of License: Winston-Salem.

Station DMA: Greensboro-High Point-Winston Salem, NC. Rank: 48.

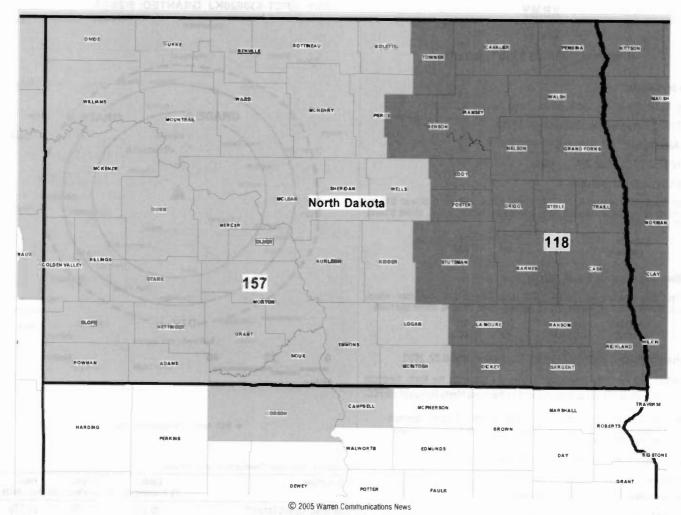
Circulation © 2004 Nielsen. Coverage based on Nielsen study

TV Households	TV Households	TV Households
456,640 231,025	235,920 63,659	692,560 294,684 104,698
Cable TV Households	Non-cable TV Households	Total TV Households
444,770 227,320	190,140 59,130	634,910 286,450 102,280
Cable TV Households	Non-cable TV Households	Total TV Households
11,870 3,705	45,780 4,529	57,650 8,234 2,418
	456,640 231,025 Cable TV Households 444,770 227,320 Cable TV Households 11,870	231,025 63,659 Cable TV Households TV Households 444,770 190,140 227,320 59,130 Cable TV Households TV Households 11,870 45,780

Non-cable

Total

^{*}Estimated station totals are sums of the Melsen TV and Cable TV household estimates for each county in which the station registers viewing of more than 5% as per the Nielsen Survey Methods.



MARKET	NIELSEN DMA V HOUSEHOLDS	RANK
Fargo-Valley City, ND		118
Minot-Bismarck-Dickinson, ND	135,760	157

MARKET AREA COMMERCIAL STATIONS

KBRR (10); KJRR (7); KNRR-DT (15); KNRR (12); KVLY-TV (11); KVRR-DT (19); KVRR (15); KVJB-TV (4); WDAY-TV (6); WDAZ-DT (59); WDAZ-TV (8) KBMY (17); KFYR-TV (5); KMCY (14); KMDT (10); KNDX (26); KQCD-TV (7); KUMV-TV (8); KXMA-TV (2); KXMB-DT (23); KXMB-TV (12); KXMC-TV (13); KXMD-TV (11); KXND (24)

North Dakota <u>Digital</u> Station Totals as	s of December 1, 2004			
	VHF	UHF	TOTAL	
Commercial Television	0	4	4	
Educational Television	0	5	5	
	0	9	9	

North Dakota Analog Station Totals	as of De	cembe	r 1, 200	4
	VHF	UHF	TOTAL	
Commercial Television	14	5	19	
Educational Television	6	1	7	
	20	6	26	

KBMY Ch. 17 (Operates satellite KMCY, Minot)

Network Service: ABC.

Licensee: KBMY-KMCY LLC, 101 N. 5th St., Fargo, ND 58102.

Studio: 3128 E. Broadway Ave., Bismarck, ND 58501.

Mailing Address: Box 7277, Bismarck, ND 58507-7277.

Phone: 701-223-1700. Fax: 701-258-0886.

E-mail: kndx@westdakotafox.com

Technical Facilities: Channel No. 17 (488-494 MHz). Authorized power: 510-kw max. visual, 90-kw aural. Antenna: 948-ft above av. terrain, 649-ft. above ground, 2869-ft, above sea level.

Latitude 46° 35' 11" Longitude 100° 48' 20"

Transmitter: 2-mi. S & 4-ml. E of St. Anthony.

Digital Facilities: Channel No. 16 (482-488 MHz). Power: 1000-kw max. visual. Antenna: 965-ft above av. terrain, 627-ft. above ground, 2858-ft. above sea level.

Latitude 46° 35' 15' Longitude 100° 48' 20'

FCC Digital File Number: BPCDT-19991028AEC. Granted: August 22, 2003.

Note: Latitude and longitude coordinates shown are based on the North American Datum of 1927 (NAD 27) as currently required by the Mass Media Bureau of the FCC.

Satellite Earth Stations: Transmitter RCA; Harris, 3-meter C-band; Scientific-Atlanta, 4.6-meter Ku-band; Scientific-Atlanta, 4.6-meter C-band; Standard Communications, M/A-Com receivers.

Ownership: Forum Communications Co. (Group Owner).

Began Operation: March 31, 1985.

Represented (sales): Millenium Sales & Marketing.

Represented (legal): Wiley, Rein & Fielding.

Personnel:


Kent Lein, General Manager.

Tony Krukenberg, Chief Engineer.

Susan Eider, Program & Promotion Director.

Rates: On request.

City of License: Bismarck. Station DMA: MInot-Bismarck-Dickinson, ND. Rank: 157.



© 2005 Warren Communications News

Circulation © 2004 Nielsen. Coverage based on Nielsen study.

GrandTotal	Cable TV Households	Non-cable TV Households	Total TV Households
Estimated Station Totals * Average Weekly Circulation (2004) Average Dally Circulation (2004)	35,200 17,998	16,970 7,609	52,170 25,607 8,705
Cardina Dass Total	Coble	Non coble	Total

Station DMA Total	Cable	Non-cable	Total
	TV Households	TV Households	TV Households
Estimated Station Totals * Average Weekly Circulation (2004) Average Daily Circulation (2004)	35,200 17,998	16,970 7,609	52,170 25,607 8,705

^{*}Estimated station totals are sums of the Nielsen TV and Cable TV household estimates for each county in which the station registers viewing of more than 5% as per the Nielsen Survey Methods.

KFYR-TV

Ch. 5

(Operates satellites KQCD-TV, Dickinson; KUMV-TV, Williston; KMOT, Minot)

Network Service: NBC

Licensee: North Dakota Television License Sub LLC, 405 Park Ave., Suite 702, New

York, NY 10022-4405.

Studio: 200 N. 4th St., Bismarck, ND 58501.

Mailing Address: Box 1738, Bismarck, ND 58502.

Phone: 701-255-5757. Fax: 701-255-8220.

E-mail: kfyrtv@kfyrtv.com

Web Site: http://www.kfyrtv.com

Technical Facilities: Channel No. 5 (76-82 MHz). Authorized power: 100-kw visual, 13.5-kw aural. Antenna: 1402-ft above av. terrain, 1101-ft. above ground, 3373-ft.

above sea level.

Latitude 46° 17" 36 Longitude 100° 30"

Transmitter: 12-mi. S of city

Digital Facilities: Channel No. 31 (572-578 MHz). Power: 107-kw max. visual Antenna: 882-ft above av. terrain, 499-ft. above ground.

Latitude 46° 361 20' 22" Longitude 1009 48

FCC Digital File Number: BPCDT-19991015AAX. Granted: February 23, 2000.

Note: Latitude and longitude coordinates shown are based on the North American Datum of 1927 (NAD 27) as currently required by the Mass Media Bureau of the FCC.

Multichannel TV Sound: Stereo only.

Satellite Earth Stations: Transmitter RCA; Simulsat, KC-band; Harris, 3-meter C-band; GE, 6-meter Ku-band; Standard Components, Scientific-Atlanta, Harris, Comsat receivers

AM Affiliate: KFYR, 5-kw, 550 kHz.

FM Affiliate: KYYY, 100-kw, 92.9 MHz (No. 225), 1402-ft.

News Services: Sports News Satellite, NBC News Channel, AP. Agri-Data.

Ownership: North Dakota Television LLC (Group Owner).

Began Operation: December 19, 1953. Sale to present owner by Smith Broadcasting Group Inc. approved by FCC October 8, 2002. Sale to Smith Broadcasting Group Inc. by Sunrise Television Partners LP approved by FCC May 20, 2002.

Represented (sales): Blair Television.

Represented (legal): Hogan & Hartson LLP.

Represented (engineering): Denny & Associates PC.

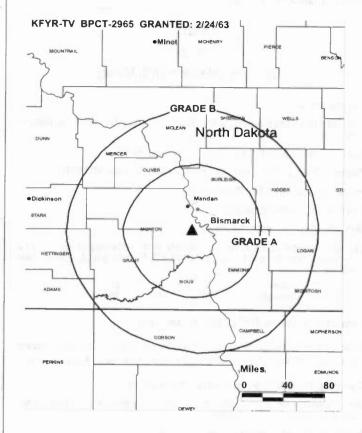
Holly Steuart, General Manager.

LuWanna Ondracek, Promotion Director.

Kathy Scherr, Traffic Manager.

Jim Sande, Operations & Programming Manager.

Barry Schumaier, General Sales Manager.



C 2005 Warren Communications News

Dick Heidt, News Director

Rich Beierle, Chief Engineer.

Tom Hertz, Business Manager.

Highest 30 Sec. Rate: \$500.

City of License: Bismarck. Station DMA: Minot-Bismarck-Dickinson, ND. Rank: 157.

Circulation © 2004 Nielsen. Coverage based on Nielsen study.

GrandTotal	Cable	Non-cable	Total
	TV Households	TV Households	TV Households
Estimated Station Totals * Average Weekly Circulation (2004) Average Daily Circulation (2004)	40,830 29,978	24,360 12,346	65, 1 90 42,324 27,518

			2.1010
Station DMA Total	Cable TV Households	Non-cable TV Households	Total TV Households
Estimated Station Totals * Average Weekly Circulation (2004) Average Daily Circulation (2004)	35,590 29,016	19,420 11,886	55,010 40,902 27,043

Other DMA Total	Cable	Non-cable	Total
	TV Households	TV Households	TV Households
Estimated Station Totals * Average Weekly Circulation (2004) Average Daily Circulation (2004)	5,240 962	4,940 460	10,180 1,422 475

^{*}Estimated station totals are sums of the Nielsen TV and Cable TV household estimates for each county in which the station registers viewing of more than 5% as per the Nielsen Survey Methods.

KNDX

Ch. 26

(Operates satellite KXND, Minot)

Network Service: FOX

Licensee: Prime Cities Broadcasting Inc., 3130 E. Broadway Ave., Box 4026, Bismark,

ND 58502

Studio: Box 4026, 3130 E. Broadway Ave., Bismarck, ND 58501.

Mailing Address: 3130 E. Broadway Ave., Box 4026, Bismarck, ND 58501.

Phone: 701-355-0026. Fax: 701-250-7244.

E-mail: kndx@westdakotafox.com

Web Site: http://www.westdakotafox.com

Technical Facilities: Channel No. 26 (542-548 MHz). Authorized power: 737.9-kw max. visual. Antenna: 984-ft above av. terrain, 663-ft. above ground, 2884-ft. above

sea level.

Latitude 46° Longitude

Transmitter: Section 18, T135N, R80W, Morton County.

Note: Latitude and longitude coordinates shown are based on the North American Datum of 1927 (NAD 27) as currently required by the Mass Media Bureau of the FCC.

Ownership: Prime Cities Broadcasting Inc. (Group Owner)

Began Operation: November 7, 1999. Assignment to present owner by KT Broadcasting

Inc. approved by FCC June 8, 1999.

Represented (sales): Millennium Sales & Marketing.

Represented (legal): Borsari & Paxson.

Personnel:

Bill Knobler, General Manager.

Jessie Wald, Promotion Director.

Gail Reisenquer, Production Manager & Creative Services Director.

Terri Benson, General & Local Sales Manager.

Tony Kruckenberg, Chief Engineer.

Harold Heit, Business Manager.

Jennifer Taylor, Program Director & Traffic Manager.

Highest 30 Sec. Rate: \$300.

City of License: Bismarck. Station DMA: Minot-Bismarck-Dickinson, ND. Rank: 157.

Circulation © 2004 Nielsen. Coverage based on Nielsen study.

GrandTotal	Cable	Non-cable	Total
	TV Households	TV Households	TV Households
Estimated Station Totals * Average Weekly Circulation (2004) Average Daily Circulation (2004)	39,400 15,395	17,100 6,374	56,500 21,769 6,660
Station DMA Total	Cable	Non-cable	Total
	TV Households	TV Households	TV Households
	00.100	45 400	50 500

Station DMA Total	Cable TV Households	Non-cable TV Households	Total TV Households
Estimated Station Totals * Average Weekly Circulation (2004) Average Dally Circulation (2004)	39,400 15,395	17,100 6,374	56,500 21,769 6,660

^{*}Estimated station totals are sums of the Nielsen TV and Cable TV household estimates for each county in which the station registers viewing of more than 5% as per the Nielsen Survey Methods.

KXMB-DT

Ch. 23

Network Service: CBS.

Licensee: Reiten Television Inc., 1811 N. 15th St., Box 1617, Bismarck, ND 58501.

Studio: 1811 N. 15th St., Box 1617, Bismarck, ND 58501.

Mailing Address: 1811 N. 15th St., Box 1617, Bismarck, ND 58502-1617.

Phone: 701-223-9197. Fax: 701-223-3320.

E-mail: rhefty@kxnet.com

Web Site: http://www.kxmb.com

Technical Facilities: Channel No. 23 (524-530 MHz). Authorized power: 575-kw max. visual. Antenna: 1594-ft above av. terrain, 1240-ft. above ground.

Latitude Longitude 100°

48'

20"

Holds CP for change to 100-kw max. visual, 1286-ft above av. terrain, 968-ft. above ground, 3189-ft. above sea level; lat. 46° 35' 23", long. 100° 48' 02° , BMPCDT-20020305AAA.

Note: Latitude and longitude coordinates shown are based on the North American Datum of 1927 (NAD 27) as currently required by the Mass Media Bureau of the FCC.

Ownership: Reiten Television (Group Owner).

Began Operation: March 18, 2002. High Definition.

Personnel:

Tim Reiten, General Manager.

Kathy Nagel, Traffic Manager.

Julia Bernhardt, General Sales Manager.

Cathy Vix, Local Sales Manager.

David Lenartz, Corporate Local Sales Manager.

Jayette Wood, National & Regional Sales Manager.

Jeff Nelson, News Director.

Recky Hefty, Chief Engineer.

Jeanine Rambough, Program, Promotion, Production & Special Events Director.

City of License: Bismarck. Station DMA: Minot-Bismarck-Dickinson, ND. Rank: 157.

KXMB-TV Ch. 12 (Satellite of KXMC, Minot)

Network Service: CBS

Licensee: Relten Television Co. Inc., 1811 N. 15th St., Box 1617, Bismarck, ND

58501

Studio: 1811 N. 15th St., Bismarck, ND 58501. Mailing Address: Box 1617, Bismarck, ND 58501 Phone: 701-223-9197. Fax: 701-223-3320.

E-mail: kxmbtv@kxnet.com

Web Site: http://www.kxmb.com

Technical Facilities: Channel No. 12 (204-210 MHz). Authorized power: 316-kw visual, 31.6-kw aural. Antenna: 1580-ft above av. terrain, 1204-ft. above ground, 3449-ft. above sea level.

> Latitude Longitude

Transmitter: 5-mi. E & 2-mi. S of St. Anthony

Digital Facilities: Channel No. 23 (524-530 MHz). Power: 575-kw max. visual Antenna: 1594-ft above av. terrain, 1240-ft, above ground.

> Latitude 46° Longitude

Note: Latitude and longitude coordinates shown are based on the North American Datum of 1927 (NAD 27) as currently required by the Mass Media Bureau of the FCC.

News Services: CBS Newspath, AP

Ownership: Reiten Television (Group Owner).

Began Operation: November 19, 1955. Sale to present owner by KXJB-TV, Valley City-Fargo approved by FCC January 27, 1971 (Television Digest, Vol. 11:5).

Represented (legal): Shaw Pittman.

Personnel:

Tim Reiten, General Manager.

Kathy Nagel, Traffic Manager

Julie Bernhardt, General Sales Manager.

David Lenertz, Corporate Local Sales Manager.

Cathy Vix, Local Sales Manager.

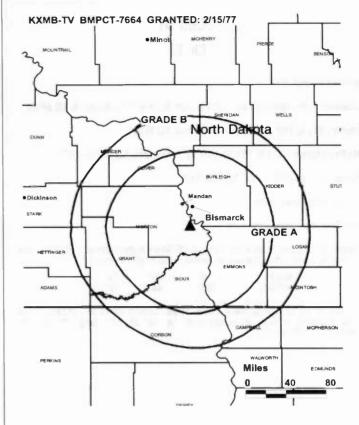
Jayette Wood, Natl. & Regional Sales Manager.

Jeff Nelson, News Director.

Rocky Hefty, Chief Engineer.

Jeanine Rambough, Program, Promotion Dir, Production Mgr & Special Events.

Rates: On request.



© 2005 Warren Communications News

City of License: Bismarck. Station DMA: Minot-Bismarck-Dickinson, ND. Rank: 157.

Circulation @ 2004 Nielsen. Coverage based on Nielsen study.

GrandTotal	Cable	Non-cable	Total
	TV Households	TV Households	TV Households
Estimated Station Totals * Average Weekly Circulation (2004) Average Daily Circulation (2004)	35,230 23,690	17,250 11,042	52,480 34,732 18,880

Station DMA Total	Cable	Non-cable	Total
	TV Households	TV Households	TV Households
Estimated Statlon Totals * Average Weekly Circulation (2004) Average Daily Circulation (2004)	33,990 23,275	17,250 11,042	51,240 34,317 18,769

Other DMA Total	Cable TV Households	Non-cable TV Households	Total TV Households
Estimated Station Totals * Average Weekly Circulation (2004)	1,240 415	0	1,240 415
Average Weekly Circulation (2004) Average Daily Circulation (2004)			111

^{*}Estimated station totals are sums of the Nielsen TV and Cable TV household estimates for each county in which the station registers viewing of more than 5% as per the Nielsen Survey Methods,

North Dakota - Devils Lake

WDAZ-DT Ch. 59

Network Service: ABC.

Licensee: Forum Communications Co., 301 S. 8th St., Fargo, ND 58103.

Studio: 2220 S. Washington, Grand Forks, ND 58201.

Mailing Address: 2220 S. Washington, Grand Forks, ND 58201.

Phone: 701-775-2511. Fax: 701-746-8565.

E-mail: bkerr@wdaz.com

Web Site: http://www.wdaz.com

Technical Facilitles: Channel No. 59 (740-746 MHz). Authorized power: 100-kw max.

visual. Antenna: 1276-ft above av. terrain, 1188-ft. above ground.

Latitude Longitude

48°

08' 59' 18" 35"

Note: Latitude and longitude coordinates shown are based on the North American Datum of 1927 (NAD 27) as currently required by the Mass Media Bureau of the FCC.

Ownership: Forum Communications Co. (Group Owner).

Began Operation: Station operating; no on-air-date.

Represented (sales): Continental Television Sales.

Personnel:

Robert Kerr, General Manager.

Rob Horken, Sales Manager.

Brad Durick, Sales Associate.

Scott Nordin, Sales Associate.

Mike Brue, News Director.

Jeff Awes, Chief Engineer.

Angela Cary, Creative Services & Promotion Director.

Mike Derman, Post-production Director.

Jodi Mishler, Traffic Manager.

Jim L. Johnson, Technical Director.

City of License: Devils Lake. Station DMA: Fargo-Valley City, ND. Rank: 118.

WDAZ-TV

Ch. 8

(Satellite of WDAZ, Fargo)

Network Service: ABC.

Licensee: Forum Communications Co., 301 S. 8th St., Fargo, ND 58108.

Studio: 2220 S. Washington, Grand Forks, ND 58201

Mailing Address: 2220 S. Washington, Grand Forks, ND 58201.

Phone: 701-775-2511. Fax: 701-746-8565.

E-mail: bkerr@wdaz.com

Web Site: http://www.wdaz.com

Technical Facilities: Channel No. 8 (180-186 MHz). Authorized power: 316-kw visual, 50-kw aural. Antenna: 1480-ft above av. terrain, 1461-ft. above ground, 2982-ft.

Latitude 48° 08' 24" Longitude 97° 59' 38"

Transmitter; 9-mi. N of Petersburg.

Digital Facilities: Channel No. 59 (740-746 MHz). Power: 100-kw max. visual. Antenna: 1276-ft above av. terrain, 1188-ft. above ground.

Latitude 48° 08' 18 Longitude 97° 59' 35

FCC Digital File Number: BPCDT-19991028AEF, Granted: February 12, 2001.

Note: Latitude and longitude coordinates shown are based on the North American Datum of 1927 (NAD 27) as currently required by the Mass Media Bureau of the FCC.

Satellite Earth Stations: Vertex, 4.5-meter Ku-band; Harris, 4.5-meter C-band; Microdyne, Harris receivers.

News Service: AP.

Ownership: Forum Communications Co. (Group Owner).

Began Operation: February 8, 1967.

Represented (sales): Continental Television Sales.

Represented (legal): Wiley, Rein & Fielding

Personnel:

Robert Kerr, General Manager.

Rob Horken, Sales Manager,

Brad Durick, Sales Associate.

Don Anderson, Sales Associate.

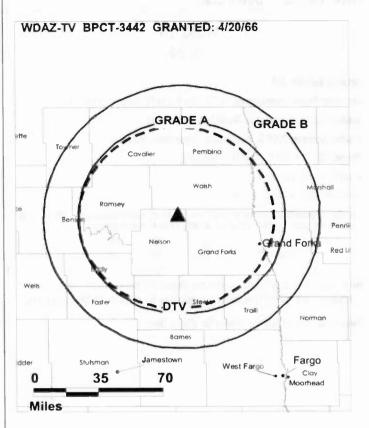
Mike Brue, News Director.

Jeff Awes, Chief Engineer.

Angela Cary, Promotion & Creative Services Director.

Mike Derman, Production Manager.

Jodi Mishler, Traffic Manager.



© 2005 Warren Communications News

Jim L. Johnson, Technical Director.

Rates: On request.

City of License: Devils Lake. Station DMA: Fargo-Valley City, ND. Rank: 118.

Circulation © 2004 Nielsen. Coverage based on Nielsen study.

GrandTotal	Cable	Non-cable	Total
	TV Households	TV Households	TV Households
Estimated Station Totals * Average Weekly Circulation (2004) Average Daily Circulation (2004)	52,560 36,462	26,930 14,119	79,490 50,581 29,086
Station DMA Total	Cable	Non-cable	Total
	TV Households	TV Households	TV Households
Estimated Station Totals * Average Weekly Circulation (2004) Average Daily Circulation (2004)	49,700 36,111	25,970 13,875	75,670 49,986 28,936
Other DMA Total	Cable	Non-cable	Total
	TV Households	TV Households	TV Households
Estimated Station Totals * Average Weekly Circulation (2004) Average Daily Circulation (2004)	2,860 351	960 244	3,820 595 150

^{*}Estimated station totals are sums of the Nielsen TV and Cable TV household estimates for each county in which the station registers viewing of more than 5% as per the Nielsen Survey Methods.

KQCD-TV

Ch. 7

(Satellite of KFYR-TV, Bismarck)

Network Service: NBC

Licensee: North Dakota Television License Sub LLC, 405 Park Ave., Suite 702, New York, NY 10022-4405

Studio: 373 21st St. E. Dickinson, ND 58601.

Mailing Address: 373 21st St. E, Dickinson, ND 58501

Phone: 701-483-7777. Fax: 701-483-8231

E-mail: news@kqcd.com

Web Site: http://www.kqcd.com

Technical Facilities: Channel No. 7 (174-180 MHz). Authorized power: 316-kw visual. Antenna: 732-ft above av. terrain, 3284-ft. above sea level.

Latitude Longitude

Transmitter: 10.5-mi. WNW of Dickinson

Digital Facilities: Channel No. 18 (494-500 MHz). Power: 125-kw max. visual. Antenna: 571-ft above av. terrain, 486-ft. above ground.

Latitude Longitude

46° 102°

53"

FCC Digital File Number: BPCDT-19991015ABD. Granted: February 23, 2000.

Note: Latitude and longitude coordinates shown are based on the North American Datum of 1927 (NAD 27) as currently required by the Mass Media Bureau of the FCC.

Multichannel TV Sound: Stereo only

Satellite Earth Station: Transmitter RCA; Harris, 4.6-meter Ku-band; Standard Communications receivers

News Services: Sports News Satellite, NBC News Channel, AP, Agri-Data.

Ownership: North Dakota Television LLC (Group Owner).

Began Operation: July 28, 1980. Sale to present owner by Smith Broadcasting Group Inc. approved by FCC October 8, 2002. Sale to Smith Broadcasting Group Inc. by Sunrise Television Partners LP approved by FCC February 28, 2002.

Represented (sales): Blair Television.

Represented (legal): Hogan & Hartson LLP

Represented (engineering): Denny & Associates PC

Personnel:

Holly Steuart, General Manager

LuWanna Ondracek, Promotion Director


Kathy Scherr, Traffic Manager.

Jim Sande, Operations & Programming Manager

Barry Schumaler, General Sales Manager

Dick Heidt, News Director.

Rich Beierle, Chief Engineer



© 2005 Warren Communications News

Tom Hertz, Business Manager.

Rates: On request.

City of License: Dickinson. Station DMA: Minot-Bismarck-Dickinson, ND. Rank: 157

Circulation © 2004 Nielsen. Coverage based on Nielsen study

Cable TV Households	Non-cable TV Households	Total TV Households
6,750 5,590	5,360 2,464	12,110 8,054 5,219
	TV Households 6,750	TV Households TV Households 6,750 5,360

Station OMA Total	Cable	Non-cable	Total
	TV Households	TV Households	TV Households
Estimated Station Totals * Average Weekly Circulation (2004) Average Daily Circulation (2004)	6,210 5,298	4,830 2,424	11,040 7,722 5,087

Other OMA Total	Cable TV Households	Non-cable TV Households	Total TV Households
Estimated Station Totals *	540	530	1.070
Average Weekly Circulation (2004) Average Daily Circulation (2004)	292	40	332 132

^{*}Estimated station totals are sums of the Nielsen TV and Cable TV household estimates for each county in which the station registers viewing of more than 5% as per the Nielsen Survey Methods.

KXMA-TV Ch. 2

(Satellite of KXMC, Minot)

Network Service: CBS

Licensee: Relten Television Co. Inc., 1625 W. Villard, Drawer B, Dickinson, ND 58601

Studio: 1625 W. Villard, Dickinson, ND 58601.

Mailing Address: Drawer B, Dickinson, ND 58602.

Phone: 701-483-1400. Fax: 701-483-1401

E-mail: treiton@kxnet.com
Web Site: http://www.kxma.com

Technical Facilities: Channel No. 2 (54-60 MHz). Authorized power: 100-kw visual, 10-kw aural. Antenna: 840-ft above av. terrain, 621-ft. above ground, 3556-ft. above sea level.

Latitude 46° 43' 30.15" Longitude 102° 54' 58.16"

Transmitter: 10.5-mi. S, 6-mi. W of Dickinson.

Digital Facilities: Channel No. 19 (500-506 MHz). Power: 1000-kw max. visual. Antenna: 932-ft above av. terrain, 659-ft. above ground, 3438-ft. above sea level.

Latitude 46° 43' 31" Longitude 102° 55' 00"

FCC Digital File Number: BPCDT-20000501ABX. Granted: January 05, 2004.

Note: Latitude and longitude coordinates shown are based on the North American Datum of 1927 (NAD 27) as currently required by the Mass Media Bureau of the FCC.

News Service: AP.

Ownership: Reiten Television (Group Owner)

Began Operation: October 15, 1956. Sale to present owner by Northern Plains Broadcasting Group approved by FCC December 4, 1984. Sale to Northern Plains Broadcasting Group by Stanley Deck approved by FCC April 22, 1983. Sale to Deck by Dickinson Radio Association, Increasing Stanley Deck's holdings from 5% to 99%, approved by FCC October 25, 1966 (Television Digest, Vol. 6:44).

Represented (sales): Reiten Television.

Represented (legal): Shaw Pittman.

Personnel:

Tim Reiten, President & General Manager.

Mark Enderle, Production Manager & Creative Services Director.

Mary Jane Messmer, Traffic Manager.

Darren Lenertz, Corporate Local Sales Manager.

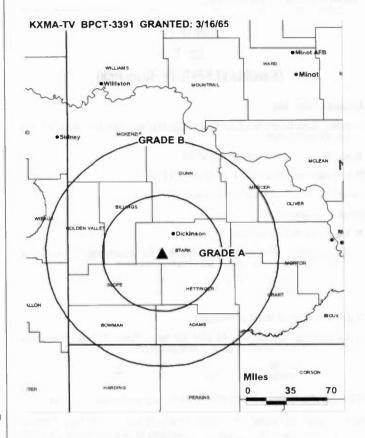
Cathy Vix, Local Sales Manager.

Julie Bernhardt, National & Regional Sales Manager.

Jeff Nelson, News Director.

Rocky Hetty, Chief Engineer.

Bill Kohler, Assistant Engineer.



© 2005 Warren Communications News

Highest 30 Sec. Rate: \$35.

City of License: Dickinson, Station DMA: Minot-Bismarck-Dickinson, ND. Rank: 157.

Circulation © 2004 Nielsen. Coverage based on Nielsen study

GrandTotal	Cable	Non-cable	Total
	TV Households	TV Households	TV Households
Estimated Station Totals * Average Weekly Circulation (2004) Average Daily Circulation (2004)	6,750 4,596	3,810 1,783	10,560 6,379 3,012

Station DMA Total	Cable	Non-cable	Total
	TV Households	TV Households	TV Households
Estimated Station Totals * Average Weekly Circulation (2004) Average Daily Circulation (2004)	6,210 4,321	3,810 1,783	10,020 6,104 2,962

Other DMA Total	Cable	Non-cable	Total
	TV Households	TV Households	TV Households
Estimated Station Totals * Average Weekly Circulation (2004) Average Daily Circulation (2004)	540 275	0	540 275 50

^{*}Estimated station totals are sums of the Nielsen TV and Cable TV household estimates for each county in which the station registers viewing of more than 5% as per the Nielsen Survey Methods.

WDAY-TV Ch. 6

(Operates satellite WDAY, Devils Lake)

Network Service: ABC.

Licensee: Forum Communications Co., 301 8th St. S, Fargo, ND 58103.

Studio: 301 8th St. S, Fargo, ND 58103. Mailing Address: Box 2466, Fargo, ND 58108. Phone: 701-237-6500. Fax: 701-241-5368.

E-mail: mprather@wday.com Web Site: http://www.wday.com

Technical Facilities: Channel No. 6 (82-88 MHz). Authorized power: 100-kw visual, 11.2-kw aural. Antenna: 1150-ft above av. terrain, 1206-ft. above ground, 2152-ft.

above sea level.

Latitude 00' 43" Longitude 58

Transmitter: 1-mi. E of Amenia

Digital Facilities: Channel No. 21 (512-518 MHz). Power: 1000-kw max. visual. Antenna: 1168-ft above av. terraln, 1181-ft. above ground.

Latitude 979 Longitude

FCC Digital File Number: BPCDT-19991028ABK. Granted: November 26, 2001.

Note: Latitude and longitude coordinates shown are based on the North American Datum of 1927 (NAD 27) as currently required by the Mass Media Bureau of the FCC.

Satellite Earth Stations: Transmitter Harris; Microdyne, 7-meter C-band; Andrew, 7-meter C-band; Vertex, 4.5-meter Ku-band; Andrew, 4.5-meter C-band; Standard Communications, Microdyne, Andrew receivers.

AM Affiliate: WDAY, 5-kw, 970 kHz.

News Services: Conus, AP.

Ownership: Forum Communications Co. (Group Owner).

8egan Operation: June 1, 1953. Sale of remaining 55.56% interest to Fargo Forum (owned by the Black family) by E. C. & Marie E. Relneke approved by FCC July 20, 1960 by FCC (Television Digest, Vol. 16:31).

Represented (sales): Continental Television Sales.

Represented (legal): Wiley, Rein & Fielding

Personnel:

William C. Marcil, President

Mark Prather, General Manager.

Susan Eider, Operations Manager.

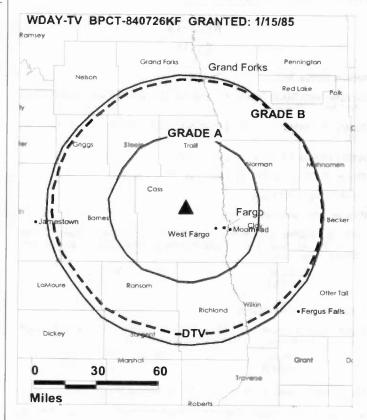
Carol Anhorn, General Sales Manager.

Al Aamodt, News Director.

Tom Thompson, Chief Engineer,

Bonnie Reberg, Business Manager.

Dave Wee, Promotion Director.



© 2005 Warren Communications News

Bernie Just, Traffic Manager.

Average Daily Circulation (2004)

Rates: On request.

GrandTotal

City of License: Fargo. Station DMA: Fargo-Valley City, ND. Rank: 118.

Circulation © 2004 Melsen. Coverage based on Nielsen study

Estimated Station Totals * Average Weekly Circulation (2004) Average Daily Circulation (2004)	92,570 63,801	68,380 36,948	160,950 100,749 53,241
Station DMA Total	Cable TV Households	Non-cable TV Households	Total TV Households
Estimated Station Totals * Average Weekly Circulation (2004) Average Daily Circulation (2004)	91,140 63,652	68,380 36,948	159,520 100,600 53,215
Other DMA Total	Cable TV Households	Non-cable TV Households	Total TV Households
Estimated Station Totals * Average Weekly Circulation (2004)	1,430 149	0	1,430 149

Cable

Non-cable

TV Households TV Households

Total

TV Households

26

^{*}Estimated station totals are sums of the Nielsen TV and Cable TV household estimates for each county in which the station registers viewing of more than 5% as per the Nielsen Survey Methods.

KVLY-TV Ch. 11

Network Service: NBC.

Licensee: North Dakota Television License Sub LLC, 405 Park Ave., Suite 702, New York, NY 10022-4405.

Studios: 600 DeMers Ave., Grand Forks, ND 58208; 1350 21st Ave. S., Fargo, ND 58103.

Mailing Address: Box 1878, Fargo, ND 58107.

Phone: 701-237-5211; 701-772-3481. Fax: 701-237-5396.

E-mail: mail@kvlytv11.com

Web Site: http://www.kvlytv11.com

Technical Facilities: Channel No. 11 (198-204 MHz). Authorized power: 304-kw visual, 45.7-kw aural. Antenna: 2000-ft above av. terrain, 2063-ft. above ground, 3058-ft. above sea level.

Latitude 47° 20' 36' Longitude 97° 17' 17'

Transmitter: 3-mi. W of Blanchard.

Digital Facilities: Channel No. 58 (734-740 MHz). Power: 389-kw max. visual. Antenna: 981-ft above av. terrain, 1001-ft, above ground.

Latitude 47° 20' 32' Longitude 97° 17' 20'

FCC Digital File Number: BPCDT-19991015AAS. Granted: May 28, 2004.

Note: Latitude and longitude coordinates shown are based on the North American Datum of 1927 (NAD 27) as currently required by the Mass Media Bureau of the FCC.

Multichannel TV Sound: Stereo only.

Satellite Earth Stations: Transmitter RCA; RCA, 4.5-meter Ku-band; Harris, 6.1-meter C-band; Standard Components, M/A-Com, Harris receivers.

News Services: NBC News Channel, AP.

Ownership: North Dakota Television LLC (Group Owner).

Began Operation: October 11, 1959. Sale to present owner by Smith Broadcasting Group Inc. approved by FCC October 8, 2002. Sale to Smith Broadcasting Group Inc. by Sunrise Television Partners LP approved by FCC February 28, 2002. Transfer of control to Smith Broadcasting Partners LP approved by FCC July 12, 2000; equity interest retained by Sunrise Television Partners LP. Sale to Sunrise Television Partners LP by Meyer Broadcasting Co. approved by FCC August 13, 1998. Sale to Meyer Broadcasting Co. from Spokane Television approved by FCC January 20, 1995. Sale to Spokane Television approved by FCC January 20, 1995. Sale to Spokane Television Digest, Vol. 9:4). Sale of control to Natco by Polaris Corp. approved by FCC September 23, 1966 (Vol. 5:51; 6:39, 40). Sale of control to Polaris by North Dakota Broadcasting approved by FCC July 25, 1962 (Vol. 2:20).

Represented (sales): Blair Television.

Represented (legal): Hogan & Hartson LLP.

Personnel:

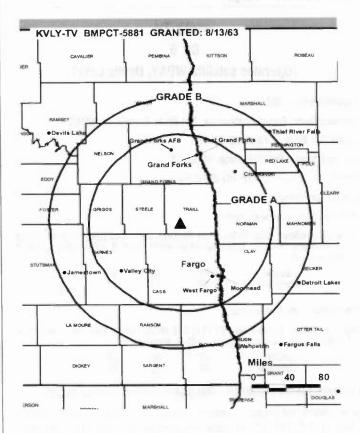
Charley Johnson, General Manager & News Director.

Pam Petrik, Creative Services & Promotion Director.

Carol Gillett, Traffic Manager.

Jeff Petrik, Operations & Program Manager.

Ron Westrick, Local & Regional Sales Manager.



© 2005 Warren Communications News

Roger Johnson, Chief Engineer.

Diane Pinkerman, Business Manager

Highest 30 Sec. Rate: \$850.

City of License: Fargo. Station DMA: Fargo-Valley City, ND. Rank: 118.

Circulation © 2004 Nielsen. Coverage based on Nielsen study.

GrandTotal	Cable	Non-cable	Total
	TV Households	TV Households	TV Households
Estimated Station Totals * Average Weekly Circulation (2004) Average Daily Circulation (2004)	140,180 105,856	88,770 49,018	228,950 154,874 84,091
Station DMA Total	Cable	Non-cable	Total
	TV Households	TV Households	TV Households
Estimated Station Totals * Average Weekly Circulation (2004) Average Daily Circulation (2004)	133,240 102,848	79,350 47,869	212,590 150,717 82,150
Other DMA Total	Cable	Non-cable	Total
	TV Households	TV Households	TV Households
Estimated Station Totals * Average Weekly Circulation (2004) Average Daily Circulation (2004)	6,940 3,008	9,420 1,149	16,360 4,157 1,941

^{*}Estimated station totals are sums of the Nielsen TV and Cable TV household estimates for each county in which the station registers viewing of more than 5% as per the Nielsen Survey Methods.

KVRR

Ch. 15

(Operates satellitee KNRR, Pembina)

(Operates satellites KJRR, Jamestown; KBRR, Thief River Falls)

Network Service: FOX.

Licensee: Red River Broadcast Co. LLC, Box 9115, Fargo, ND 58106-9115.

Studio: 4015 9th Ave., Fargo, ND 58103.

Malling Address: Box 9115, Fargo, ND 58106-9115.

Phone: 701-277-1515. Fax: 701-277-9656 (news).

E-mail: news@kvrr.com

Web Site: http://www.kvrr.com

Technical Facilities: Channel No. 15 (476-482 MHz). Authorized power: 4170-kw max. visual, 417-kw aural. Antenna: 1243-ft above av. terrain, 1063-ft. above ground, 2516-ft. above sea level.

Latitude Longitude 46°

40' 13' 49" 40"

Digital Facilities: Channel No. 19 (500-506 MHz). Power: 1000-kw max. visual. Antenna: 1243-ft above av. terrain, 1062-ft. above ground.

Latitude Longitude 46°

40' 13' 29"

FCC Digital File Number: BPCDT-19991028ACA. Granted: November 15, 1999.

Note: Latitude and longitude coordinates shown are based on the North American Datum of 1927 (NAD 27) as currently required by the Mass Media Bureau of the FCC.

Multichannel TV Sound: Stereo only.

Satellite Earth Statlons: Transmitter NEC; RCA, Ku-band; Harris, 4.5-meter Ku-band; Scientific-Atlanta, 5-meter; Scientific-Atlanta, 7-meter; Andrew, 7-meter; Scientific-Atlanta, M/A-Com receivers.

Ownership: Red River Broadcast Corp. (Group Owner).

Began Operation: February 14, 1983. Sale to Fargo Broadcasting Corp. approved by FCC March 12, 1985. Transfer of 50% control to John W. Boler approved by FCC July 19, 1985. Transfer of control to present owner by Boler approved by FCC August 4, 1987.

Represented (sales): Millennium Sales & Marketing.

Represented (legal): Crowell & Moring LLP.

Represented (engineering): du Treil, Lundin & Rackley Inc.

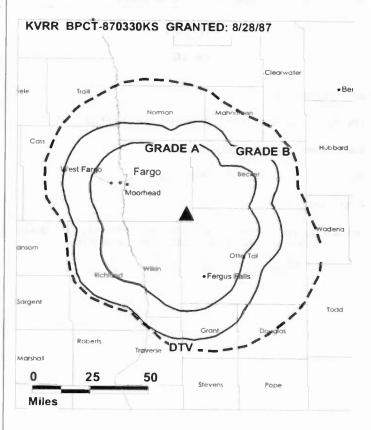
Personnel:

Ro Grignon, President.

Myron Kunin, Chief Executive Officer.

Kathy Lau, Vice President & General Manager.

Rates: On request.



© 2005 Warren Communications News

City of License: Fargo. Station DMA: Fargo-Valley City, ND. Rank: 118.

Circulation © 2004 Nielsen. Coverage based on Nielsen study.

GrandTotal	Cable	Non-cable	Total
	TV Households	TV Households	TV Households
Estimated Station Totals * Average Weekly Circulation (2004) Average Dally Circulation (2004)	80,920 42,762	78,460 28,197	159,380 70,959 27,322

Station OMA Total	Cable	Non-cable	Total
	TV Households	TV Households	TV Households
Estimated Station Totals * Average Weekly Circulation (2004) Average Dally Circulation (2004)	71,570 40,485	59,030 25,705	130,600 66,190 25,810

Other OMA Total	Cable	Non-cable	Total
	TV Households	TV Households	TV Households
Estimated Station Totals * Average Weekly Circulation (2004) Average Daily Circulation (2004)	9,350 2,277	19,430 2,492	28,780 4,769 1,512

^{*}Estimated station totals are sums of the Nielsen TV and Cable TV household estimates for each county in which the station registers viewing of more than 5% as per the Nielsen Survey Methods.

North Dakota - Fargo-Moorhead, Minnesota

KVRR-DT

Ch. 19

Network Service: FOX.

Licensee: Red River Broadcast Co. LLC, Box 9115, Fargo, ND 58106.

Mailing Address: Box 9115, Fargo, ND 58106.

Phone: 701-277-1515. Fax: 701-277-9656 (news).

E-mail: news@kvrr.com

Technical Facilities: Channel No. 19 (500-506 MHz). Authorized power: 1000-kw max. visual. Antenna: 1243-ft above av. terraln, 1062-ft. above ground.

Latitude Longitude 46° 96° 40' 13'

סי 29 אי ⊿ח Note: Latitude and longitude coordinates shown are based on the North American Datum of 1927 (NAD 27) as currently required by the Mass Media Bureau of the FCC.

Ownership: Red River Broadcast Corp. (Group Owner).

Began Operation: Station operating under Special Temporary Authority; no on-air date

Represented (engineering): Du Treil, Lundin & Rackley Inc.

Represented (legal): Crowell & Moring LLP.

Represented (sales): Millennium Sales & Marketing.

Personnel:

Ro Grignon, President.

Myron Kunin, Chief Executive Officer.

Kathy Lau, Vice President.

City of License: Fargo. Station DMA: Fargo-Valley City, ND. Rank: 118.

Nielsen Data: Not available.

KJRR

Ch. 7

(Satellite of KVRR, Fargo-Moorhead, Minnesota)

Network Service: FOX.

Licensee: Red River Broadcast Co. LCC, Box 9115, Fargo, ND 58106.

Studio: 4015 9th Ave. SW, Fargo, ND 58103.

Mailing Address: Box 9115, Fargo, ND 58106.

Phone: 701-277-1515. Fax: 701-277-1830.

E-mail: news@kirr.com

Technical Facilities: Channel No. 7 (174-180 MHz). Authorized power! 316-kw visual, 31.6-kw aural. Antenna: 423-ft above av. terrain, 449-ft. above ground, 1942-ft. above sea level.

Latitude 46° 55' 27" Longitude 98° 46' 19"

Digital Facilities: Channel No. 14 (470-476 MHz). Power: 1000-kw max. visual. Antenna: 292-ft above av. terrain, 310-ft. above ground.

Latitude 46° 55' 27 Longitude 98° 46' 19

FCC Digital File Number: BPCDT-19991028AAT. Granted: May 25, 2000.

Note: Latitude and longitude coordinates shown are based on the North American Datum of 1927 (NAD 27) as currently required by the Mass Medla Bureau of the FCC.

Multichannel TV Sound: Stereo only.

News Service: Fox NewsEdge

Ownership: Red River Broadcast Corp. (Group Owner).

Began Operation: October 7, 1988.

Represented (sales): Petry Television Inc.
Represented (legal): Crowell & Moring LLP.

Represented (engineering): du Treil, Lundin & Rackley Inc.

Personnel:

Ro Grignon, President.

Kathy Lau, Vice President & General Manager.

Jill Hickok, Traffic Manager.

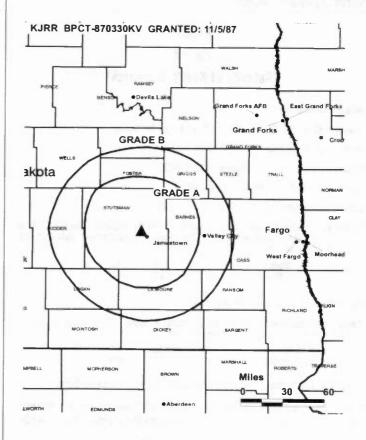
Todd Anderson, Local Sales Manager.

Chuck Knutson, Chief Engineer.

Myron Kunin, Chief Executive Officer.

Rates: On request.

City of License: Jamestown. Station DMA: Fargo-Valley City, ND. Rank: 118.



© 2005 Warren Communications News

Circulation © 2004 Nielsen, Coverage based on Nielsen study,

GrandTotal	Cable TV Households	Non-cable TV Households	Total TV Households
Estimated Station Totals *	13,190	9,800	22,990
Average Weekly Circulation (2004) Average Daily Circulation (2004)	6,439	2,164	8,603 2,984

Station DMA Total	Cable	Non-cable	Total
	TV Households	TV Households	TV Households
Estimated Station Totals * Average Weekly Circulation (2004) Average Daily Circulation (2004)	12,770 6,334	7,880 1,773	20,650 8,107 2,828

Other DMA Total	Cable	Non-cable	Total
	TV Households	TV Households	TV Households
Estimated Station Totals * Average Weekly Circulation (2004) Average Daily Circulation (2004)	420 105	1,920 391	2,340 496 156

^{*}Estimated station totals are sums of the Nielsen TV and Cable TV household estimates for each county in which the station registers viewing of more than 5% as per the Nielsen Survey Methods.

KMCY Ch. 14 (Satellite of KBMY, Bismarck)

Network Service: ABC

Licensee: KBMY-KMCY LLC, 101 N. 5th St., Fargo, ND 58102.

Studio: 3128 E. Broadway Ave., Bismarck, ND 58501.

Mailing Address: Box 7277, Bismarck, ND 58507.

Phone: 701-223-1700. Fax: 701-258-0886.

E-mail: fox24@ndak.net

Technical Facilities: Channel No. 14 (470-476 MHz). Authorized power: 513-kw max. visual, 90-kw aural. Antenna: 829-ft above av. terrain, 649-ft. above ground, 2723-ft. above sea level.

Latitude 48° 03' 13" Longitude 101° 23' 05"

Transmitter: 11.5-mi, S & 4-mi, W of Minot.

Digital Facilitles: Power: 500-kw visual, aural. Antenna: 709-ft above av. terrain, 617-ft, above ground, 2737-ft. above sea level.

Latitude 48° 003' 11" Longitude 101° 23' 005"

FCC Digital File Number: BPCDT-19991028AEA. Granted: March 12, 2004.

Note: Latitude and longitude coordinates shown are based on the North American Datum of 1927 (NAD 27) as currently required by the Mass Media Bureau of the FCC.

Satellite Earth Station: Transmitter RCA; Harris, 3.6-meter; Harris receivers.

Ownership: Forum Communications Co. (Group Owner).

Began Operation: June 19, 1985.

Represented (sales): Katz Television.

Represented (legal): Wiley, Rein & Fielding

Personnel:

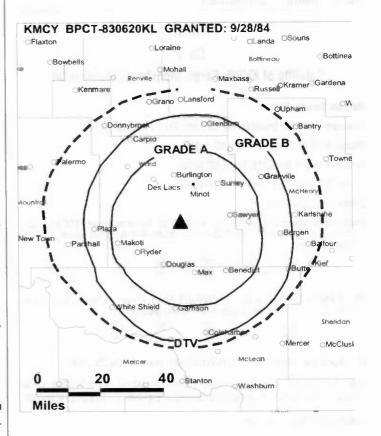
Gail Reisenauer, Production Manager.

Tony Krukenberg, Chief Engineer.

Susan Eider, Program Director.

Rates: On request.

City of License: Minot. Station DMA: Minot-Bismarck-Dickinson, ND. Rank: 157.



© 2005 Warren Communications News

Circulation © 2004 Nielsen. Coverage based on Nielsen study

GrandTotal	Cable TV Households	Non-cable TV Households	Total TV Households
Estimated Station Totals * Average Weekly Circulation (2004) Average Daily Circulation (2004)	33,600 16,362	18,820 5,639	52,420 22,001 6,714
Station DMA Total	Cable	Non-cable	Total

Station DMA Total	Cable	Non-cable	Total
	TV Households	TV Households	TV Households
Estimated Station Totals * Average Weekly Circulation (2004) Average Daily Circulation (2004)	33,600 16,362	18,820 5,639	52,420 22,001 6,714

^{*}Estimated station totals are sums of the Nielsen TV and Cable TV household estimates for each county in which the station registers viewing of more than 5% as per the Nielsen Survey Methods.

KMOT

Ch. 10

(Satellite of KFYR-TV, Bismarck)

Network Service: NBC

Licensee: North Dakota Television License Sub LLC, 405 Park Ave., Suite 702, New York, NY 10022-4405.

Studio: 1800 16th St. SW, Minot, ND 58702.

Mailing Address: Box 1120, Minot, ND 58702-1120.

Phone: 701-852-4101. Fax: 701-838-8195.

E-mail: feedback@kmot.com

Web Site: http://www.kmot.com

Technical Facilities: Channel No. 10 (192-198 MHz). Authorized power: 214-kw visual, 42.7-kw aural. Antenna: 680-ft above av. terrain, 687-ft. above ground,

2444-ft. above sea level.

Latitude 48° 12' 101° Longitude

Transmitter: 1800 16th St. SW.

Digital Facilities: Channel No. 58 (734-740 MHz). Power: 110-kw max. visual.

Antenna: 472-ft above av. terrain, 446-ft, above ground.

Latitude 489 12 101° Longitude

FCC Digital File Number: BPCDT-19991015AAW. Granted: February 23, 2000.

Note: Latitude and longitude coordinates shown are based on the North American Datum of 1927 (NAD 27) as currently required by the Mass Media Bureau of the FCC.

Multichannel TV Sound: Stereo only

Satellite Earth Stations: Transmitter RCA; M/A-Com, 3-meter; AFC, 3-meter; Standard Communications, M/A-Com receivers.

News Services: NBC News Channel, AP, Agri-Data.

Ownership: North Dakota Television LLC (Group Owner).

Began Operation: January 20, 1958. Sale to present owner by Smith Broadcasting Group Inc. approved by FCC October 8, 2002. Sale to Smith Broadcasting Group Inc. by Sunrise Television Partners LP approved by FCC February 28, 2002.

Represented (sales): Blair Television.

Represented (legal): Hogan & Hartson LLP.

Personnel:

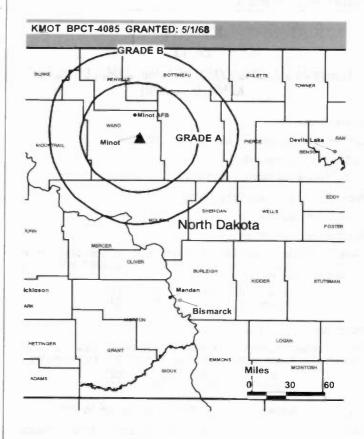
Stacy Frank, Station & Local Sales Manager.

Dick Heidt, News Director.

Paul Ronning, Creative Services Director

Lee Williams, Chief Engineer.

Highest 30 Sec. Rate: \$95.



© 2005 Warren Communications News

City of License: Minot, Station DMA: Minot-Bismarck-Dickinson, ND, Rank: 157.

Circulation © 2004 Nielsen. Coverage based on Nielsen study.

GrandTotal	Cable	Non-cable	Total
	TV Households	TV Households	TV Households
Estimated Station Totals * Average Weekly Circulation (2004) Average Daily Circulation (2004)	28,310 18,924	19,420 11,486	47,730 30,410 17,157
Station OMA Total	Cable	Non-cable	Total
	TV Households	TV Households	TV Households
Estimated Station Totals * Average Weekly Circulation (2004) Average Daily Circulation (2004)	25,820 18,539	18,440 11,029	44,260 29,568 16,640
Other OMA Total	Cable	Non-cable	Total
	TV Households	TV Households	TV Households
Estimated Station Totals * Average Weekly Circulation (2004) Average Daily Circulation (2004)	2,490 385	980 457	3,470 842 517

^{*}Estimated station totals are sums of the Nielsen TV and Cable TV household estimates for each county in which the station registers viewing of more than 5% as per the Nielsen Survey Methods.

KXMC-TV

Ch. 13

(Operates satellites KXMD, Williston; KXMB, Bismarck; KXMA, Dickinson)

Network Service: CBS.

Licensee: Reiten Television Inc., Box 1686, Mlnot, ND 58702.

Studio: 3425 S. Broadway, Minot, ND 58701. Mailing Address: Box 1686, Minot, ND 58702. Phone: 701-852-2104. Fax: 701-838-9360.

E-mail: webmaster@kxnet.com Web Site: http://www.kxmc.com

Technical Facilities: Channel No. 13 (210-216 MHz). Authorized power: 316-kw visual, 31.6-kw aural. Antenna: 1131-ft above av. terrain, 1039-ft. above ground,

3146-ft. above sea level.

Latitude 031 00" 101° 20 34" Longitude

Transmitter: 10-mi, S of Minot,

Digital Facilities: Channel No. 45 (656-662 MHz). Power: 50-kw max. visual. Antenna: 818-ft above av. terrain, 750-ft. above ground, 2868-ft. above sea level.

> Latitude 48° 0031 25' Longitude 101°

FCC Digital File Number: BMPCDT-20000501ACJ. Granted: June 06, 2003.

Note: Latitude and longitude coordinates shown are based on the North American Datum of 1927 (NAD 27) as currently required by the Mass Media Bureau of the FCC.

Satellite Earth Stations: Transmitter GE; Scientific-Atlanta, 4.6-meter C-band; DH Satellite, 5-meter KC-band; Scientific-Atlanta, 7-meter C-band; Standard Agile Omni, General Instrument receivers.

AM Affiliate: KCJB, 5-kw, 910 kHz,

FM Affillate: KMXA-FM, 100-kw, 99.9 MHz, KYYX-FM, 100-kw, 97.1 MHz.

News Services: NOAA, National Weather Wire, AP

Ownership: Reiten Television (Group Owner).

Began Operation: April 4, 1953. Sale to present owner by North Dakota Broadcasting Co. Inc. approved by FCC October 20, 1959 (Television Digest, Vol. 15:37, 43).

Represented (sales): Reiten Television

Represented (sales): Continental Television Sales.

Represented (legal): Shaw Pittman.

Personnel:

David Reiten, General Manager.

Terry Greuel, Production Manager.

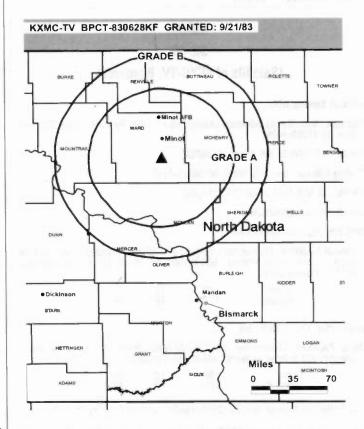
Julie Bernhardt, Corporate Sales Manager.

Darren Lenertz, Local Sales Manager & Promotion Director.

Jay Atwood, National & Regional Sales Manager.

Tim Reiten, President.

Jim Olson, News Director.



© 2005 Warren Communications News

Bob Turneau, Chief Engineer.

Linda Sand, Program & Traffic Manager.

Rates: On request.

City of License: Minot. Station DMA: Minot-Bismarck-Dickinson, ND. Rank: 157

Circulation © 2004 Nielsen. Coverage based on Nielsen study

GrandTotal	Cable	Non-cable	Total
	TV Households	TV Households	TV Households
Estimated Station Totals * Average Weekly Circulation (2004) Average Daily Circulation (2004)	27,120 21,185	20,440 13,553	47,560 34,738 22,594
Station DMA Total	Cable	Non-cable	Total
	TV Households	TV Households	TV Households
Estimated Station Totals * Average Weekly Circulation (2004) Average Daily Circulation (2004)	25,820 20,437	19,460 12,796	45,280 33,233 21,732
Other DMA Total	Cable	Non-cable	Total
	TV Households	TV Households	TV Households
Estimated Station Totals * Average Weekly Circulation (2004) Average Dally Circulation (2004)	1,300 748	980 757	2,280 1,505 862

^{*}Estimated station totals are sums of the Nielsen TV and Cable TV household estimates for each county in which the station registers viewing of more than 5% as per the Nielsen Survey Methods.

KXND

Ch. 24

(Satellite of KNDX, Bismark)

Network Service: FOX.

Licensee: Primes Cities Broadcasting Inc., Box 4026, Bismark, ND 58502.

Studio: 900 N. Broadway, Minot, ND 58702.

Mailing Address: 900 N. Broadway, Minot, ND 58702.

Phone: 701-858-0024; 701-355-0026. Fax: 701-858-8473

E-mail: kndx@westdakotafox.com

Web Site: http://www.westdakotafox.com

Technical Facilities: Channel No. 24 (530-536 MHz). Authorized power: 740.4-kw max. visual. Antenna: 784-ft above av. terraln, 663-ft. above ground, 2841-ft. above

sea level.

Latitude 48° 03' 14" Longitude 101° 26' 03"

Transmitter: SW 0.25 of SE quarter of Section 23, Township 153N, Range 48W, Ward County.

Note: Latitude and longitude coordinates shown are based on the North American Datum of 1927 (NAD 27) as currently required by the Mass Media Bureau of the FCC.

Ownership: Prime Cities Broadcasting Inc. (Group Owner)

Began Operation: November 15, 1999. Assignment to present owner by KT Broad-casting Inc. approved by FCC June 8, 1999.

Represented (legal): Borsari & Paxson.

Personnel:

Bill Knobler, General Manager.

Jessie Wald, Promotion Director.

Gail Reisenquer, Production Manager & Creative Services Director.

Terry Benson, General & Local Sales Manager.


Tony Kruckenberg, Chief Engineer.

Harold Heit, Business Manager.

Jennifer Taylor, Program Director & Traffic Manager

Highest 30 Sec. Rate: \$800.

City of License: Minot. Station DMA: Minot-Bismarck-Dickinson, ND. Rank: 157



© 2005 Warren Communications News

Circulation © 2004 Nielsen. Coverage based on Nielsen study

GrandTotal	Cable	Non-cable	Total
	TV Households	TV Households	TV Households
Estimated Station Totals * Average Weekly Circulation (2004) Average Dally Circulation (2004)	32,330 12,953	17,820 6,261	50,150 19,214 5,428

Station OMA Total	Cable	Non-cable	Total
	TV Households	TV Households	TV Households
Estimated Station Totals * Average Weekly Circulation (2004) Average Daily Circulation (2004)	32,330 12,953	17,820 6,261	50,150 19,214 5,428

*Estimated station totals are sums of the Nielsen TV and Cable TV household estimates for each county in which the station registers viewing of more than 5% as per the Nielsen Survey Methods.

KNRR

Ch. 12

(Satellite of KVRR, Fargo-Moorhead, Minnesota)

Network Service: FOX

Licensee: Red River Broadcast Co. LLC, Box 9115, Fargo, ND 58106.

Studio: 4015 9th Ave., Fargo, ND 58103. Mailing Address: Box 9115, Fargo, ND 58106 Phone: 701-277-1515. Fax: 701-277-1830

E-mail: news@knrr.com Web Site: http://www.kvrr.com

Technical Facilities: Channel No. 12 (204-210 MHz). Authorized power: 316-kw visual, 31.6-kw aural. Antenna: 1401-ft above av. terrain, 1430-ft. above ground, 2211-ft. above sea level.

59' 24' Latitude 48 44' Longitude 979 28"

Digital Facilities: Channel No. 15 (476-482 MHz). Power: 750-kw max. visual. Antenna: 1355-ft above av. terrain, 1354-ft. above ground.

Latitude Longitude

FCC Digital File Number: BPCDT-19991101AKT. Granted: November 22, 2002.

Note: Latitude and longitude coordinates shown are based on the North American Datum of 1927 (NAD 27) as currently required by the Mass Media Bureau of the FCC.

News Service: Fox NewsEdge.

Ownership: Red River Broadcast Corp. (Group Owner).

Began Operation: August 11, 1985

Represented (sales): Petry Television Inc. Represented (legal): Crowell & Moring LLP.

Represented (engineering): du Treil, Lundin & Rackley Inc.

Personnel:

Ro Grignon, President.

Kathy Lau, Vice President, General Manager & Promotion Director.

Myron Kunin, Chief Executive Officer.

Jill Heacox, Traffic Manager.

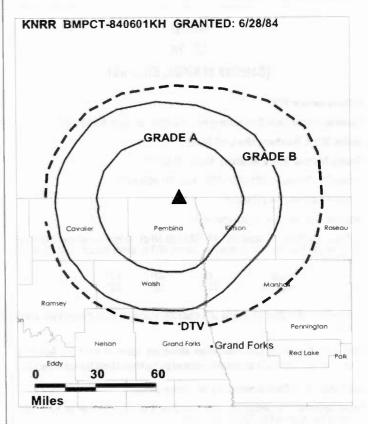
Todd Anderson, General & Local Sales Manager.

Chuck Knudson, Chief Engineer

Candice Kassenborg, Business Manager.

Rates: On request.

City of License: Pembina. Station DMA: Fargo-Valley City, ND. Rank: 118.



© 2005 Warren Communications News

Circulation © 2004 Nielsen. Coverage based on Nielsen study

GrandTotal	Cable	Non-cable	Total
	TV Households	TV Households	TV Households
Estimated Station Totals * Average Weekly Circulation (2004) Average Daily Circulation (2004)	15,460 5,666	7,520 1,526	22,980 7,192 2,700

Station DMA Total	Cable	Non-cable	Total
	TV Households	TV Households	TV Households
Estimated Station Totals * Average Weekly Circulation (2004) Average Daily Circulation (2004)	13,860 5,397	7,520 1,526	21,380 6,923 2,673

Other DMA Total	Cable	Non-cable	Total
	TV Households	TV Households	TV Households
Estimated Station Totals * Average Weekly Circulation (2004) Average Daily Circulation (2004)	1,600 269	0	1,600 269 27

^{*}Estimated station totals are sums of the Nielsen TV and Cable TV household estimates for each county in which the station registers viewing of more than 5% as per the Nielsen Survey Methods.

KNRR-DT

Ch. 15

Network Service: FOX.

Grantee: Red River Broadcast Co. LLC, Box 9115, Fargo, ND 58106.

Studio: 4015 9th Ave., Fargo, ND 58103.

Mailing Address: Box 9115, Fargo, ND 58106.

Phone: 701-277-1515. Fax: 701-277-1830.

E-mail: news@knrr.com

Web Site: http://www.kvrr.com

Technical Facilities: Channel No. 15 (476-482 MHz). Authorized power: 750-kw max. visual. Antenna: 1355-ft above av. terrain, 1354-ft. above ground.

Latitude Longitude

Note: Latitude and longitude coordinates shown are based on the North American Datum of 1927 (NAD 27) as currently required by the Mass Media Bureau of the FCC.

Ownership: Red River Broadcast Corp. (Group Owner).

Began Operation: Station operating under Special Temporary Authority; no on-air date

Personnel:

Ro Grignon, President.

Kathy Lau, Vice President, General Manager & Promotion Director.

Myron Kunin, Chief Executive Officer.

Jill Heacox, Traffic Manager.

Todd Anderson, General & Local Sales Manager.

Chuck Knudson, Chief Engineer.

Candice Kassenboro, Business Manager.

City of License: Pembina. Station DMA: Fargo-Valley City, ND. Rank: 118.

Nielsen Data: Not available.

KXJB-TV

Ch. 4

Network Service: CBS

Licensee: Catamount Broadcasting of Fargo LLC, 71 East Ave., Norwalk, CT 06851.

Studios: 1350 21st Ave. S, Fargo, ND 58103; 600 DeMers Ave., Grand Forks, ND

58208

Mailing Address: 1350 21st Ave. S, Fargo, ND 58103.

Phone: 701-282-0444; 701-772-3481. Fax: 701-282-9331.

E-mail: programming@cbs4you.com Web Site: http://www.cbs4you.com

Technical Facilities: Channel No. 4 (66-72 MHz). Authorized power: 100-kw max. visual. Antenna: 1939-ft above av. terrain, 1969-ft. above ground, 3033-ft. above

sea level

16' 20' Latitude Longitude 26

Transmitter: 3-mi, E & 0.75-mi. N of Galesburg

Digital Facilities: Channel No. 38 (614-620 MHz). Power: 976-kw max. visual, aural. Antenna: 2047-ft above av. terrain, 2031-ft. above ground, 3097-ft. above sea level.

> Latitude Longitude

979

16 20

26

Note: Latitude and longitude coordinates shown are based on the North American Datum of 1927 (NAD 27) as currently required by the Mass Media Bureau of the FCC.

Multichannel TV Sound: Stereo only.

News Services: UPI, AP

Ownership: Catamount Broadcast Group (Group Owner).

Began Operation: July 12, 1954. Sale to North American Communications Corp. approved by FCC November 30, 1978. Sale to present owner by North American Communications Corp. approved by FCC December 8, 1999.

Represented (sales): Continental Television Sales

Represented (legal): Cohn & Marks.

Personnel:

Charlie Johnson, General Manager.

Darin Unterseher, Promotion Director.

Carol Gillette, Traffic Manager.

Mark Von Bank, General Sales Manager.

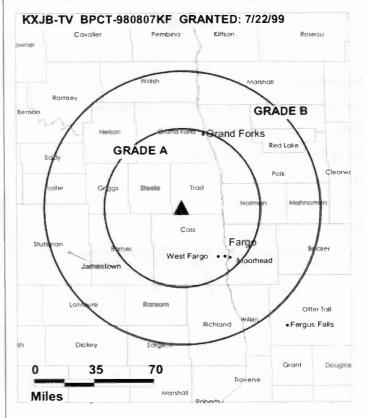
Mike Morken, News Director.

Ron Barr, Chief Engineer.

Lynette L. Samuelson, Business Manager.

Jeff Petrik, Program & Production Manager

Highest 30 Sec. Rate: \$1500



© 2005 Warren Communications News

City of License: Valley City. Station DMA: Fargo-Valley City, ND. Rank: 118.

Circulation © 2004 Nielsen. Coverage based on Nielsen study

Cable TV Households	Non-cable TV Households	Total TV Households
134,350 90,188	80,310 44,554	214,660 134,742 68,590
	TV Households	TV Households TV Households 134,350 80,310

Station DMA Total	Cable	Non-cable	Total
	TV Households	TV Households	TV Households
Estimated Station Totals * Average Weekly Circulation (2004) Average Daily Circulation (2004)	133,240 90,120	79,350 44,434	212,590 134,554 68,474

Other DMA Total	Cable	Non-cable	Total
	TV Households	TV Households	TV Households
Estimated Station Totals * Average Weekly Circulation (2004) Average Dally Circulation (2004)	1,110 68	960 120	2,070 188 116

^{*}Estimated station totals are sums of the Nielsen TV and Cable TV household estimates for each county in which the station registers viewing of more than 5% as per the Nielsen Survey Methods.

KUMV-TV Ch. 8 (Satellite of KFYR, Bismark)

Network Service: NBC

Licensee: North Dakota Television License Sub LLC, 405 Park Ave., Suite 702, New York, NY 10022, 4405

York, NY 10022-4405.

Studio: 602 Main St., Williston, ND 58801.

Mailing Address: Box 1287, Williston, ND 58502

Phone: 701-572-4676. Fax: 701-572-0118.

E-mail: kumvtv@nccray.com

Technical Facilities: Channel No. 8 (180-186 MHz). Authorized power: 166-kw visual, 33.1-kw aural. Antenna: 1060-ft above av. terrain, 878-ft. above ground, 3221-ft. above sea level.

Latitude 48° 08' 02' Longitude 103° 51' 36'

Transmitter: U.S. Rte. 2, 10-ml. W of Williston.

Digital Facilities: Channel No. 52 (698-704 MHz). Power: 106-kw max. vlsual. Antenna: 709-ft above av. terrain, 499-ft. above ground.

Latitude 48° 08' 02" Longitude 103° 51' 36"

FCC Digital File Number: BPCDT-19991015AAY. Granted: February 23, 2000.

Note: Latitude and longitude coordinates shown are based on the North American Datum of 1927 (NAD 27) as currently required by the Mass Media Bureau of the FCC.

Multichannel TV Sound: Stereo only.

Satellite Earth Station: Transmitter Harris; M/A-Com, 3-meter; M/A-Com receivers.

News Services: Sports News Satellite, NBC News Channel, AP, Agri-Data.

Ownership: North Dakota Television LLC (Group Owner).

Began Operation: February 11, 1957. Sale to present owner by Smith Broadcasting Group Inc. approved by FCC October 8, 2002. Sale to Smith Broadcasting Group Inc. by Sunrise Television Partners LP approved by FCC February 28, 2002.

Represented (sales): Blair Television.

Represented (legal): Hogan & Hartson LLP.

Personnel:

Holly Steuart, General Manager.

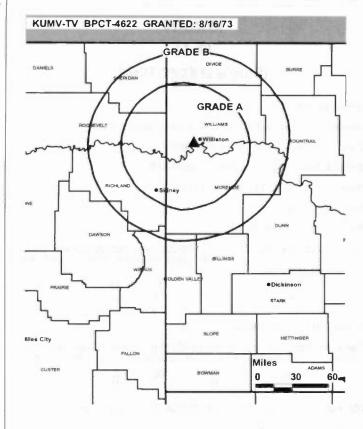
Lynnette Hoffman, Traffic Manager.

Deborah Burton, Station & Local Sales Manager.

Julie Bernhardt, National Sales Manager.

Steve Lang, Chief Engineer.

Highest 30 Sec. Rate: \$64.



© 2005 Warren Communications News

City of License: Williston. Station DMA: Minot-Bismarck-Dickinson, ND. Ránk: 157.

Circulation © 2004 Nielsen. Coverage based on Nielsen study.

GrandTotal	Cable	Non-cable	Total
	TV Households	TV Households	TV Households
Estimated Station Totals * Average Weekly Circulation (2004) Average Daily Circulation (2004)	13,100 9,999	13,640 6,938	26,740 16,937 11,186

Station OMA Total	Cable	Non-cable	Total
	TV Households	TV Households	TV Households
Estimated Station Totals * Average Weekly Circulation (2004) Average Daily Circulation (2004)	10,550 8,393	11,040 6,122	21,590 14,515 1 0 ,039

Other OMA Total	Cable	Non-cable	Total
	TV Households	TV Households	TV Households
Estimated Station Totals * Average Weekly Circulation (2004) Average Daily Circulation (2004)	2,550 1,606	2,600 816	5,150 2,422 1,147

^{*}Estimated station totals are sums of the Nielsen TV and Cable TV household estimates for each county in which the station registers viewing of more than 5% as per the Nielsen Survey Methods.

KXMD-TV

Ch. 11

(Satellite of KXMC, Minot)

Network Service: CBS

Licensee: Reiten Television Inc., Box 790, Williston, ND 58801-0790.

Studio: Hwy. 2 & 85 Bypass, Williston, ND 58801.

Mailing Address: Box 790, Williston, ND 58801-0790.

Phone: 701-572-2345. Fax: 701-572-0658.

E-mail: cwalz@loxnet.com

Web Site: http://www.kxmd.com

Technical Facilities: Channel No. 11 (198-204 MHz). Authorized power: 174-kw visual, 17.4-kw aural. Antenna: 980-ft above av. terrain, 840-ft. above ground,

3140-ft. above sea level.

Latitude Longitude

48° 103° 081 531

Transmitter: 11-mi. W of Williston on U.S. 2.

Digital Facilitles: Channel No. 14 (470-476 MHz). Power: 428-kw max. visual. Äntenna: 1076-ft above av. terrain, 879-ft. above ground, 3189-ft. above sea level.

Longitude

103°

53

FCC Digital File Number: BPCDT-19991012AAK. Granted: January 05, 2004.

Note: Latitude and longitude coordinates shown are based on the North American Datum of 1927 (NAD 27) as currently required by the Mass Media Bureau of the FCC.

Ownership: Reiten Television (Group Owner)

Began Operation: October 25, 1969.

Represented (sales): Reiten Television.

Represented (legal): Shaw Pittman.

Personnel:

David Reiten, General Manager.

Russell Larson, Production Manager.

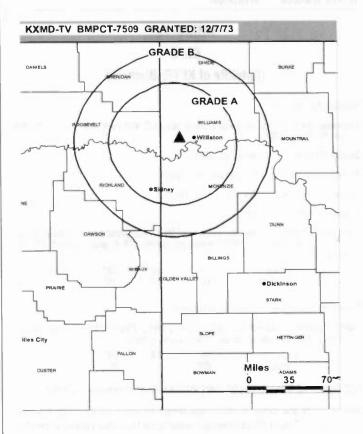
Julie Bernhardt, Corporate Sales Director.

Darren Lenertz, Corporate Local Sales Manager.

Jim Dison, News Director.

Highest 30 Sec. Rate: \$70.

City of License: Williston. Station DMA: Minot-Bismarck-Dickinson, ND. Rank: 157.



© 2005 Warren Communications News

Circulation © 2004 Nielsen. Coverage based on Nielsen study.

GrandTotal	Cable	Non-cable	Total
	TV Households	TV Households	TV Households
Estimated Station Totals * Average Weekly Circulation (2004) Average Daily Circulation (2004)	10,550 7,502	11,310 4,414	21,860 11,916 6,114

Station DMA Total	Cable	Non-cable	Total
	TV Households	TV Households	TV Households
Estimated Station Totals * Average Weekly Circulation (2004) Average Daily Circulation (2004)	10,550 7,502	10,430 4,369	20,980 11,871 6,106

Other DMA Total	Cable TV Households	Non-cable TV Households	Total TV Households
Estimated Station Totals *	0	880	880
Average Weekly Circulation (2004) Average Daily Circulation (2004)	0	45	45 8

^{*}Estimated station totals are sums of the Nielsen TV and Cable TV household estimates for each county in which the station registers viewing of more than 5% as per the Nielsen Survey Methods.





WARREN COMMUNICATIONS NEWS Telecom & Medie Intelligence www.warren-news.com

Communications Daily

The Authoritative News Service of Electronic Communications

Read the only publication the Federal Communications
Commission (FCC) and the National Telecommunications
and Information Administration (NTIA) have subscribed to
electronically for *all* their employees...

"CD has the sources, the facts and the intelligence to put it all together. I rely on CD every day."

Timothy A. Boggs Senior Vice President for Public Policy TIME WARNER

The only daily publication covering the entire telecommunications industry, Communications Daily follows the latest news in telephone, broadcasting, cable TV, electronic information distribution, satellites, cellular radio and all other important segments of comportant segme

The **Daily** condenses a to compact issue. You get the very latest intelligence to he read format that takes you

Fifteen veteran editors and They keep you abreast of n White House and of other i around the world. DISCARD

information into each about your industry—the ecisions—in an easy-to-est.

communications Daily. the FCC, Congress, the s news at home and

Communications Daily makes news by covering the news. Order your subscription today. If you have a computer and e-mail address, you may choose to have your subscription to CD delivered *electronically* (via the Internet).



Warren Communications News • 2115 Ward Court, NW • Washington, D.C. 20037 Phone: 800-771-9202 • Fax: 202-293-3435 • e-mail: info@warren-news.com

Cobb Corp

Mergers and Acquisitions
Merchant Banking

Intelligence Integrity Discretion

As an industry leader with more than \$5 billion in sales and closings, the professional team at CobbCorp offers a unique integrity-based approach. CobbCorp provides the highest level of experience and expertise in broadcasting brokerage services. They emphasize service with discretion to buyers, sellers and investors in small, medium and large markets.

www.CobbCorp.TV



Brian E. Cobb, *President* E-mail: briancobb@cobbcorp.tv

Denis LeClair Vice President E-mail: denisleclair@cobbcorp.tv

Joel B. Day, Associate Consultant E-mail: joelday@cobbcorp.tv

Phone: (202) 478-3737 Facsimile: (239) 596-0660

CobbCorp, LLC